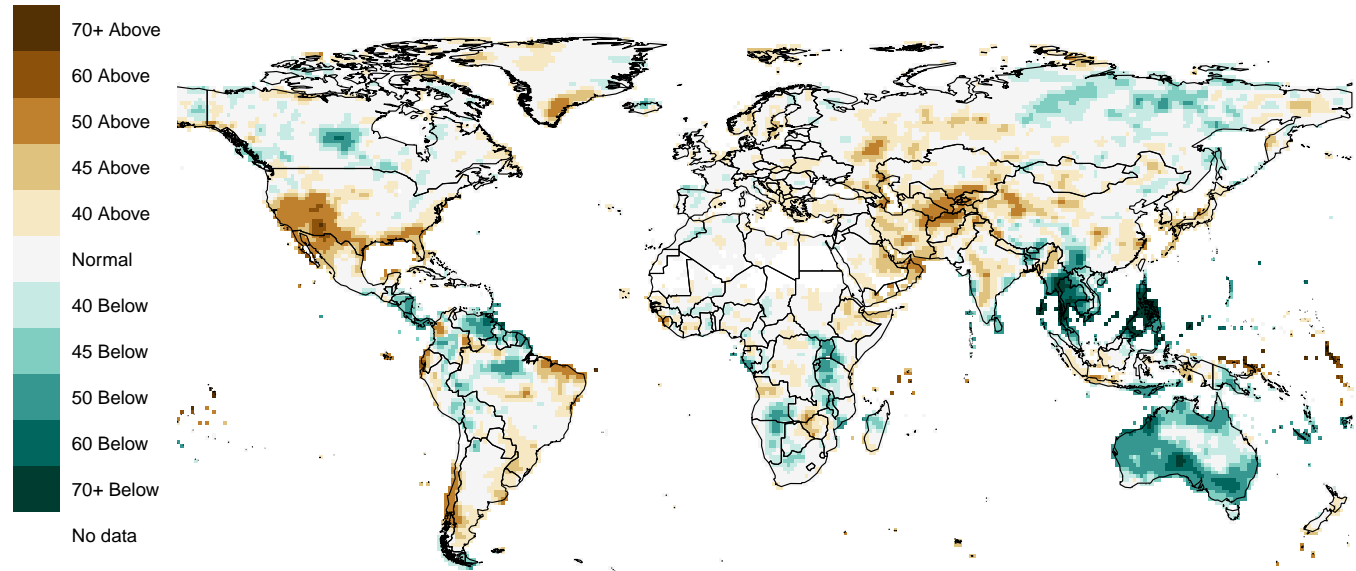
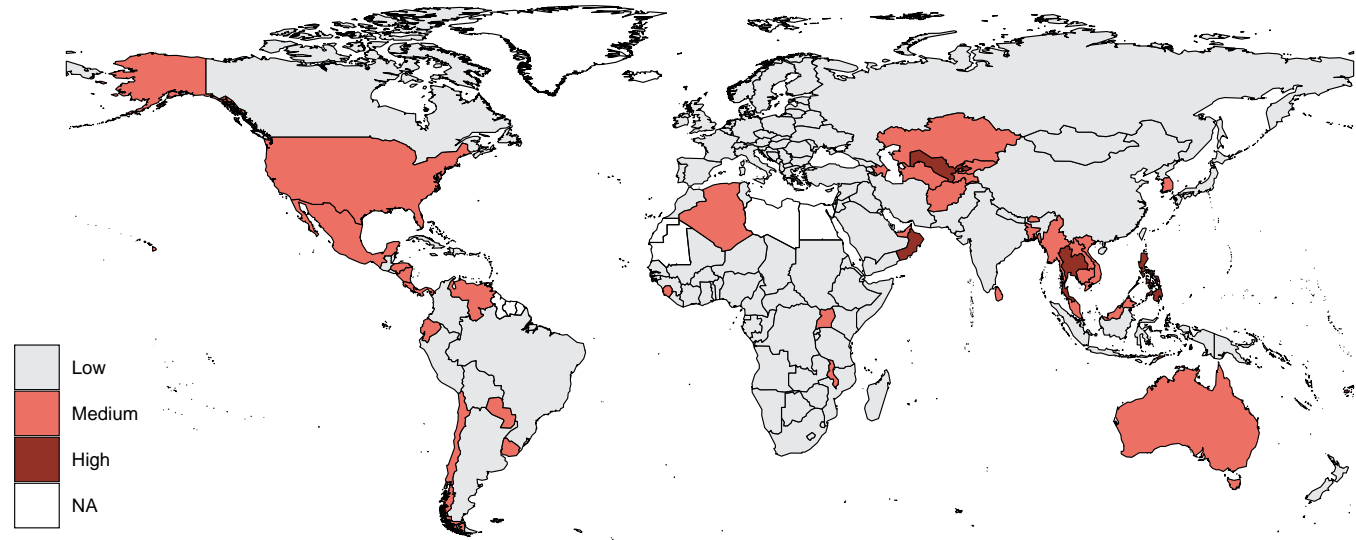


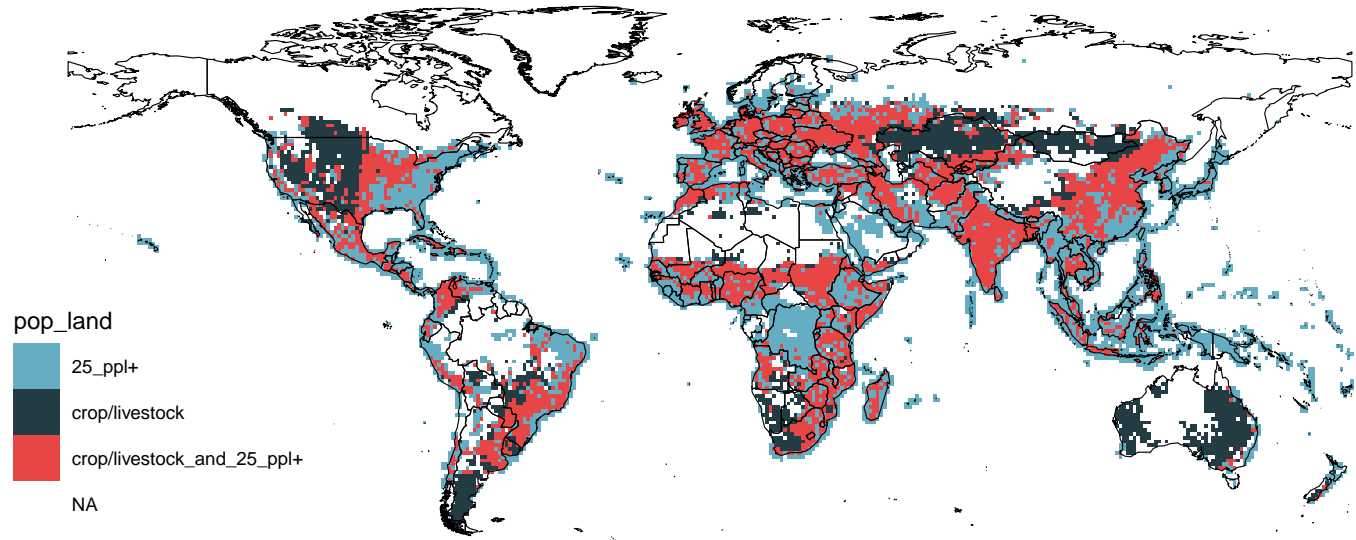
Seasonal forecast



Risk categories



Pixels for land/pop inclusion



Forecast for included pixels

