

ELECTION COMMISSION OF PAKISTAN

NOTIFICATION

24th June, 2018.


No. 1033/M-12:- In pursuance of the Provisions of Sub-Section (6) of Section 59 of the Elections Act, 2017 (XXXIII of 2017) read with Sub-Rule 4 of Rule 50 of the Election Rules, 2017, undersigned hereby publishes, for general information of the Public, the final list of Polling Stations in respect of National/Provincial Assembly Constituency No. **PP-46 NWL-I** for the conduct of General Elections, 2018.

By order of the Election Commission of Pakistan.

(MUHAMMAD YOUSAF AUJLA)
DISTRICT RETURNING OFFICER,
NAROWAL.


STATEMENT SHOWING THE TOTAL NO. OF VOTERS, NO. OF POLLING STATIONS, NO. OF POLLING BOOTHS AND POLLING STAFF IN RESPECT OF DISTRICT NAROWAL


Sr. No.	No. & Name of Constituency	Total No. Registered Voters			Total No. of Polling Stations				Total No. to Booths			Presiding Officers	Assistant Presiding Officers	Polling Officers	Naib Qasid
		Male	Female	Total	Male	Female	Combine	Total	Male	Female	Total				
1	2	3	4	5	6	7	8	9	10	11	12	13	14	15	16
1	PP-46, NWL-I	112577	82146	194723	20	20	104	144	234	167	401	144	802	401	144


Muhammad Saleem Sheikh
 RO, PP-46 NWL-I

It is hereby certified that:

- No Electoral Area from the aforesaid constituency has been left out.
- No Electoral Area forming part of another constituency has been included in this constituency and that no electoral area of this constituency has been included in any other constituency.
- Correct assigning of voters has been given against each electoral area and that total assignment of voters or each polling station for this constituency has been duly checked to verify their correctness.
- The voters as ordered to be included in the Electoral Roles by the Registration Officer been included in the list of Polling Stations.
- No Polling Station is located outside the boundaries of constituency.


Muhammad Yousaf Aujla
 District & Sessions Judge,
 District Returning Officer,
 Narowal


Muhammad Saleem Sheikh
 RO, PP-46 NWL-I

ELECTION COMMISSION OF PAKISTAN
FORM-28
[see rule 50]
LIST OF POLLING STATIONS FOR A CONSTITUENCY OF
Election to the Provincial Assembly of the Punjab PP-46 NAROWAL-I

Sr. No.	No. and Name of Polling Station	In Case of Rural Areas		In Case of Urban Areas		S. No. of voters on the electoral roll in case electoral area is bifurcated	Number of voters assigned to polling station			Number of polling booths		
		Name of Electoral Areas	Census Block Code	Name of Electoral Areas	Census Block Code		Male	Female	Total	Male	Female	Total
1	2	3	4	5	6	7	8	9	10	11	12	13
1	1-Govt. P/S No 2 Zafarwal (Male) (P)	-	-	Mahal Jalal Pur,	257040101	0	456	0	456	3	0	3
		-	-	Masjid Rang Mahal,	257040102	0	378	0	378			
		-	-	Muhallah Sarafan,	257040106	0	1219	0	1219			
		-	-	Qabrstan Borh Wala,	257040308	0	206	0	206			
1 Total				-	-	-	2259	0	2259	3	0	3
2	2-Govt. P/S Mahal Jalal Pur, Zafarwal(Female) (P)	-	-	Mahal Jalal Pur,	257040101	0	0	395	395	0	3	3
		-	-	Masjid Rang Mahal,	257040102	0	0	348	348			
		-	-	Muhallah Sarafan,	257040106	0	0	1201	1201			
		-	-	Qabrstan Borh Wala,	257040308	0	0	188	188			
2 Total				-	-	-	0	2132	2132	0	3	3
3	3-Govt. Girls Degree College , Zafarwal (Male) (P)	-	-	Chowk Jafria Jammu Gate,	257040103	0	468	0	468	2	0	2
		-	-	Dara Divanian Qabristan Eid Gah,	257040104	0	147	0	147			
		-	-	Gili Jammu Gate,	257040105	0	556	0	556			
3 Total				-	-	-	1171	0	1171	2	0	2
4	4-Govt. Girls Middle School Eid Gah, Zafarwal(Female) (P)	-	-	Chowk Jafria Jammu Gate,	257040103	0	0	377	377	0	2	2
		-	-	Dara Divanian Qabristan Eid Gah,	257040104	0	0	116	116			
		-	-	Gili Jammu Gate,	257040105	0	0	474	474			
4 Total				-	-	-	0	967	967	0	2	2

Muhammad Yousaf Aujla
District & Sessions Judge,
District Returning Officer,
Narowal

Muhammad Saleem Sheikh
RO, PP-46 NWL-I

R.O PP-46 12/6/18

Sr. No.	No. and Name of Polling Station	In Case of Rural Areas		In Case of Urban Areas		S. No. of voters on the electoral roll in case electoral area is bifurcated	Number of voters assigned to polling station			Number of polling booths		
		Name of Electoral Areas	Census Block Code	Name of Electoral Areas	Census Block Code		Male	Female	Total	Male	Female	Total
5	5-Govt Girls Degree College Zafarwal(Male)	-	-	Muhallah Araian bagh Wala Khoo,	257040107	0	284	0	284	2	0	2
		-	-	Nangli Gate Chowk Bazar,	257040108	0	467	0	467			
		-	-	Muhallah Kamharan,	257040201	0	304	0	304			
5 Total				-	-	-	1055	0	1055	2	0	2
6	6-Govt. Girls E/S Eid Gah Road Zafarwal (Female)	-	-	muallah Araian bagh Wala Khoo,	257040107	0	0	208	208	0	2	2
		-	-	Nangli Gate Chowk Bazar,	257040108	0	0	398	398			
		-	-	Muhallah Kamharan,	257040201	0	0	279	279			
6 Total				-	-	-	0	885	885	0	2	2
7	7-Govt. Girls P/S Nangal Suotkan (Male) (P)	-	-	Eid Gah Road,	257040202	0	280	0	280	4	0	4
		-	-	Muhallah Sanc Garh,	257040203	0	1042	0	1042			
		-	-	Eid Gah Road,	257040209	0	228	0	228			
		-	-	Muhallah Sanc Garh,	257040210	0	196	0	196			
		-	-	Muhallah Sanc Garh,	257040211	0	228	0	228			
		-	-	Eid Gah Road,	257040212	0	188	0	188			
7 Total				-	-	-	2162	0	2162	4	0	4
8	8-Govt. Girls P/S Nangal Suotkan , Zafarwal (Female) (P)	-	-	Eid Gah Road,	257040202	0	0	205	205	0	3	3
		-	-	Muhallah Sanc Garh,	257040203	0	0	849	849			
		-	-	Eid Gah Road,	257040209	0	0	196	196			
		-	-	Muhallah Sanc Garh,	257040210	0	0	151	151			
		-	-	Muhallah Sanc Garh,	257040211	0	0	124	124			
		-	-	Eid Gah Road,	257040212	0	0	143	143			
8 Total				-	-	-	0	1668	1668	0	3	3

Muhammad Yousaf Aujla
District & Sessions Judge /
District Returning Officer,
Narowal

Muhammad Saleem Sheikh
RO, PP-46 NWL-I

R.O PP-46 22/6/18

Sr. No.	No. and Name of Polling Station	In Case of Rural Areas		In Case of Urban Areas		S. No. of voters on the electoral roll in case electoral area is bifurcated	Number of voters assigned to polling station			Number of polling booths		
		Name of Electoral Areas	Census Block Code	Name of Electoral Areas	Census Block Code		Male	Female	Total	Male	Female	Total
9	9-Govt. Girls H/S Zafarwal (Male) (P)	-	-	Shakargarh Chowk,	257040204	0	321	0	321	3	0	3
		-	-	Civil Hospital,	257040205	0	180	0	180			
		-	-	Chowk Girls High School,	257040206	0	102	0	102			
		-	-	Gallah Mandi Mian Bazar,	257040207	0	188	0	188			
		-	-	Main Bazar,	257040208	0	501	0	501			
9 Total				-	-	-	1292	0	1292	3	0	3
10	10-Govt. Girls H/S Zafarwal (Female) (P)	-	-	Shakargarh Chowk,	257040204	0	0	287	287	0	2	2
		-	-	Civil Hospital,	257040205	0	0	134	134			
		-	-	Chowk Girls High School,	257040206	0	0	81	81			
		-	-	Gallah Mandi Mian Bazar,	257040207	0	0	181	181			
		-	-	Main Bazar,	257040208	0	0	430	430			
10 Total				-	-	-	0	1113	1113	0	2	2
11	11-Govt. Boys H/S Zafarwal(Male) (P)	-	-	Agriculture Office,	257040301	0	157	0	157	3	0	3
		-	-	Talab Palwan,	257040302	0	62	0	62			
		-	-	Darman Chowk,	257040303	0	283	0	283			
		-	-	Darbar Baba Shamas Shah,	257040304	0	469	0	469			
		-	-	Darbar Baba Shamas Shah,	257040309	0	246	0	246			
11 Total				-	-	-	1217	0	1217	3	0	3
12	12-Govt. Boys High School, Zafarwal (Female) (P)	-	-	Agriculture Office,	257040301	0	0	122	122	0	2	2
		-	-	Talab Palwan,	257040302	0	0	53	53			
		-	-	Darman Chowk,	257040303	0	0	257	257			
		-	-	Darbar Baba Shamas Shah,	257040304	0	0	383	383			
		-	-	Darbar Baba Shamas Shah,	257040309	0	0	207	207			

Muhammad Yousaf Aujla
District & Sessions Judge /
District Returning Officer.
Narowal

Muhammad Saleem Sheikh
RO, PP-46 NWL-I R.O PP-46 22/6/28

Sr. No.	No. and Name of Polling Station	In Case of Rural Areas		In Case of Urban Areas		S. No. of voters on the electoral roll in case electoral area is bifurcated	Number of voters assigned to polling station			Number of polling booths		
		Name of Electoral Areas	Census Block Code	Name of Electoral Areas	Census Block Code		Male	Female	Total	Male	Female	Total
12 Total				-	-	-	0	1022	1022	0	2	2
13	13-Govt Boys High School, Zafarwal(Male)	-	-	Muslim Town,	257040305	0	639	0	639	2	0	2
		-	-	Qaim Pura,	257040306	0	262	0	262			
		-	-	Civil Rest House,	257040307	0	65	0	65			
13 Total				-	-	-	966	0	966	2	0	2
14	14-Govt Boys High School, Zafarwal(Female)	-	-	Muslim Town,	257040305	0	0	493	493	0	2	2
		-	-	Qaim Pura,	257040306	0	0	207	207			
		-	-	Civil Rest House,	257040307	0	0	58	58			
14 Total				-	-	-	0	758	758	0	2	2
15	15-Govt.Girls P/S Chack Mirdah. (Combined) (P)	Chack Mirdah.	257010101	-	-	0	518	347	865	2	1	3
		Mohaal Jalal Pur(BC)	257010104	-	-	0	102	70	172			
		Zafarwal.	257010201	-	-	0	55	36	91			
		Zafarwal.	257010202	-	-	0	18	27	45			
15 Total				-	-	-	693	480	1173	2	1	3
16	16-Govt. Girls Community Model School Khushal Garh	Khushal Garh	257010103	-	-	0	409	311	720	1	1	2
		Nangal Sotkan	257010301	-	-	0	157	96	253			
16 Total				-	-	-	566	407	973	1	1	2
17	17-Govt.Girls P/S Bubak (Combined) (P)	Chack Khokhar	257011601	-	-	0	115	88	203	2	1	3
		Matter	257011603	-	-	0	321	241	562			
		Bubak	257011606	-	-	0	130	78	208			
		Bubak	257011607	-	-	0	320	224	544			
17 Total				-	-	-	886	631	1517	2	1	3
18	18-Govt.Girls H/S Bhattian Dewan (Male) (P)	Mumdal	257010102	-	-	0	204	0	204	3	0	3
		Bhattian Dewan	257010302	-	-	0	307	0	307			
		Bhattian Dewan	257010303	-	-	0	328	0	328			
		Bhattian Dewan	257010304	-	-	0	273	0	273			
		Naro	257010405	-	-	0	106	0	106			
		Sangowala	257010406	-	-	0	194	0	194			
18 Total				-	-	-	1412	0	1412	3	0	3

Muhammad Yousaf Aujla
District & Sessions Judge
District Returning Officer,
Narowal

Muhammad Saleem Sheikh
RO, PP-46 Narowal-46 22/6/18

Sr. No.	No. and Name of Polling Station	In Case of Rural Areas		In Case of Urban Areas		S. No. of voters on the electoral roll in case electoral area is bifurcated	Number of voters assigned to polling station			Number of polling booths		
		Name of Electoral Areas	Census Block Code	Name of Electoral Areas	Census Block Code		Male	Female	Total	Male	Female	Total
19	19-Govt.Girls H/S Bhattian Dewan (Female) (P)	Mumdal	257010102	-	-	0	0	125	125	0	2	2
		Bhattian Dewan	257010302	-	-	0	0	225	225			
		Bhattian Dewan	257010303	-	-	0	0	222	222			
		Bhattian Dewan	257010304	-	-	0	0	210	210			
		Naro	257010405	-	-	0	0	76	76			
		Sangowala	257010406	-	-	0	0	147	147			
19 Total				-	-	-	0	1005	1005	0	2	2
20	20-Govt. GPS Nagrey No. 2 (Combined)	Nagrey	257010305	-	-	0	128	97	225	1	1	2
		Fattowal	257010306	-	-	0	47	39	86			
		Nahal Garh Bc	257010307	-	-	0	0	0	0			
		Sammo Saini	257010401	-	-	0	163	120	283			
		Bhagotipur	257010402	-	-	0	300	223	523			
20 Total				-	-	-	638	479	1117	1	1	2
21	21-Govt.Girls P/S Ladharr. (Combined) (P)	Ladharr	257010403	-	-	0	286	195	481	2	1	3
		Shankerpur	257010404	-	-	0	5	2	7			
		Pendori	257011401	-	-	0	289	221	510			
		Mullan Chak	257011402	-	-	0	121	80	201			
21 Total				-	-	-	701	498	1199	2	1	3
22	22-Govt.Boys M/S Jandeyala. (Male) (P)	Jandeyala	257010501	-	-	0	719	0	719	2	0	2
		Barthal-Veran	257010502	-	-	0	110	0	110			
		Mirza-pur	257010503	-	-	0	514	0	514			
		Asmail-pur.BC	257010506	-	-	0	0	0	0			
22 Total				-	-	-	1343	0	1343	2	0	2
23	23-Govt.Girls H/S Jandiala. (Female) (P)	Jandeyala	257010501	-	-	0	0	582	582	0	2	2
		Barthal-Veran	257010502	-	-	0	0	71	71			
		Mirza-pur	257010503	-	-	0	0	422	422			
		Asmail-pur.BC	257010506	-	-	0	0	0	0			
23 Total				-	-	-	0	1075	1075	0	2	2

Muhammad Yousaf Aujla
District & Sessions Judge /
District Returning Officer,
Narowal

Muhammad Saleem Sheikh
RO, PP-46 NWL-I - 22/6/18

Sr. No.	No. and Name of Polling Station	In Case of Rural Areas		In Case of Urban Areas		S. No. of voters on the electoral roll in case electoral area is bifurcated	Number of voters assigned to polling station			Number of polling booths		
		Name of Electoral Areas	Census Block Code	Name of Electoral Areas	Census Block Code		Male	Female	Total	Male	Female	Total
24	24-Govt.Girls P/S Jarpal (Combined) (P)	Manghwal	257010504	-	-	0	441	340	781	2	1	3
		Jarpal	257010505	-	-	0	582	404	986			
24 Total				-	-	-	1023	744	1767	2	1	3
25	25-Govt. P/S Devli(Combined)	Devli	257010507	-	-	0	452	337	789	2	1	3
		Devli	257010508	-	-	0	346	218	564			
25 Total				-	-	-	798	555	1353	2	1	3
26	26-Govt.Boys P/S Chak-Vechla. (Combined) (P)	Lahre-Kalan	257010601	-	-	0	112	60	172	2	1	3
		Lehre-Khurd	257010602	-	-	0	220	140	360			
		Chak-Vechala.	257010603	-	-	0	383	276	659			
		Maan-Pur .BC	257010606	-	-	0	0	0	0			
		Sapwal	257010701	-	-	0	309	216	525			
		Mohal Murwal BC	257010707	-	-	0	0	0	0			
26 Total				-	-	-	1024	692	1716	2	1	3
27	27-Govt.Girls P/S Sakroor (Combined) (P)	Sakror	257010604	-	-	0	683	460	1143	2	1	3
		Sakrori	257010605	-	-	0	175	115	290			
27 Total				-	-	-	858	575	1433	2	1	3
28	28-Govt.Girls E/S Malla. (Combined) (P)	Mugha	257010702	-	-	0	80	53	133	2	1	3
		Ratnal	257010703	-	-	0	90	54	144			
		Nadwal	257010705	-	-	0	105	59	164			
		Mala	257010708	-	-	0	442	329	771			
		Mala	257010709	-	-	0	118	86	204			
28 Total				-	-	-	835	581	1416	2	1	3
29	29-Govt.Girls P/S Kot-Naju. (Combined) (P)	Badhyal	257010704	-	-	0	205	109	314	2	1	3
		Kot-Naju	257010706	-	-	0	534	393	927			
29 Total				-	-	-	739	502	1241	2	1	3
30	30-Govt.Girls P/S Terah. (Combined) (P)	Baja pur	257010801	-	-	0	235	152	387	2	1	3
		Bhandial	257010802	-	-	0	114	70	184			
		Said Nihal	257010803	-	-	0	4	5	9			
		Tairah	257010804	-	-	0	618	449	1067			

Muhammad Yousaf Aujla
District & Sessions Judge,
District Returning Officer,
Narowal

Muhammad Saleem Sheikh
RO, PP-46 NWL-46
22/6/10

Sr. No.	No. and Name of Polling Station	In Case of Rural Areas		In Case of Urban Areas		S. No. of voters on the electoral roll in case electoral area is bifurcated	Number of voters assigned to polling station			Number of polling booths		
		Name of Electoral Areas	Census Block Code	Name of Electoral Areas	Census Block Code		Male	Female	Total	Male	Female	Total
		Bagal BC	257010805	-	-	0	0	0	0			
30 Total				-	-	-	971	676	1647	2	1	3
31	31-Govt.Girls P/S Chani-Baghareyan (Combined) (P)	Chack Googhar	257010806	-	-	0	0	0	0	2	1	3
		Chani-Baghareyan	257010807	-	-	0	474	322	796			
		Chani-Baghareyan	257010808	-	-	0	339	256	595			
31 Total				-	-	-	813	578	1391	2	1	3
32	32-Govt.Boys P/S Saluwal (Combined) (P)	Bojhu-chak	257010901	-	-	0	316	232	548	2	1	3
		Majra	257010902	-	-	0	71	38	109			
		Saluwal	257010906	-	-	0	449	305	754			
		Saluwal	257010907	-	-	0	210	151	361			
32 Total				-	-	-	1046	726	1772	2	1	3
33	33-Govt.Boys H/S Marara (Combined) (P)	Marara	257010903	-	-	0	668	515	1183	1	1	2
33 Total				-	-	-	668	515	1183	1	1	2
34	34-Govt.Girls P/S Marara (Combined) (P)	Marara	257010904	-	-	0	171	125	296	2	1	3
		Wazirpur	257010905	-	-	0	583	400	983			
34 Total				-	-	-	754	525	1279	2	1	3
35	35-Govt.Girls P/S Harbanas-pur (Combined) (P)	Harbanas pur	257011302	-	-	0	439	320	759	1	1	2
35 Total				-	-	-	439	320	759	1	1	2
36	36-Govt.Girls E/S Marjal (Combined) (P)	Marjal	257010908	-	-	0	836	674	1510	2	2	4
		Marjal	257010909	-	-	0	334	275	609			
36 Total				-	-	-	1170	949	2119	2	2	4
37	37-Govt.Girls P/S Pindi-Chaniani (Combined) (P)	Pindi-Chaniani	257010910	-	-	0	350	261	611	2	2	4
		Pindi-Chaniani	257010911	-	-	0	600	409	1009			
37 Total				-	-	-	950	670	1620	2	2	4

Muhammad Yousaf Aujla
 District Returning Officer,
 Narowal

Muhammad Saleem Sheikh
 RO/PR-46 NW-2
 22/6/18

Sr. No.	No. and Name of Polling Station	In Case of Rural Areas		In Case of Urban Areas		S. No. of voters on the electoral roll in case electoral area is bifurcated	Number of voters assigned to polling station			Number of polling booths		
		Name of Electoral Areas	Census Block Code	Name of Electoral Areas	Census Block Code		Male	Female	Total	Male	Female	Total
38	38-Govt.Girls P/S Amral (Combined) (P)	Amral	257010912	-	-	0	214	163	377	1	1	2
		Amral	257010913	-	-	0	451	349	800			
38 Total				-	-	-	665	512	1177	1	1	2
39	39-Govt.Girls P/S Chakri (Combined) (P)	Chakri	257011001	-	-	0	434	296	730	1	1	2
		Khan-pur-Salehrian	257011002	-	-	0	139	104	243			
39 Total				-	-	-	573	400	973	1	1	2
40	40-Govt.Boys High School Rapu-Chak (Combined) (P)	Akyal	257011003	-	-	0	286	211	497	2	1	3
		Rapu-chak No.1	257011005	-	-	0	610	482	1092			
40 Total				-	-	-	896	693	1589	2	1	3
41	41-Govt. Girls High School Rapu Chak (Combined)	Rapu-chak No.2	257011006	-	-	0	523	500	1023	2	2	4
		Rapu-chak No.3	257011007	-	-	0	436	331	767			
41 Total				-	-	-	959	831	1790	2	2	4
42	42-Govt.Girls P/S Chohali (Combined) (P)	Basanat-pur BC	257011004	-	-	0	0	0	0	2	2	4
		Panjmali	257011101	-	-	0	185	150	335			
		Chohali	257011102	-	-	0	284	240	524			
		Sakindar-pur	257011103	-	-	0	148	98	246			
		Rathan-Ghar.BC	257011104	-	-	0	0	0	0			
		Ghazi-pur	257011105	-	-	0	340	214	554			
		Lalyal	257011106	-	-	0	169	113	282			
42 Total				-	-	-	1126	815	1941	2	2	4
43	43-Govt.Girls P/S Rajwal. (Combined) (P)	Maila	257011201	-	-	0	358	212	570	2	1	3
		Rajwal	257011204	-	-	0	486	294	780			
43 Total				-	-	-	844	506	1350	2	1	3
44	44-Govt. Girls E/S Sapanwal No.2 (Combined) (P)	Pachawalian	257011202	-	-	0	434	292	726	2	1	3
		Bhatti Goraha	257011203	-	-	0	249	146	395			
		Sapanwal	257011209	-	-	0	290	184	474			
44 Total				-	-	-	973	622	1595	2	1	3
45	45-Govt.Girls P/S Jaghal (Combined) (P)	Thakhyal	257011205	-	-	0	265	186	451	2	1	3
		Jagal	257011206	-	-	0	450	273	723			

Muhammad Yousaf Aujla
 District Returning Officer,
 Narowal

Muhammad Saleem Sheikh
 RO, PP-46 NW-16-22/6/18

Sr. No.	No. and Name of Polling Station	In Case of Rural Areas		In Case of Urban Areas		S. No. of voters on the electoral roll in case electoral area is bifurcated	Number of voters assigned to polling station			Number of polling booths		
		Name of Electoral Areas	Census Block Code	Name of Electoral Areas	Census Block Code		Male	Female	Total	Male	Female	Total
45 Total				-	-	-	715	459	1174	2	1	3
46	46-Govt.Boys E/S Sapanwal No.1 (Combined) (P)	Sapanwal	257011207	-	-	0	450	344	794	2	1	3
		Sapanwal	257011208	-	-	0	397	258	655			
46 Total				-	-	-	847	602	1449	2	1	3
47	47-Govt.Girls P/S Wadhala. (Combined) (P)	Aughuwal	257011301	-	-	0	548	387	935	2	2	4
		Wadhala	257011303	-	-	0	557	462	1019			
47 Total				-	-	-	1105	849	1954	2	2	4
48	48-Govt. Girls Primary School Chak	Khapralla	257011304	-	-	0	54	31	85	1	1	2
		Chak-Daudhu	257011305	-	-	0	400	242	642			
48 Total				-	-	-	454	273	727	1	1	2
49	49-Govt. Girls P/S Amwal (Combined) (P)	Amwal.	257011306	-	-	0	530	362	892	2	1	3
		Amwal.	257011307	-	-	0	210	182	392			
49 Total				-	-	-	740	544	1284	2	1	3
50	50-Govt.Boys P/S Bhehbowali (Combined) (P)	Longokey	257011405	-	-	0	368	311	679	1	1	2
		Ugowala	257011406	-	-	0	201	133	334			
50 Total				-	-	-	569	444	1013	1	1	2
51	51-Govt. Girls Primary School Gnaish Pur(Combined)	Gnaish Pur	257011403	-	-	0	303	252	555	1	1	2
		Pir Kala	257011407	-	-	0	109	73	182			
51 Total				-	-	-	412	325	737	1	1	2
52	52-Govt.Girls P/S Jandran. (Combined) (P)	Jandran	257011408	-	-	0	644	551	1195	1	1	2
52 Total				-	-	-	644	551	1195	1	1	2
53	53-Govt.Girls P/S Jahanian. (Combined) (P)	Sohail	257011404	-	-	0	156	115	271	2	1	3
		Jahanian	257011409	-	-	0	425	339	764			
		Jahanian	257011410	-	-	0	218	154	372			
53 Total				-	-	-	799	608	1407	2	1	3
54	54-Govt.Boys P/S Kartarpur (Combined) (P)	Mahal Arazi	257011501	-	-	0	23	9	32	1	1	2
		Kartarpur	257011502	-	-	0	216	145	361			
		Musa(BC)	257011506	-	-	0	0	0	0			
54 Total				-	-	-	239	154	393	1	1	2
	55-Govt.Boys P/S Mahit Pur	Rajumarl	257011503	-	-	0	407	313	720			

Muhammad Saaleem Sheikh
District Returning Officer
Narowal

Muhammad Saaleem Sheikh
RO, PP-46 NWI
22/1/12

Sr. No.	No. and Name of Polling Station	In Case of Rural Areas		In Case of Urban Areas		S. No. of voters on the electoral roll in case electoral area is bifurcated	Number of voters assigned to polling station			Number of polling booths		
		Name of Electoral Areas	Census Block Code	Name of Electoral Areas	Census Block Code		Male	Female	Total	Male	Female	Total
55	55-Govt. Boys P/S Habitpur (Combined) (P)	Mehmood Pur	257011504	-	-	0	189	124	313	2	2	4
		Habitpur	257011505	-	-	0	469	342	811			
55 Total				-	-	-	1065	779	1844	2	2	4
56	56-Govt. Boys E/S Rajian (Combined) (P)	Rajian	257011507	-	-	0	352	305	657	2	2	4
		Rajian	257011508	-	-	0	643	538	1181			
56 Total				-	-	-	995	843	1838	2	2	4
57	57-Govt. Girls P/S Uncha Kalan. (Male) (P)	Pindi-Devianian	257011602	-	-	0	249	0	249	3	0	3
		Uncha Kalan	257011604	-	-	0	747	0	747			
		Uncha Kalan	257011605	-	-	0	327	0	327			
57 Total				-	-	-	1323	0	1323	3	0	3
58	58-Govt. Girls P/S Uncha Kalan. (Female) (P)	Pindi-Devianian	257011602	-	-	0	0	166	166	0	2	2
		Uncha Kalan	257011604	-	-	0	0	567	567			
		Uncha Kalan	257011605	-	-	0	0	236	236			
58 Total				-	-	-	0	969	969	0	2	2
59	59-Govt. Boys Primary School Fateh Toor. (Combined) (P)	Ariyan	257020201	-	-	0	267	173	440	2	1	3
		Fateh Toor	257020202	-	-	0	530	420	950			
59 Total				-	-	-	797	593	1390	2	1	3
60	60-Govt. Girls PS Jamkey (Combined)	Jamkey	257020204	-	-	0	541	392	933	1	1	2
60 Total				-	-	-	541	392	933	1	1	2
61	61-Govt. Girls PS Jalokey. (Combined) (P)	Jalokey	257020203	-	-	0	433	322	755	2	1	3
		Togo Bahattian	257020207	-	-	0	296	166	462			
		Nawaday	257020208	-	-	0	38	22	60			
61 Total				-	-	-	767	510	1277	2	1	3
62	62-Govt. Girls PS Soian (Combined)	Soian	257020209	-	-	0	303	210	513	2	1	3
		Soian	257020210	-	-	0	453	277	730			
62 Total				-	-	-	756	487	1243	2	1	3
63	63-Govt. Boys E/S Langar-Key (Combined) (P)	Mahal Ajat	257020205	-	-	0	182	97	279	2	2	4
		Langar Key	257020206	-	-	0	898	668	1566			
63 Total				-	-	-	1080	765	1845	2	2	4
64	64-Govt. P/S Pindi Amolak.	Pindi Amolak	257020401	-	-	0	495	338	833	2	1	3

Muhammad Saleem Sheikh
District Returning Officer
Narowal

Muhammad Saleem Sheikh
RO, PP-46 NWL-1

2/6/12

Sr. No.	No. and Name of Polling Station	In Case of Rural Areas		In Case of Urban Areas		S. No. of voters on the electoral roll in case electoral area is bifurcated	Number of voters assigned to polling station			Number of polling booths		
		Name of Electoral Areas	Census Block Code	Name of Electoral Areas	Census Block Code		Male	Female	Total	Male	Female	Total
64	(Combined) (P)	Pindi Amolak	257020402	-	-	0	340	230	570	2	1	3
64 Total				-	-	-	835	568	1403	2	1	3
65	65-Basic Health Unit Romal. (Combined)	Sidhwan	257020403	-	-	0	254	148	402	2	1	3
		Romaal	257020405	-	-	0	400	293	693			
		Boorhi	257020409	-	-	0	375	233	608			
65 Total				-	-	-	1029	674	1703	2	1	3
66	66-Govt.Girls P/S Targa (Combined) (P)	Targa	257020404	-	-	0	401	240	641	2	1	3
		Dotail	257021302	-	-	0	528	332	860			
66 Total				-	-	-	929	572	1501	2	1	3
67	67-Govt.P/S Chak-Hakeem (Combined) (P)	Lange	257020406	-	-	0	328	197	525	2	1	3
		Kot Bala Singh	257020407	-	-	0	40	23	63			
		Chandwal	257020408	-	-	0	50	29	79			
		Salo Taily(BC)	257020410	-	-	0	0	0	0			
		Chak-Hakim	257020411	-	-	0	478	320	798			
67 Total				-	-	-	896	569	1465	2	1	3
68	68-Govt. Boys P/S Eno-Wali (Combined) (P)	Eno-Wali	257020801	-	-	0	745	531	1276	2	2	4
		Eno-Wali	257020802	-	-	0	413	284	697			
68 Total				-	-	-	1158	815	1973	2	2	4
69	69-Govt.Girls E/S Eno-Wali (Combined) (P)	Enowali	257020803	-	-	0	242	167	409	1	1	2
		Enowali	257020804	-	-	0	57	36	93			
		Chain Nagar	257020806	-	-	0	9	6	15			
69 Total				-	-	-	308	209	517	1	1	2
70	70-Govt.Boys P/S Bhati-Kahlwan. (Combined) (P)	Bhati-Kahlwan	257020805	-	-	0	410	288	698	2	1	3
		Jalil pur	257020807	-	-	0	439	306	745			
70 Total				-	-	-	849	594	1443	2	1	3
71	71-Govt. P/S Mehlo Wala (Combined) (P)	Mehlo Wala	257020808	-	-	0	209	137	346	1	1	2
		Mehlo Wala	257020809	-	-	0	579	408	987			
71 Total				-	-	-	788	545	1333	1	1	2
72	72-Govt.Girls Primary School Pindi Kahlwan.	Aiema Mughlan(B.C)	257021201	-	-	0	4	1	5	2	2	4
		Kot Bawa	257021203	-	-	0	286	155	441			
		Maan	257021204	-	-	0	92	70	162			

District Returning Officer,
Narowal

Muhammad Saleem Sheikh
RO, PP-46 NWL-I

12/11/2023

Sr. No.	No. and Name of Polling Station	In Case of Rural Areas		In Case of Urban Areas		S. No. of voters on the electoral roll in case electoral area is bifurcated	Number of voters assigned to polling station			Number of polling booths		
		Name of Electoral Areas	Census Block Code	Name of Electoral Areas	Census Block Code		Male	Female	Total	Male	Female	Total
	(Combined) (P)	Pindi Kahwalan	257021205	-	-	0	432	267	699			
		Sahdray	257021206	-	-	0	300	227	527			
72 Total				-	-	-	1114	720	1834	2	2	4
73	73-Govt.Boys H/S Dhamthal. (Combined) (P)	Alamiana	257021202	-	-	0	189	138	327	2	1	3
		Dhamthal	257021207	-	-	0	405	258	663			
		Dhamthal	257021208	-	-	0	249	175	424			
73 Total				-	-	-	843	571	1414	2	1	3
74	74-Govt.Girls H/S Dhamthal. (Combined) (P)	Dhamthal	257021209	-	-	0	476	314	790	1	1	2
		Dhamthal	257021210	-	-	0	259	221	480			
74 Total				-	-	-	735	535	1270	1	1	2
75	75-Govt.Boys H/S Dhamthal. (Male) (P)	Dhamthal	257021211	-	-	0	430	0	430	4	0	4
		Dhamthal	257021212	-	-	0	446	0	446			
		Dhamthal	257021213	-	-	0	517	0	517			
		Dhamthal	257021214	-	-	0	339	0	339			
		Dhamthal	257021215	-	-	0	54	0	54			
		Dhamthal	257021216	-	-	0	50	0	50			
		Dhamthal	257021217	-	-	0	18	0	18			
75 Total				-	-	-	1854	0	1854	4	0	4
76	76-Govt. Boys H/S Dhamthal. (Female) (P)	Dhamthal	257021211	-	-	0	0	337	337	0	3	3
		Dhamthal	257021212	-	-	0	0	298	298			
		Dhamthal	257021213	-	-	0	0	350	350			
		Dhamthal	257021214	-	-	0	0	255	255			
		Dhamthal	257021215	-	-	0	0	44	44			
		Dhamthal	257021216	-	-	0	0	37	37			
		Dhamthal	257021217	-	-	0	0	80	80			
76 Total				-	-	-	0	1401	1401	0	3	3
77	77-Govt.Girls Elementry School Sarjal. (Combined) (P)	Atto Wali	257021301	-	-	0	120	61	181	2	1	3
		Sarjal	257021305	-	-	0	163	132	295			
		Sarjal	257021306	-	-	0	598	385	983			
77 Total				-	-	-	881	578	1459	2	1	3
	78-Govt.Girls Elementry	Sammon Wali	257021303	-	-	0	288	169	457			

Muhammad Yousaf Aujla
District Returning Officer,
Narowal

Muhammad Saleem Sheikh
RO, PP-08 NW-1

Sr. No.	No. and Name of Polling Station	In Case of Rural Areas		In Case of Urban Areas		S. No. of voters on the electoral roll in case electoral area is bifurcated	Number of voters assigned to polling station			Number of polling booths		
		Name of Electoral Areas	Census Block Code	Name of Electoral Areas	Census Block Code		Male	Female	Total	Male	Female	Total
78	78-Govt.Girls Elementary School Sangyal. (Combined) (P)	Puro-Wali	257021304	-	-	0	93	64	157	2	2	4
		Sangial	257021308	-	-	0	436	330	766			
		Sangial	257021309	-	-	0	283	193	476			
78 Total				-	-	-	1100	756	1856	2	2	4
79	79-Govt.P/S Sangial. (Combined) (P)	Sangial	257021307	-	-	0	576	425	1001	1	1	2
79 Total				-	-	-	576	425	1001	1	1	2
80	80-Govt.Boys H/S Darman.(Male) (P)	Darman	257030101	-	-	0	481	0	481	4	0	4
		Darman	257030102	-	-	0	392	0	392			
		Darman	257030103	-	-	0	339	0	339			
		Darman	257030104	-	-	0	604	0	604			
80 Total				-	-	-	1816	0	1816	4	0	4
81	81-Govt.Girls H/S Darman.(Female) (P)	Darman	257030101	-	-	0	0	402	402	0	3	3
		Darman	257030102	-	-	0	0	325	325			
		Darman	257030103	-	-	0	0	254	254			
		Darman	257030104	-	-	0	0	507	507			
81 Total				-	-	-	0	1488	1488	0	3	3
82	82-Govt. P/S Nawan Pind (Combined) (P)	Nawan pind	257030105	-	-	0	746	561	1307	1	1	2
82 Total				-	-	-	746	561	1307	1	1	2
83	83-Govt.Girls P/S Balal Nagar (Combined) (P)	Pandori-Ghotran.	257030201	-	-	0	78	42	120	2	1	3
		Khothi-Ghotran.	257030202	-	-	0	129	81	210			
		Balal Nagar	257030204	-	-	0	405	221	626			
		Gharghal Barahmana	257031703	-	-	0	256	181	437			
83 Total				-	-	-	868	525	1393	2	1	3
84	84-Govt.Girls P/S Dingha-Narian-Pur (Combined) (P)	Dingha-Narian-pur	257030203	-	-	0	423	328	751	2	1	3
		Tarkwal.	257031705	-	-	0	268	208	476			
		Fatha-pur-Ghotran	257031706	-	-	0	71	45	116			
84 Total				-	-	-	762	581	1343	2	1	3
85	85-Govt.Boys P/S Ghumrola(Male) (P)	Ghumrola	257030301	-	-	0	501	0	501	3	0	3
		Ghumrola	257030302	-	-	0	400	0	400			

District Officer
 District Office
 Naranval

Muhammad Saleem Sheikh
 RO, PP-46 NWL-I

Sr. No.	No. and Name of Polling Station	In Case of Rural Areas		In Case of Urban Areas		S. No. of voters on the electoral roll in case electoral area is bifurcated	Number of voters assigned to polling station			Number of polling booths		
		Name of Electoral Areas	Census Block Code	Name of Electoral Areas	Census Block Code		Male	Female	Total	Male	Female	Total
	Ghumrola (Male) (P)	Ghumrola	257030303	-	-	0	800	0	800			
85 Total				-	-	-	1701	0	1701	3	0	3
86	86-Govt.Girls P/S Ghumrola (Female) (P)	Ghumrola	257030301	-	-	0	0	351	351	0	2	2
		Ghumrola	257030302	-	-	0	0	267	267			
		Ghumrola	257030303	-	-	0	0	545	545			
86 Total				-	-	-	0	1163	1163	0	2	2
87	87-Govt.Boys P/S Jarpal (Combined) (P)	Lohaal.	257030304	-	-	0	77	59	136	1	1	2
		Mangotian	257030904	-	-	0	101	78	179			
		Pindori Viran	257030905	-	-	0	21	16	37			
		Chack Suraj	257031002	-	-	0	191	115	306			
87 Total				-	-	-	390	268	658	1	1	2
88	88-Govt.P/S Bhattli (Combined) (P)	Dander	257030401	-	-	0	184	133	317	2	1	3
		Chak Bura	257030403	-	-	0	199	123	322			
		Chak Bhego(BC)	257030501	-	-	0	11	5	16			
		Bhatli kalan	257030505	-	-	0	512	368	880			
88 Total				-	-	-	906	629	1535	2	1	3
89	89-Govt.Girls E/S Jhang (Combined) (P)	Makh Wal	257030402	-	-	0	315	237	552	2	1	3
		Sargala	257030404	-	-	0	108	64	172			
		Chak Nahala	257030502	-	-	0	163	101	264			
		Uddowal(BC)	257030503	-	-	0	0	0	0			
		Jhang	257030504	-	-	0	383	257	640			
89 Total				-	-	-	969	659	1628	2	1	3
90	90-Govt.Girls P/S Sadghal. (Combined) (P)	Sadgal	257031102	-	-	0	479	384	863	2	1	3
		Danwal.	257031602	-	-	0	373	318	691			
90 Total				-	-	-	852	702	1554	2	1	3
91	91-Govt.Boys P/S Jatwal Kalan (Combined) (P)	Jatwal Khurd	257030601	-	-	0	230	140	370	2	1	3
		Jatwal Kalan	257030602	-	-	0	468	310	778			
		Jatwal Manjla	257030603	-	-	0	203	113	316			
91 Total				-	-	-	901	563	1464	2	1	3
92	92-Govt High School Dalra (Male) (P)	Dalra	257030604	-	-	0	265	0	265			
		Dalra	257030605	-	-	0	70	0	70			

Muhammad Saleem Sheikh
District Returning Officer.
Narowal

Muhammad Saleem Sheikh
RO, PP-46 NWL-I
22/6/18

Sr. No.	No. and Name of Polling Station	In Case of Rural Areas		In Case of Urban Areas		S. No. of voters on the electoral roll in case electoral area is bifurcated	Number of voters assigned to polling station			Number of polling booths		
		Name of Electoral Areas	Census Block Code	Name of Electoral Areas	Census Block Code		Male	Female	Total	Male	Female	Total
92	92-Govt.H/S Dalra (Male) (P)	Dalra	257030606	-	-	0	627	0	627	2	0	2
		Dalra	257030607	-	-	0	84	0	84			
92 Total				-	-	-	1046	0	1046	2	0	2
93	93-Govt.H/S Dalra. (Female) (P)	Dalra	257030604	-	-	0	0	178	178	0	2	2
		Dalra	257030605	-	-	0	0	45	45			
		Dalra	257030606	-	-	0	0	457	457			
		Dalra	257030607	-	-	0	0	80	80			
93 Total				-	-	-	0	760	760	0	2	2
94	94-Govt.Boys P/S Dhudham Kalan (Combined) (P)	Dhudham Kalan	257030608	-	-	0	458	281	739	2	1	3
		Dhudham Khurd	257030609	-	-	0	294	189	483			
94 Total				-	-	-	752	470	1222	2	1	3
95	95-Govt.Girls P/S Kohlian (Combined) (P)	Baeri Kalan	257030703	-	-	0	234	160	394	2	1	3
		Bangor Kalan	257030704	-	-	0	259	165	424			
		Kohlian	257030708	-	-	0	361	287	648			
		Sasswan	257030709	-	-	0	265	145	410			
95 Total				-	-	-	1119	757	1876	2	1	3
96	96-Govt. Girls Primary School Badala Gujran. (Combined)	Sapwal	257030701	-	-	0	161	107	268	2	1	3
		Badala Gujran.	257030702	-	-	0	275	189	464			
		Chamiana Klan	257030705	-	-	0	97	77	174			
		Chamiana Khurd.	257030706	-	-	0	190	118	308			
		Shoohal	257030707	-	-	0	109	77	186			
96 Total				-	-	-	832	568	1400	2	1	3
97	97-Basic Health Unit Taara Pur (Male)	Pind-Bholian	257030801	-	-	0	422	0	422	2	0	2
		Baghor-Khurd	257030802	-	-	0	252	0	252			
		Tara-pur	257030803	-	-	0	314	0	314			
		Bhoia-Khurd	257030807	-	-	0	130	0	130			
97 Total				-	-	-	1118	0	1118	2	0	2
98	98-Govt.Girls P/S Tara-Pur (Female) (P)	Pind-Bholian	257030801	-	-	0	0	232	232	0	2	2
		Baghor-Khurd	257030802	-	-	0	0	206	206			
		Tara-pur	257030803	-	-	0	0	231	231			
		Bhoia-Khurd	257030807	-	-	0	0	81	81			

Muhammad Younis
 District Returning Officer,
 Narwal

Muhammad Saleem Sheikh
 RO, PR-46 NWL-I

R/o PR-46 22/6/22

Sr. No.	No. and Name of Polling Station	In Case of Rural Areas		In Case of Urban Areas		S. No. of voters on the electoral roll in case electoral area is bifurcated	Number of voters assigned to polling station			Number of polling booths		
		Name of Electoral Areas	Census Block Code	Name of Electoral Areas	Census Block Code		Male	Female	Total	Male	Female	Total
98 Total				-	-	-	0	750	750	0	2	2
99	99-Govt.Girls P/S Pind-Burhumnah. (Male) (P)	Fatha-Ghar.	257030804	-	-	0	312	0	312	2	0	2
		Bhagwan-pur	257030805	-	-	0	411	0	411			
		Pind-Barhamanan	257030806	-	-	0	503	0	503			
99 Total				-	-	-	1226	0	1226	2	0	2
100	100-Govt.P/S Pind-Burhumnah. (Female) (P)	Fatha-Ghar.	257030804	-	-	0	0	207	207	0	2	2
		Bhagwan-pur	257030805	-	-	0	0	264	264			
		Pind-Barhamanan	257030806	-	-	0	0	373	373			
100 Total				-	-	-	0	844	844	0	2	2
101	101-Govt. Boys E/S Barri Minhasan. (Combined) (P)	Barri Minhasan	257030901	-	-	0	898	668	1566	2	2	4
		Barri Minhasan	257030902	-	-	0	130	99	229			
101 Total				-	-	-	1028	767	1795	2	2	4
102	102-Govt.Girls P/S Hamral. (Combined) (P)	Hamral.	257030903	-	-	0	867	644	1511	2	1	3
102 Total				-	-	-	867	644	1511	2	1	3
103	103-Govt.E/S Lagwal. (Combined) (P)	Jhumian Minhasan	257030906	-	-	0	244	170	414	2	2	4
		Lagwal.	257031001	-	-	0	861	675	1536			
103 Total				-	-	-	1105	845	1950	2	2	4
104	104-Govt.Girls P/S Jarpal. (Male) (P)	Jarpal	257031003	-	-	0	762	0	762	3	0	3
		Jarpal	257031004	-	-	0	473	0	473			
104 Total				-	-	-	1235	0	1235	3	0	3
105	105-Govt.Girls P/S Jarpal. (Female) (P)	Jarpal	257031003	-	-	0	0	630	630	0	2	2
		Jarpal	257031004	-	-	0	0	359	359			
105 Total				-	-	-	0	989	989	0	2	2
106	106-Govt.Girls H/S Chak - Doula. (Combined) (P)	Chak-Doula	257031101	-	-	0	433	305	738	2	1	3
		Lessor-Manjhla	257031905	-	-	0	503	338	841			
		Lessor-Manjhla	257031906	-	-	0	6	3	9			
106 Total				-	-	-	942	646	1588	2	1	3
107	107-Govt.Girls P/S Badwal. (Combined) (P)	Badwal	257031103	-	-	0	553	402	955	2	1	3
		Mahlwan	257031104	-	-	0	341	253	594			
107 Total				-	-	-	894	655	1549	2	1	3

District Election Officer
 District Polling Officer
 Marhal

Muhammad Saleem Sheikh
 RO, PP-46 NWL-I

R.O.P. 96 22/6/18

Sr. No.	No. and Name of Polling Station	In Case of Rural Areas		In Case of Urban Areas		S. No. of voters on the electoral roll in case electoral area is bifurcated	Number of voters assigned to polling station			Number of polling booths		
		Name of Electoral Areas	Census Block Code	Name of Electoral Areas	Census Block Code		Male	Female	Total	Male	Female	Total
108	108-Govt. Girls P/S Pargwal (Combined) (P)	Pargwal	257031201	-	-	0	456	355	811	2	1	3
		Jajial	257031202	-	-	0	288	178	466			
		Jajial	257031203	-	-	0	158	121	279			
108 Total				-	-	-	902	654	1556	2	1	3
109	109-Govt.H/S Bara Pind.(Male)	Bara Pind	257031204	-	-	0	1230	0	1230	3	0	3
109 Total				-	-	-	1230	0	1230	3	0	3
110	110-Govt H/S Bara-Pind(Female)	Bara Pind	257031204	-	-	0	0	1035	1035	0	2	2
110 Total				-	-	-	0	1035	1035	0	2	2
111	111-Govt.Girls P/S Sadwal (Combined) (P)	Barkhanian	257031301	-	-	0	377	301	678	2	2	4
		Sadwal.	257031304	-	-	0	556	461	1017			
111 Total				-	-	-	933	762	1695	2	2	4
112	112-Govt. Boys H/S Luhara. (Male) (P)	Oppian	257030106	-	-	0	424	0	424	3	0	3
		Nahar	257031302	-	-	0	241	0	241			
		Khali	257031305	-	-	0	260	0	260			
		Luhara	257031306	-	-	0	459	0	459			
112 Total				-	-	-	1384	0	1384	3	0	3
113	113-Govt. Boys H/S Luhara. (Female) (P)	Oppian	257030106	-	-	0	0	387	387	0	2	2
		Nahar	257031302	-	-	0	0	152	152			
		Khali	257031305	-	-	0	0	185	185			
		Luhara	257031306	-	-	0	0	382	382			
113 Total				-	-	-	0	1106	1106	0	2	2
114	114-Govt.Girls P/S Saincha. (Combined) (P)	Saincha	257031307	-	-	0	528	330	858	2	1	3
		Checharwali	257031912	-	-	0	173	148	321			
		Checharwali	257031913	-	-	0	5	3	8			
114 Total				-	-	-	706	481	1187	2	1	3
115	115-Govt. Girls PS Talan (Combined)	Talan	257031303	-	-	0	471	365	836	1	1	2
115 Total				-	-	-	471	365	836	1	1	2
116	116-Govt.Girls P/S	Dungharay-Khurd	257031401	-	-	0	247	180	427	1	1	2

Muhammad Saleem Sheikh
 District Returning Officer,
 Rawalpindi

Muhammad Saleem Sheikh
 RO, PP-46 NWL-I

R.O PP-46 22/6/18

Sr. No.	No. and Name of Polling Station	In Case of Rural Areas		In Case of Urban Areas		S. No. of voters on the electoral roll in case electoral area is bifurcated	Number of voters assigned to polling station			Number of polling booths		
		Name of Electoral Areas	Census Block Code	Name of Electoral Areas	Census Block Code		Male	Female	Total	Male	Female	Total
116	Dungharay-Khurd.	Dungharay-Kalan.	257031402	-	-	0	358	279	637	1	1	2
116 Total				-	-	-	605	459	1064	1	1	2
117	117-Govt. Boys P/S Pindi-Porbeian (Combined) (P)	Pindi-Porbeian	257031403	-	-	0	949	709	1658	2	1	3
117 Total				-	-	-	949	709	1658	2	1	3
118	118-Govt.Girls P/S Parerra. (Combined) (P)	Parerra.	257031404	-	-	0	485	384	869	1	1	2
		Parerra.	257031405	-	-	0	99	86	185			
118 Total				-	-	-	584	470	1054	1	1	2
119	119-Govt.Girls P/S Mohlan (Combined) (P)	Mohlan	257031406	-	-	0	49	35	84	2	2	4
		Mohlan	257031407	-	-	0	512	353	865			
		Mohlan	257031408	-	-	0	449	347	796			
119 Total				-	-	-	1010	735	1745	2	2	4
120	120-Govt.Girls primary school , berra kalan. (Combined) (P)	Bhoya-kalan	257031501	-	-	0	312	215	527	2	1	3
		Bhoi	257031502	-	-	0	234	133	367			
		Bhara-Kalan	257031503	-	-	0	403	256	659			
120 Total				-	-	-	949	604	1553	2	1	3
121	121-Govt.Girls P/S Jangochak (Combined) (P)	Bhara-Khurd.	257031504	-	-	0	277	177	454	2	1	3
		Jangochak	257031505	-	-	0	372	269	641			
		Dandot	257031506	-	-	0	360	256	616			
		Gular BC	257031507	-	-	0	0	0	0			
121 Total				-	-	-	1009	702	1711	2	1	3
122	122-Govt.Girls E/S Kokial-Khurd (Combined) (P)	Kokial-Khurd	257031601	-	-	0	387	299	686	2	1	3
		Kokial-Kalan	257031603	-	-	0	277	199	476			
		Kokial-Majala	257031604	-	-	0	172	141	313			
122 Total				-	-	-	836	639	1475	2	1	3
123	123-Govt. P/S Bharri. (Combined) (P)	Bharri.	257031701	-	-	0	552	325	877	2	1	3
123 Total				-	-	-	552	325	877	2	1	3
124	124-Govt. Girls PS Thakar Dawarah(Combined)	Thakar Dawarah.	257031702	-	-	0	414	243	657	2	1	3
		Jhumnian Gujran	257031704	-	-	0	375	276	651			
124 Total				-	-	-	789	519	1308	2	1	3

Muhammad Yousaf Aujla
District Returning Officer
Narowal

Muhammad Saleem Sheikh

R.O. PP-46 NWLT

R.O. PP-46 NWLT 22/6/18

Sr. No.	No. and Name of Polling Station	In Case of Rural Areas		In Case of Urban Areas		S. No. of voters on the electoral roll in case electoral area is bifurcated	Number of voters assigned to polling station			Number of polling booths		
		Name of Electoral Areas	Census Block Code	Name of Electoral Areas	Census Block Code		Male	Female	Total	Male	Female	Total
125	125-Govt.Girls P/S Bherr. (Combined) (P)	Bheer	257031801	-	-	0	511	365	876	1	1	2
		Bheer	257031802	-	-	0	156	78	234			
125 Total				-	-	-	667	443	1110	1	1	2
126	126-Govt. Girls P/S Nagwal. (Combined) (P)	Bery Khurd	257031803	-	-	0	270	166	436	2	1	3
		Nagwal.	257031805	-	-	0	503	363	866			
126 Total				-	-	-	773	529	1302	2	1	3
127	127-Govt.Girls P/S Niki Gujran. (Combined) (P)	Tarangra.	257031804	-	-	0	239	113	352	1	1	2
		Niki Gujran	257031806	-	-	0	374	216	590			
127 Total				-	-	-	613	329	942	1	1	2
128	128-Govt.Girls P/S Karyal (Combined) (P)	Jaindar	257031901	-	-	0	513	304	817	2	2	4
		Raghala	257031902	-	-	0	218	154	372			
		Karyal	257031903	-	-	0	380	262	642			
128 Total				-	-	-	1111	720	1831	2	2	4
129	129-Govt.Boys H/S Lasser - Kalan. (Male) (P)	Lasser-Khurd	257031904	-	-	0	240	0	240	3	0	3
		Lasser-Kalan	257031907	-	-	0	211	0	211			
		Lasser-Kalan	257031908	-	-	0	20	0	20			
		Lasser-Kalan	257031909	-	-	0	234	0	234			
		Lasser-Kalan	257031910	-	-	0	341	0	341			
		Lasser-Kalan	257031911	-	-	0	205	0	205			
129 Total				-	-	-	1251	0	1251	3	0	3
130	130-Govt.Boys H/S Lasser - Kalan. (Female) (P)	Lasser-Khurd	257031904	-	-	0	0	180	180	0	2	2
		Lasser-Kalan	257031907	-	-	0	0	163	163			
		Lasser-Kalan	257031908	-	-	0	0	11	11			
		Lasser-Kalan	257031909	-	-	0	0	180	180			
		Lasser-Kalan	257031910	-	-	0	0	239	239			
		Lasser-Kalan	257031911	-	-	0	0	200	200			
130 Total				-	-	-	0	973	973	0	2	2
131	131-Govt.Girls P/S Saleh-pur (Combined) (P)	Saleh-Pur	257032001	-	-	0	362	229	591	1	1	2
		Dala-Gujran.	257032005	-	-	0	319	254	573			
131 Total				-	-	-	681	483	1164	1	1	2
132	132-Govt.Girls P/S Banhal.	Jalal-pur	257032002	-	-	0	370	277	647	1	1	2

Muhammad Yousaf
District Returning Officer,
Narwal

Muhammad Saleem Sheikh
RO, BP-46 NWL-I
R.O. 22/6/18

Sr. No.	No. and Name of Polling Station	In Case of Rural Areas		In Case of Urban Areas		S. No. of voters on the electoral roll in case electoral area is bifurcated	Number of voters assigned to polling station			Number of polling booths		
		Name of Electoral Areas	Census Block Code	Name of Electoral Areas	Census Block Code		Male	Female	Total	Male	Female	Total
132	(Combined) (P)	Banhal	257032007	-	-	0	454	326	780	2	1	3
132 Total				-	-	-	824	603	1427	2	1	3
133	133-Govt.Girls P/S Sahluwali (Combined) (P)	Sahluwali	257032003	-	-	0	338	249	587	2	1	3
		Jaghal	257032004	-	-	0	413	246	659			
		Dura-Pur	257032006	-	-	0	65	41	106			
133 Total				-	-	-	816	536	1352	2	1	3
134	134-Govt.Girls P/S Aziz-pur (Combined) (P)	Aziz-pur	257032008	-	-	0	667	425	1092	1	1	2
134 Total				-	-	-	667	425	1092	1	1	2
135	135-Govt.Girls P/S Chakre (Combined) (P)	Chakre	257032009	-	-	0	560	466	1026	2	2	4
		Chakre	257032010	-	-	0	372	273	645			
135 Total				-	-	-	932	739	1671	2	2	4
136	136-Govt.Boys P/S Shaikhpur / Chahar (Combined) (P)	Shaikhpur-veran.	257032101	-	-	0	307	209	516	2	2	4
		Shaikhpur-Abad	257032102	-	-	0	296	220	516			
		Chakra.	257032105	-	-	0	354	306	660			
136 Total				-	-	-	957	735	1692	2	2	4
137	137-Govt.H/S Rambari. (Combined) (P)	Rambari	257032103	-	-	0	724	567	1291	1	1	2
137 Total				-	-	-	724	567	1291	1	1	2
138	138-Govt. Girls P/S Chanda. (Combined) (P)	Chanda.	257032104	-	-	0	751	603	1354	2	1	3
138 Total				-	-	-	751	603	1354	2	1	3
139	139-Govt.P/S Barwal (Combined) (P)	Chahar.	257032106	-	-	0	262	223	485	2	1	3
		Barwal.	257032107	-	-	0	545	339	884			
139 Total				-	-	-	807	562	1369	2	1	3
140	140-Govt.Girls H/S Satheyala (Combined) (P)	Satheyala.	257032201	-	-	0	414	289	703	2	2	4
		Satheyala	257032202	-	-	0	657	452	1109			
140 Total				-	-	-	1071	741	1812	2	2	4
141	141-Govt.Boys H/S Satheyala (Combined) (P)	Satheyala	257032203	-	-	0	512	363	875	1	1	2
		Dhalora	257032208	-	-	0	215	135	350			
141 Total				-	-	-	727	498	1225	1	1	2

District Election Officer
 Jhalawar

Muhammad Saleem Sheikh
 RO, PP-46 NWL-I

R.O. PP-46: 22/6/18

Sr. No.	No. and Name of Polling Station	In Case of Rural Areas		In Case of Urban Areas		S. No. of voters on the electoral roll in case electoral area is bifurcated	Number of voters assigned to polling station			Number of polling booths		
		Name of Electoral Areas	Census Block Code	Name of Electoral Areas	Census Block Code		Male	Female	Total	Male	Female	Total
142	142-Govt.Girls P/S Dhala (Combined) (P)	Dhali	257032204	-	-	0	284	205	489	1	1	2
		Dhala	257032205	-	-	0	388	275	663			
142 Total				-	-	-	672	480	1152	1	1	2
143	143-Govt.Girls P/S Bhagwal. (Combined) (P)	Kotli Jeewa	257032206	-	-	0	97	62	159	1	1	2
		Bhagwal	257032207	-	-	0	369	299	668			
143 Total				-	-	-	466	361	827	1	1	2
144	144-Govt.H/S Jabaal (Combined) (P)	Jabal.	257032209	-	-	0	558	408	966	1	1	2
		Jabal.	257032210	-	-	0	297	226	523			
144 Total				-	-	-	855	634	1489	1	1	2
Grand Total							112577	82146	194723	234	167	401

CERTIFICATE

It is hereby certified:-

1. That No Electoral Area forming part of Constituency is left out.
2. That all the polling stations are with in the radius of two KM/from the residence of the voters.
3. That correct assignment of voters has been given against each polling station and total voters at each electoral area have been checked their correctness.
4. That all the buildings of polling stations were got verified by the committee and are in operative condition.
5. No polling station is located out side the boundaries of the constituency.

Dated:21/06/2018

Muhammad Yousaf Ayub
 Returning Officer,
 PP-46 NAROWAL-I


Y. Ghal
 RETURNING OFFICER,
 PP-46 NAROWAL-I
 MUHAMMAD SALEEM SHEIKH
 CIVIL JUDGE 1st/R.O PP-46
 NWL-I ZAFARWAL
22-06-18


Y. Ghal
 RETURNING OFFICER,
 PP-46 NAROWAL-I
22-06-18

CERTIFICATE

It is hereby certified that:

- 1. No Electoral Area forming part of Constituency has been left out.*
- 2. Correct assignment of voters has been made against each polling station and total voters assigned against each electoral area have been duly checked.*
- 3. All the buildings of polling stations have been got verified and are in operative condition.*
- 4. No Electoral Area forming part of any other Constituency has been included in this constituency and that no electoral area of this constituency has been included in any other constituency.*
- 5. No polling station is located outside the boundaries of this constituency.*


Muhammad Saleem Sheikh
RO, PP-46 NWL-I


Muhammad Yousaf
District & Sessions Judge
District Returning Officer.
Narowal