

don't be this guy

automated avalanche
danger advisories

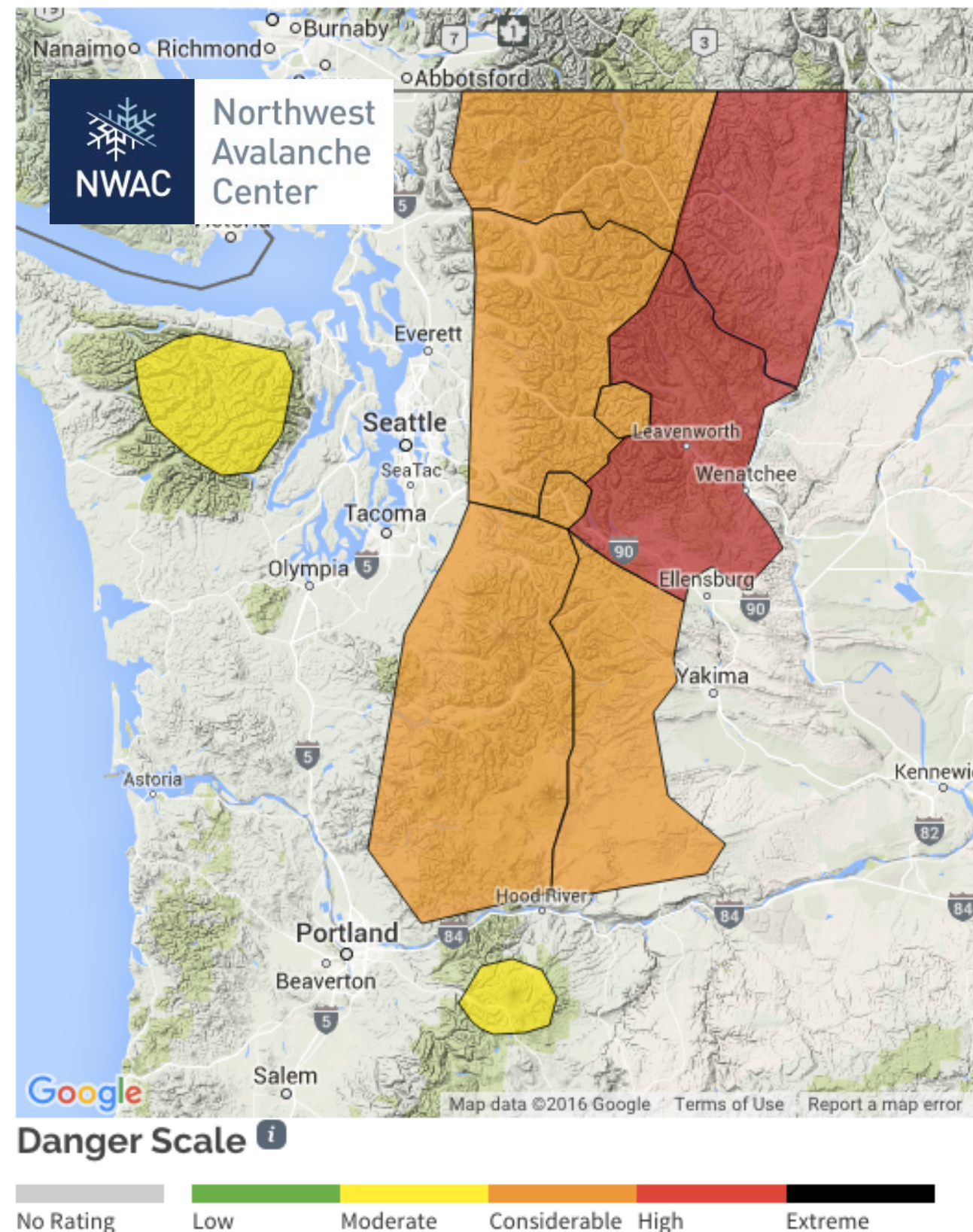


Photo: Mark Gallup

Map: NW Avalanche Center

SNOTELIER

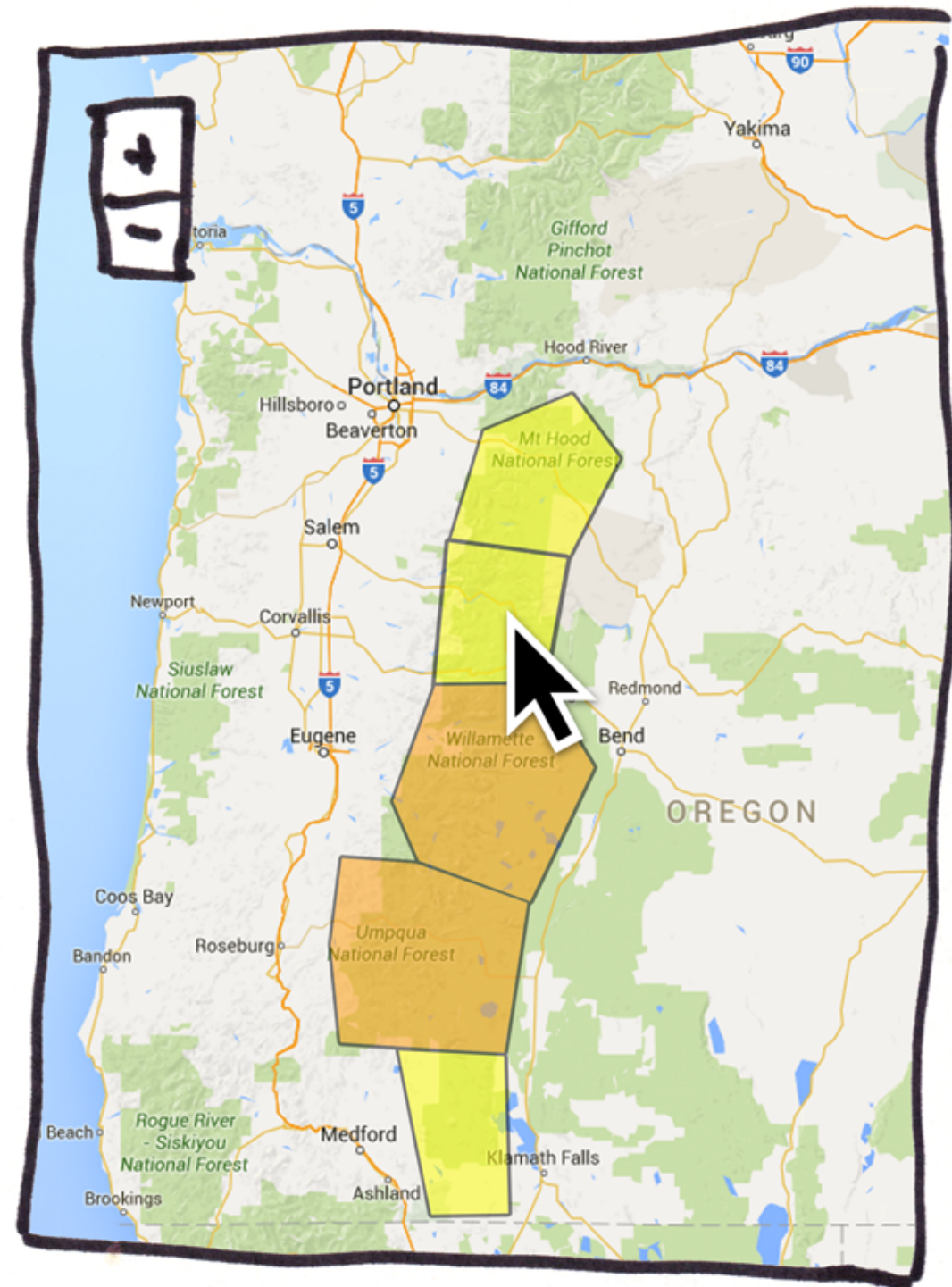
about · github

selected area:
SANTIAM PASS

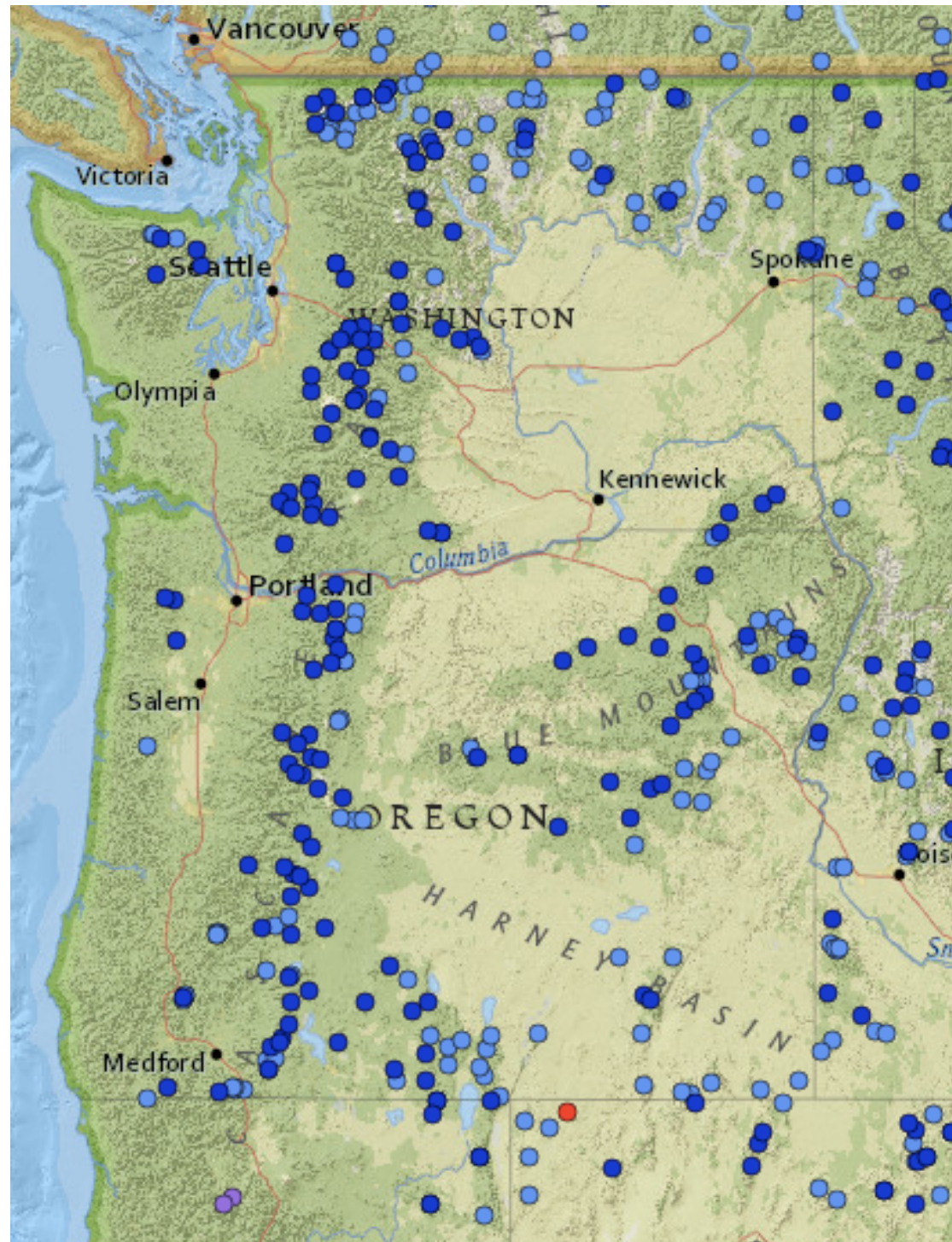
danger level:

MODERATE
65% confidence

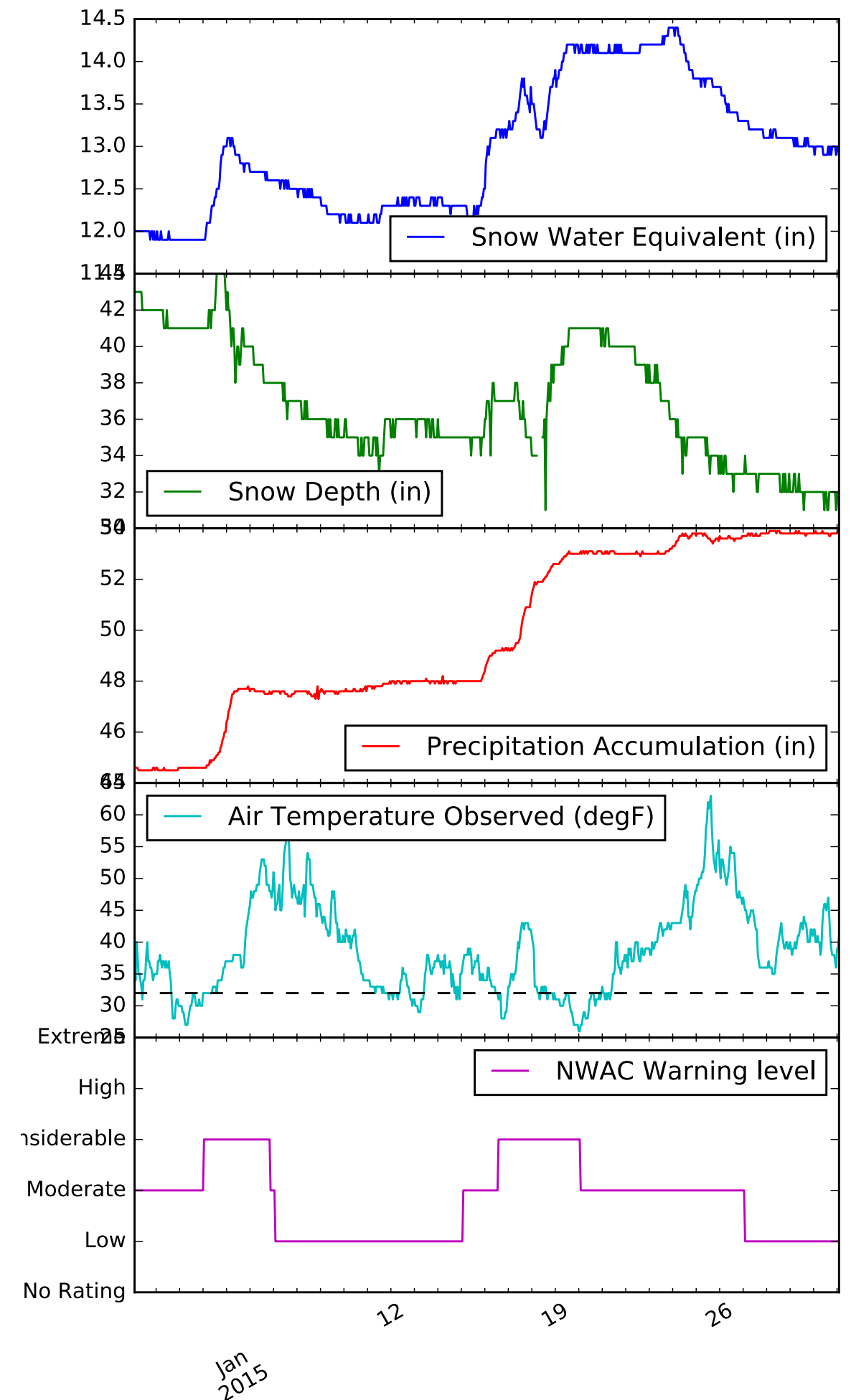
view data?
.....



USDA SNOTEL



measure snowpack properties once per hour



Algorithm Strategy

- Labels from NWAC: ~daily reports from 2.5 seasons and 10 geographic regions
- Data from SNOTEL: 75 sites in WA, 81 in OR, hourly snow depth, density, temperature
- Transform to basis of avalanche-predictive factors: multi-day precipitation, temperature swings
- Train and validate model on appropriate subsets (hope for logistic regression)