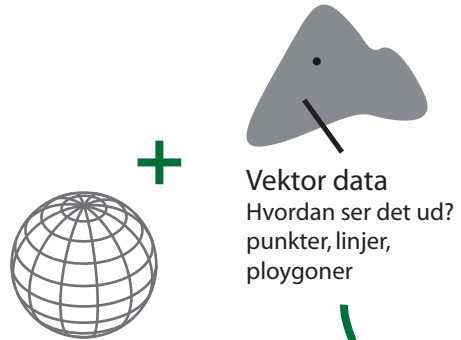


GIS Data (forenklet)



Geografisk data
Hvor er det henne?
x, y (og z),
projektion


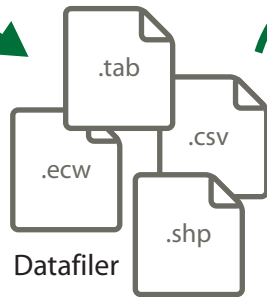
Vektor data
Hvordan ser det ud?
punkter, linjer,
polygoner



Raster data
'Pixels' som i en foto
plus attributter f.eks
1,2,3,4 eller RGB

bcszcb	vhsvz	zgfildth	rfidshj	regfdrzrhgff
bcszshj	214	saaf	dfgdfh	dfgdfdfgdfg
dth	45	dfgdfgda	dfgdfgda	dfgdfgda
jkhdca	25	saaf	zscrs	saaf
saaf	12	jkhdca	jkhdca	dfgdfdfgdfg
jkhdca	5	dfgdfdfg	saaf	dth
zscrs	315	dfgdfgda	zscrs	dfgdfgda
dfgdfgda	432	jkhdca	jkhdca	jkhdca
zscrs	13	dth	zscrs	zscrs
saaf	5634	saaf	dfgdfgda	jkhdca
jkhdca	47	dfgdfgda	saaf	dfgdfdfgdfg
dth	373	zscrs	jkhdca	saaf

Attributter
hvad er det for noget -
f.eks. navn, yndlings farve, antal arme



QGIS program

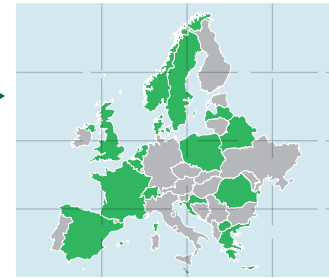


Style
Farve, størrelse, etiketter

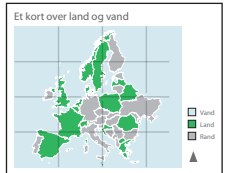


$$+ \left(\frac{\text{Veje (0) / 2 + (sum)(k=1..inf)}{(a(k) \cos kx + b(k) \sin kx)} \right)$$

Data analysis



KORT



Billedefil
.jpg
.pdf
.png
...

bcszcb	vhsvz	zgfildth	rfidshj	regfdrzrhgff
bcszshj	214	saaf	dfgdfh	dfgdfdfgdfg
dth	45	dfgdfgda	dfgdfgda	dfgdfgda
jkhdca	25	saaf	zscrs	saaf
saaf	12	jkhdca	jkhdca	dfgdfdfgdfg
jkhdca	5	dfgdfdfg	saaf	dth
zscrs	315	dfgdfgda	zscrs	dfgdfgda
dfgdfgda	432	jkhdca	jkhdca	jkhdca
zscrs	13	dth	zscrs	zscrs
saaf	5634	saaf	dfgdfgda	jkhdca
jkhdca	47	dfgdfgda	saaf	dfgdfdfgdfg
dth	373	zscrs	jkhdca	saaf

Data



Databehandlingsprogram
Excel m.m.