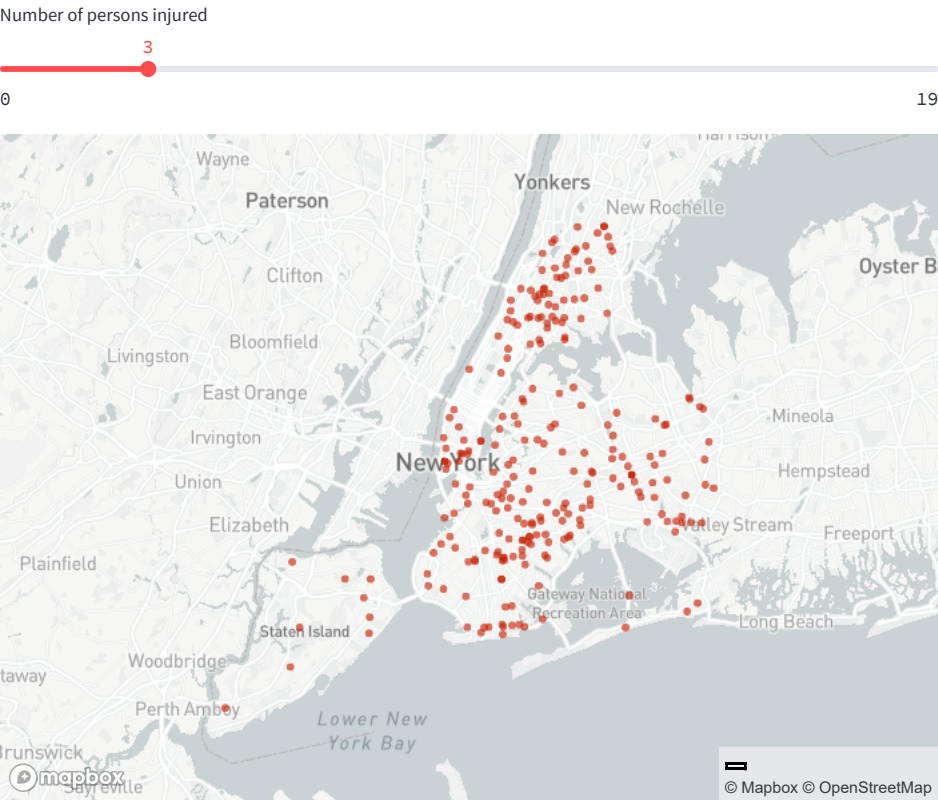


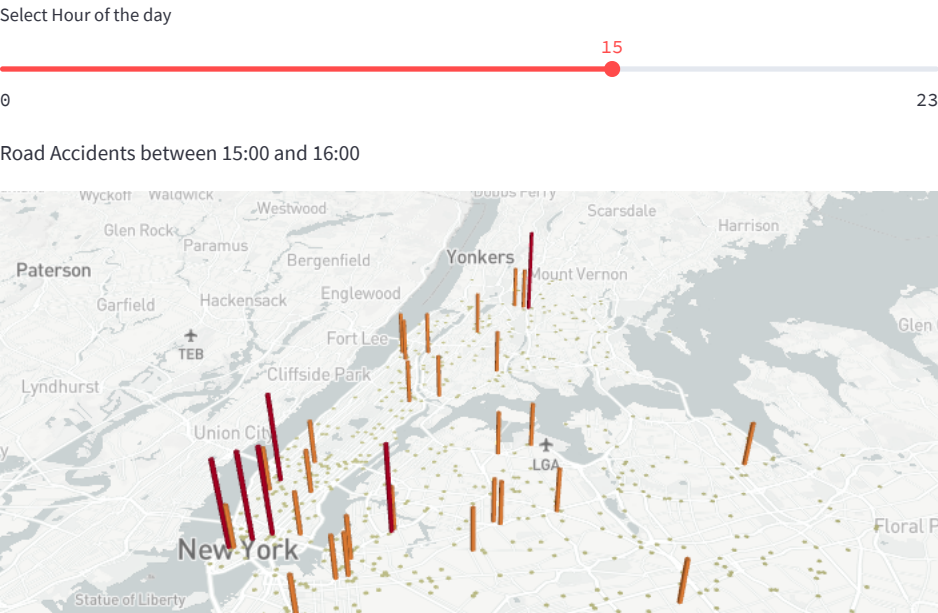
New York City - Road Accident Analysis

Dashboard designed to analyze Road Accidents in New York City

Areas where most people are injured



Number of accidents occuring during a given time of the day



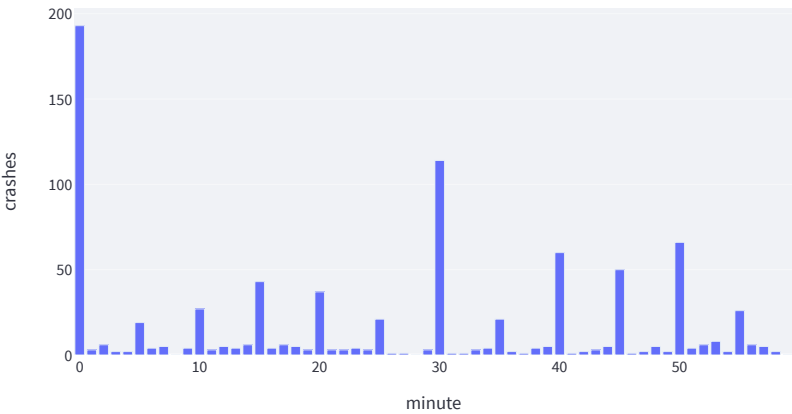


☒ Show raw data

Raw data by minute between 15:00 and 16:00

	date/time	borough	zip_code	latitude	longitude	location	or
222	2016-07-30T15:40:00	<NA>	<NA>	40.6828	-73.9725	POINT (-73.97247 40.68279)	AT
228	2016-08-06T15:15:00	BRONX	10,470.0000	40.9028	-73.8554	POINT (-73.855385 40.902847)	<N
231	2016-08-17T15:15:00	<NA>	<NA>	40.6602	-73.9535	POINT (-73.95351 40.66018)	RC
269	2016-08-03T15:51:00	<NA>	<NA>	40.6970	-73.9788	POINT (-73.978836 40.69699)	MI
276	2016-08-11T15:40:00	<NA>	<NA>	40.7714	-73.7393	POINT (-73.73933 40.771355)	LI
282	2016-08-08T15:58:00	BRONX	10,467.0000	40.8784	-73.8703	POINT (-73.870346 40.87835)	EA
297	2016-07-28T15:20:00	<NA>	<NA>	40.6791	-73.8633	POINT (-73.86329 40.679073)	DF
298	2016-08-13T15:20:00	<NA>	<NA>	40.6404	-73.8970	POINT (-73.89702 40.640373)	AV
299	2016-08-10T15:30:00	<NA>	<NA>	40.7508	-73.9684	POINT (-73.96843 40.75076)	<N
333	2016-08-16T15:30:00	<NA>	<NA>	40.7136	-74.0091	POINT (-74.0091 40.7136)	CF

Breakdown by minute between 15:00 and 16:00



Top 5 affected streets by class

Affected Class

Motorists

	on_street_name	injur
4517	BRUCKNER EXPRESSWAY	18
14218	GRAND CONCOURSE	10
10054	MAJOR DEEGAN EXPRESSWAY	9
13675	LONG ISLAND EXPRESSWAY	7
7984	GRAND CENTRAL PARKWAY	7

Made with Streamlit

