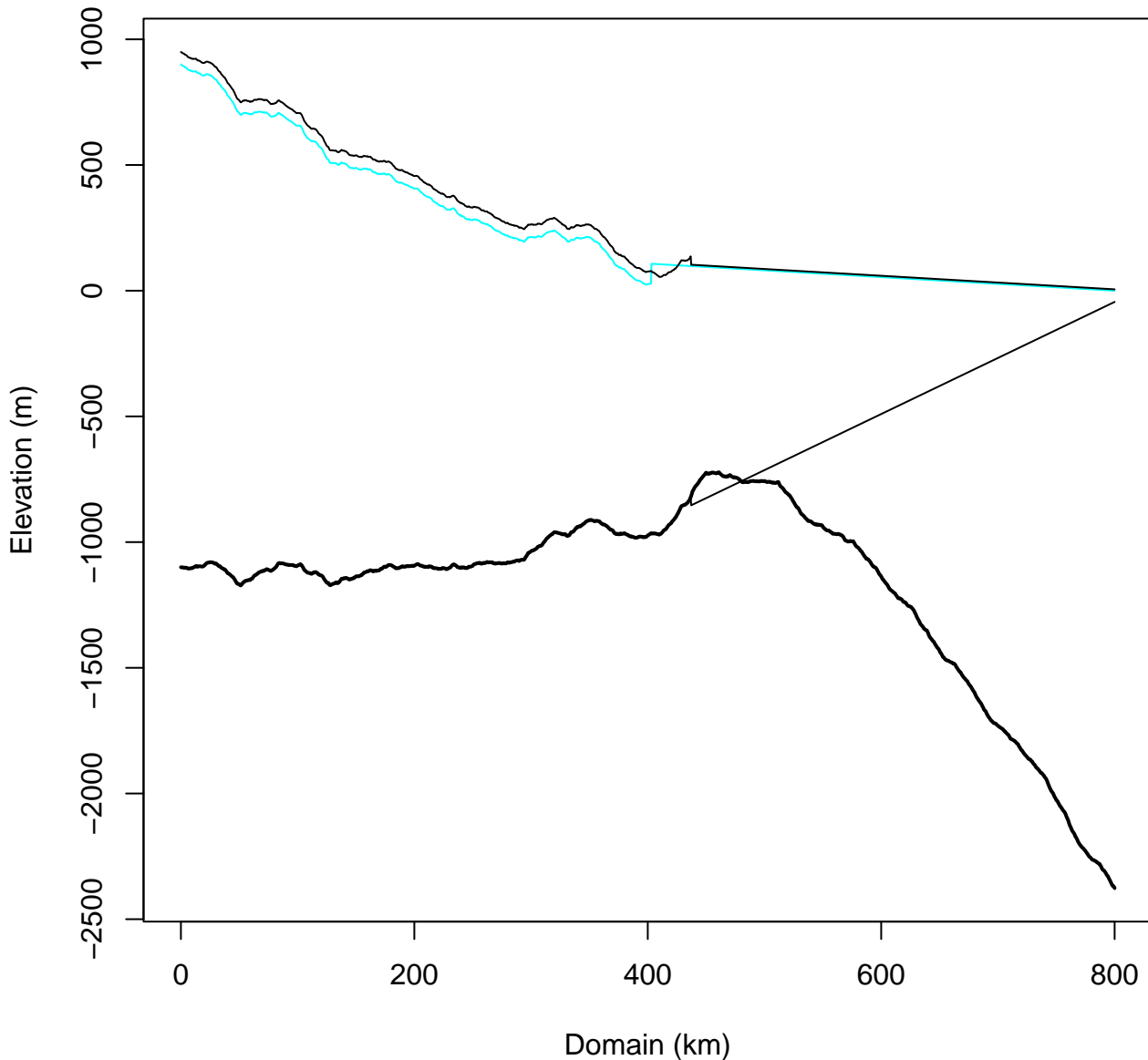
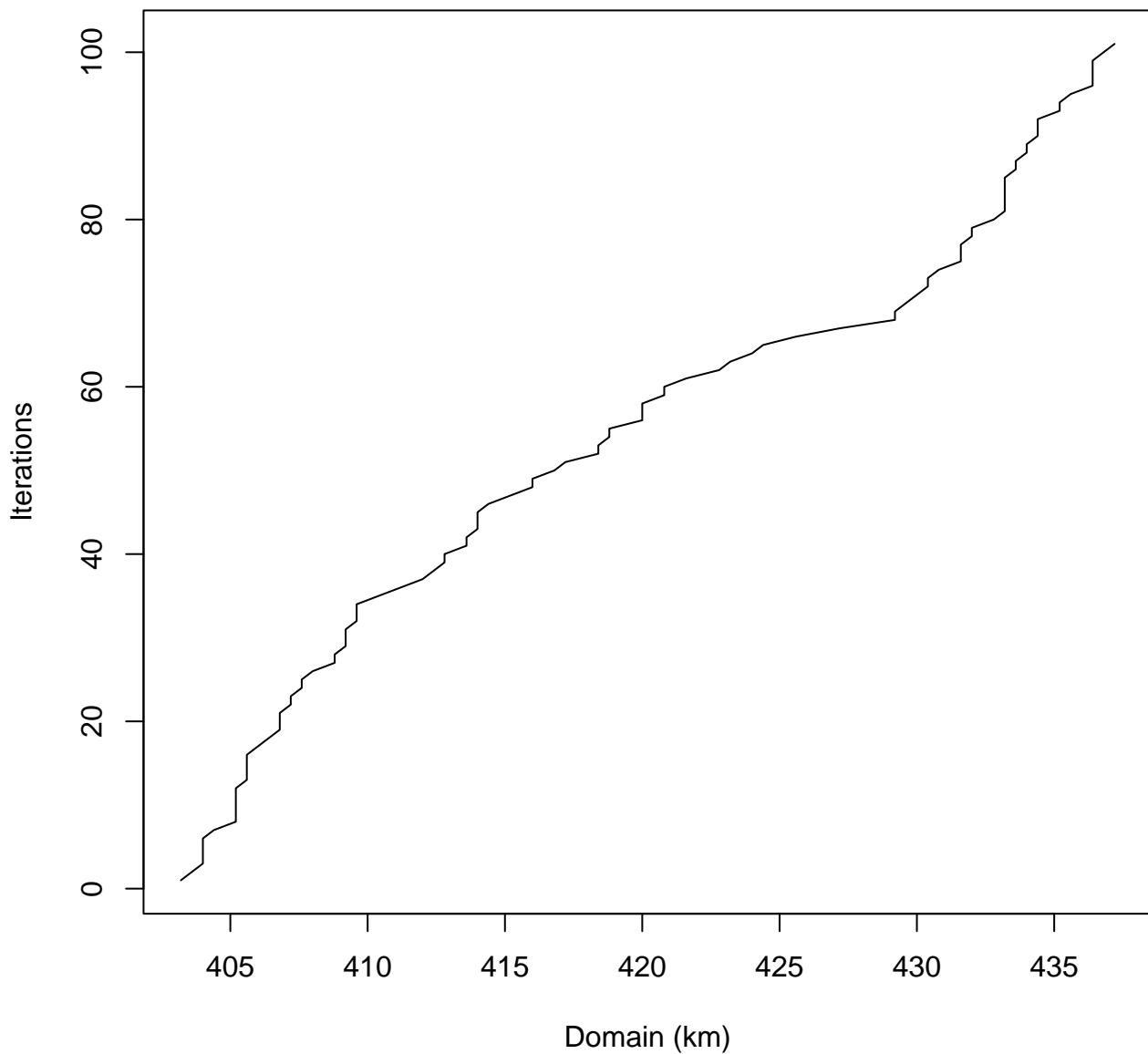


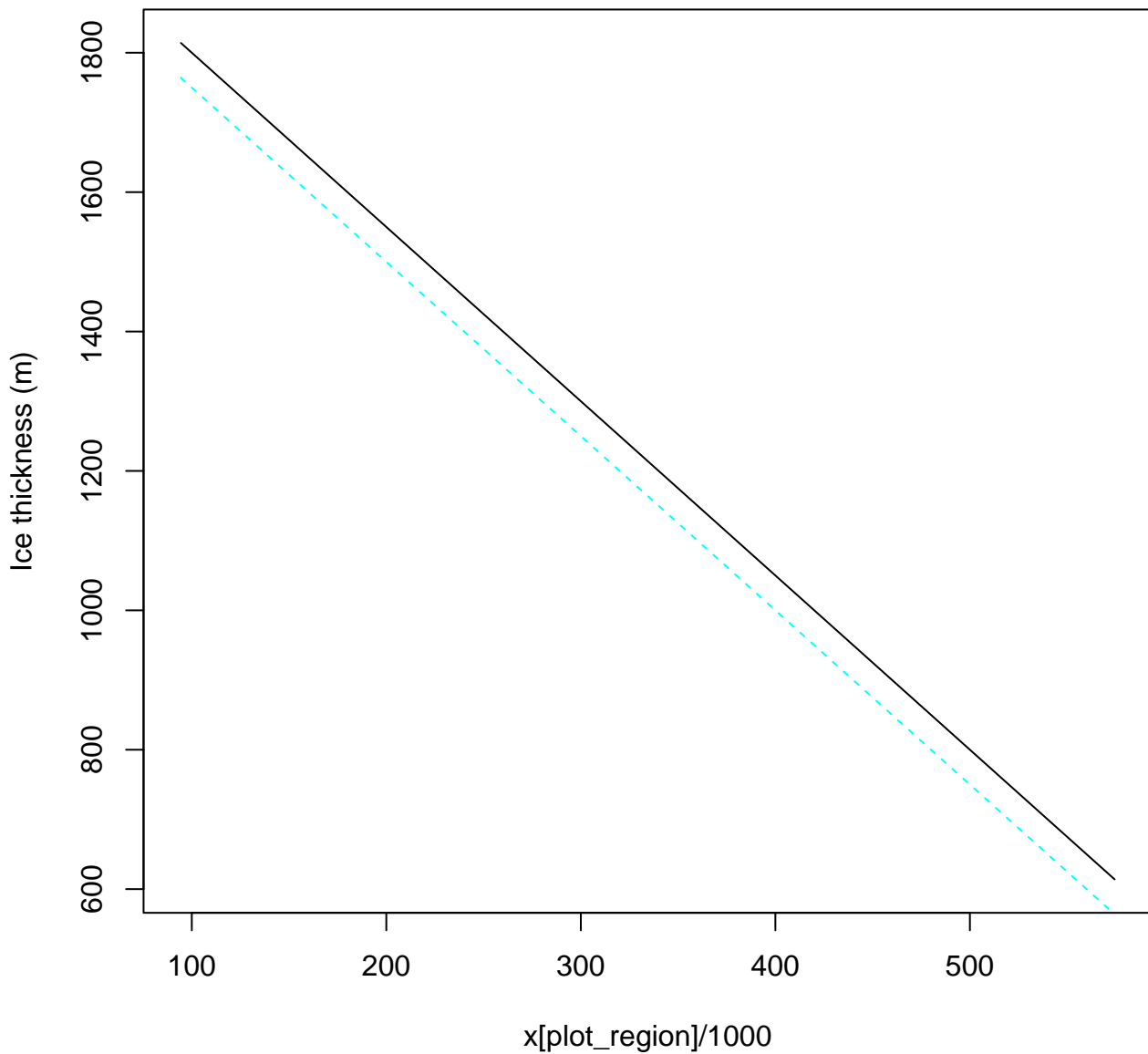
Top and bottom surface elevation



Grounding line position



Ice thickness



Horizontal velocity

