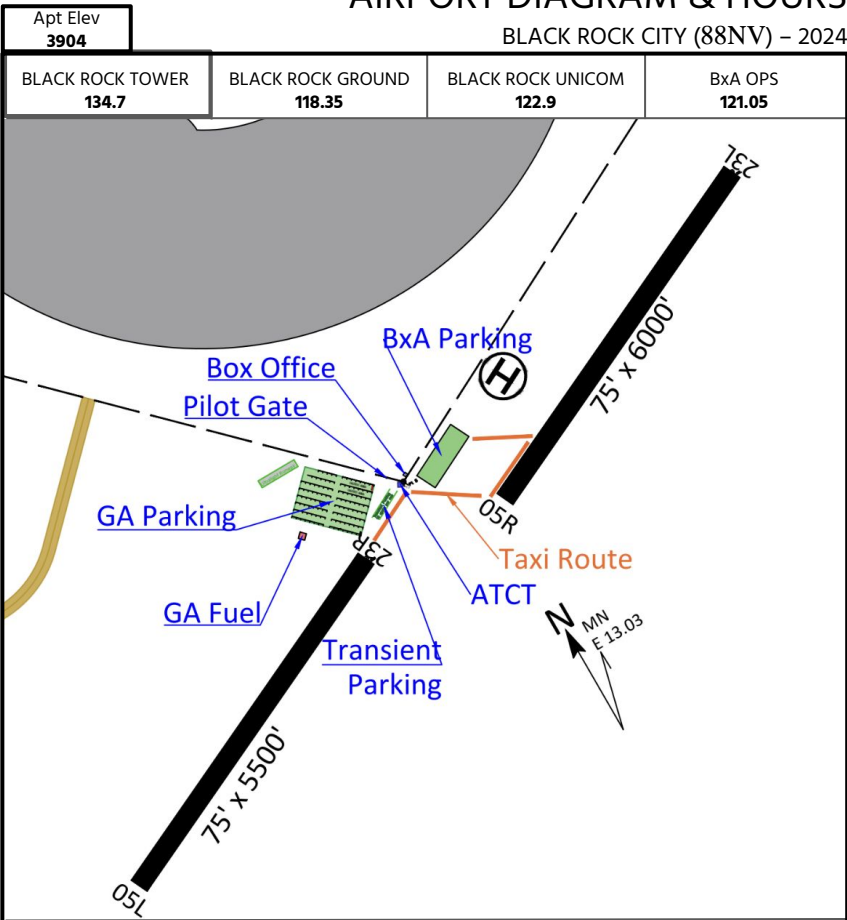


# AIRPORT DIAGRAM & HOURS

BLACK ROCK CITY (88NV) – 2024



## OPERATING DATES & HOURS

|   | PRE-EVENT: Setup Access Pass required                                 |                             |                             | Event week  |                             |
|---|---|-----------------------------|-----------------------------|---|-----------------------------|
|   | Up to<br>Tue Aug 20   | Wed Aug 21-<br>Thu Aug 22   | Fri Aug 23 -<br>Sat Aug 24  | Sun Aug 25 -<br>Sat Aug 31                                  | Sun Sep 1 -<br>Mon Sep 2    |
| 6:30AM - 8AM  | Closed  | Closed                      | Uncontrolled /<br>UNICOM    | Uncontrolled /<br>UNICOM                                    | Controlled /<br>ATC staffed |
| 8 AM - 6:30 PM  | Airport<br>Closed - PPR<br>only<br><br>BLM closure<br>order in effect | Uncontrolled<br>/ UNICOM    | Controlled /<br>ATC staffed | Controlled /<br>ATC staffed                                 | Controlled /<br>ATC staffed |
| Box office hours (New<br>arrivals must land<br>when open) |   | 8A - 6P<br><br>SAP required | 8A - 6P<br><br>SAP required | 8A - 6P<br><br>Box office<br>closes @ noon<br>on Sat Aug 31 | Closed                      |

REVISION 1 - 7/18/2024

FOR PLANNING PURPOSES ONLY, CONSULT OFFICIAL RESOURCES FOR NAVIGATION AND OBSTRUCTIONS



# AIRPORT DIAGRAM DETAIL & ALTERNATES

BLACK ROCK CITY (88NV) – 2024

Apt Elev

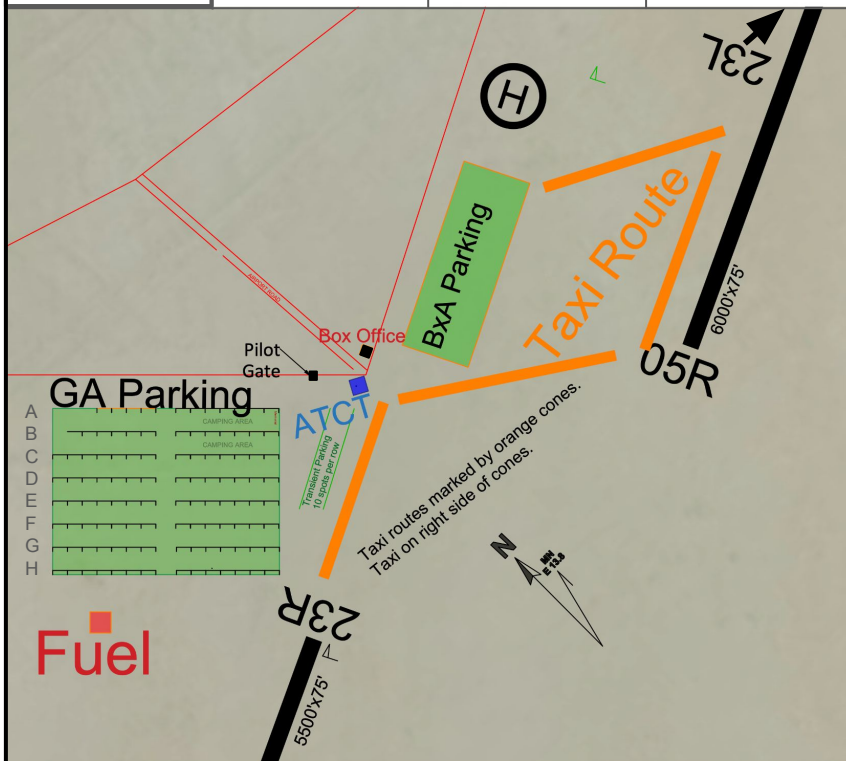
3904

BLACK ROCK TOWER  
134.7

BLACK ROCK GROUND  
118.35

BLACK ROCK UNICOM  
122.9

BxA OPS  
121.05

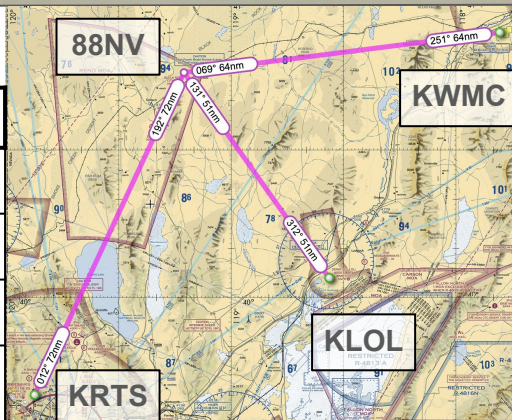


## POPULAR ALTERNATES

| Airport                   | Dist / Hdg from 88NV | Time @ 100 kts |
|---------------------------|----------------------|----------------|
| <b>KLOL</b><br>Derby Fld  | 51 nm @ 131°         | 31 m           |
| <b>KWMC</b><br>Winnemucca | 64 nm @ 069°         | 42 m           |
| <b>KRTS</b><br>Reno/Stead | 72 nm @ 192°         | 44 m           |

Weather / closure information:

<https://airport.burningman.org/weather/> or  
(775) 557-6027.



REVISION 1 - 7/18/2024

FOR PLANNING PURPOSES ONLY, CONSULT OFFICIAL RESOURCES FOR NAVIGATION AND OBSTRUCTIONS