

Concord River

TRAIL MAP
**ALTMANN
CONSERVATION AREA**
Town of Bedford, Massachusetts



Two
Brothers
Rocks

Great
Meadows
Trails

120

Upland
Forest

**Altmann
Conservation Area**

View Corridor

Wooded /
Shrub Swamp

Vernal
Pool

**Pickman
Meadow**

Great Meadows
National Wildlife Refuge

130

140

Open Field

150

Private
Land

to Carlisle Rd
Conservation Areas
Old Causeway Rd
(1 mile)

*Huckins Farm
Conservation Restriction*

Tennis
Court

Private
Land

Fire
Road





Emery Rd

Dudley Rd

Private
Land

to Minnie Reid C.A.
Chelmsford Rd, Rte 4
(1/2 mile)

Legend

-  Main Trail (Blue Blaze) 0.3 mi
-  Secondary Trail (Orange Blaze)
-  Access Trail (Yellow Blaze)
-  Other Trail (No Blaze)
-  Contour
-  Property Boundary
-  Stone Wall
-  Kiosk
-  Map
-  Bench
-  Seasonal Wet Area

Map by Bedford Public Works
Revised January 2013

