

JORDAN - Al Za'atari Refugee Camp - DRAFT - INTERNAL USE ONLY

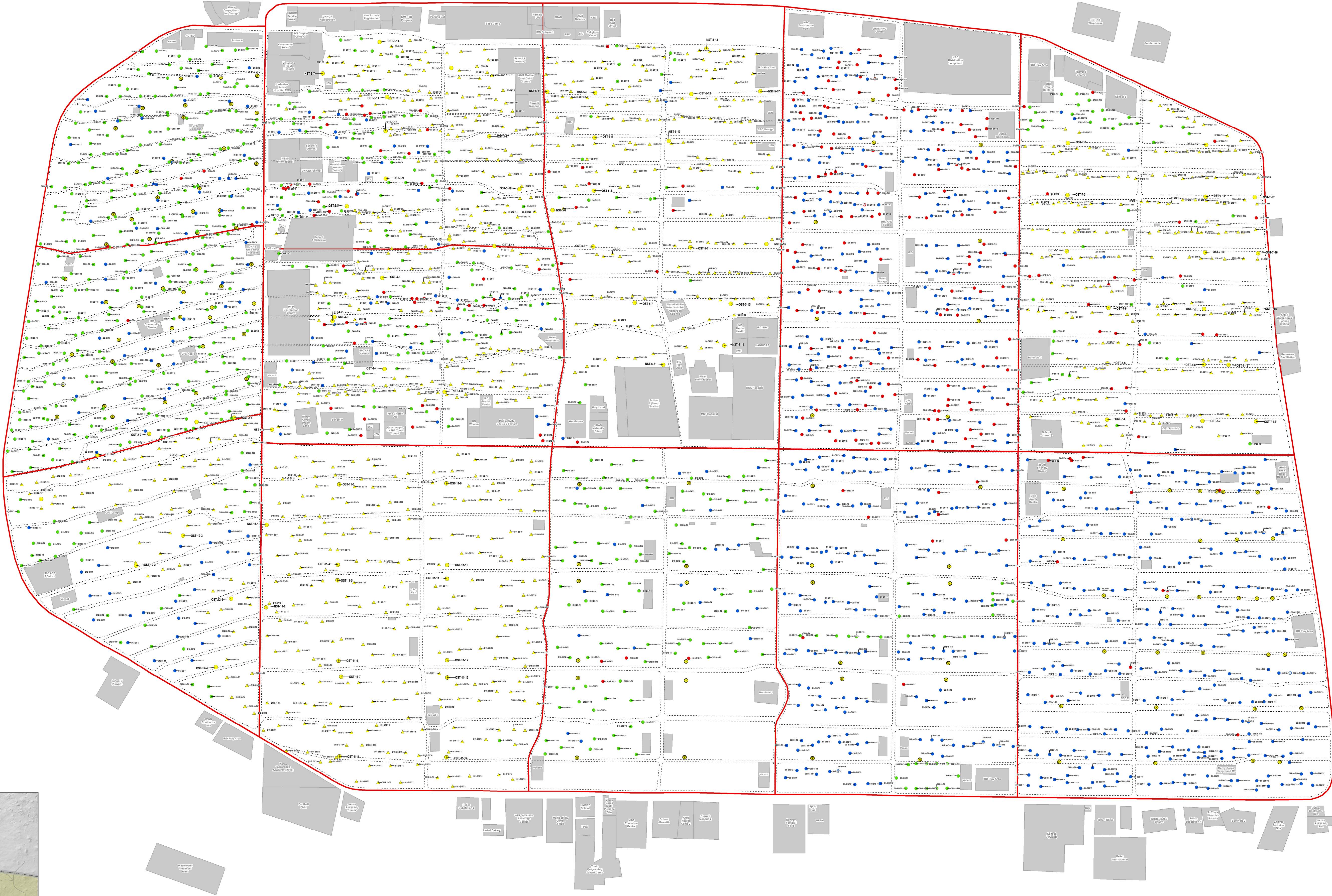
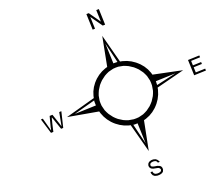
Septic and Steel Tank Locations - November 2016

For Humanitarian Purposes Only
Production Date: 23 November 2016

For more
information
scan to visit the
Open Street
Map Portal



- Legend**
- PRC (Connected)
 - 8m3 PRC (Unconnected)
 - 4m3 PRC (Unconnected)
 - 2m3 PRC (Unconnected)
 - Single Steel Tank
 - Double Steel Tank
 - Unconnected Steel Tank
 - District Boundaries
 - Block Boundaries
 - Camp Facilities



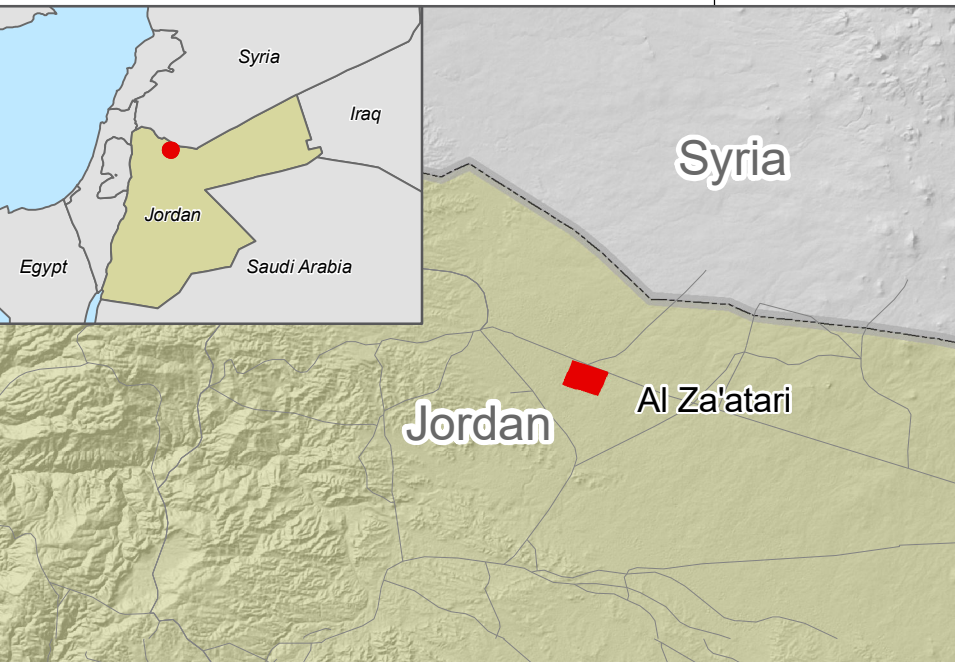
Data Sources: UNHCR, UNICEF, ACTED, JEN, Oxfam

Satellite Acquisition Date: 30/06/2016 by DigitalGlobe
Provided by: UNOSAT

Projection: WGS 1984 UTM Zone 37N

File: REACH_JOR_Map_Zaatari_CCM_Steel_Tanks_Nov2016

Note: Data, designations and boundaries contained on this map are not warranted to be error-free and do not imply acceptance by partners, associates or donors mentioned on this map.



Scale for A1 - 1:4,400
0 50 100 200 300 Meters