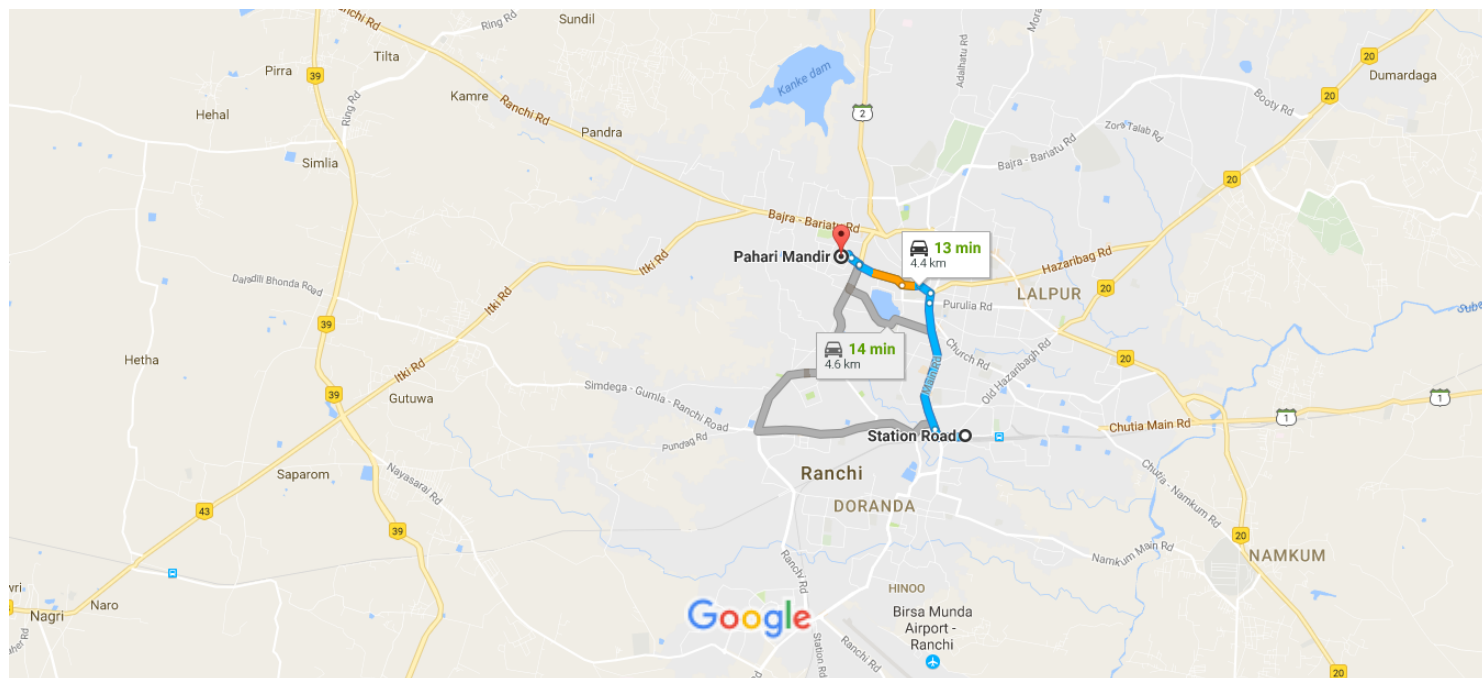




Station Rd, Ranchi, Jharkhand, India to Pahari Mandir

Drive 4.4 km, 13 min



Map data ©2017 Google 1 mi

## Station Rd


Ranchi, Jharkhand, India

### Take Station Rd to Main Rd in Hindpiri



- ↑ 1. Head south toward Station Rd 3 min (550 m)
- 2. Turn right onto Station Rd 9 m  
 ⓘ Pass by Hotel Ambassador (on the right in 400 m) 450 m
- 3. Turn right at Zidan Tour & Travel toward Main Rd 130 m  
 ⓘ Pass by New Cooler Enterprises (on the left)

### Continue on Main Rd to Cart Sarai Rd/JJ Rd


- ↙ 4. Slight left at Chawla Wine Shop onto Main Rd 10 min (2.5 km)  
 ⓘ Pass by Sai Arcade (on the left) 2.1 km
- ↑ 5. At Sarjana Chowk, continue onto Sarjana Chowk Main Rd 150 m  
 ⓘ Pass by Allahabad Bank (on the left)
- 📍 6. At Albert Ekka Chowk, take the 1st exit onto Kutchery Rd 220 m  
 ⓘ Pass by GPO (on the left)

7. Turn left at Kailash Diaries onto Cart Sarai Rd/JJ Rd  
 Pass by Uchith Jain Homeo Chikisthalay (on the right)
- 
- 1 min (280 m)

### Follow Bhattacharya Ln/Cart Sarai Rd to Bano Manjil Ln in Kumhar Toli

8. Turn right at Jain Electric House onto Bhattacharya Ln/Cart Sarai Rd/Lake Rd/Telephone Exchange Rd  
 Continue to follow Bhattacharya Ln/Cart Sarai Rd  
 Pass by Bank Of India (on the left)
- 
- 4 min (800 m)
9. Turn right at Shree Shani Dev Mandir onto Harmu Bypass Rd/Kumhar Toli Rd/Ranchi Rd
- 
- 750 m
- 25 m

### Continue on Bano Manjil Ln. Drive to Pahari Mandir Ln

10. Turn left at Sri Durga Enterprises onto Bano Manjil Ln  
 Pass by Vasuki Handicrafts (on the right)
- 
- 1 min (250 m)
- 170 m
11. Continue onto Pahari Mandir Ln
- 
- 78 m

## Pahari Mandir

Kumhar Toli, Ranchi, Jharkhand 834001, India

These directions are for planning purposes only. You may find that construction projects, traffic, weather, or other events may cause conditions to differ from the map results, and you should plan your route accordingly. You must obey all signs or notices regarding your route.