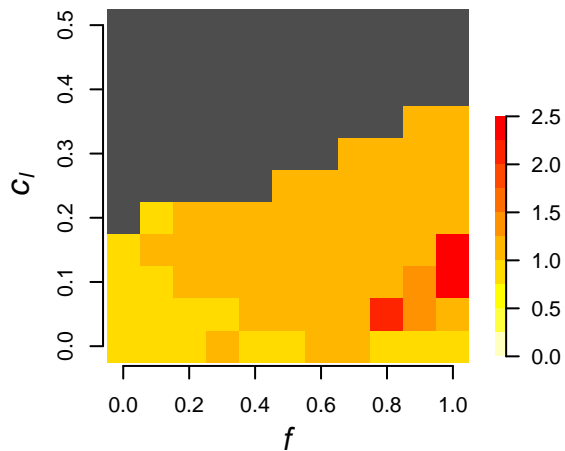
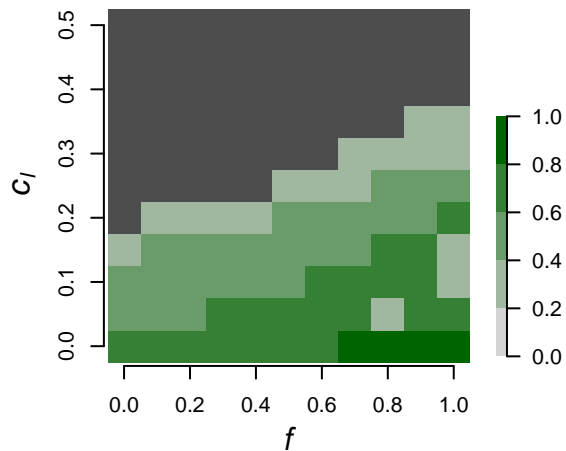


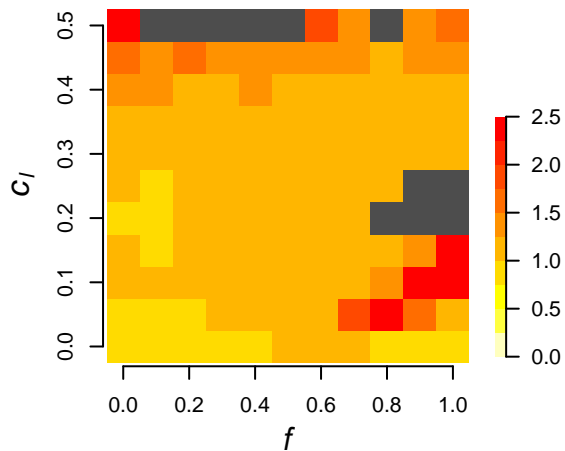
A aver. clustering



B aver. vegetation cover



C aver. clustering



D aver. vegetation cover

