



FLOOD WARNING

Sign in

Create an account



FLOOD WARNING

Username

Password

Sign in

Create an account



FLOOD WARNING

Email*

Mobile number*

Password*

Confirm password*

Create an account

Sign in



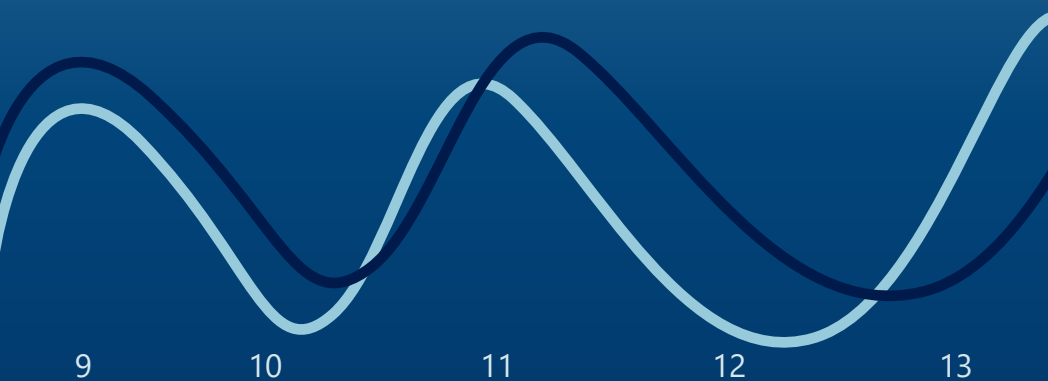
Bangsar South

Flood Risk: High/Medium/Low

Map



Statistics



news

RECENT NEWS



Home



Statistics



Search



Map



News




Map



Bangsar South

Flood Risk: High/Medium/Low



Home



Statistics



Search



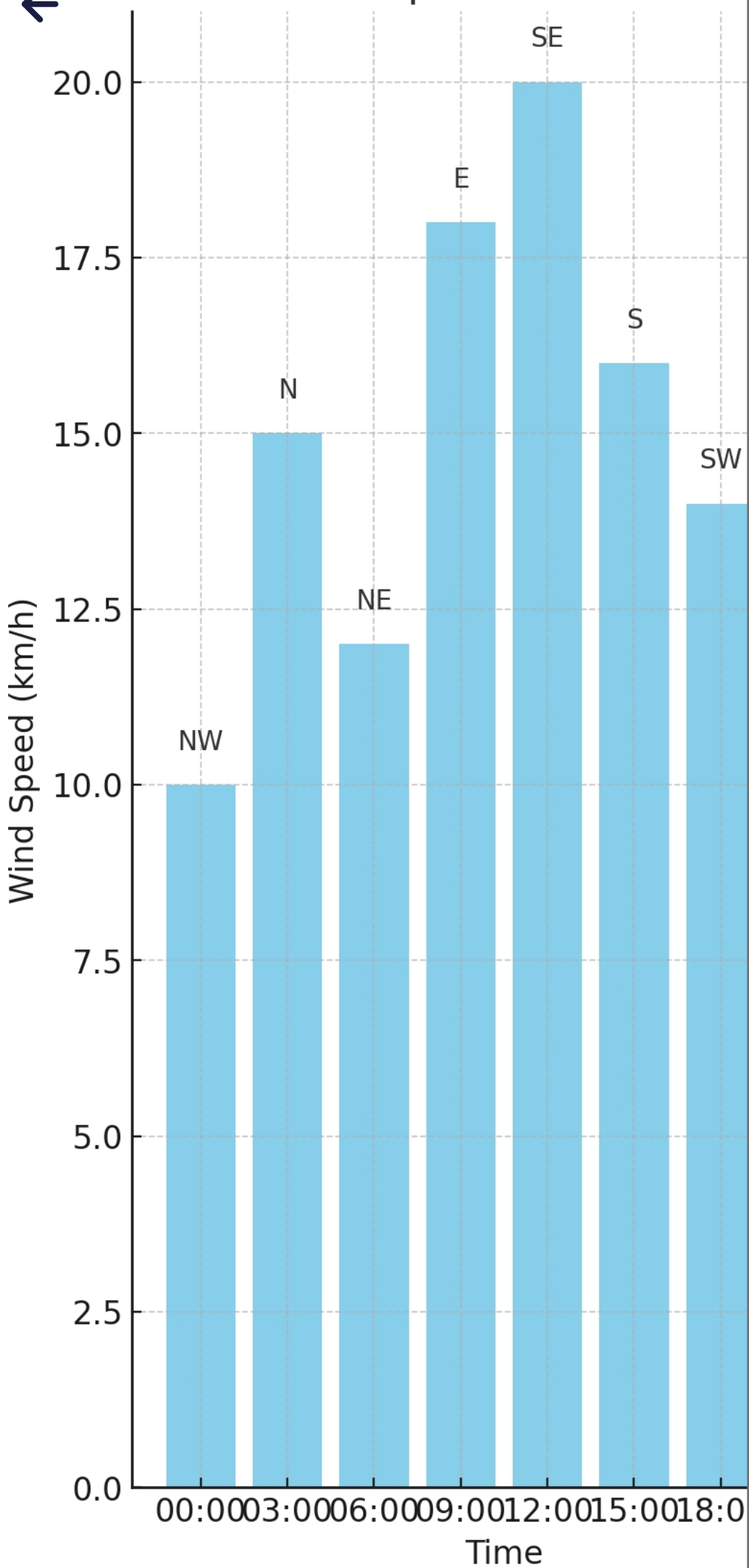
Map



News




Wind Speed Over Time





Bangsar South

Flood Risk: **High**/**Medium**/**Low**



Home



Statistics





Search



Map



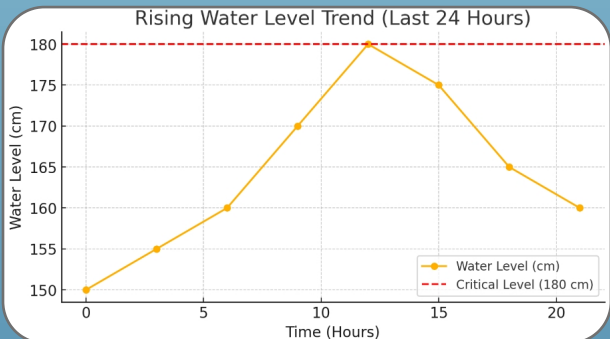
News



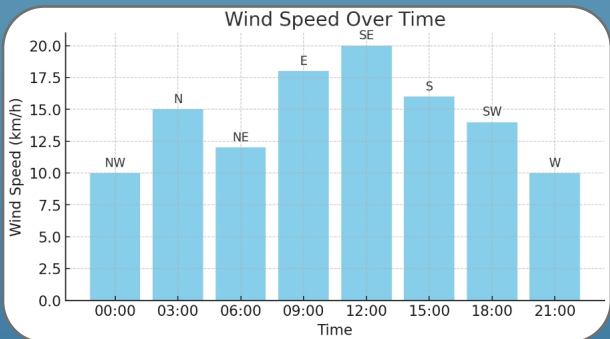


Bangsar South

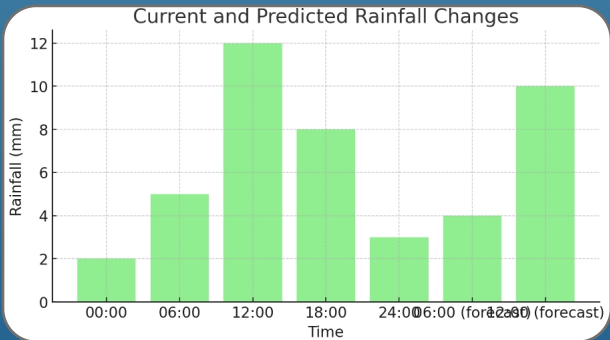
Flood Risk: High/Medium/Low



Rising Water Level Trend



Wind Speed and Direction



Current and Predicted Rainfall Changes



Home



Statistics



Search



Map



News

Humidity

75%

Temperature

32°C

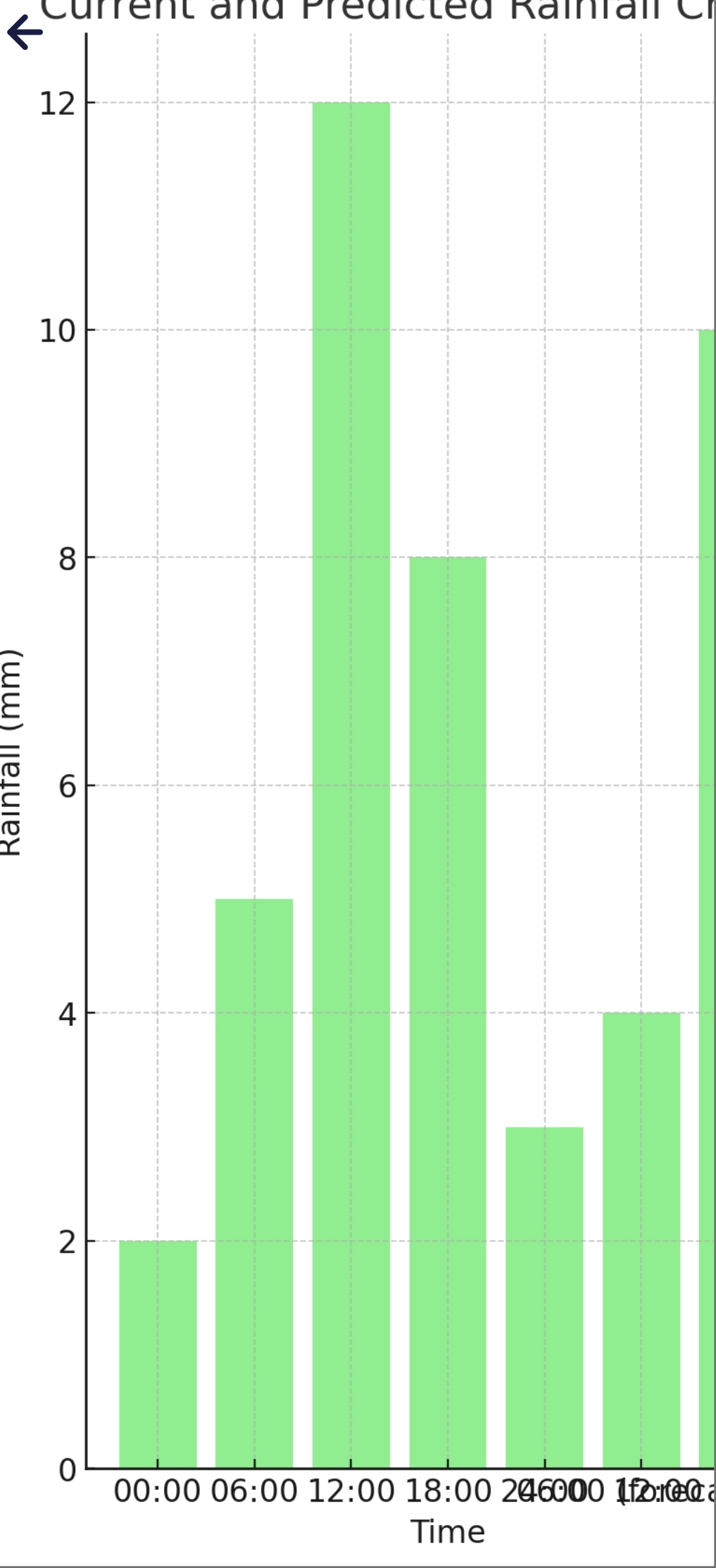
Soil Saturation

90%

Water Flow Speed

5 l/min

Current and Predicted Rainfall Chart



Rising Water Level Trend (Last 24 Hours) ←

