










Blauvelt State Park

East Greenbush Road, Blauvelt, NY 10913

Park Office: (845) 359-0544
Regional Office: (845) 786-2701
Park Police: (845) 786-2781



Legend

- 

Bridge

Foundation

Gate

Kiosk










Parking Area

Steps

Water Tower

Scenic View

Long Path



Red Trail

White Trail

Access Road

Blue Trail




Orange Trail

Yellow Trail

Minor Streets

Roads

Streams



State Park

County Park

Town Park



Trail Distances (within Blauvelt Stat Park)

| | |
|-------------|--------|
| Long Path | 2.5 mi |
| Red Trail | 0.6 mi |
| White Trail | 0.4 mi |

Please be considerate of other park users.
Please report any accident or incident immediately to park police.
All boundaries and trails are shown as approximate.
Be aware of changing trail conditions.



Map produced by NYS OPRHP GIS Bureau, June 29, 2015.

