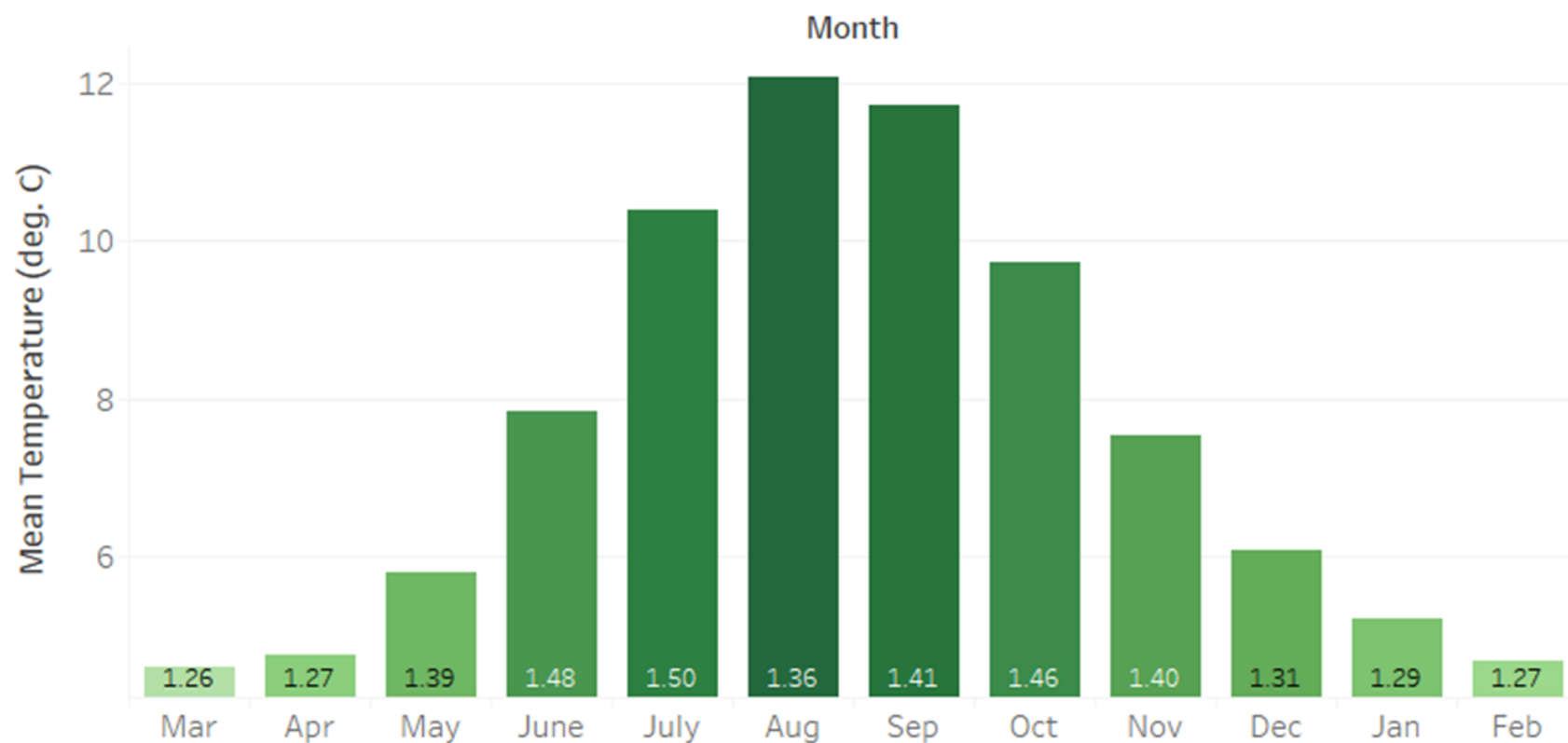


## Sea Surface Temperature

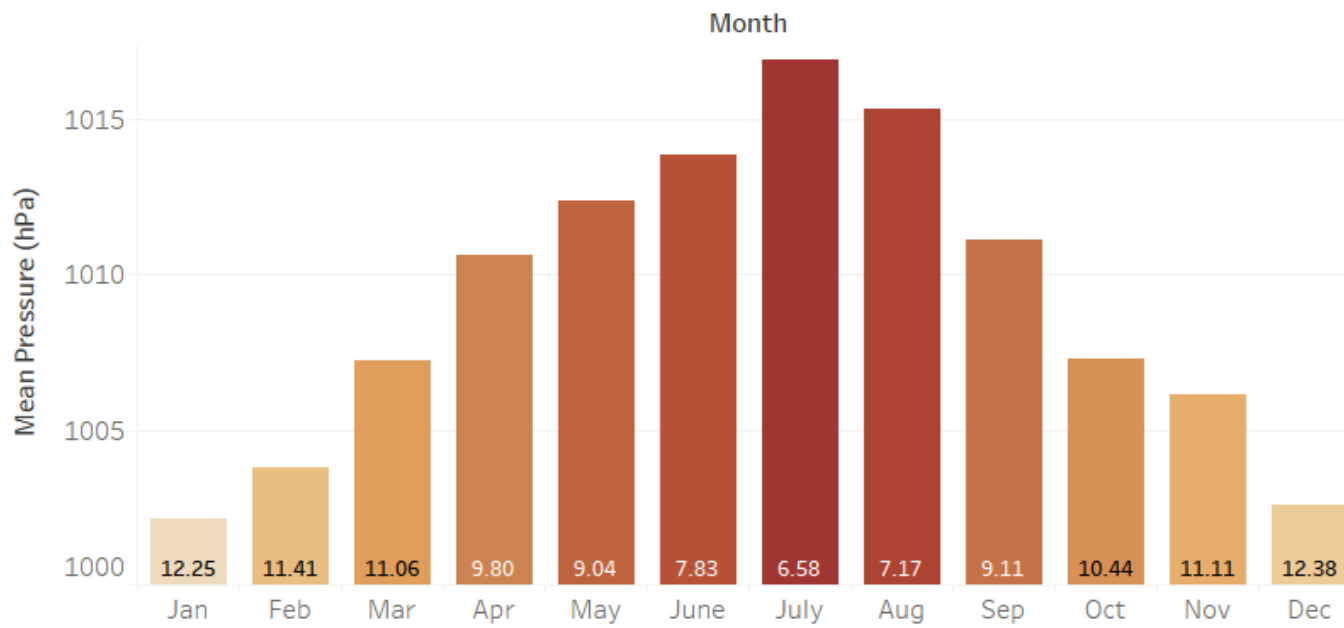


Standard deviation marked in each monthly bar.

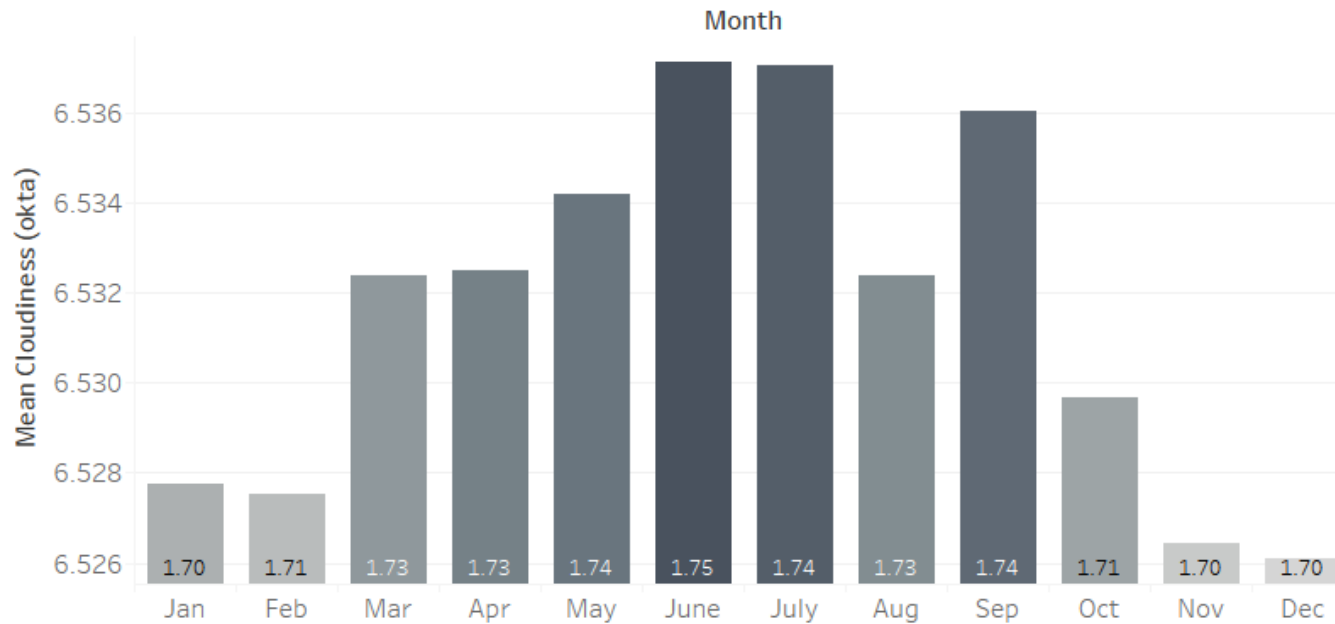
Percentile of Avg. Mean



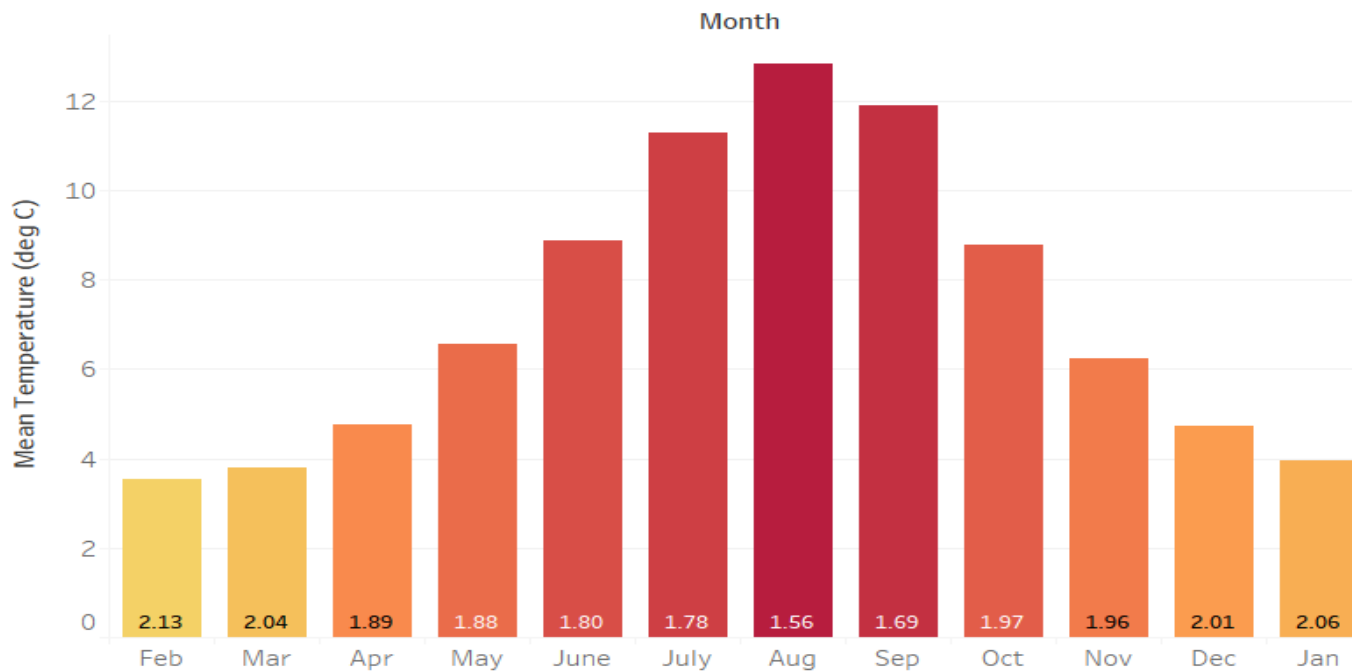
## Sea Pressure



## Cloudiness



## Air Temperature



## Scalar Wind

