

Station ID #3201 (I-405 NB @ Ross Island Bridge)

Quantity

volume

speed

occupancy

Lane Number



Jan 2014

Apr 2014

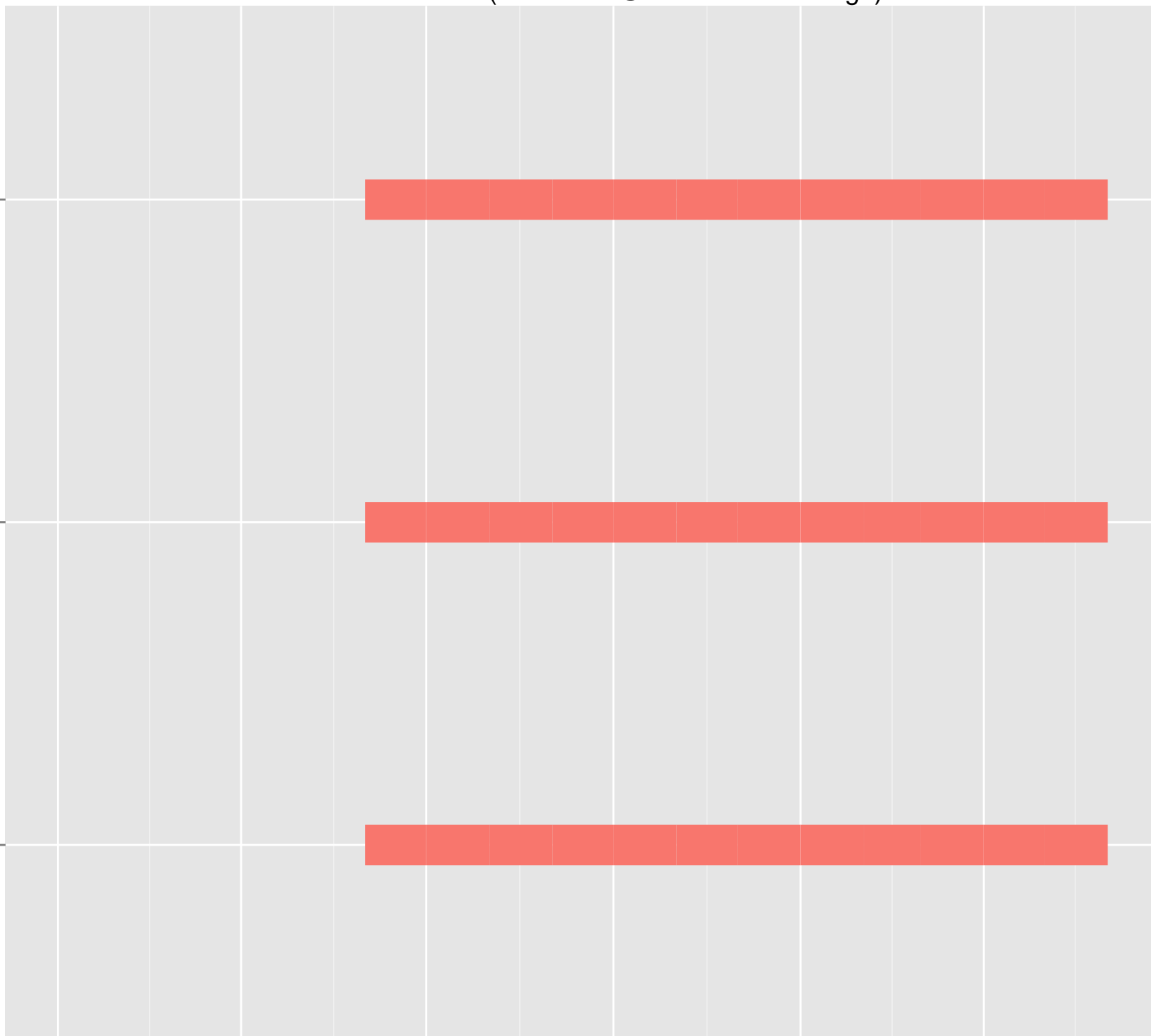
Jul 2014

Oct 2014

Jan 2015

Apr 2015

Time Period



Station ID #1099 (ORE 224/82nd Ave SB)

Quantity

volume

speed

occupancy

Lane Number



Jan 2014

Apr 2014

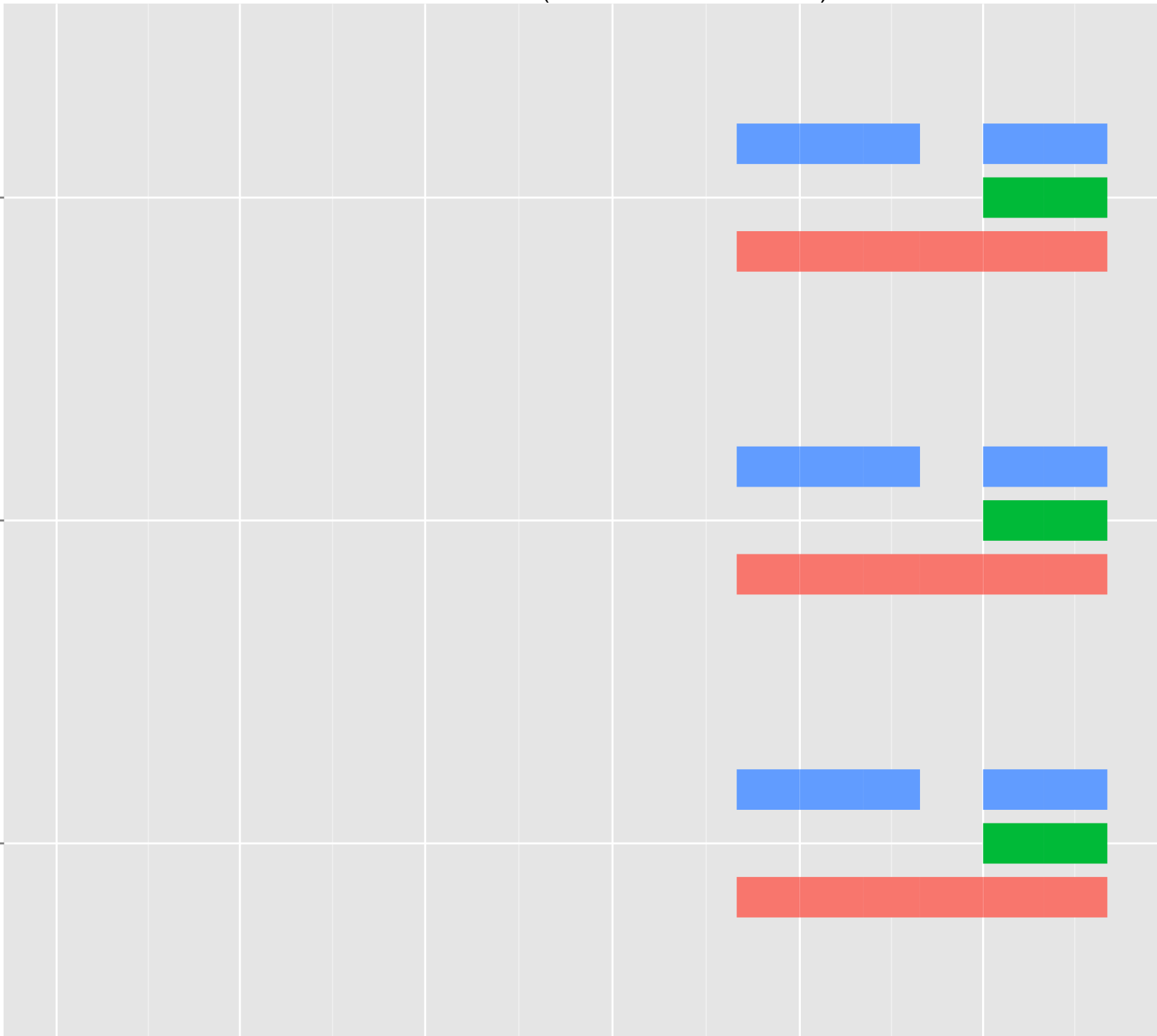
Jul 2014

Oct 2014

Jan 2015

Apr 2015

Time Period



Station ID #3136 (I-84 WB @ Halsey)

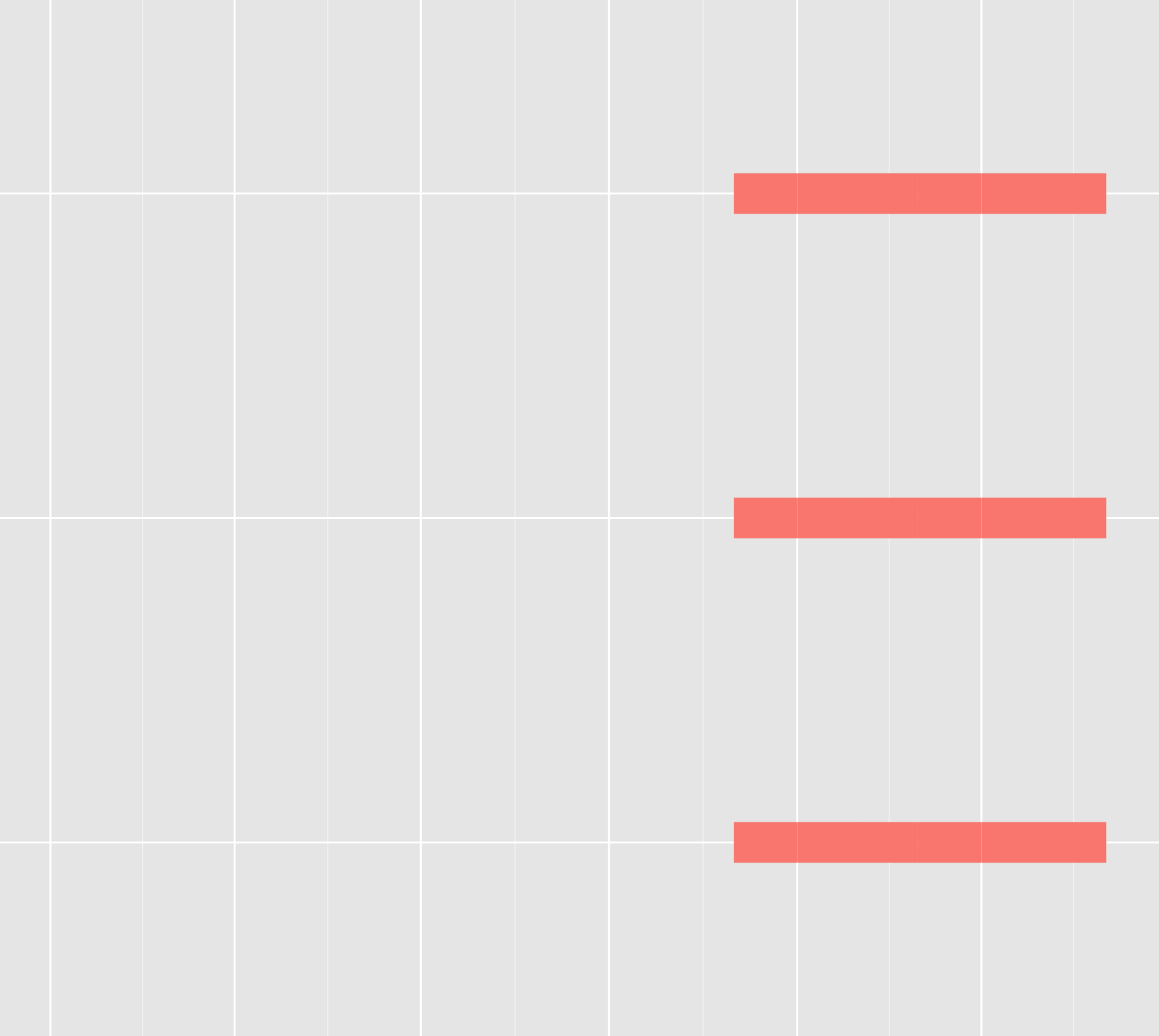
Quantity

volume

speed

occupancy

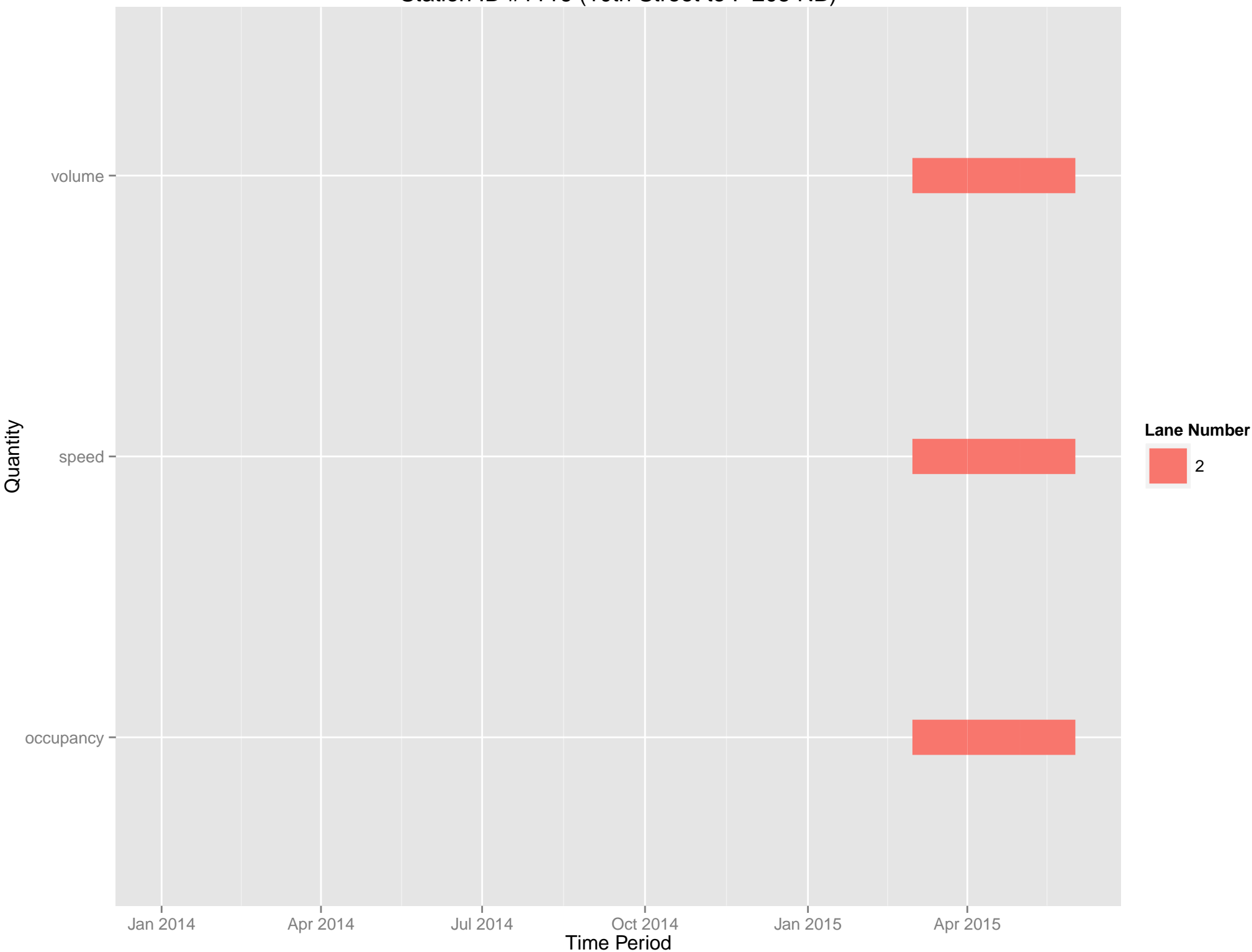
Lane Number



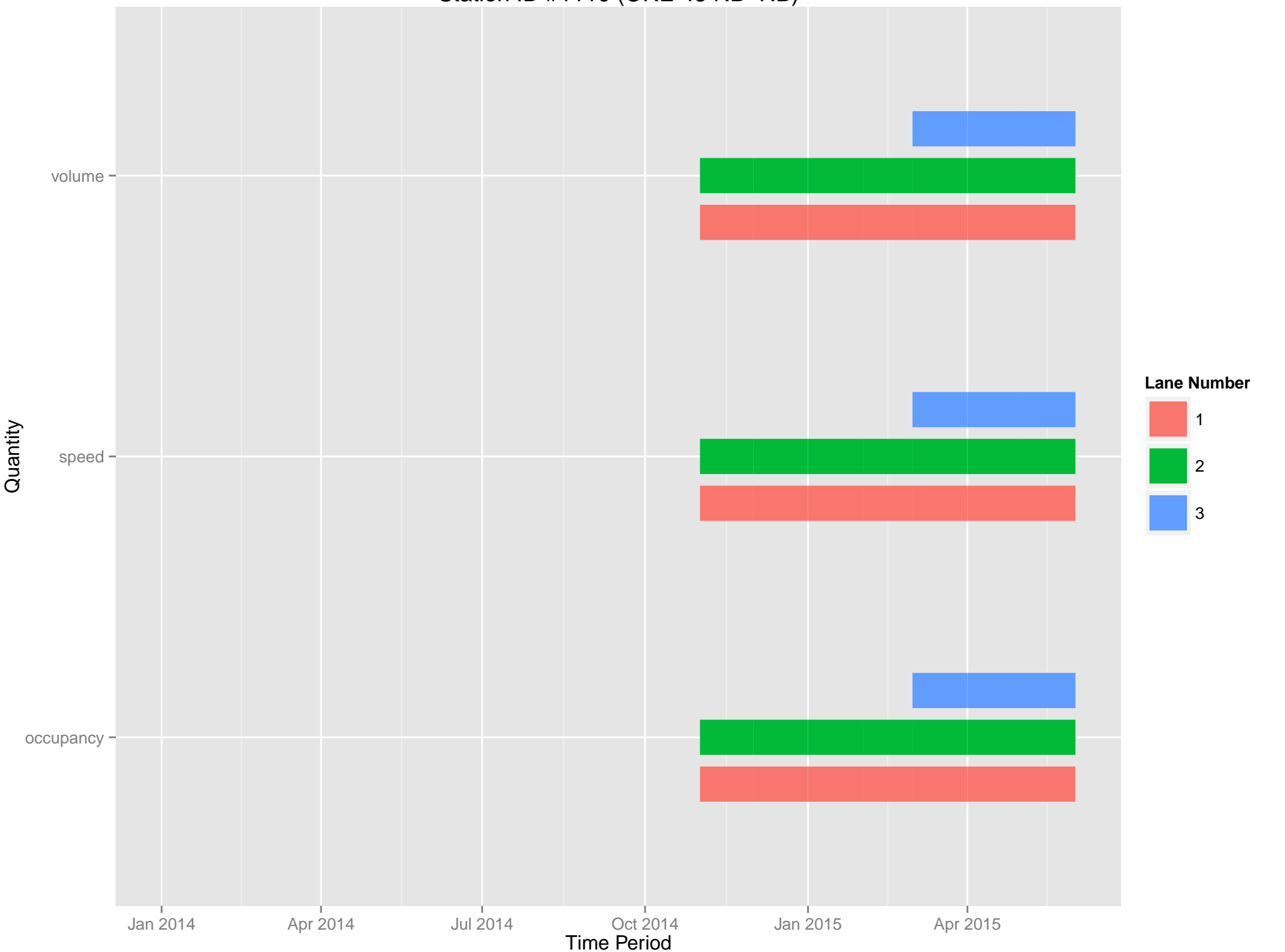
Jan 2014 Apr 2014 Jul 2014 Oct 2014 Jan 2015 Apr 2015

Time Period

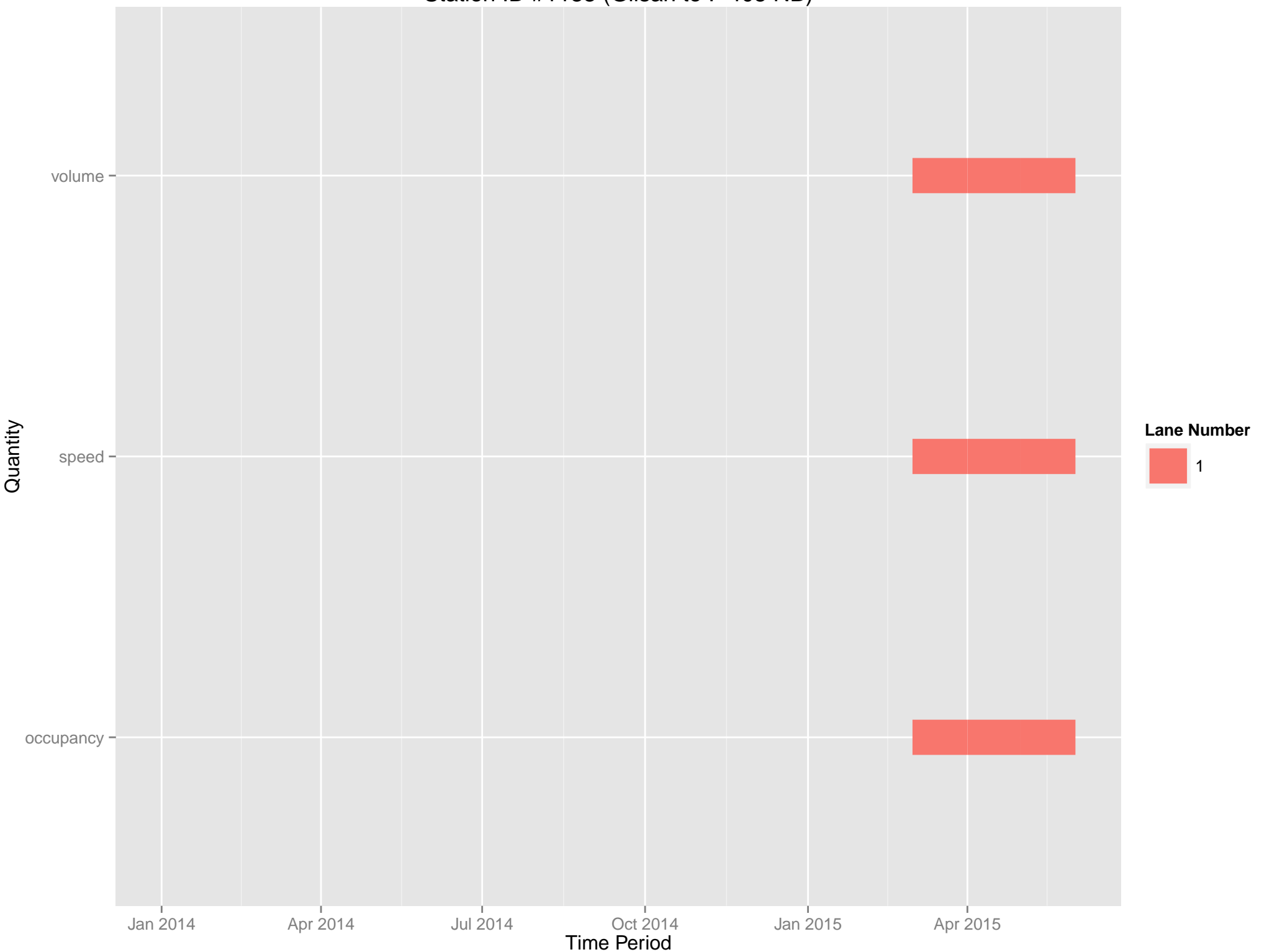
Station ID #1116 (10th Street to I-205 NB)



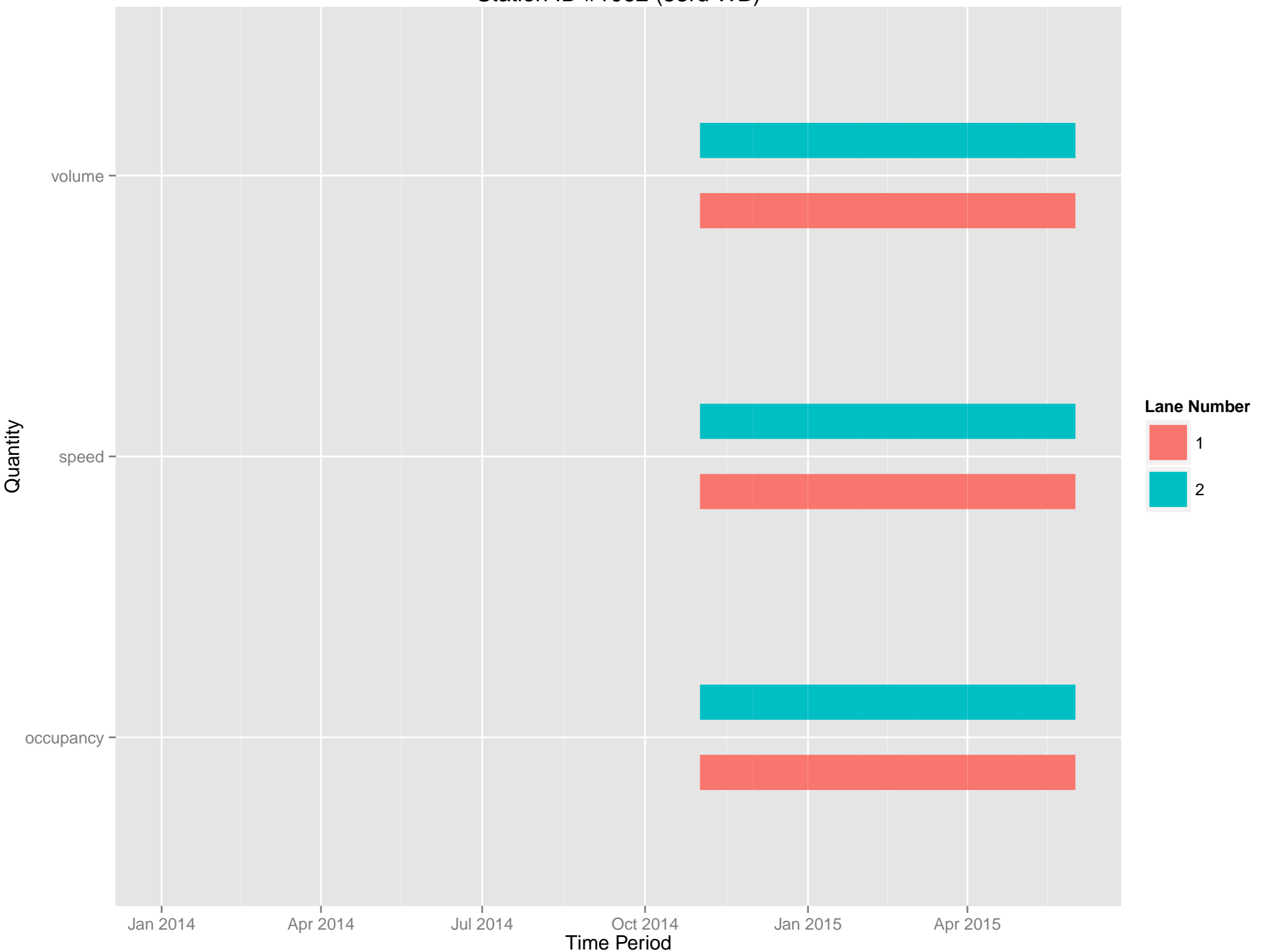
Station ID #1110 (ORE 43 NB-NB)



Station ID #1133 (Glisan to I-405 NB)



Station ID #1062 (33rd WB)



Station ID #1106 (ORE 224 SB)

Quantity

volume

speed

occupancy

Lane Number



Jan 2014

Apr 2014

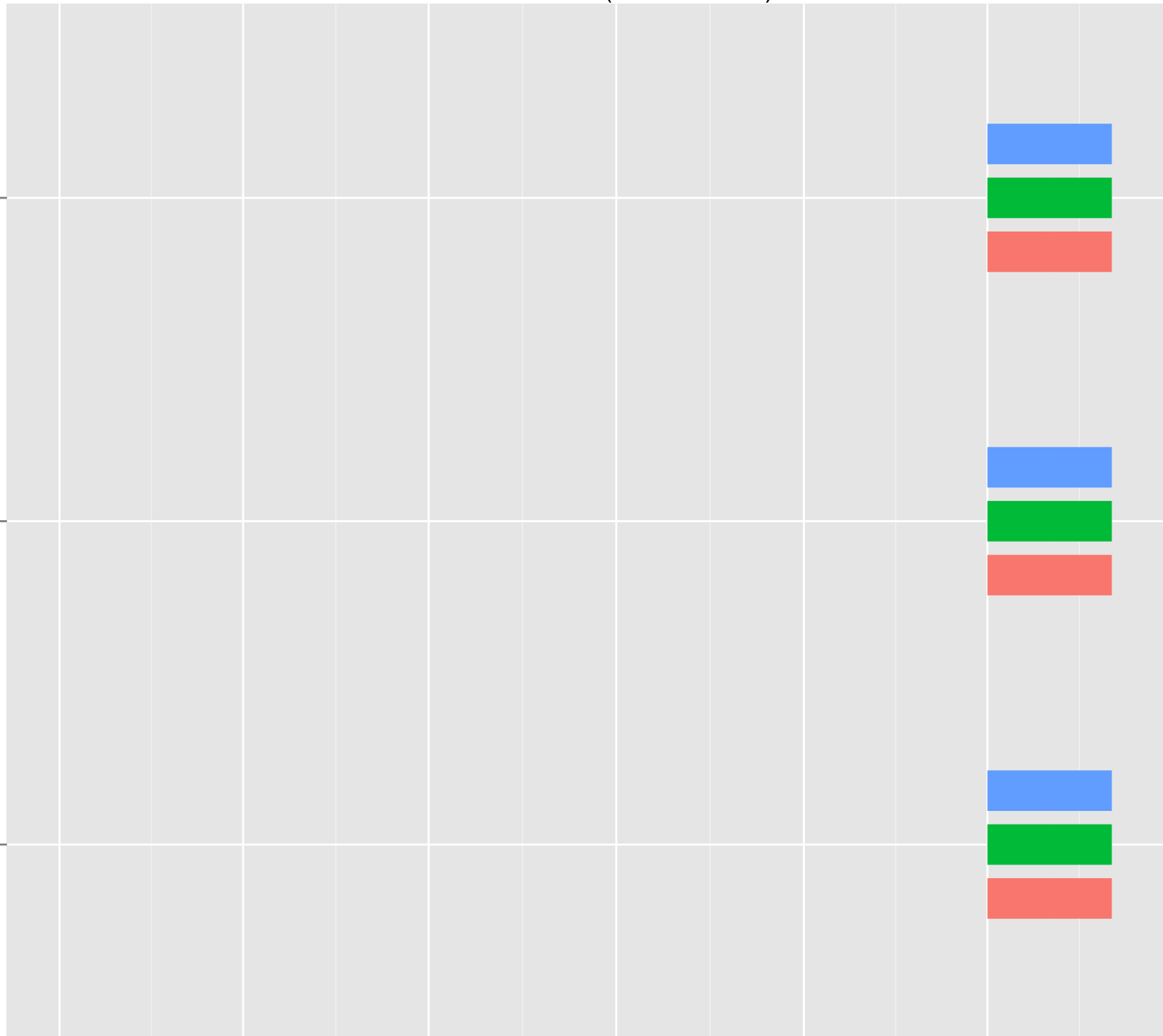
Jul 2014

Oct 2014

Jan 2015

Apr 2015

Time Period



Station ID #1099 (ORE 224/82nd Ave SB)

Quantity

volume

speed

occupancy

Lane Number



Jan 2014

Apr 2014

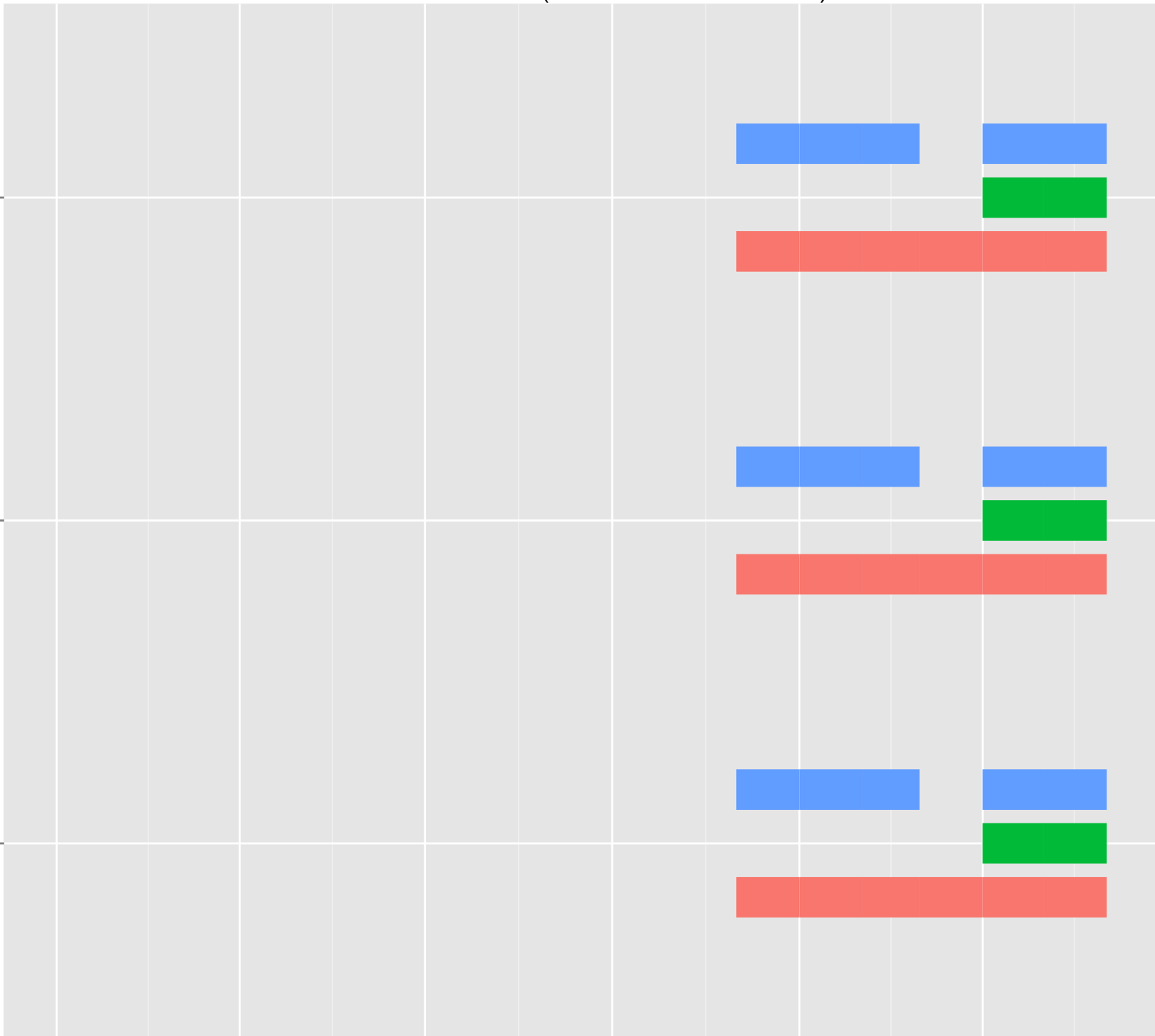
Jul 2014

Oct 2014

Jan 2015

Apr 2015

Time Period



Station ID #3106 (I-205 SB @ Prescott)

