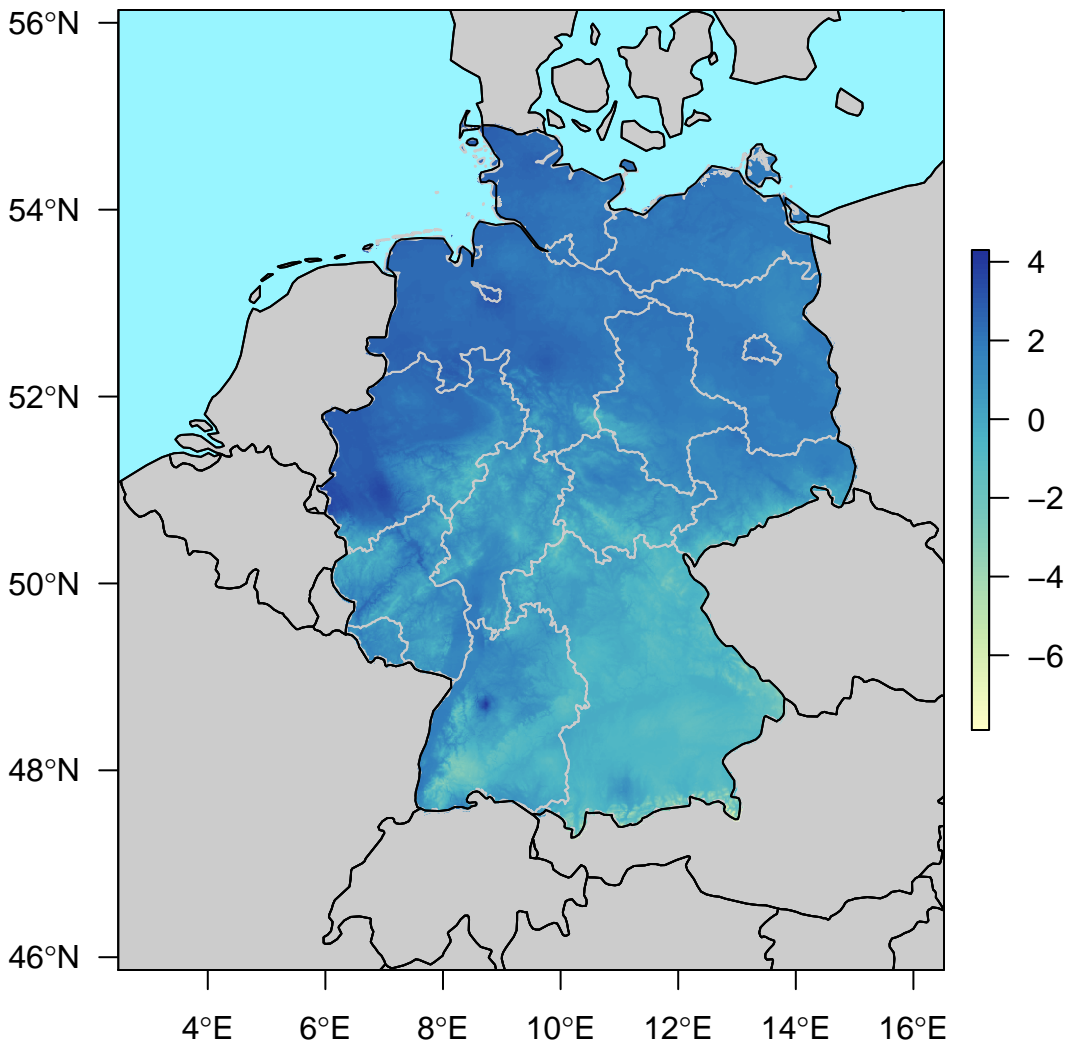
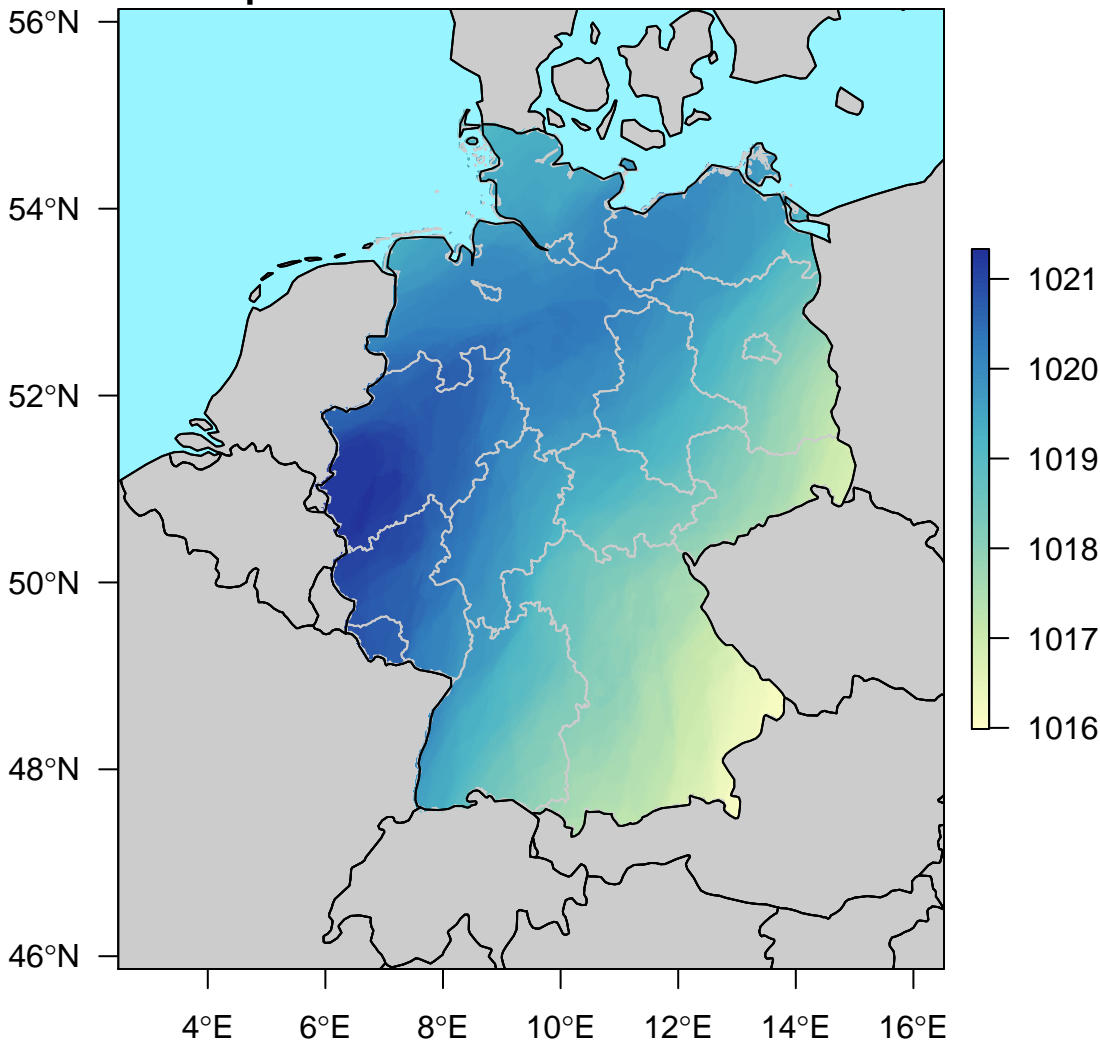


.raster

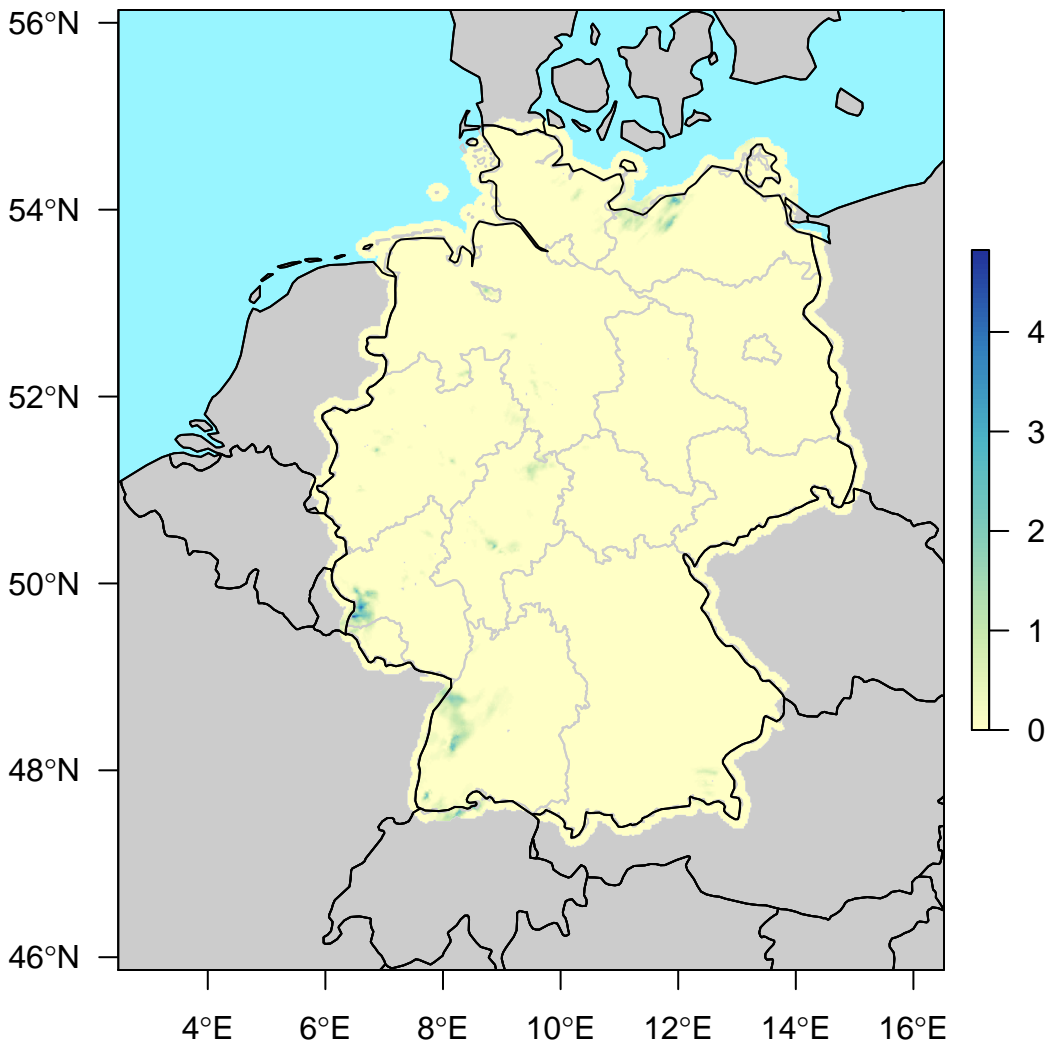


.nc

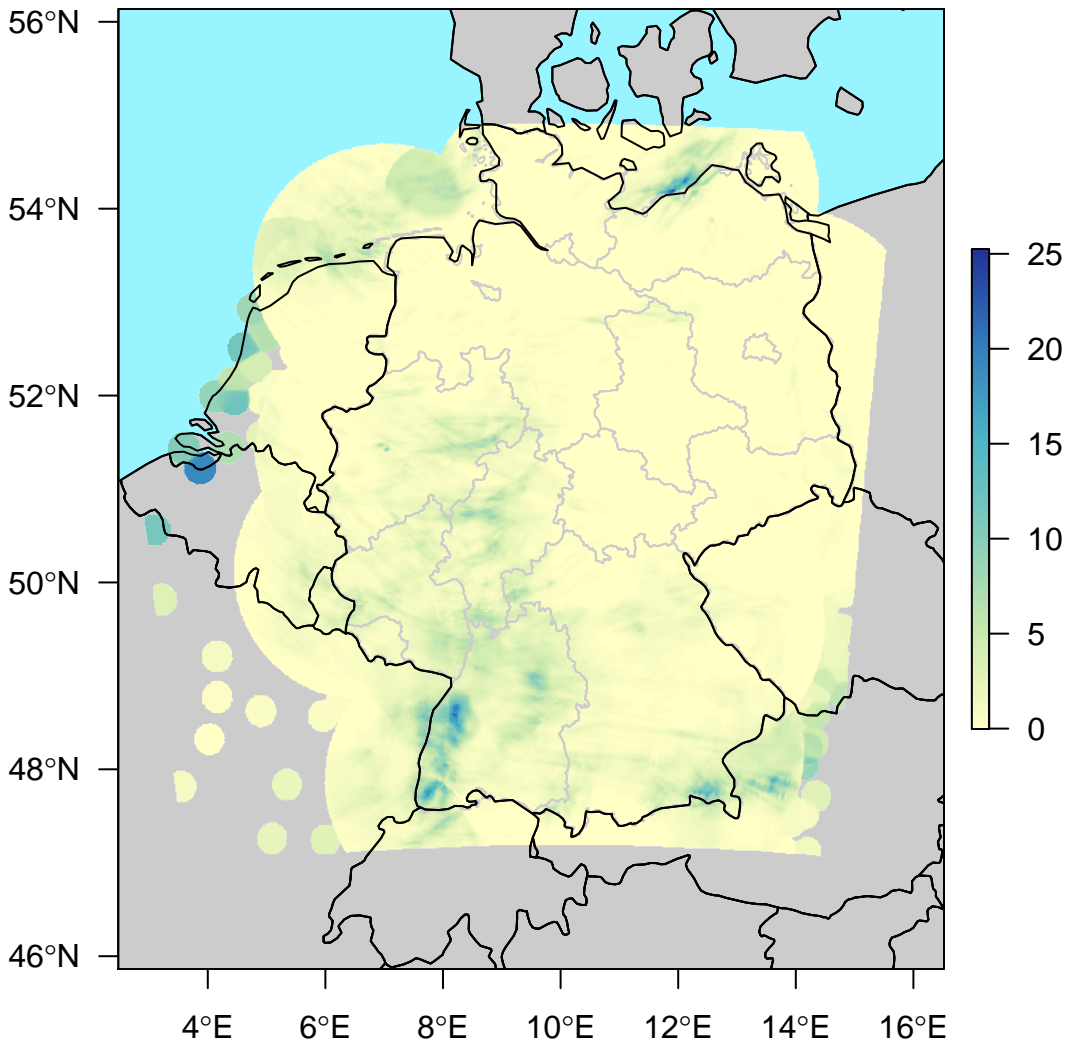
mean air pressure at sea level 1996-06-01 11:30:00



**.binary RW**  
**2017-12-01 00:50:00**

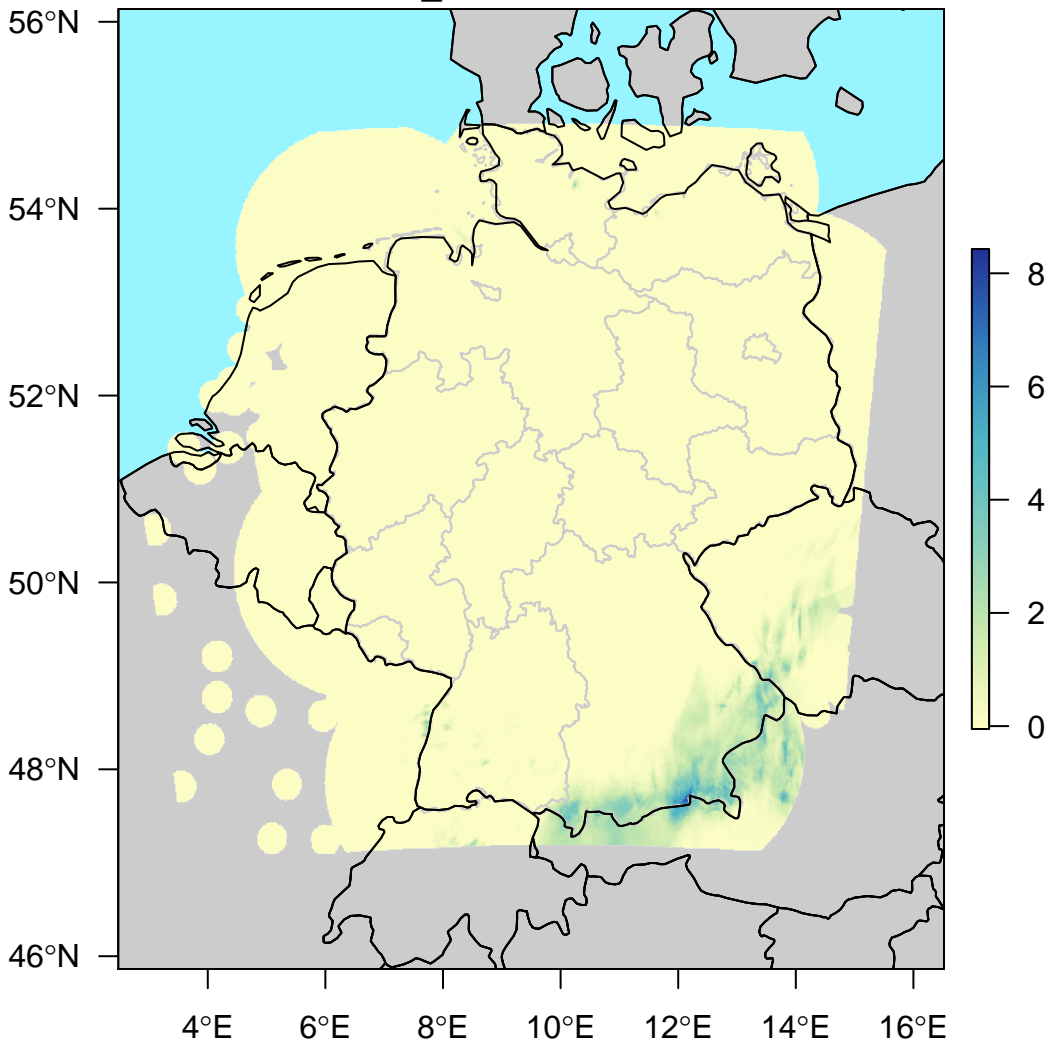


**.binary SF**  
**2017-12-01 00:50:00**

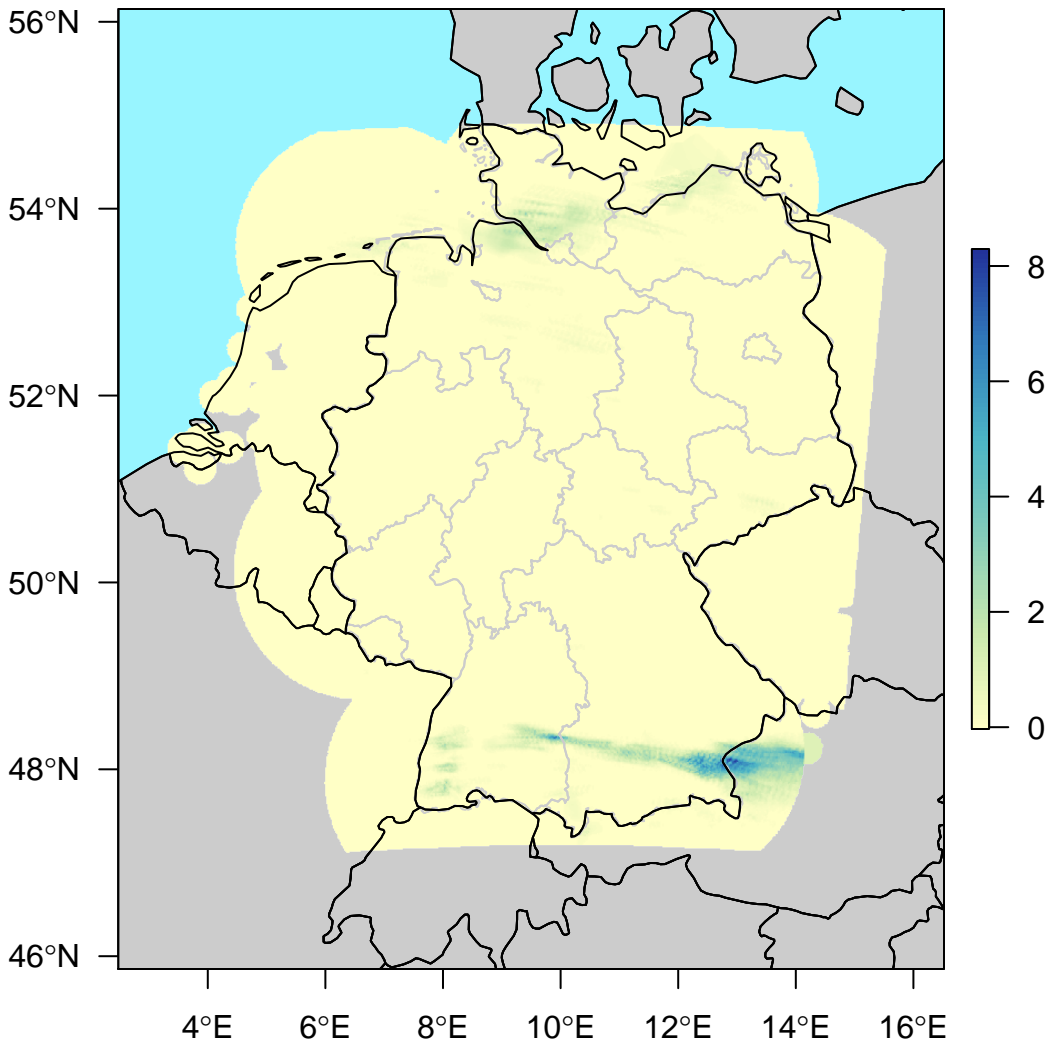


.asc

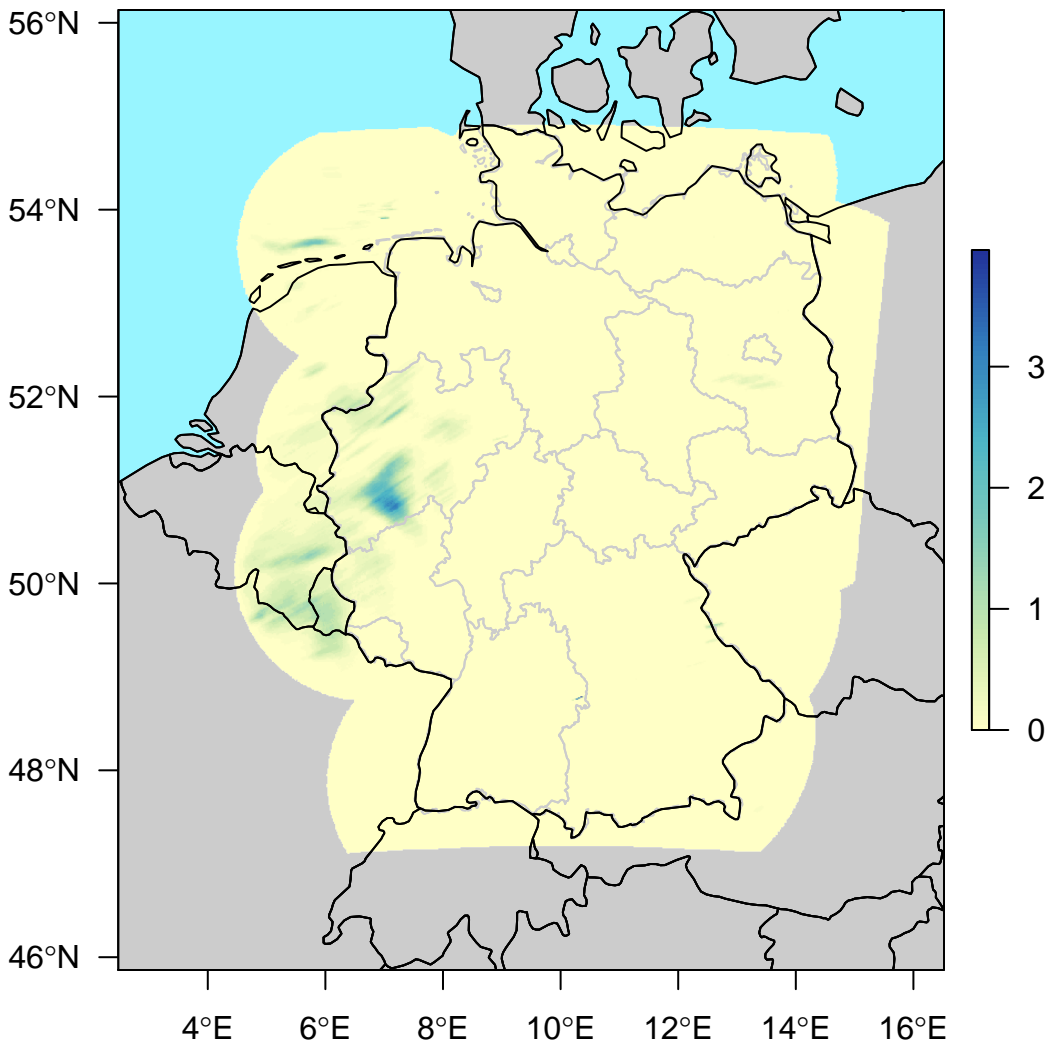
RW\_20180901.0050



**.radar RW**  
**2020-02-02 02:50:00**



**.radar RQ**  
**2020-12-31 02:30:00**



**.grib2**  
**2021-01-02**

