

Farmer farmer



| | |
|--|------------------------|
| Latitude | 51.215523 |
| Longitude | -0.794567 |
| Altitude | |
| Azimut | 275.687 m |
| Vertical angle | |
| Note | valence house entrance |
| Device | |
| Accuracy | |
| Distance | |
| Distance (GNSS) | |
| Timestamp (UTC) | |
| Created(UTC) | 2024-03-03 15:16:22 |
| Photo location has not been verified yet | |
| Photo is original | |

Farmer farmer



| | |
|--|---------------------|
| Latitude | 51.215691 |
| Longitude | -0.794405 |
| Altitude | |
| Azimut | 151.07 m |
| Vertical angle | |
| Note | maiden court |
| Device | |
| Accuracy | |
| Distance | |
| Distance (GNSS) | |
| Timestamp (UTC) | |
| Created(UTC) | 2024-03-03 15:18:55 |
| Photo location has not been verified yet | |
| Photo is original | |

Farmer farmer



| | |
|-----------------|---------------------|
| Latitude | 51.215878 |
| Longitude | -0.795317 |
| Altitude | |
| Azimut | 176.973 m |
| Vertical angle | |
| Note | raleigh house |
| Device | |
| Accuracy | |
| Distance | |
| Distance (GNSS) | |
| Timestamp (UTC) | |
| Created(UTC) | 2024-03-03 15:20:58 |

Photo location has not been
verified yet
Photo is original

Farmer farmer



| | |
|-----------------|---------------------|
| Latitude | 51.215717 |
| Longitude | -0.795745 |
| Altitude | |
| Azimut | 334.565 m |
| Vertical angle | |
| Note | raliegh house 2 |
| Device | |
| Accuracy | |
| Distance | |
| Distance (GNSS) | |
| Timestamp (UTC) | |
| Created(UTC) | 2024-03-03 15:22:20 |

Photo location has not been
verified yet
Photo is original

Farmer farmer



| | |
|-----------------|---------------------|
| Latitude | 51.215069 |
| Longitude | -0.792829 |
| Altitude | |
| Azimut | 167.764 m |
| Vertical angle | |
| Note | bench |
| Device | |
| Accuracy | |
| Distance | |
| Distance (GNSS) | |
| Timestamp (UTC) | 2024-03-03 15:58:03 |
| Created(UTC) | |

Photo location has not been
verified yet
Photo is original

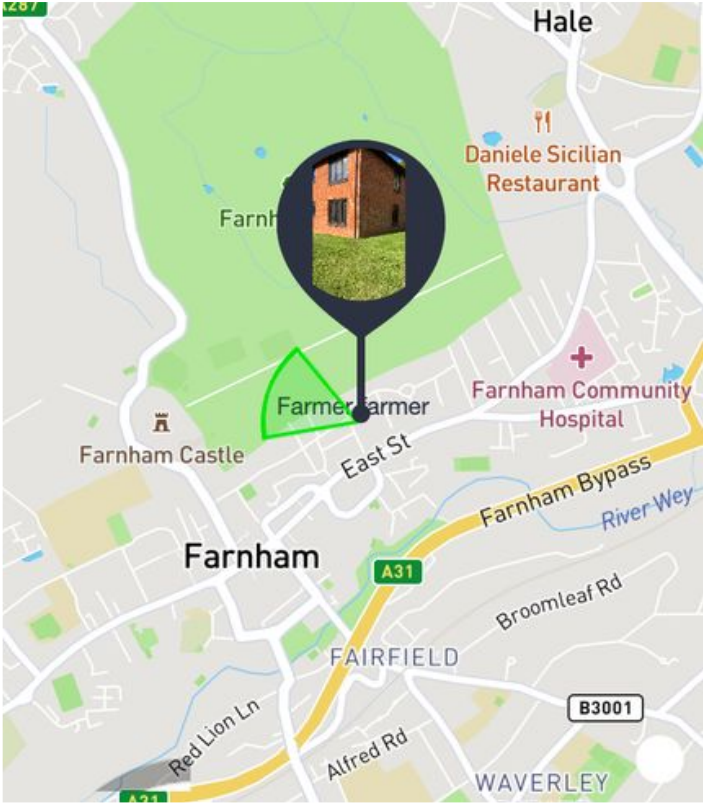
Farmer farmer



| | |
|-----------------|---------------------|
| Latitude | 51.215088 |
| Longitude | -0.792786 |
| Altitude | |
| Azimut | 155.518 m |
| Vertical angle | |
| Note | river landscape |
| Device | |
| Accuracy | |
| Distance | |
| Distance (GNSS) | |
| Timestamp (UTC) | 2024-03-03 15:59:48 |
| Created(UTC) | |

Photo location has not been
verified yet
Photo is original

Farmer farmer



| | |
|--|---------------------|
| Latitude | 51.219303 |
| Longitude | -0.794146 |
| Altitude | |
| Azimut | 290.327 m |
| Vertical angle | |
| Note | |
| Device | |
| Accuracy | |
| Distance | |
| Distance (GNSS) | |
| Timestamp (UTC) | |
| Created(UTC) | 2024-09-28 12:10:35 |
| Photo location has not been verified yet | |
| Photo is original | |

Farmer farmer



| | |
|-----------------|---------------------|
| Latitude | 51.218761 |
| Longitude | -0.791022 |
| Altitude | |
| Azimut | 40.7272 m |
| Vertical angle | |
| Note | |
| Device | |
| Accuracy | |
| Distance | |
| Distance (GNSS) | |
| Timestamp (UTC) | |
| Created(UTC) | 2024-09-28 12:18:06 |

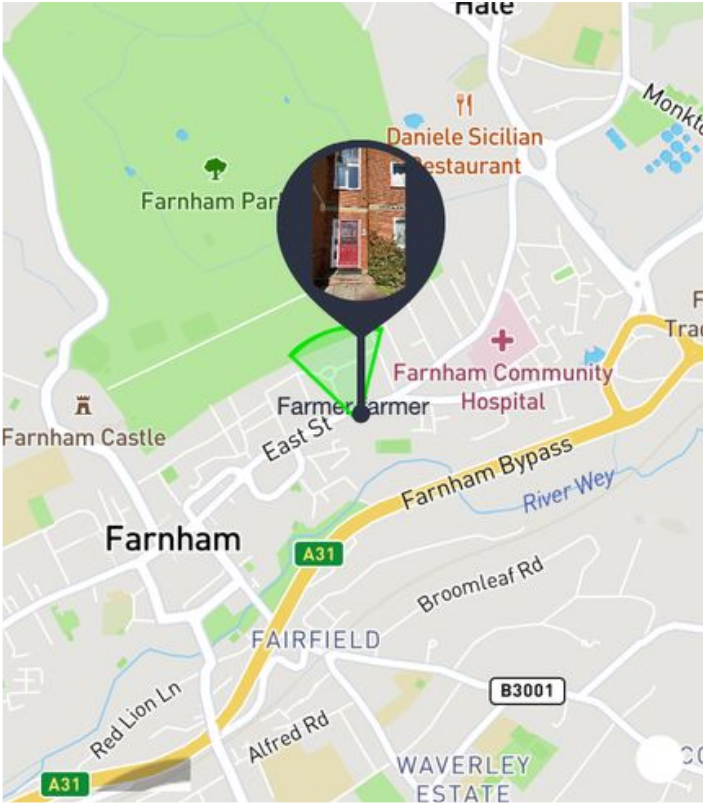
Photo location has not been
verified yet
Photo is original

Farmer farmer



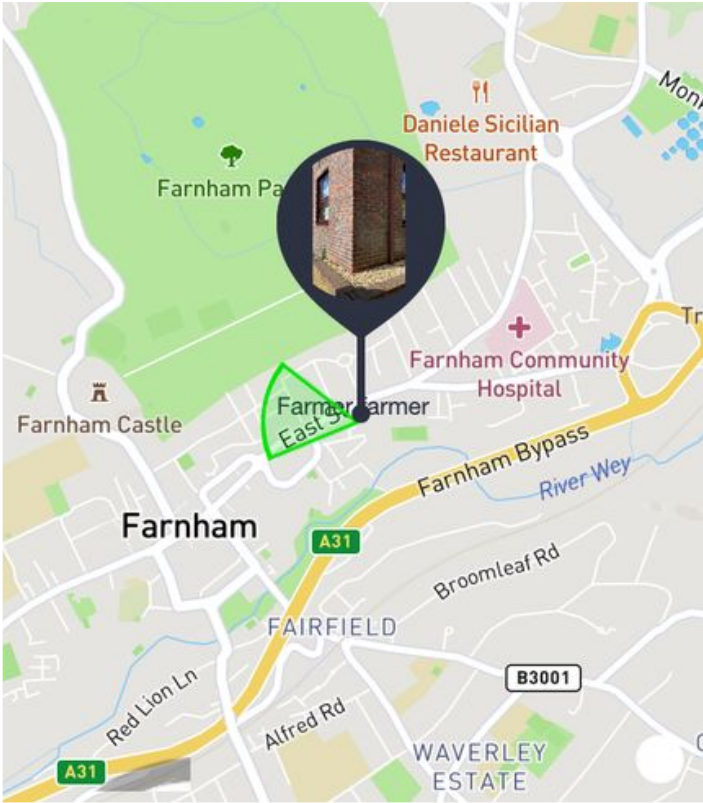
| | |
|--|---------------------|
| Latitude | 51.219254 |
| Longitude | -0.794443 |
| Altitude | |
| Azimut | 0.0644687 m |
| Vertical angle | |
| Note | |
| Device | |
| Accuracy | |
| Distance | |
| Distance (GNSS) | |
| Timestamp (UTC) | |
| Created(UTC) | 2024-09-28 12:09:28 |
| Photo location has not been verified yet | |
| Photo is original | |

Farmer farmer



| | |
|--|---------------------|
| Latitude | 51.218834 |
| Longitude | -0.790784 |
| Altitude | |
| Azimut | 343.932 m |
| Vertical angle | |
| Note | grundwell Farnham |
| Device | |
| Accuracy | |
| Distance | |
| Distance (GNSS) | |
| Timestamp (UTC) | |
| Created(UTC) | 2024-09-28 12:18:37 |
| Photo location has not been verified yet | |
| Photo is original | |

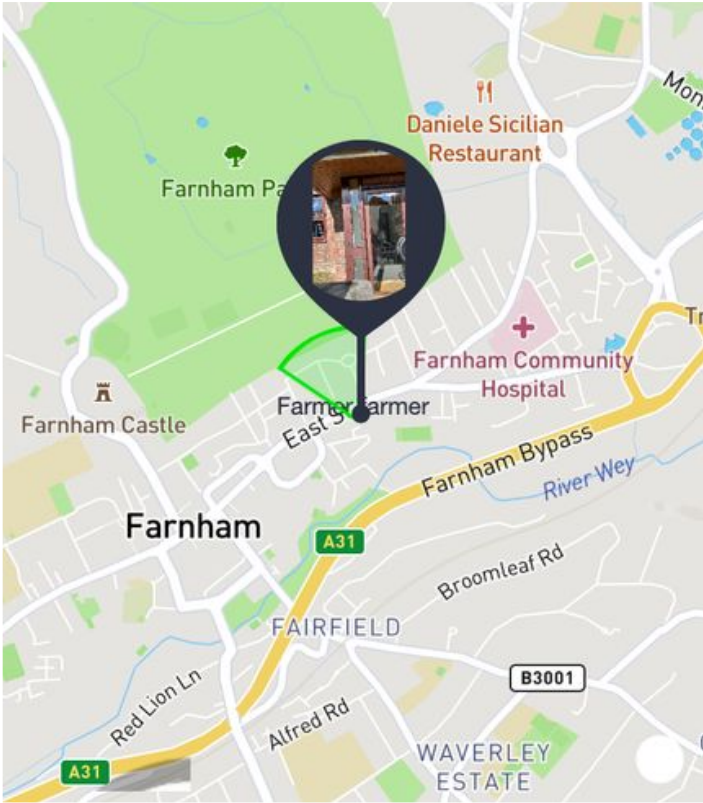
Farmer farmer



| | |
|-----------------|---------------------|
| Latitude | 51.218491 |
| Longitude | -0.791481 |
| Altitude | |
| Azimut | 277.708 m |
| Vertical angle | |
| Note | |
| Device | |
| Accuracy | |
| Distance | |
| Distance (GNSS) | |
| Timestamp (UTC) | |
| Created(UTC) | 2024-09-28 12:20:09 |

Photo location has not been
verified yet
Photo is original

Farmer farmer



| | |
|-----------------|---------------------|
| Latitude | 51.218498 |
| Longitude | -0.791652 |
| Altitude | |
| Azimut | 334.011 m |
| Vertical angle | |
| Note | |
| Device | |
| Accuracy | |
| Distance | |
| Distance (GNSS) | |
| Timestamp (UTC) | |
| Created(UTC) | 2024-09-28 12:20:59 |

Photo location has not been
verified yet
Photo is original