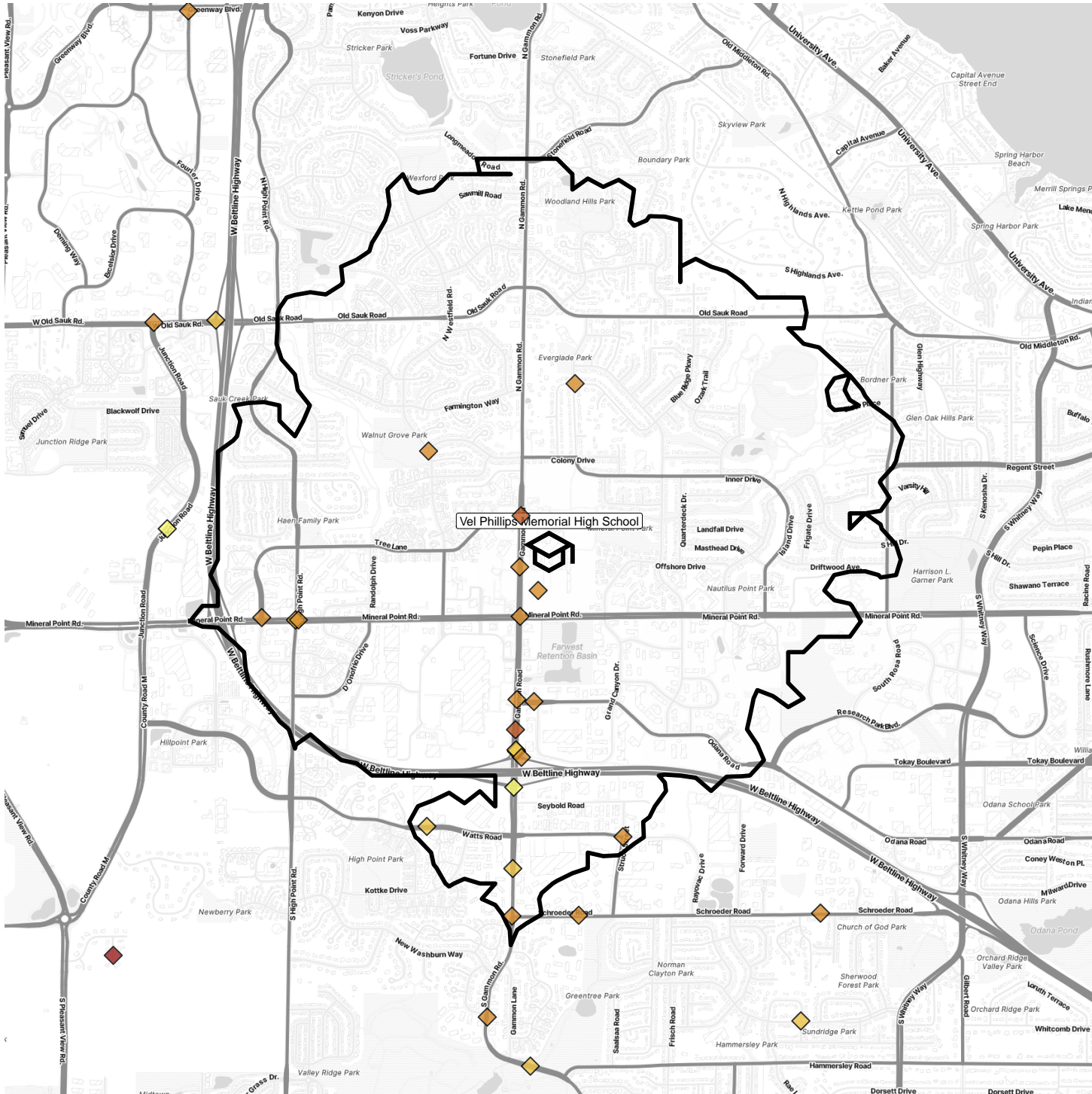








Crashes between cars and youth (<18) pedestrians/bicyclists near Vel Phillips Memorial High School  
Madison Metropolitan School District | 2017 – 2025



 1.5 mile walking boundary

## Crash Severity

-  No apparent injury
-  Possible Injury
-  Suspected Minor Injury
-  Suspected Serious Injury
-  Fatality

Crash data from UW TOPS lab – retrieved 02/2026 per direction of the WisDOT Bureau of Transportation Safety  
Basemap from StadiaMaps and OpenStreetMap Contributors