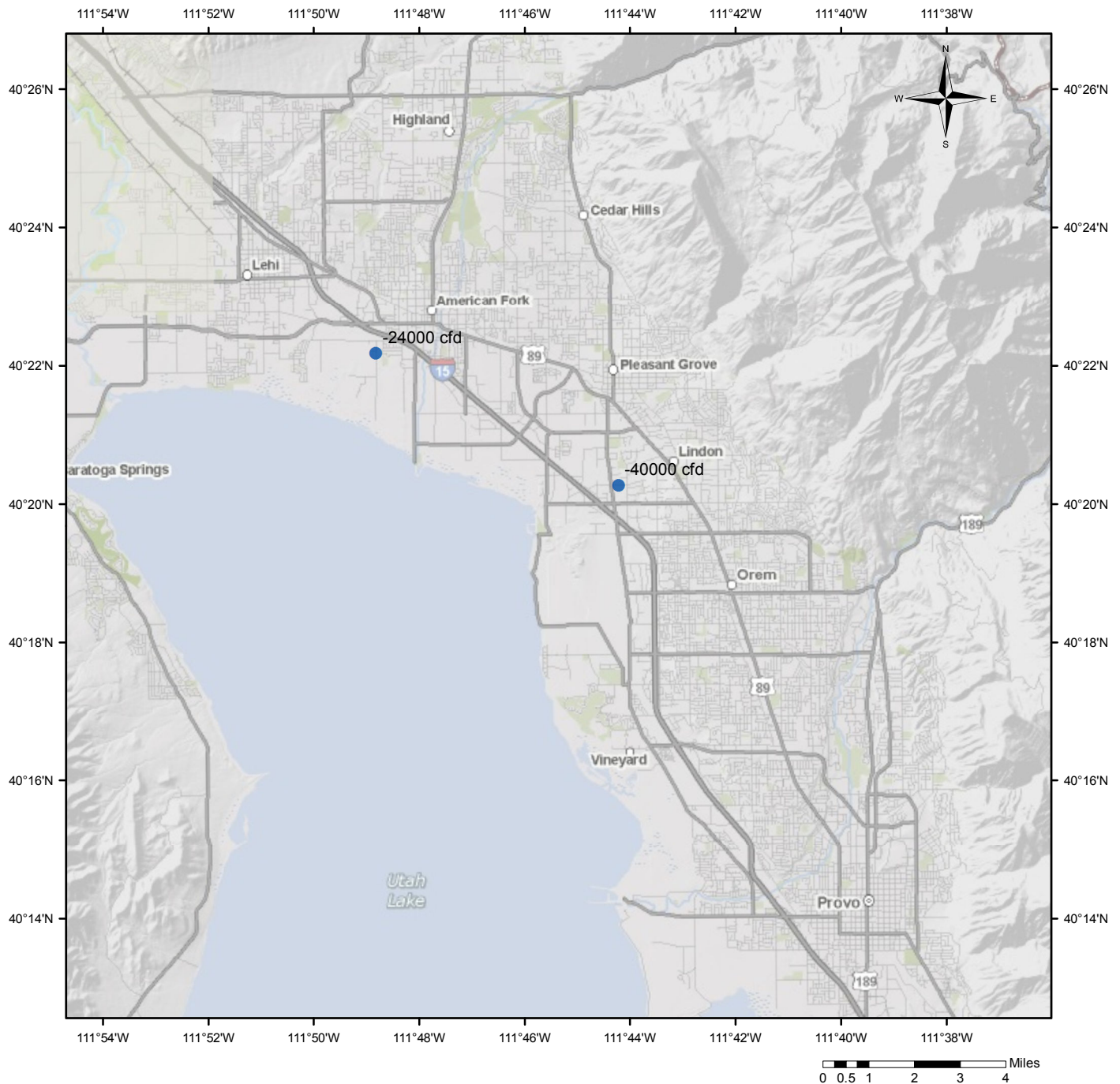


CANIDATE WELL LOCATIONS

North Utah County MODFLOW Model Simulation Results



Legend

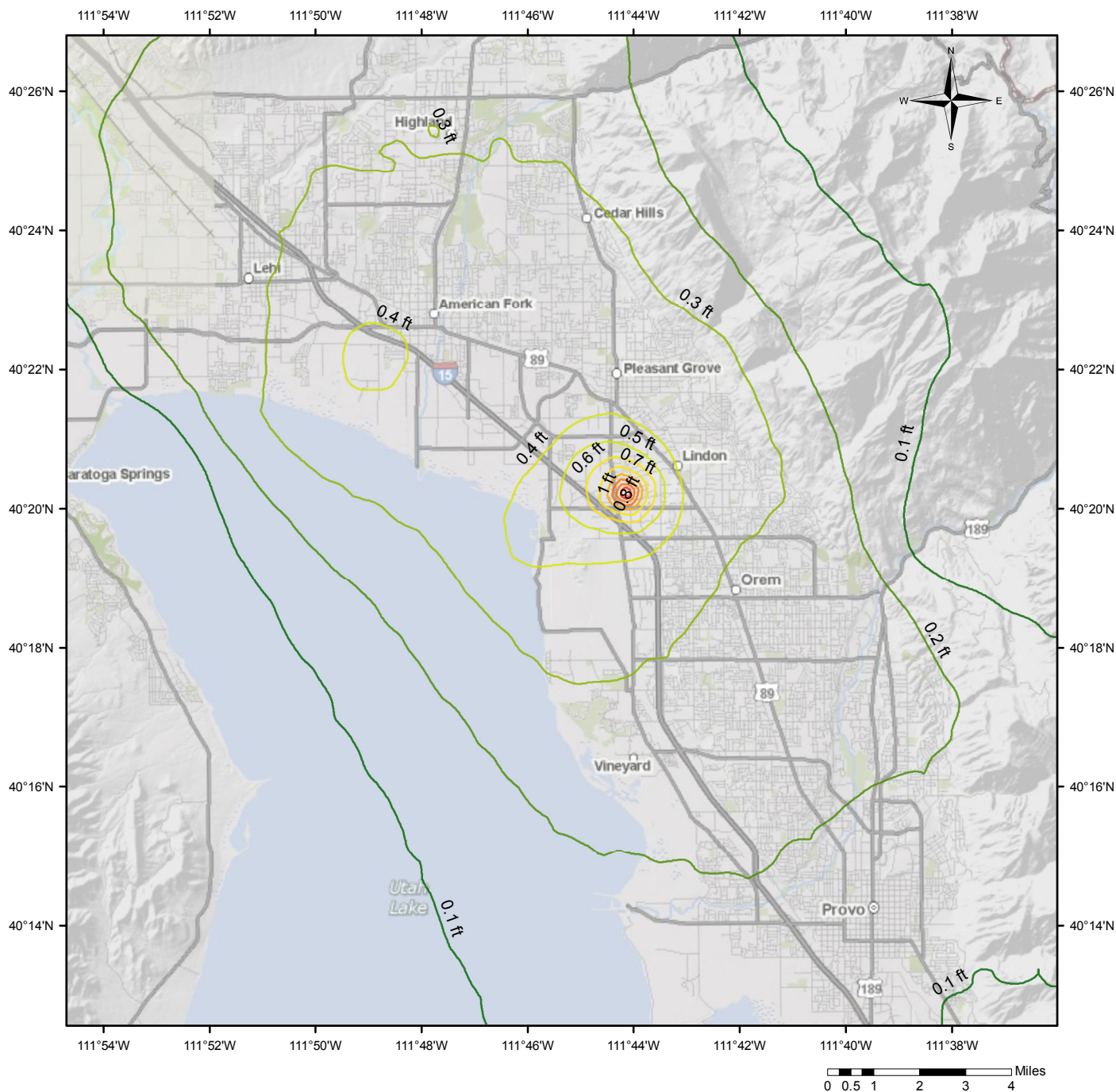
- Canidate Wells

Simulation Date: 3/19/2012

Simulation Time: 6:14:01 PM

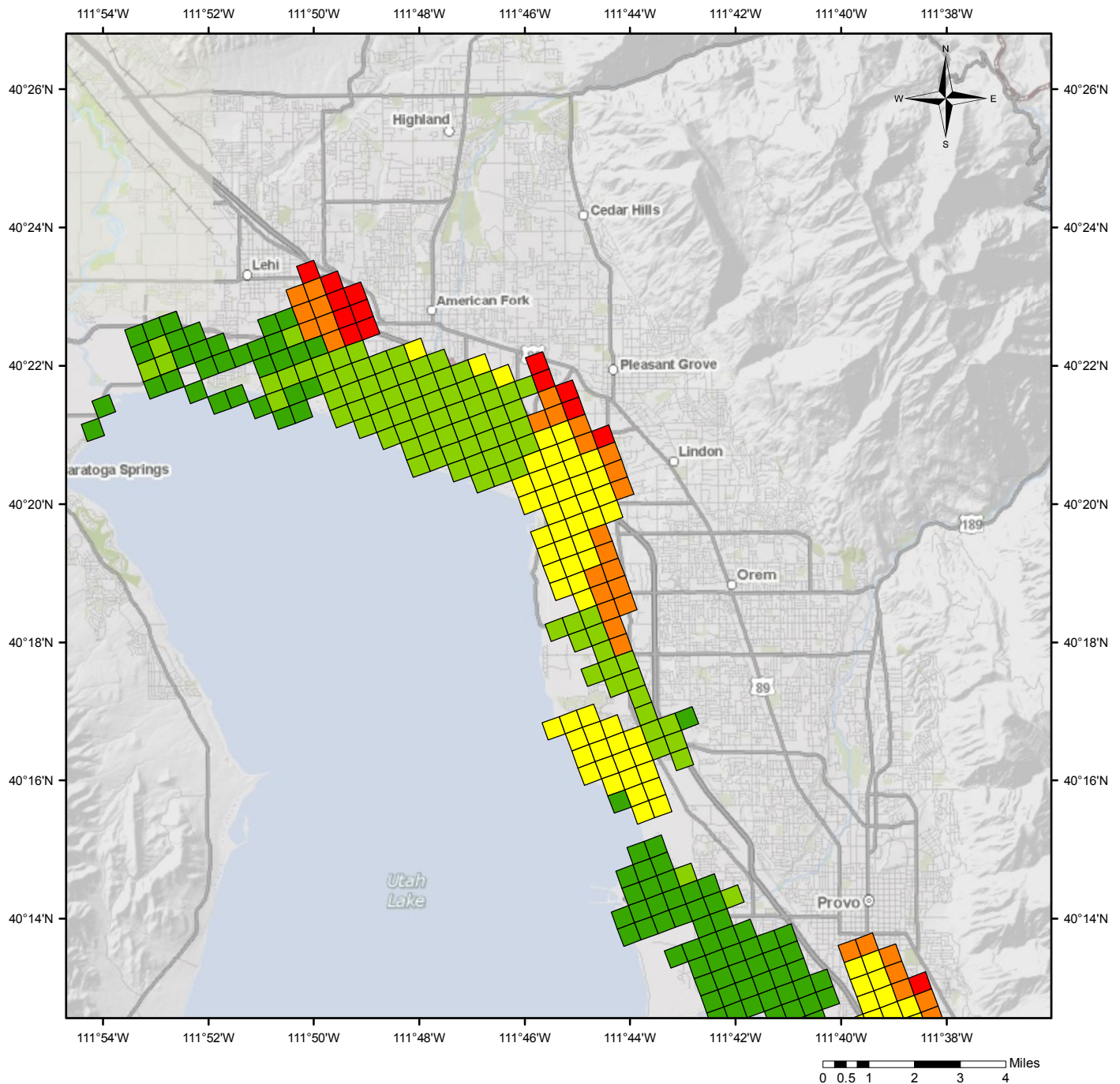
SIMULATED AQUIFER DRAWDOWN: LAYER 4

North Utah County MODFLOW Model Simulation Results



SIMULATED CHANGE IN SPRING FLOW: LAYER 1

North Utah County MODFLOW Model Simulation Results

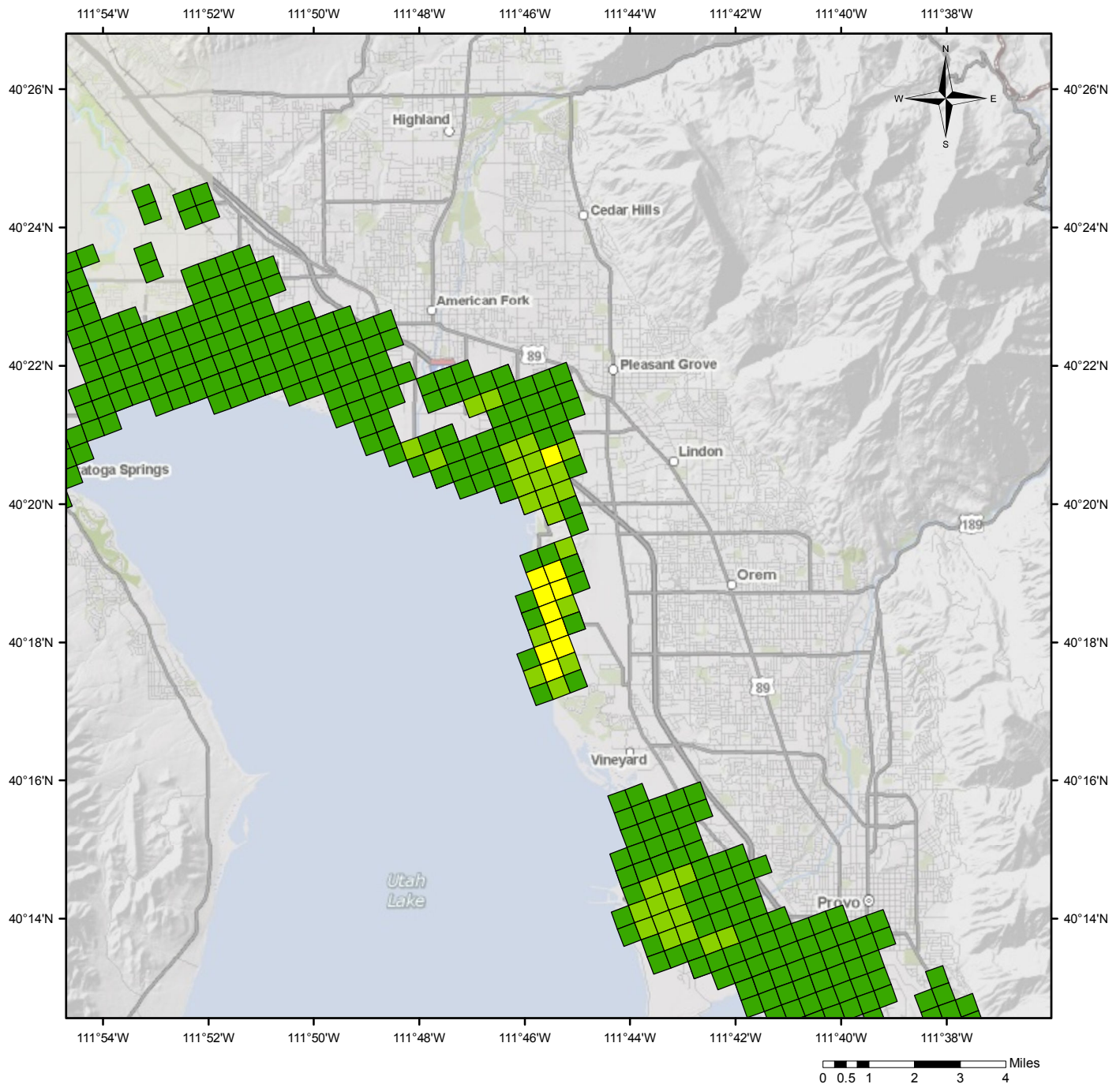


Simulation Date: 3/19/2012

Simulation Time: 6:20:32 PM

SIMULATED CHANGE IN SPRING FLOW: LAYER 2

North Utah County MODFLOW Model Simulation Results



Simulation Date: 3/19/2012

Simulation Time: 6:21:07 PM

SIMULATED CHANGE IN SPRING FLOW: LAYER 3

North Utah County MODFLOW Model Simulation Results

