



## IDEAS

### 1 STACKED BARCHART



### 2 RADAR CHART



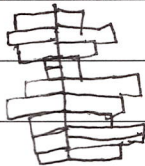
### 3 CHLOROPLITH MAP



### 4 DOT PLOT



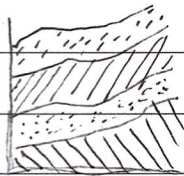
### 5 SPINE CHART




### 6 CONTOUR MAP



### 7 AREA CHART



### 8 LINE CHART



## FILTER

CATEGORISE

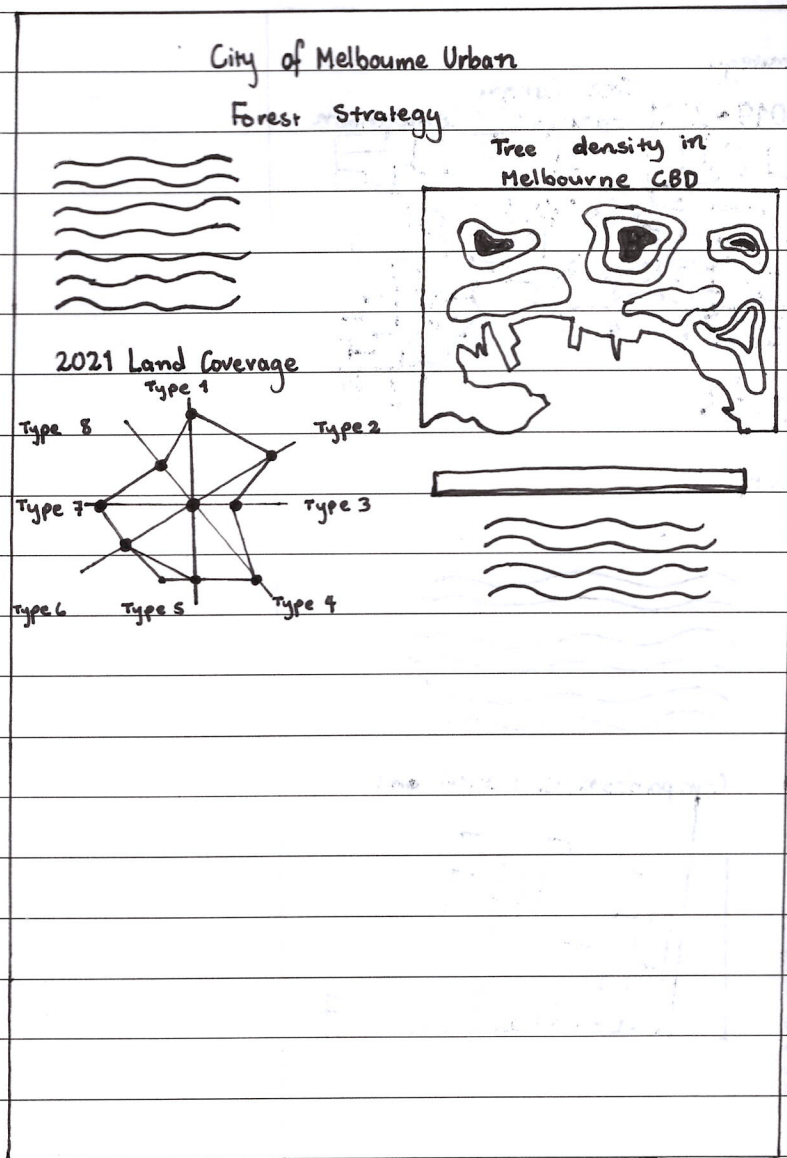
COMBINE & REFINES

QUESTIONS

## LAYOUT

Sheet:

Lucinda Burgin Ulherr

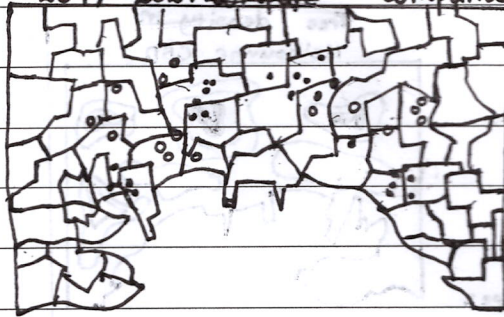
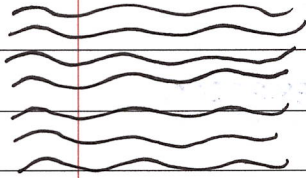


## FOCUS

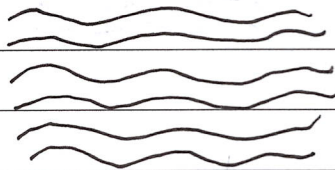
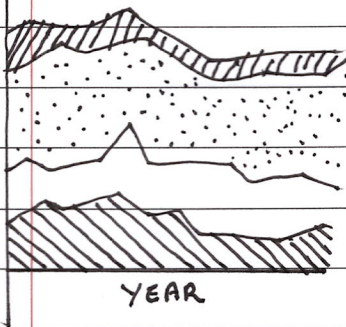
# LAYOUT

## City of Melbourne Urban Forest Strategy

### 2019 - 2021 ~~Comparison~~ Tree Canopy Comparison



## Victoria Land Cover 1988-2024



## Comparison of Natural and Artificial Land Cover VIC NSW

