














































	ILLINOIS CENTRAL			ILLINOIS CENTRAL			ILLINOIS CENTRAL			
	PRESIDENT'S CERTIFICATE			1 SHARE 10%			1 SHARE 10%			
	ILLINOIS CENTRAL			ILLINOIS CENTRAL			ILLINOIS CENTRAL			
	1 SHARE 10%			1 SHARE 10%			1 SHARE 10%			
	ILLINOIS CENTRAL			ILLINOIS CENTRAL			ILLINOIS CENTRAL			
	1 SHARE 10%			2 SHARES 20%			1 SHARE 10%			
	ILLINOIS CENTRAL			ILLINOIS CENTRAL			ILLINOIS CENTRAL			
	1 SHARE 10%			2 SHARES 20%			1 SHARE 10%			
	GULF, MOBILE, & OHIO			GULF, MOBILE, & OHIO			GULF, MOBILE, & OHIO			
	1 SHARE 10%			1 SHARE 10%			1 SHARE 10%			
	GULF, MOBILE, & OHIO			GULF, MOBILE, & OHIO			GULF, MOBILE, & OHIO			
	1 SHARE 10%			1 SHARE 10%			1 SHARE 10%			
	GULF, MOBILE, & OHIO			GULF, MOBILE, & OHIO			WEST POINT ROUTE			
	1 SHARE 10%			1 SHARE 10%			2 SHARES 20%			
	WEST POINT ROUTE			WEST POINT ROUTE			WEST POINT ROUTE			
	PRESIDENT'S CERTIFICATE			1 SHARE 10%			1 SHARE 10%			

	WEST POINT ROUTE				WEST POINT ROUTE				WEST POINT ROUTE				WEST POINT ROUTE		
	1 SHARE	10%			1 SHARE	10%			1 SHARE	10%			1 SHARE	10%	
	WEST POINT ROUTE				WEST POINT ROUTE				WEST POINT ROUTE				MISSOURI PACIFIC LINES		
	1 SHARE	10%			1 SHARE	10%			1 SHARE	10%			PRESIDENT'S CERTIFICATE		
	MISSOURI PACIFIC LINES				MISSOURI PACIFIC LINES				MISSOURI PACIFIC LINES				MISSOURI PACIFIC LINES		
	1 SHARE	10%			1 SHARE	10%			1 SHARE	10%			1 SHARE	10%	
	MISSOURI PACIFIC LINES				MISSOURI PACIFIC LINES				MISSOURI PACIFIC LINES				MISSOURI PACIFIC LINES		
	1 SHARE	10%			1 SHARE	10%			1 SHARE	10%			1 SHARE	10%	
	SOUTHERN RAILROAD				SOUTHERN RAILROAD				SOUTHERN RAILROAD				SOUTHERN RAILROAD		
	PRESIDENT'S CERTIFICATE														
	2 SHARES	20%			1 SHARE	10%			1 SHARE	10%			1 SHARE	10%	

	SOUTHERN RAILROAD				SOUTHERN RAILROAD				SOUTHERN RAILROAD				SOUTHERN RAILROAD	
1 SHARE	10%			1 SHARE	10%			1 SHARE	10%			1 SHARE	10%	
	SOUTHERN RAILROAD				TEXAS AND PACIFIC				TEXAS AND PACIFIC				TEXAS AND PACIFIC	
1 SHARE	10%				PRESIDENT'S CERTIFICATE				1 SHARE	20%			1 SHARE	20%
	TEXAS AND PACIFIC				KATY				KATY				KATY	
1 SHARE	20%				PRESIDENT'S CERTIFICATE				1 SHARE	20%			1 SHARE	20%
	KATY				FRISCO				FRISCO				FRISCO	
1 SHARE	20%				PRESIDENT'S CERTIFICATE				1 SHARE	20%			1 SHARE	20%
	FRISCO				SOUTHERN PACIFIC				SOUTHERN PACIFIC				SOUTHERN PACIFIC	
1 SHARE	20%				PRESIDENT'S CERTIFICATE				1 SHARE	20%			1 SHARE	20%



SOUTHERN PACIFIC

1 SHARE 20%



SANTA FE

1 SHARE 20%



SANTA FE

PRESIDENT'S CERTIFICATE

2 SHARES 40%



SANTA FE

1 SHARE 20%



SANTA FE

1 SHARE 20%

2 \$80

2 \$80

2 \$80

2 \$80

RUSTED BY 4

RUSTED BY 4

RUSTED BY 4

RUSTED BY 4

RUSTED BY 4

RUSTED BY 4

RUSTED BY 4

3 \$180

3 \$180

3 \$180

3 \$180

RUSTED BY 6

RUSTED BY 6

RUSTED BY 6

RUSTED BY 6

3 \$180

4 \$300

4 \$300

4 \$300

RUSTED BY 6

RUSTED BY D

RUSTED BY D

RUSTED BY D

5	\$500	5	\$500	6	\$630	D	\$900
---	-------	---	-------	---	-------	---	-------



PERMANENT

PERMANENT

PERMANENT

PERMANENT

D	\$900	D	\$900	D	\$900	D	\$900
---	-------	---	-------	---	-------	---	-------

PERMANENT

PERMANENT

PERMANENT

PERMANENT

1	2	3	4
---	---	---	---

1	2	3	4
---	---	---	---

