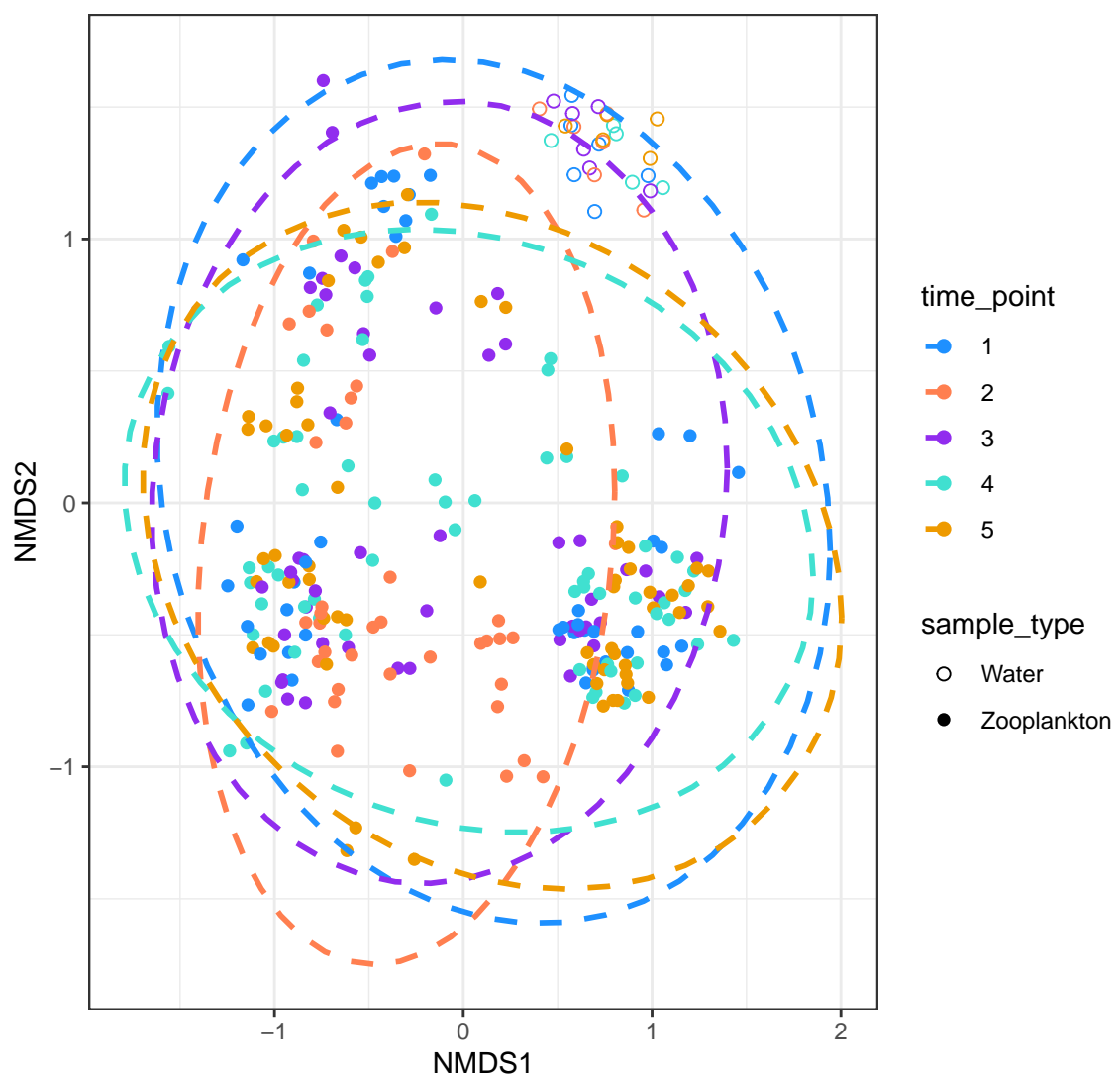
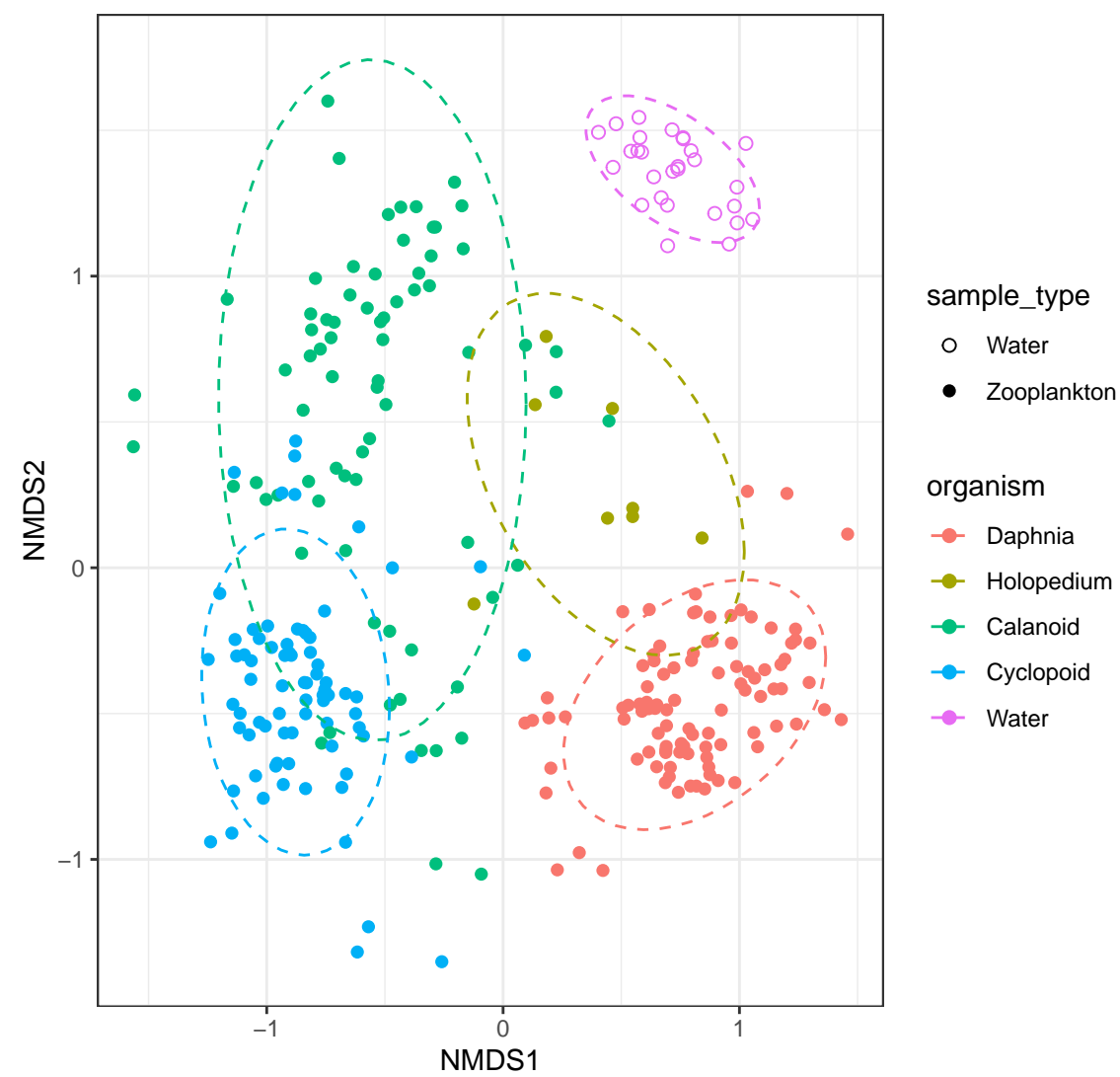
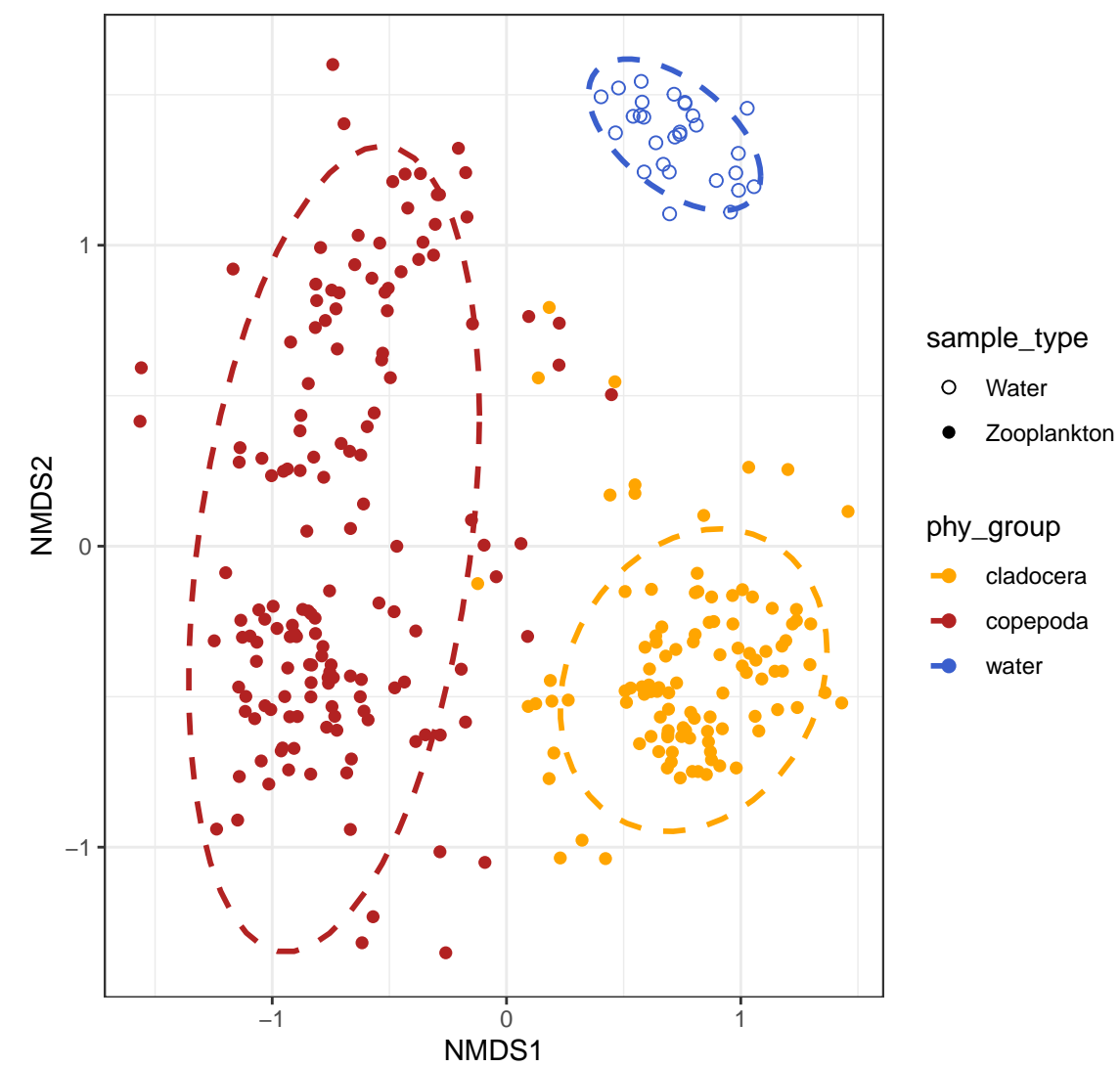
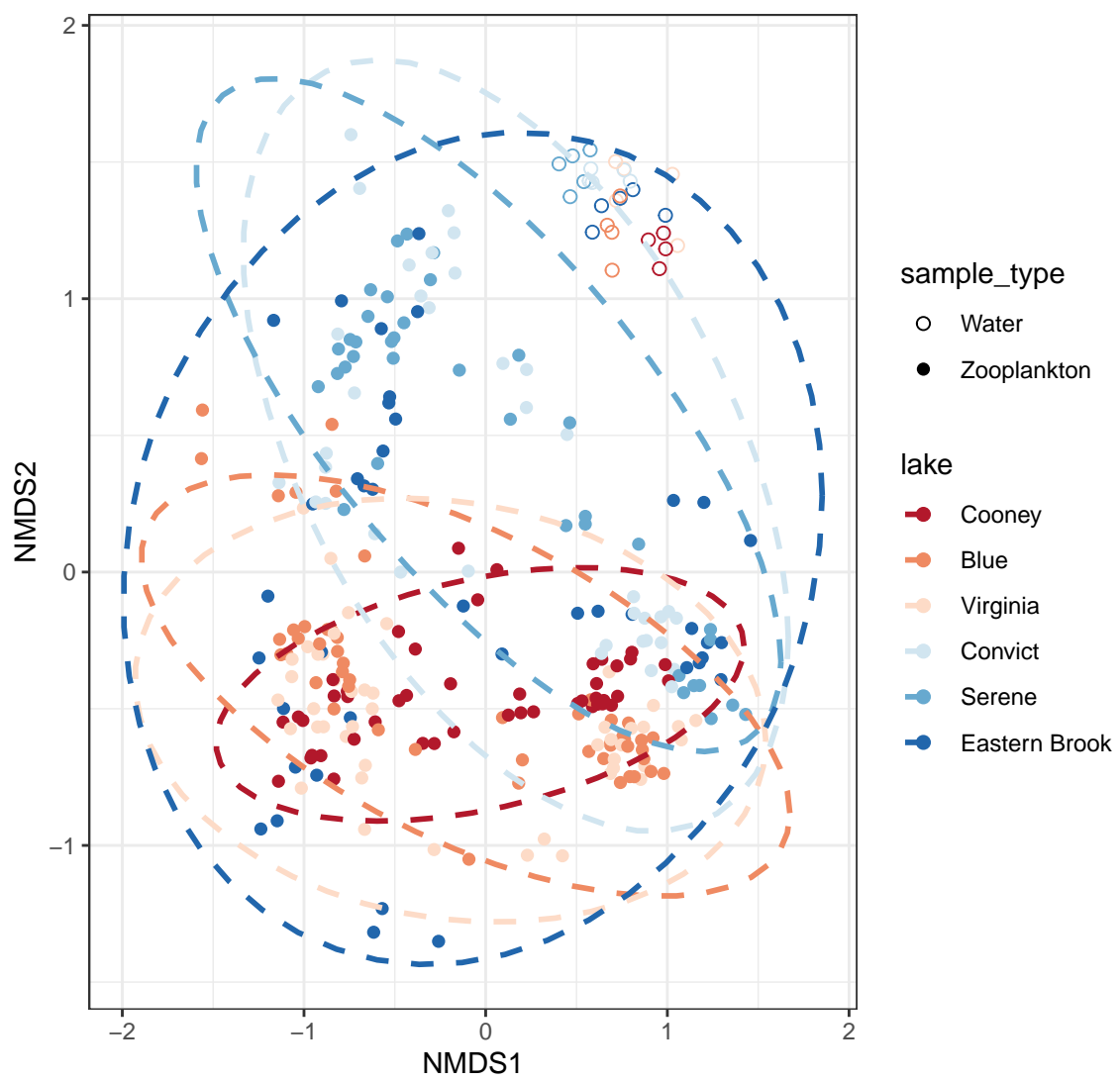
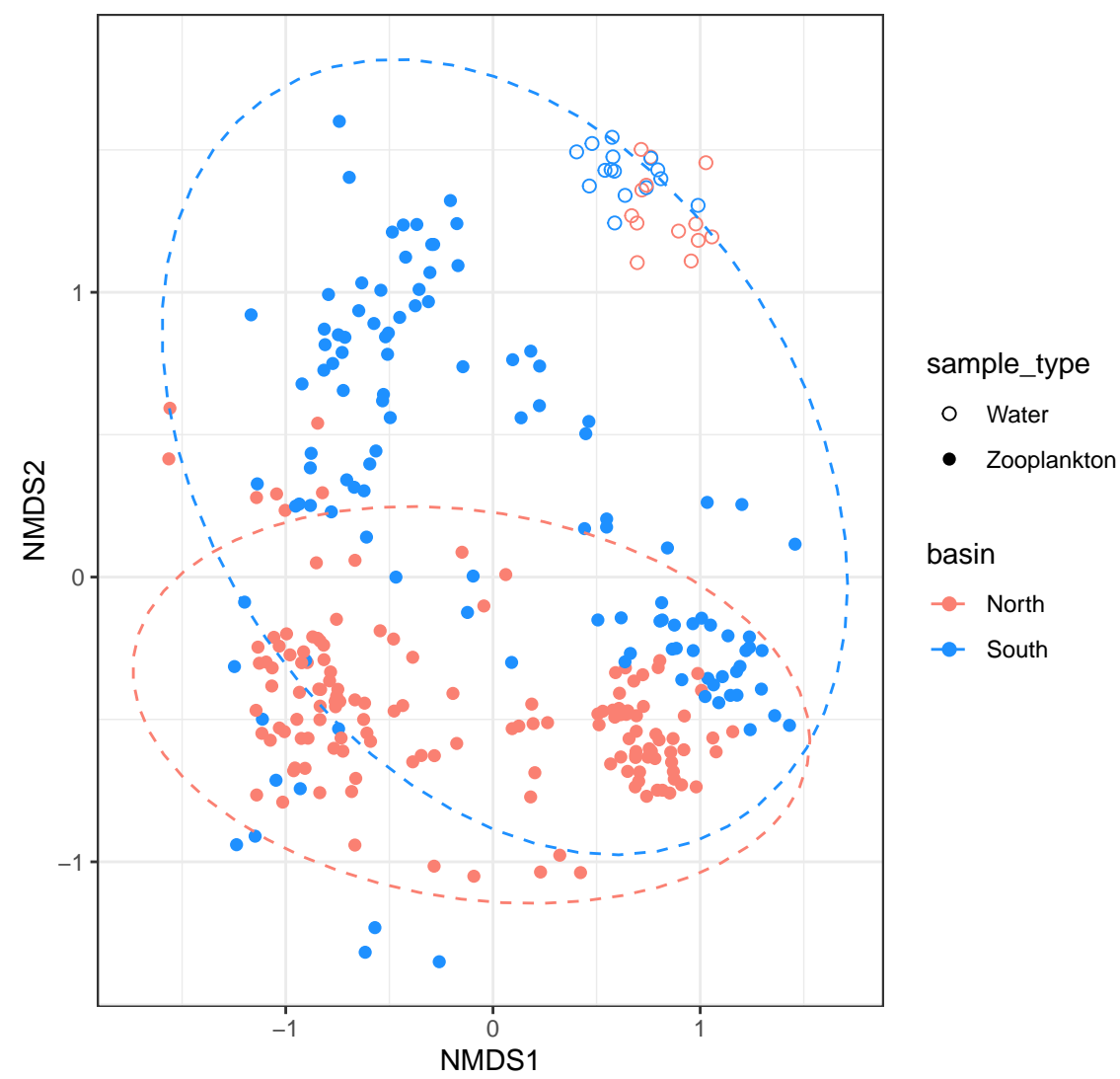


**A** by Time, pooled**B** by Taxa, pooled**C** by Phygroup, pooled**D** by Lake, pooled**E** by Basin, pooled**F** by Elevation, pooled