

WTWY Street Team Placement: Fall Gala (Oct 2021)

Ryan Werth
Christine Lloyd
Tara Ziegler



Sept 25, 2020

Project Background



Scoring Model



Highlighting the highest target value stations

- Near university: +4
- Tech area: +2
- High income: +1

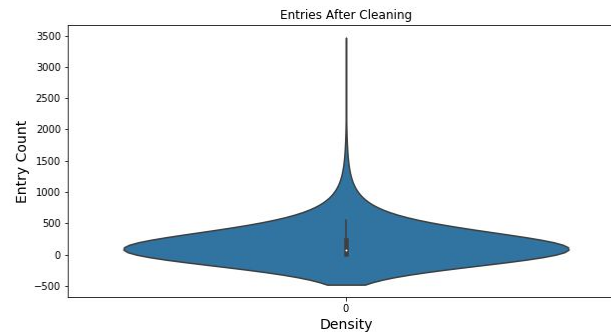
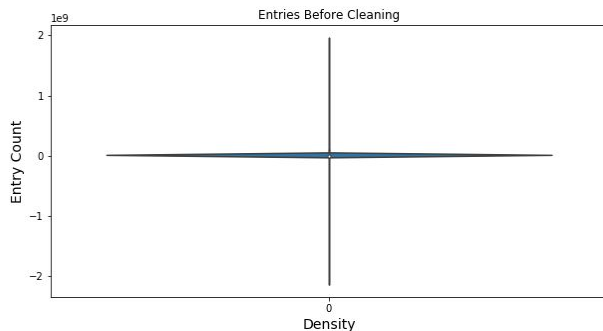


Data Cleansing & Resolving Anomalies

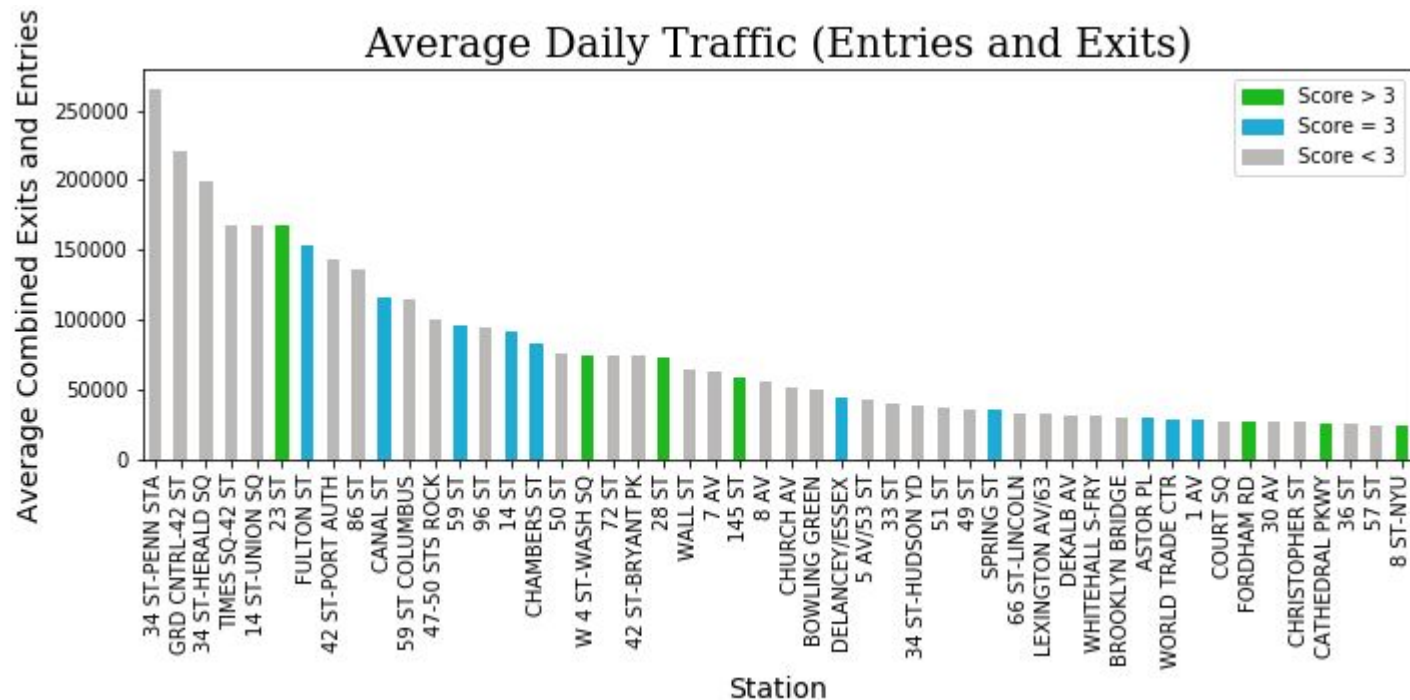
```
count      1853013
mean       -5437
std        4137171
min        -2129136891
25%         8
50%         69
75%        225
max        1953780280
```

Retained ~99%

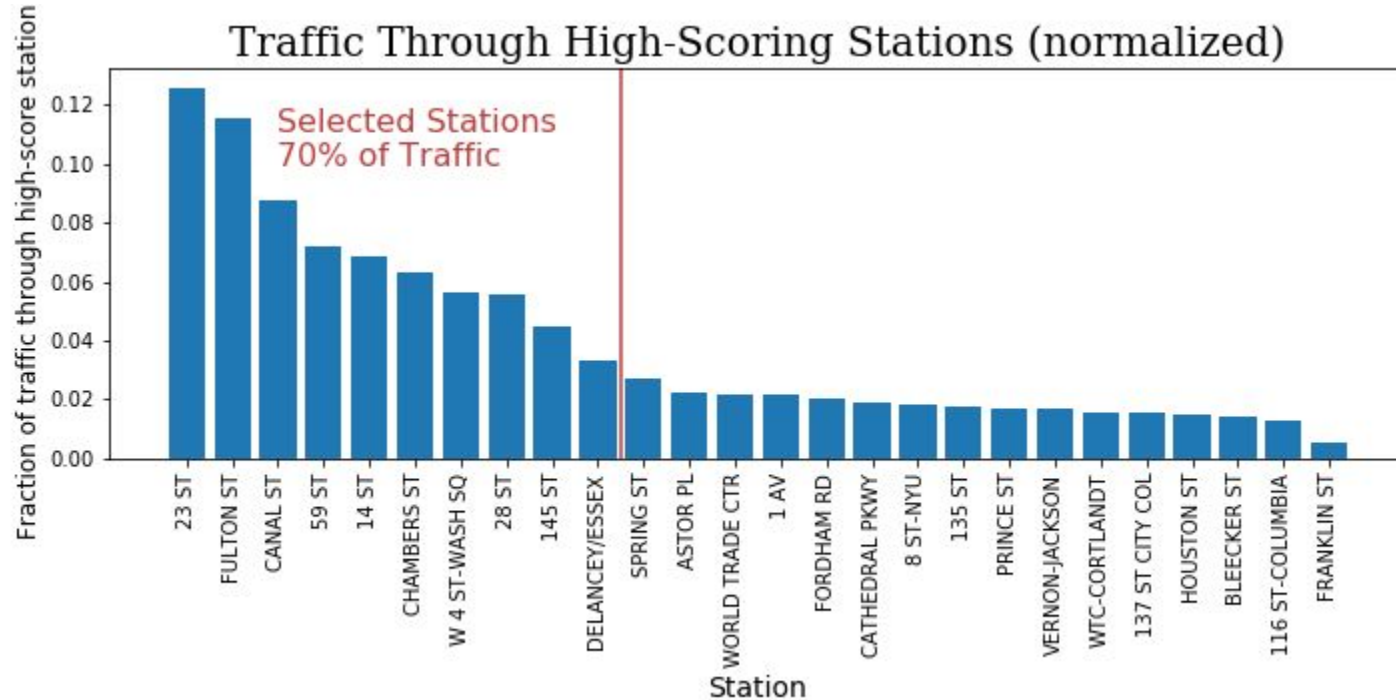
```
count      1830554
mean         166
std         240
min          0
25%          9
50%         70
75%        227
max         2987
```



Daily Traffic And Interested Stations

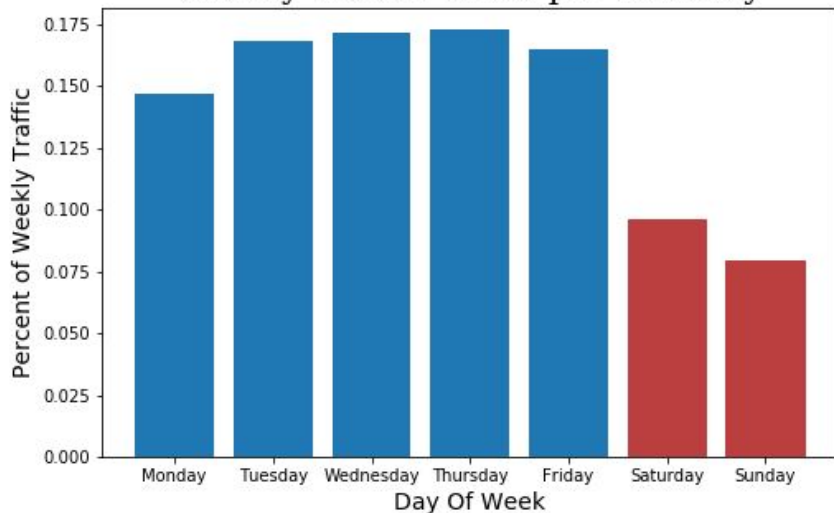


Focusing on Top Ten Highest-Scoring Stations

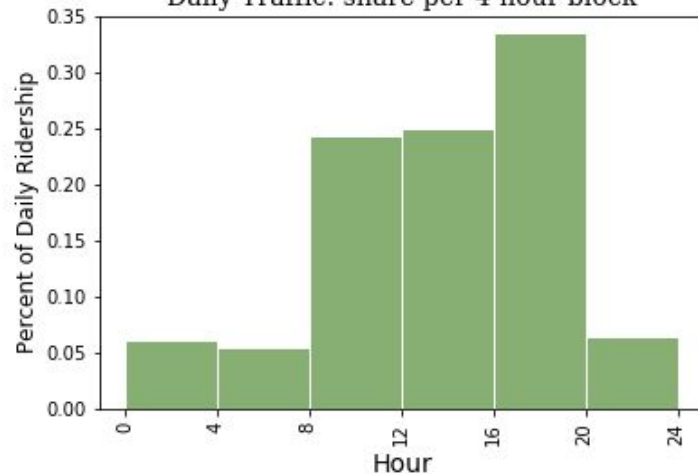


Traffic by Day & Time of Day

Weekly Traffic: share per weekday



Daily Traffic: share per 4-hour block

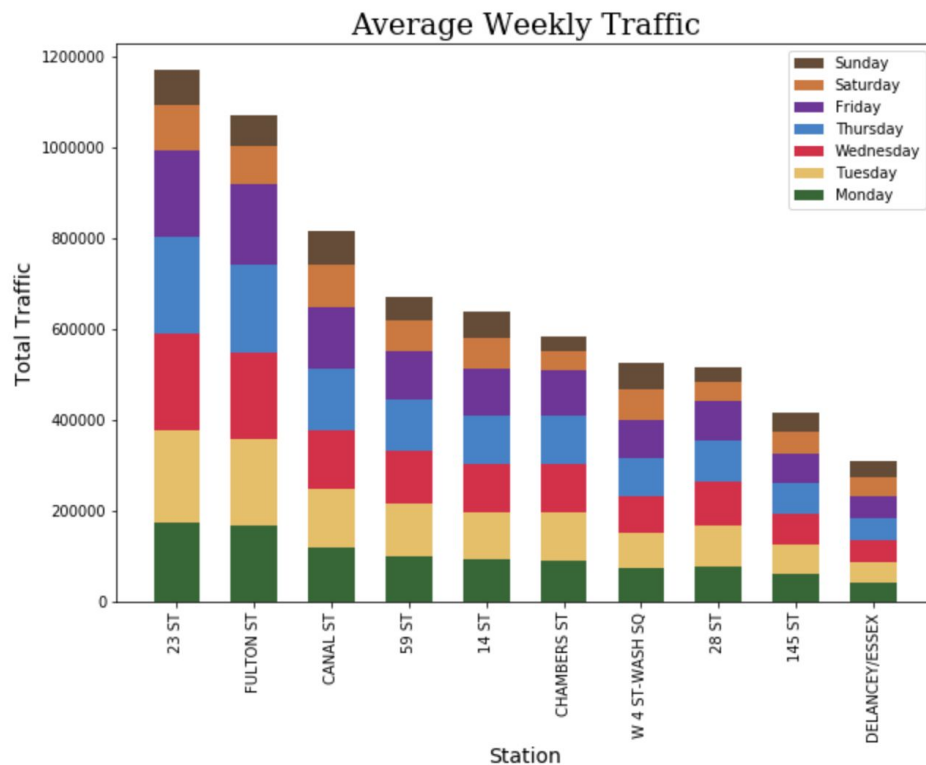


Recommendation: Top Stations for Weekday Rush Hour

1. 23rd Street
2. Fulton Street
3. Canal Street
4. 59th Street
5. 14th Street
6. Chambers Street
7. West 4th Street/
Washington Sq
8. 28th Street
9. 145th Street
10. Delancey/Essex



Appendix



Appendix – scoring model

- [Google search for top colleges in NYC, NY with tech majors \(CS, biotech, physics, etc.\)](#)
- Google search for tech hotspots in NYC
- [Wealthiest neighborhoods in NYC \(as of 2017\)](#)
- Google maps searches for subway stops
 - Within 10 minute walk of above colleges
 - Within given tech neighborhoods
(Flatiron/Silicon Alley, SoHo, DUMBO, Industry City, Long Island City)
 - Within wealthy neighborhoods
(Turtle Bay, Lincoln Sq, Battery Park City, Midtown, Flatiron, West Village)
- Results collated, matched to MTA Station codes, and scoring dataframe created

