

CHAPTER 1

INTRODUCTION

Smart parking systems have emerged as a transformative solution to alleviate the perennial issue of parking space scarcity in urban areas. With the rapid urbanization and the ever-growing number of vehicles on the road, finding a free parking spot has become a daunting challenge for drivers, leading to congestion, frustration, and even safety hazards. To address this pressing concern, innovative technologies such as **ESP32E12** and **Blynk Cloud** are being leveraged to develop smart parking solutions that streamline the parking process and optimize space utilization.

At the heart of smart parking systems lies the integration of **ESP32E12**, a versatile microcontroller, and parking sensors, which detect the presence or absence of vehicles in parking spaces. By deploying these sensors across parking lots or along streets, real-time data on parking space occupancy can be collected and transmitted to **Blynk Cloud**. This information is then made accessible to drivers through the **Blynk mobile app**, enabling them to locate available parking spots with ease and efficiency.

The implementation of smart parking systems promises a myriad of benefits for both drivers and urban communities. Firstly, it alleviates the frustration and time wasted in circling around in search of parking, enhancing the overall convenience and experience of urban mobility. Moreover, by guiding drivers directly to vacant parking spaces, smart parking systems contribute to reduced traffic congestion and carbon emissions, fostering a cleaner and more sustainable urban environment.

Furthermore, smart parking solutions enhance safety by minimizing the need for drivers to maneuver in congested parking lots or along busy streets, thereby reducing the risk of accidents and collisions. Additionally, by discouraging illegal parking and unauthorized use of parking spaces, these systems help improve traffic flow and ensure equitable access to parking for all residents and visitors.

Beyond the immediate benefits to drivers, smart parking initiatives have broader implications for urban planning and development. By optimizing parking space utilization and reducing the need for expansive parking infrastructure, cities can reclaim valuable land for green spaces, pedestrian walkways, or mixed-use developments, thereby enhancing the overall liveability and vibrancy of urban areas. Smart parking systems represent a proactive and innovative approach to addressing the challenges of urban parking congestion and inefficiency.

Through the integration of advanced technologies like **ESP32E12** and **Blynk Cloud**, these systems offer a holistic solution that enhances convenience, safety, and sustainability in urban mobility.



Fig 1.1: Smart Parking

Problem Statement:

In urban centers worldwide, the exponential growth in population density has led to a corresponding surge in the number of vehicles on the roads. As a result, densely populated areas face multiple challenges stemming from the strain on existing transportation infrastructure. In bustling city centers, the surge in the number of vehicles has led to a host of challenges for both drivers and urban communities. As the population grows, so does the number of cars on the road, exacerbating issues such as traffic congestion, wasted space, and prolonged parking searches. Drivers often find themselves stuck in gridlock, struggling to navigate through crowded streets and locate available parking spots. This not only wastes valuable time but also contributes to frustration and stress.

The problem is compounded by the inefficient use of parking space, with vehicles often double-parked or occupying spaces for extended periods, leading to a shortage of parking options for others. Additionally, the process of finding a parking spot can be time-consuming and daunting, as drivers circle around blocks or parking lots in search of an open space. This not only adds to the traffic woes but also increases the risk of accidents and conflicts among drivers vying for the same spots.

Furthermore, the lack of organized parking management exacerbates the situation, with limited enforcement of parking regulations and inadequate infrastructure to accommodate the growing number of vehicles. This results in chaotic parking situations, with vehicles haphazardly parked along streets or in unauthorized areas, obstructing traffic flow and posing safety hazards for pedestrians and other road users. Overall, the escalating challenges of congestion, wasted space, and time-consuming parking searches in city centers highlight the urgent need for effective solutions to optimize parking management and enhance urban mobility.

Addressing these issues is crucial not only for improving the quality of life for residents and visitors but also for ensuring the efficient functioning of urban infrastructure and fostering sustainable urban development.

Problem Scope:

The problem scope for smart parking entails addressing issues such as parking congestion, inefficient space utilization, lack of real-time data on parking availability, inadequate fault detection mechanisms, scalability challenges, compatibility with existing infrastructure, and concerns regarding data security and privacy.

Manual Monitoring and Inefficient Space Utilization:

- Existing parking management systems rely heavily on manual monitoring, leading to inefficiencies in space utilization.
- Without real-time data, drivers struggle to find available parking spaces, resulting in wasted time and increased traffic congestion.

Limited Accessibility and Information Dissemination:

- Lack of remote accessibility hampers drivers' ability to access real-time parking information from different locations.
- Parking operators face challenges in disseminating parking availability data to drivers effectively, leading to frustration and congestion.

Lack of Remote Accessibility:

- The absence of remote monitoring capabilities limits the ability of healthcare professionals and facility managers to access real-time data from different locations.
- Remote inaccessibility hampers quick decision-making and proactive response to emerging issues.

Integration Challenges with Urban Infrastructure:

- Current parking systems often lack seamless integration with urban infrastructure, such as traffic management systems and public transportation networks.
- Lack of integration complicates data flow and coordination efforts among different stakeholders, hindering effective parking management.

Safety and Compliance Concerns:

- Compliance with safety standards and regulations governing parking facilities is crucial for ensuring the well-being of drivers and pedestrians.

- The absence of dedicated systems designed to meet or exceed these standards leaves parking facilities vulnerable to safety breaches.

Operational Disruptions and Congestion:

- Inefficient monitoring and delayed space detection contribute to operational disruptions in parking facilities.
- Operational disruptions, such as overcrowding and insufficient parking availability, lead to increased traffic congestion and safety hazards.

Complex Facility Management:

- The disjointed nature of existing parking management systems adds complexity to overall facility management.
- Lack of integration with other urban systems complicates decision-making processes and coordination efforts among stakeholders.

Risk to Patient Safety:

- The cumulative impact of manual monitoring, limited accessibility, and operational disruptions poses a direct risk to urban mobility.
- Inefficient parking management contributes to traffic congestion, pollution, and reduced accessibility, negatively impacting the quality of life in urban areas.

Addressing these challenges requires the development and implementation of a comprehensive Smart Parking System leveraging IoT technologies. This system aims to provide real-time parking information, enhance accessibility, improve safety and compliance, optimize space utilization, streamline facility management, and ultimately contribute to sustainable urban mobility and a better quality of life for residents and visitors.



Figure 1.3: Technologies used for Detecting Vacant places for parking vehicle

Advantages of Implementing a Smart Parking System Using IoT:

Smart parking offers numerous advantages, including reduced traffic congestion by guiding drivers directly to available parking spaces, thereby minimizing circling and search time. It optimizes space utilization, allowing for more efficient use of parking facilities and potentially increasing revenue for parking operators. Additionally, smart parking enhances convenience and user experience by providing real-time availability information through mobile applications or electronic signage. It improves safety by reducing the need for drivers to maneuver in crowded parking lots or along busy streets, lowering the risk of accidents and collisions. Overall, smart parking contributes to a more sustainable and livable urban environment by promoting smoother traffic flow, reducing emissions, and enhancing the overall quality of urban mobility.

Real-time Monitoring:

- Enables continuous monitoring of parking space occupancy in real-time.
- Provides up-to-date information on available parking spaces, reducing time spent searching for parking spots.

Early Space Detection:

- Utilizes IoT sensors and intelligent algorithms to detect parking space availability in advance.
- Minimizes congestion and frustration by guiding drivers to vacant parking spots efficiently.

Enhanced User Experience:

- Improves the overall parking experience for drivers by reducing search time and stress.
- Enhances convenience and satisfaction levels, leading to positive perceptions of urban mobility.

Remote Accessibility:

- Allows drivers to access parking availability information remotely via mobile applications or digital platforms.
- Enables proactive planning and decision-making, even before arriving at the parking destination.

Improved Traffic Flow:

- Optimizes traffic flow by guiding drivers directly to available parking spaces, reducing congestion and gridlock.

- Contributes to smoother urban mobility and reduced environmental pollution from vehicle emissions.

Seamless Integration:

- Integrates with urban infrastructure, including traffic management systems and navigation apps.
- Facilitates data exchange and coordination among different stakeholders, enhancing overall parking management efficiency.

Cost Efficiency:

- Reduces fuel consumption and vehicle emissions associated with circling in search of parking spaces.
- Minimizes parking fines and penalties by providing accurate information on parking availability and regulations.

Data-driven Decision Making:

- Collects parking usage data for analysis and optimization purposes.
- Enables city planners and parking operators to make informed decisions to improve parking infrastructure and policies.

Proactive Maintenance:

- Enables predictive maintenance of parking infrastructure by detecting malfunctions or issues in real-time.
- Reduces downtime and maintenance costs by addressing problems before they escalate.

Enhanced Safety and Security:

- Improves safety by reducing the likelihood of accidents caused by drivers circling or double-parking in search of parking.
- Enhances security by monitoring parking facilities for unauthorized access or suspicious activities.

Accessibility for All:

- Supports accessibility initiatives by providing information on designated parking spaces for individuals with disabilities.
- Promotes inclusivity and equal access to parking facilities for all members of the community.

Environmental Sustainability:

- Contributes to environmental sustainability by reducing vehicle emissions and promoting eco-friendly transportation options.

- Supports smart city initiatives aimed at reducing carbon footprint and promoting sustainable urban development.

Implementing a Smart Parking System using IoT technologies offers a comprehensive solution to urban parking challenges. By providing real-time monitoring, enhancing user experience, optimizing traffic flow, and promoting sustainability, the system not only improves parking efficiency but also contributes to a more livable and sustainable urban environment.

1.2 Proposed Solution:

The proposed solution for the smart parking system project involves leveraging the capabilities of NodeMCU and two IR sensors to detect the presence of vehicles in parking spaces. When a vehicle is detected in front of one of the IR sensors, it will trigger the illumination of one LED, indicating that the parking space is occupied. Conversely, if no vehicle is detected, the other LED will glow, signaling that the

parking space is available. This real-time detection and status indication system will enable drivers to easily identify vacant parking spots and make informed decisions, thereby reducing the time spent searching for parking and minimizing traffic congestion. Additionally, by providing clear visual indications, the smart parking system enhances safety and efficiency in parking facilities, contributing to a more seamless and enjoyable urban mobility experience.

Aim and Objectives:

Aim:

The aim of the smart parking system is to revolutionize traditional parking management methods by leveraging innovative technologies to address the pressing challenges of parking scarcity, congestion, and inefficiency in urban environments. By deploying advanced sensors, microcontrollers, and communication networks, the system aims to streamline the parking process, optimize space utilization, and enhance the overall convenience and experience of urban mobility. Through real-time detection of parking space availability and occupancy status, the system seeks to empower drivers with accurate and timely information, enabling them to locate vacant parking spots efficiently and avoid unnecessary delays and frustration. By reducing the time spent searching for parking, the system aims to alleviate traffic congestion, minimize carbon emissions, and improve air quality, contributing to a cleaner, greener, and more sustainable urban environment. Moreover, by providing a seamless and user-friendly parking experience, the system aims to enhance safety and accessibility for drivers of all backgrounds and abilities, fostering inclusive and equitable urban mobility solutions. Ultimately, the aim of the smart parking system is to transform the way we approach parking management, making cities more livable, efficient, and resilient for residents, visitors, and businesses alike.

Objectives:

The objectives of the smart parking system are twofold: Firstly, to utilize IR sensors and NodeMCU technology for accurate and real-time detection of vehicle presence in parking spaces, thereby optimizing space utilization and reducing congestion. Secondly, to develop a user-friendly mobile application interface that enables drivers to conveniently access information about available parking spots, facilitating efficient navigation and minimizing time spent searching for parking. Objectives for Smart Parking with NodeMCU are as follows:

Enhance Parking Accessibility:

- Enable drivers to easily locate and access available parking spaces in urban areas, thereby reducing time spent searching for parking and minimizing traffic congestion.

Optimize Space Utilization:

- Maximize the efficient use of parking facilities by accurately detecting and
- monitoring parking space occupancy in real-time, ensuring that parking resources are utilized effectively.

Improve User Experience:

- Enhance the overall parking experience for drivers by providing convenient and user-friendly tools, such as mobile applications, to access parking availability information and navigate to vacant parking spots effortlessly.

Enhance Safety and Security:

- Increase safety and security in parking facilities by implementing smart parking solutions that deter unauthorized parking, reduce the risk of vehicle theft, and improve visibility and accessibility for pedestrians and other road users.

Reduce Environmental Impact:

- Minimize carbon emissions and environmental pollution associated with vehicle congestion and inefficient parking practices by promoting smoother traffic flow, reducing idling time, and encouraging sustainable transportation alternatives.

Enhance Operational Efficiency:

- Streamline parking management operations for parking operators and municipal authorities by automating data collection, analysis, and reporting processes, enabling proactive maintenance and optimization of parking infrastructure.

Foster Economic Sustainability:

- Drive economic growth and prosperity by supporting local businesses and industries through increased foot traffic and patronage facilitated by easier access to parking, thereby contributing to the vitality and vibrancy of urban communities.

Promote Technological Innovation:

- Stimulate innovation and technological advancement in the field of urban mobility and transportation by leveraging cutting-edge IoT technologies, such

as sensors, data analytics, and connectivity solutions, to develop and deploy smart parking solutions.

Ensure Equity and Accessibility:

- Promote equitable access to parking resources for all residents and visitors, regardless of socioeconomic status, age, or physical ability, by implementing inclusive design principles and ensuring that parking solutions are accessible and affordable to everyone.

Collaborate and Engage Stakeholders:

- Foster collaboration and partnerships among stakeholders, including government agencies, private sector companies, community organizations, and academia, to collectively address parking challenges and co-create sustainable and inclusive parking solutions tailored to the needs of local communities.

CHAPTER 2

Literature Survey

In urban centers worldwide, the exponential growth in population density has led to a corresponding surge in the number of vehicles on the roads. As a result, densely populated areas face multiple challenges stemming from the strain on existing transportation infrastructure. In bustling city centers, the surge in the number of vehicles has led to a host of challenges for both drivers and urban communities. As the population grows, so does the number of cars on the road, exacerbating issues such as traffic congestion, wasted space, and prolonged parking searches. Drivers often find themselves stuck in gridlock, struggling to navigate through crowded streets and locate available parking spots. This not only wastes valuable time but also contributes to frustration and stress. The problem is compounded by the inefficient use of parking space, with vehicles often double-parked or occupying spaces for extended periods, leading to a shortage of parking options for others. Additionally, the process of finding a parking spot can be time-consuming and daunting, as drivers circle around blocks or parking lots in search of an open space. This not only adds to the traffic woes but also increases the risk of accidents and conflicts among drivers vying for the same spots. Furthermore, the lack of organized parking management exacerbates the situation, with limited enforcement of parking regulations and inadequate infrastructure to accommodate the growing number of vehicles. This results in chaotic parking situations, with vehicles haphazardly parked along streets or in unauthorized areas, obstructing traffic flow and posing safety hazards for pedestrians and other road users. Overall, the escalating challenges of congestion, wasted space, and time-consuming parking searches in city centers highlight the urgent need for effective solutions to optimize parking management and enhance urban mobility. Addressing these issues is crucial not only for improving the quality of life for residents and visitors but also for ensuring the efficient functioning of urban infrastructure and fostering sustainable urban development. Smart parking systems have emerged as a promising solution to alleviate the challenges of urban parking management. A literature review reveals a plethora of research studies and innovative initiatives aimed at leveraging technology to transform the way parking is managed in

urban environments. One of the key technologies driving smart parking systems is the Internet of Things (IoT), which enables the deployment of sensors, actuators, and communication networks to collect real-time data on parking space availability and occupancy. Numerous studies have explored the effectiveness of IoT-based parking solutions in optimizing parking space utilization, reducing congestion, and improving the overall efficiency of urban mobility. A critical component of smart parking systems is the use of sensor technologies for vehicle detection and occupancy monitoring. Infrared (IR) sensors, ultrasonic sensors, magnetic sensors, and video cameras are among the most commonly deployed sensor technologies for smart parking applications. These sensors are installed in parking spaces or at strategic locations within parking facilities to detect the presence or absence of vehicles. By accurately monitoring parking space occupancy in real-time, these sensors provide valuable data that can be used to guide drivers to available parking spots and facilitate efficient parking management. In addition to sensor technologies, smart parking systems rely on robust communication networks to transmit parking data from sensors to a centralized control system. Wireless communication technologies such as Wi-Fi, Bluetooth, and LoRaWAN are commonly used to establish connectivity between sensors, microcontrollers, and backend servers. By leveraging these communication networks, smart parking systems enable seamless data transmission and real-time monitoring of parking space availability, allowing drivers to access up-to-date information on parking availability through mobile applications or electronic signage. Data analytics plays a crucial role in optimizing the performance of smart parking systems. By analyzing historical parking data and real-time sensor readings, predictive analytics models can forecast parking demand patterns, identify parking hotspots, and optimize parking space allocation. Machine learning algorithms, including regression analysis, clustering, and neural networks, are commonly employed to develop predictive models that can accurately predict future parking demand and inform parking management decisions. User-friendly mobile applications and digital interfaces are key components of smart parking systems, providing drivers with intuitive tools to locate available parking spots, reserve parking spaces, and navigate to their destination. These mobile applications often integrate features such

as real-time parking availability updates, GPS navigation, and payment processing, enhancing the overall convenience and user experience of parking in urban areas. Moreover, digital signage and electronic displays deployed in parking facilities provide visual cues to drivers, indicating the availability of parking spaces and guiding them to vacant spots. Successful implementation of smart parking systems requires seamless integration with existing urban infrastructure and transportation networks. Collaboration with municipal authorities, parking operators, and urban planners is essential to ensure the deployment of smart parking solutions aligns with citywide transportation goals and regulations. Moreover, interoperability with other smart city initiatives, such as traffic management systems, public transportation networks, and sustainable urban mobility projects, enhances the overall efficiency and effectiveness of smart parking systems. Several case studies and real-world implementations of smart parking systems offer valuable insights into the benefits, challenges, and best practices associated with deploying these solutions in urban environments. Cities such as Barcelona, San Francisco, and Singapore have implemented innovative smart parking initiatives that leverage IoT technologies, data analytics, and user-centric design principles to improve parking management and enhance urban mobility. By examining these case studies and learning from successful implementations, urban planners and policymakers can gain valuable knowledge and guidance for designing and deploying smart parking solutions tailored to the specific needs and challenges of their cities. While smart parking systems offer numerous benefits, they also face several challenges and limitations that need to be addressed to realize their full potential. These challenges include the high cost of sensor deployment and infrastructure setup, interoperability issues with existing parking systems, privacy and security concerns related to data collection and sharing, and the need for effective public engagement and stakeholder collaboration. Moreover, as cities continue to evolve and grow, the scalability, adaptability, and sustainability of smart parking solutions will become increasingly important.

CHAPTER 3

Methodology

The smart parking system utilizes a combination of IR sensor technology and NodeMCU microcontroller to detect the presence of vehicles in parking slots. The methodology involves the installation of IR sensors at each parking slot to monitor vehicle occupancy. When a vehicle is detected in a parking slot, the corresponding IR sensor triggers the activation of one LED indicator, signaling that the slot is occupied. Conversely, if no vehicle is detected in the parking slot, another LED indicator is illuminated to indicate that the slot is vacant.

The NodeMCU microcontroller serves as the central control unit of the smart parking system, facilitating communication between the IR sensors and the LED indicators. The microcontroller processes the sensor data and activates the appropriate LED indicator based on the presence or absence of a vehicle in the parking slot. Additionally, the NodeMCU is programmed to interface with a mobile application, allowing users to remotely access information about parking slot availability in real-time. The methodology for implementing the smart parking system involves several key steps. Firstly, IR sensors are strategically installed at each parking slot to accurately detect the presence of vehicles entering and exiting. These sensors are positioned to ensure precise detection and reliable data collection. Next, the IR sensors are integrated with the NodeMCU microcontroller, which serves as the central processing unit of the system. The NodeMCU is programmed to receive data from the IR sensors and control the LED indicators accordingly. When a vehicle is detected in a parking slot, the corresponding LED indicator is activated to signify occupancy, while vacant slots remain unlit. Additionally, the NodeMCU is programmed to interface with a mobile application, enabling users to remotely access real-time information about parking slot availability. This integration provides users with up-to-date data on available parking spaces, facilitating quick and efficient parking spot selection. Finally, extensive testing and validation are conducted to ensure the accuracy and reliability of the system under various environmental conditions. Real-world testing validates the system's performance, ensuring its effectiveness in optimizing parking management and enhancing user experience. Overall, the methodology outlines a comprehensive approach to implementing a smart parking system that efficiently detects vehicle occupancy and provides real-time availability updates to users via a mobile application interface.

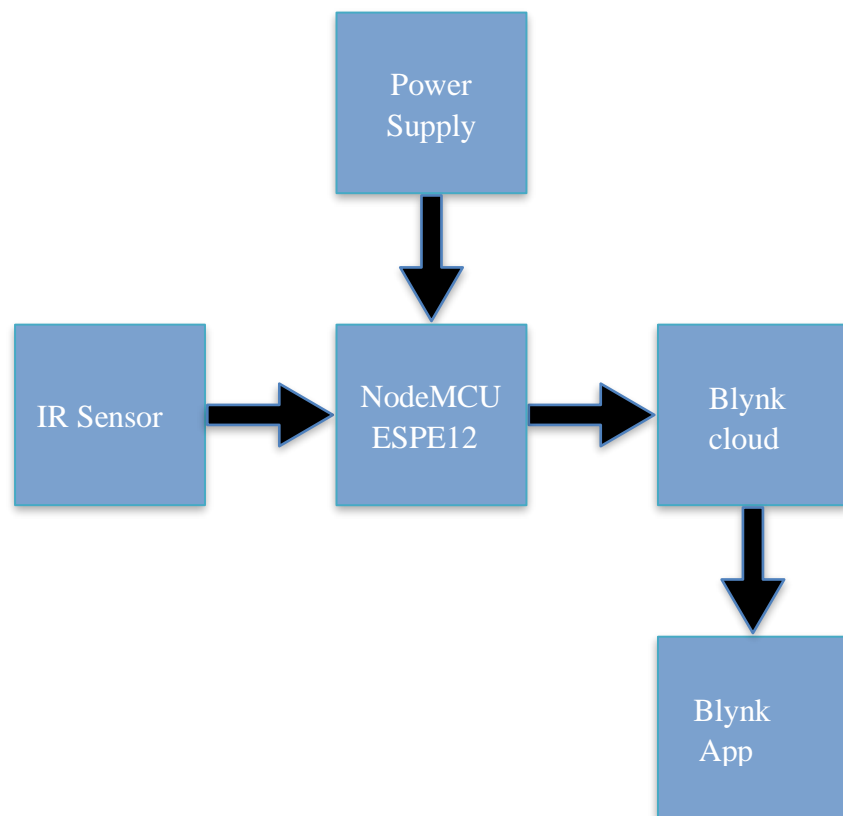


Figure 3.1: Block Diagram For Smart parking

NodeMCU (ESPE12)

The ESP32E12 is a powerful and versatile platform designed for Internet of Things (IoT) development. The ESP32 is a cost-effective Wi-Fi and Bluetooth-enabled microchip known for its dual-core processor, allowing it to handle more complex tasks and support wireless communication in IoT applications. ESP32E12 builds on the success of its predecessor, the ESP8266, by offering enhanced performance, additional features, and increased flexibility. With built-in Wi-Fi and Bluetooth connectivity, the ESP32E12 allows devices to connect to the internet and other devices wirelessly, making it suitable for a wide range of IoT projects.

One of the standout features of the ESP32E12 is its support for multiple development environments, including the Arduino IDE and ESP-IDF, the official development framework for ESP32 chips. This flexibility makes the ESP32E12 accessible to both beginners and experienced developers. Additionally, the ESP32E12 offers support for advanced programming languages like MicroPython and FreeRTOS, providing high-level programming environments for IoT developers who require real-time performance and multitasking capabilities.

Equipped with multiple General Purpose Input/Output (GPIO) pins, the ESP32E12 facilitates interfacing with various sensors, actuators, and other electronic components, making it ideal for

applications such as home automation, industrial automation, and sensor networks. The ESP32E12's ability to manage multiple input/output interfaces, including I2C, SPI, and UART, further enhances its compatibility with a wide range of peripherals.

The ESP32E12 has garnered significant community support, resulting in an extensive collection of libraries, resources, and documentation, making it a popular choice for rapid IoT prototyping and development. Its built-in security features, including SSL/TLS support and hardware encryption, make the ESP32E12 ideal for secure IoT deployments, ensuring data privacy and integrity in connected systems.

In summary, the ESP32E12 is a robust and feature-rich microcontroller, perfect for IoT applications that require reliable wireless communication, high processing power, and versatile development options.

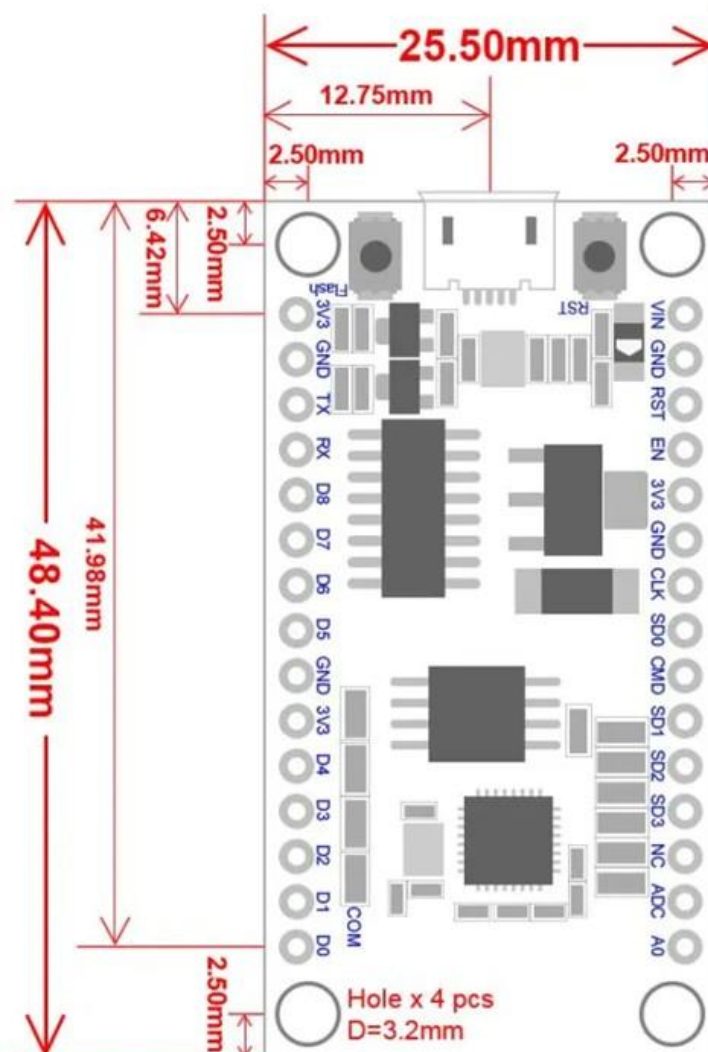


Figure 3.2 NodeMCU 2D View

ESP32-E12 specification:

The ESP32-E12 development board is based on the ESP32 microcontroller, which is a highly versatile and powerful chip with built-in Wi-Fi and Bluetooth capabilities. Different versions of ESP32 boards may have slight variations in specifications, but here are the general specifications for the ESP32-E12 development board:ESP32E12 Specifications:

1. Microcontroller:
 - ESP32 dual-core microcontroller (Xtensa LX6)
 - 32-bit architecture with ultra-low power consumption
2. Processor:
 - Dual-core Tensilica Xtensa LX6 microprocessor
 - Clock Frequency: Up to 240 MHz
 - Operating Voltage: 3.3V (recommended)
3. Memory:
 - Flash Memory: 4MB to 16MB
 - RAM: 520 KB of SRAM
4. Wireless Connectivity:
 - Integrated Wi-Fi (802.11 b/g/n) for wireless communication
 - Supports Station, SoftAP, and Station + SoftAP modes
 - Integrated Bluetooth 4.2 and Bluetooth Low Energy (BLE)
5. GPIO Pins:
 - 32 General Purpose Input/Output (GPIO) pins for interfacing with sensors, actuators, and other electronic components
 - Multiple input/output interfaces, including I2C, SPI, UART, PWM, and ADC
6. Analog Pins:
 - 12-bit ADC (Analog to Digital Converter) with up to 18 channels
 - 8-bit DAC (Digital to Analog Converter) with 2 channels
7. Communication Interfaces:
 - I2C: 2 I2C interfaces for connecting sensors and peripherals
 - SPI: 4 SPI interfaces for high-speed communication with peripherals
 - UART: 3 UART interfaces for serial communication
 - PWM: 16 channels for Pulse Width Modulation control (e.g., for motors or dimming LEDs)
8. USB-to-Serial Converter:
9. Built-in USB-to-Serial converter for programming and debugging

10. Power Consumption:

- Ultra-low power consumption with multiple sleep modes (deep sleep, light sleep)
- Suitable for battery-powered IoT devices

11. Operating Temperature:

- -40°C to +125°C

12. Security:

- SSL/TLS support for secure communication
- Hardware encryption including AES, SHA, and RSA

13. Development Support:

- Compatible with multiple programming environments: Arduino IDE, ESP-IDF, MicroPython
- Extensive community support and resources for rapid prototyping

14. Dimensions:

- Standard ESP32E12 modules often measure around 18 mm x 25.5 mm

15. Power Supply:

- Can be powered via USB, or an external 3.3V power source

16. Additional Features:

- Hall sensor, capacitive touch sensors, and integrated temperature sensor
- SD card interface for external storage

The NodeMCU ESPE-12

development board typically has GPIO (General Purpose Input/Output) pins that can be used for various purposes, including interfacing with sensors, actuators, and other electronic components. Below is a common pinout configuration for the NodeMCU development board

Figure 3.4: NodeMCU ESP-E12 Pinout

ADC	A0	GPIO16
EN	Enable	GPIO14
D0	GPIO16	GPIO12
D1	GPIO5	GPIO13
D2	GPIO4	GPIO15
D3	GPIO0	GPIO2
D4	GPIO2	GPIO9
D5	GPIO14	GPIO10
D6	GPIO12	GPIO3
D7	GPIO13	GPIO1
D8	GPIO15	TX (GPIO1)
D9	GPIO3 (RX)	RX (GPIO3)
D10	GPIO1 (TX)	D11 (MOSI)
D11	MOSI	D12 (MISO)
D12	MISO	D13 (SCK)

ADC: Analog-to-Digital Converter pin for reading analog sensor values.

EN (Enable): Enable pin.

D0-D8: Digital GPIO pins.

D9 (RX) and D10 (TX): Serial communication pins for programming and debugging.

D11 (MOSI), D12 (MISO), D13 (SCK): Pins used for SPI communication.

D14 (SDA) and D15 (SCL): Pins used for I2C communication.

It's important to note that GPIO pins labeled as "D" (Digital) are typically used for general-purpose digital input/output. Additionally, GPIO pins labeled as "A" (Analog) can be used as analog inputs with the ADC. GPIO pins 6, 7, 8, 9, 10, and 11 have additional functions, so it's advised to refer to the specific NodeMCU documentation for detailed information on pin functionality and capabilities.

IR Sensor:

Infrared (IR) sensors detect infrared radiation emitted by objects or individuals within their detection range. They consist of an emitter and a receiver, with the emitter emitting infrared light and the receiver detecting reflected or emitted radiation. When an object or individual enters the sensor's field of view, it interrupts the infrared radiation, causing a change in the receiver's output. This change indicates the presence or absence of the object, enabling detection. IR sensors are commonly used for proximity sensing, object detection, and motion detection in various applications, including security systems, automatic doors, and robotics. They offer advantages such as fast response times, high sensitivity, and immunity to ambient light interference. IR sensors come in different types, including passive infrared (PIR) sensors, active infrared sensors, and infrared proximity sensors, each suited for specific use cases. In IoT applications, IR sensors play a crucial role in enabling real-time monitoring and automation, contributing to enhanced efficiency and functionality in smart systems.

Details Of IR Sensor

In the realm of sensor technology, Infrared (IR) sensors serve as essential components for detecting the presence of objects or individuals within a specified area. These sensors operate by emitting infrared radiation and then measuring the reflected radiation. Upon encountering an obstacle or object, the emitted infrared radiation is partially absorbed or reflected back to the sensor. This change in the intensity of the reflected radiation signals the presence of an object. IR sensors are widely used in various applications, ranging from proximity detection in smartphones to motion detection in security systems. They offer several advantages, including high sensitivity, fast response times, and immunity to ambient light interference. IR sensors are available in different configurations, including passive infrared (PIR) sensors, active infrared sensors, and infrared proximity sensors, each suited for specific applications.




Figure 3.5: IR Sensor

Technical Specifications of IR sensor

- **Detection Range:** The range over which the sensor can detect objects or individuals. This range is typically measured in meters or feet.
- **Detection Angle:** The angle of the sensor's field of view, indicating the range of detection in terms of width. This angle is often measured in degrees.
- **Operating Voltage:** The voltage range required to power the sensor. This specification is crucial for ensuring compatibility with the power source.
- **Output Type:** The type of output signal produced by the sensor when it detects an object or individual. Common output types include digital (e.g., HIGH or LOW) and analog (e.g., voltage level).
- **Response Time:** The time taken by the sensor to detect an object or individual and produce an output signal. This specification is typically measured in milliseconds (ms).
- **Operating Temperature Range:** The range of temperatures within which the sensor can operate effectively. This specification is important for determining the sensor's suitability for various environmental conditions.

- **Dimensions:** The physical dimensions of the sensor, including length, width, and height. This specification is essential for determining the sensor's size and mounting requirements.
- **Environmental Protection:** Some sensors may feature environmental protection ratings, such as IP (Ingress Protection) ratings, indicating their resistance to dust, water, and other environmental factors.
- **Sensing Technology:** The sensing technology used by the sensor, such as active infrared, passive infrared (PIR), or ultrasonic. This specification determines the sensor's method of object detection.
- **Output Interface:** The interface used to connect the sensor to external devices or microcontrollers. Common interfaces include digital (e.g., GPIO pins) and analog (e.g., voltage output).

Features of IR Sensors:

Measuring Principle: Soil moisture sensors utilize different measuring principles, such as capacitance or resistance, to determine soil moisture levels accurately.

Measurement Range: The range within which the sensor can measure soil moisture, usually expressed in percentage or volumetric water content (% or VWC).

Accuracy: The degree of precision or closeness of measurement compared to a known standard or true value, often specified as a percentage of the full-scale measurement range.

Resolution: The smallest increment of change in soil moisture that the sensor can detect and measure accurately.

Response Time: The time taken by the sensor to detect and respond to changes in soil moisture levels, typically expressed in seconds or minutes.

Operating Temperature Range: The range of temperatures within which the sensor can operate effectively without compromising accuracy or performance.

Output Interface: The type of output signal provided by the sensor, such as analog voltage, digital signal, or communication protocols (e.g., I2C, UART).

Environmental Protection: Specifications regarding the sensor's resistance to environmental factors such as moisture, dust, and temperature variations, often indicated by IP (Ingress Protection) ratings.

Physical Dimensions: The physical dimensions of the sensor, including length, width, and depth, which may vary depending on the sensor's design and intended application.

Installation Requirements:

Guidelines for installing and mounting the sensor in soil, including recommended depth and spacing between sensors for optimal performance.

Calibration: Information on calibration procedures and requirements to ensure accurate measurement of soil moisture levels over time.

Wireless or IoT Capabilities: Some soil moisture sensors feature wireless or IoT capabilities, allowing for remote monitoring and real-time data transmission for enhanced convenience and efficiency.

Principle of Operation :

The principle of operation of IR (Infrared) sensors is based on detecting and measuring infrared radiation emitted by objects or surroundings. IR sensors utilize various methods to detect this radiation, and the principle of operation depends on the specific type of IR sensor. Here are some common principles of operation for IR sensors:

1. Passive Infrared (PIR) Sensors:

- PIR sensors detect changes in infrared radiation within their field of view. They typically consist of pyroelectric sensors, which generate an electrical signal in response to changes in temperature caused by infrared radiation.
- When an object moves within the sensor's detection range, it causes a change in the distribution of infrared radiation detected by the sensor.
- PIR sensors often have a Fresnel lens or other optical elements to focus infrared radiation onto the pyroelectric sensor, enhancing sensitivity and detecting motion more effectively.

2. Active Infrared (IR) Sensors:

- Active IR sensors emit their own infrared radiation and measure the reflection or absorption of this radiation by objects in their field of view.
- They consist of an emitter that emits infrared radiation and a receiver that detects the reflected or absorbed radiation.
- By measuring the intensity of the reflected or absorbed radiation, these sensors can determine the presence, distance, or characteristics of objects within their range.

3. Infrared Thermopile Sensors:

- Thermopile sensors consist of multiple thermocouples connected in series or parallel. When exposed to infrared radiation, each thermocouple generates a voltage proportional to the temperature difference across its junctions.
- By measuring the combined voltage output of all thermocouples, the sensor can determine the intensity of the infrared radiation and, indirectly, the temperature of the object emitting the radiation.

4. Infrared Imaging Sensors:

- Infrared imaging sensors, such as those used in thermal cameras, detect and visualize infrared radiation emitted by objects.
- These sensors typically consist of an array of infrared detectors, each sensitive to a specific wavelength range within the infrared spectrum.
- By capturing the intensity of infrared radiation across the array, these sensors create an image representing the temperature distribution of objects in the scene.

In summary, the principle of operation of IR sensors involves detecting infrared radiation emitted by objects or surroundings and converting this radiation into measurable signals. Different types of IR sensors utilize various mechanisms, such as detecting changes in temperature, emitting and detecting reflected radiation, or capturing infrared images, to achieve their functionality.

BLYNK CLOUD:

The **Blynk Cloud** is an essential part of the smart parking system, serving as the central hub for managing and processing data collected from parking sensors. By connecting the **ESP32E12** microcontroller to **Blynk Cloud**, the system can transmit real-time information about parking space occupancy. This data is then processed and displayed on the **Blynk mobile app**, enabling users to

monitor parking availability, receive notifications, and control various functions remotely. The cloud platform ensures that the system operates efficiently and that parking data is accessible to drivers at any time, improving user convenience and reducing congestion. Additionally, **Blynk Cloud** allows for seamless integration with other smart city solutions, promoting enhanced urban mobility and resource management. In addition to managing real-time data, **Blynk Cloud** supports scalability, enabling it to handle an increasing number of connected parking spots. With real-time data synchronization, drivers always have the most up-to-date parking information, reducing search time and minimizing congestion.

Blynk Cloud also provides historical data analytics, allowing parking operators to track trends, optimize space allocation, and adjust pricing strategies. The cloud enables administrators to set custom alerts, such as notifications when parking capacity is reached. For drivers, the Blynk app integrates with **Blynk Cloud** to offer features like push notifications and remote parking reservations.

The platform's secure, encrypted connections ensure safe data transmission, making **Blynk Cloud** a vital part of any smart parking solution.

BLYNK APP:

The **Blynk app** is a versatile and powerful mobile application designed for controlling and monitoring IoT (Internet of Things) devices. It allows users to interact with their hardware projects, such as ESP32E12, from anywhere in the world using a smartphone or tablet. The app is popular among developers and makers for its ease of use, flexibility, and ability to connect with various microcontroller platforms through the **Blynk Cloud**.

One of the most notable features of the Blynk app is its **customizable dashboard**. Users can add a variety of widgets such as buttons, sliders, LEDs, graphs, and displays to create a personalized control interface. This drag-and-drop functionality eliminates the need for complex coding and allows non-programmers to build functional IoT projects easily. The app's **intuitive user interface** ensures that even beginners can quickly set up and start interacting with their devices. In addition to offering real-time control, the **Blynk app** also supports features like **push notifications, data logging, and timed events**. These capabilities make it suitable for a wide range of applications, including smart home automation, environmental monitoring, and industrial systems. For instance, users can receive instant alerts when a sensor detects specific conditions, such as when a parking space becomes available in a smart parking system.

Furthermore, the **Blynk app** provides **seamless integration with Blynk Cloud**, enabling remote access and management of IoT devices from any location. This cloud-based infrastructure ensures that users can monitor and control their projects without worrying about server setup or maintenance.

The app supports **multi-device management**, allowing users to control several devices from a single interface. Additionally, **Blynk's real-time data visualization** allows users to track performance and analyze trends over time, which is especially useful for long-term monitoring of systems like smart parking or environmental sensors.

Code:

```
#include <Wire.h>
#include <ESP8266WiFi.h> // Replace with ESP8266 WiFi library
#define BLYNK_TEMPLATE_ID "TMPL36zhg2ZEx"
#define BLYNK_TEMPLATE_NAME "sensor"
#include <BlynkSimpleEsp8266.h> // Use Blynk library for ESP8266

#define SENSOR1 D1 // Replace pin number with appropriate ESP8266 GPIO
pin

BlynkTimer timer;
WidgetLED LED1(V0); // Initialize WidgetLED outside the function

char auth[] = "Gf29JlfBmkBs28cF7gk87-ooQ65xOLR9";
char ssid[] = "Airtel_x_EXT";
char pass[] = "8884179216";

void setup() {
  Serial.begin(115200);
  Blynk.begin(auth, ssid, pass, "blynk.cloud", 80);
  pinMode(SENSOR1, INPUT_PULLUP);

  // Set a timer to call the sensor function every 200ms
  timer.setInterval(200L, sensor);
}

void sensor() {
  int L1 = digitalRead(SENSOR1);

  if (L1 == 1) {
    Serial.println("IR Sensor 1 detected");
    LED1.on();
  } else {
    Serial.println("1 == All clear");
    LED1.off();
  }
}

void loop() {
  Blynk.run();
  timer.run(); // Run the timer
```

Result

control of traffic lights from anywhere with an internet connection. With the ability to adjust parameters like light durations and traffic sensor thresholds, the Blynk app provides a seamless way to manage traffic control remotely. It also allows for the integration of features such as real-time traffic updates, remote diagnostics, and automatic traffic flow adjustments based on traffic density, which can greatly reduce congestion and improve traffic efficiency.

By using the ESP32-E12, the system is highly adaptable and capable of incorporating additional sensors or functionalities, such as vehicle detection, pedestrian signals, or weather-based adjustments. The microcontroller's low power consumption and Wi-Fi connectivity ensure that it can operate effectively in both urban and rural areas, with the added benefit of cloud storage for historical data analysis and reporting.

Furthermore, the combination of IoT-enabled smart traffic control systems and remote management platforms like Blynk creates a foundation for future smart city infrastructure. The ability to collect data, make real-time adjustments, and respond to unexpected conditions (such as accidents or roadblocks) enhances the overall traffic flow, reduces pollution, and improves safety.

In conclusion, using the ESP32-E12 with the Blynk app and Arduino IDE represents an innovative and accessible approach to modernizing traffic control systems. This solution not only improves traffic management but also paves the way for the development of smarter cities with enhanced connectivity and operational efficiency.