

- A

Bradley International Airport, Schoephoester Road, Windsor Locks, CT 06096
- B

Max BMW Motorcycles, 1535 John Fitch Blvd Route 5, South Windsor, CT 06074
- C

174 John Mack Rd, Hampton, CT 06247
- D

Port Jefferson, NY
- E

Blowing Rock, NC
- F

Lebanon, TN
- G

Memphis, TN
- H

Oklahoma
- I

Amarillo, TX
- J

Albuquerque, NM
- K

Petrified Forest National Park, 1 Park Rd, Petrified For, AZ 86028
- L

Tucson
- M


La Quinta, CA

52 hr 29 min , 3290 miles

Light traffic (3 hr 8 min delay)

Via CT-20 E, US-5 S

· Toll on route



A to B

19 min (11.9 mi)

A

Bradley International Airport

↑	1.	Head northwest on Bradley International Airport toward Bradley International Airport Connector	0.2 mi
↗	2.	Bear right onto Bradley International Airport Connector	0.4 mi
↑	3.	Take the ramp on the left for Bradley International Airport Connector	0.3 mi
↑	4.	Keep straight to get onto I-91 / CT-20 East	0.4 mi
20	5.	Road name changes to CT-20 E	3.1 mi
91	6.	Take the ramp on the left for I-91 North and head toward Springfield	2.2 mi
↘	7.	At Exit 44 , head right on the ramp for US-5 South toward East Windsor	0.2 mi
↑	8.	Merge onto road ▲ Minor congestion	374 ft
↘	9.	Turn right onto US-5 S / Prospect Hill Rd Pass 7-Eleven on the left in 2.3 mi ▲ Moderate congestion	4.9 mi
	10.	Arrive at US-5 S / John Fitch Blvd The last intersection before your destination is Fitch Meadow Ln	

B

Max BMW Motorcycles

B to C

53 min (42.9 mi)

B

Max BMW Motorcycles

	1.	Head south on US-5 S / John Fitch Blvd toward Kimberly Dr ▲ Minor congestion	3.2 mi












	2. Take the ramp on the right for I-84 / I-291 East and head toward Manchester	3.1 mi
	3. Take the ramp on the right for I-384 / I-84 West and head toward Hartford	0.4 mi
	4. Keep left to get onto I-384 East	8.8 mi
	5. Keep straight to get onto US-6 E / US-44 E	0.2 mi
	6. Keep right to stay on US-6 E / Hopriver Rd Pass Shell in 5.6 mi  <i>Minor congestion</i>	15.7 mi, 18 min
	7. Take the ramp for CT-97 / Pudding Hill Rd	0.5 mi
	8. Keep right , heading toward Danielson / Providence / Windham Airport Pass Passport Inn & Suites Chaplin in 2.7 mi  <i>Moderate congestion</i>	8.2 mi
	9. Turn right onto CT-97 / Pudding Hill Rd	0.1 mi
	10. Turn left onto Cemetery Rd	0.3 mi
	11. Bear right onto S Bigelow Rd	1.3 mi
	12. Turn left onto Reilly Rd	0.2 mi
	13. Bear left onto Windham Rd , then immediately turn right onto Reilly Rd	0.3 mi
	14. Turn right onto John Mack Rd	0.6 mi
	15. Arrive at John Mack Rd on the left The last intersection before your destination is Reilly Rd	

C 174 John Mack Rd, Hampton, CT 06247

C to D

2 hr 36 min (110.8 mi)

C 174 John Mack Rd, Hampton, CT 06247

	1. Depart and head east on John Mack Rd	125 ft
	2. Road name changes to Colburn Rd	2.3 mi
	3. Turn left onto CT-14 / Westminster Rd	2.9 mi
	4. Turn right onto CT-169 / S Canterbury Rd	8.6 mi
	5. Take the ramp on the right for I-395 South and head toward New Haven  <i>Serious congestion</i>	19.7 mi, 19 min
	6. Bear right onto I-95 S  <i>Moderate congestion</i>	58.9 mi, 59 min
	7. At Exit 27B-C , head right on the ramp for Lafayette St toward Harbor Yard / Lafayette Blvd	0.1 mi
	8. Keep left , heading toward Harbor Yard / L.I. Ferry / Trans Center	0.1 mi
	9. Turn left onto Lafayette St	0.2 mi
	10. Turn left onto Railroad Ave	0.2 mi







↑	11. Road name changes to Ferry Access Rd	0.4 mi
	12. Take Bridgeport - Port Jefferson • <i>Check the schedule</i>	9.0 mi
↑	13. Keep straight to stay on Bridgeport - Port Jefferson • <i>Entering New York</i>	8.2 mi
	14. Take Ferry Slip	390 ft
↗	15. Turn right then bear right onto NY-25A / W Broadway The Bridgeport & Port Jefferson Steamboat Company on the corner	0.1 mi
	16. Arrive at NY-25A / W Broadway The last intersection before your destination is Ferry Slip If you reach Barnum Ave, you've gone too far	












D Port Jefferson, NY

D to E

11 hr 57 min (704.2 mi)

D Port Jefferson, NY

	1. Head west on NY-25A / W Broadway toward Barnum Ave	9.9 mi
↑	2. Keep straight to get onto NY-111 / Hauppauge Rd	1.9 mi
↗	3. Bear right onto NY-347 / Smithtown Byp Mobil on the corner	2.8 mi
↖	4. Bear left onto Northern State Pkwy toward New York	13.7 mi, 13 min
	5. At Exit 37A , head right on the ramp for I-495 West toward New York ▲ <i>Minor congestion on Slow traffic on I-495 W from Shelter Rock Rd/Exit 35 (I-495) to I-295/Clearview Expy/Exit 27 (I-495).</i>	15.2 mi, 20 min
↗	6. At Exit 31N-S , head right on the ramp for Cross Island Pkwy N toward Cross Is Pkwy / Kennedy Airport / Whitestone Br	0.2 mi
↑↑	7. Keep right , heading toward Whitestone Br	3.4 mi
	8. At Exit 33 , head right on the ramp for I-295 toward Bronx / New England / Throgs Neck Br ▲ <i>Minor congestion</i> • <i>Toll road</i>	5.0 mi
	9. Keep straight to get onto I-95 S ▲ <i>Minor congestion on Stationary traffic on I-95 S - US-1 S - Trans-Manhattan Expy W - US-9 S from Washington Bridge (Upper Level Split) (George Washington Bridge (Lower Level)/I-95) to Hudson Ter/Palisades Pkwy (George Washington Bridge (Lower Level)/I-95).</i> • <i>Construction on George Washington Bridge Lower Level westbound ramp to Exit 1A - Henry Hudson Parkway (Manhattan) to Exit 1A - Henry Hudson Parkway (New York), Monday May 15th, 2023 thru Friday May 19th, 2023, Monday thru Friday, 08:30 AM thru 02:30 PM 1 Right lane of 3 lanes closed</i>	5.9 mi
	10. Keep straight to stay on I-95 S / US-9 S / US-1 S ▲ <i>Minor congestion</i> • <i>Entering New Jersey</i> • <i>Toll road</i>	6.2 mi
	11. Take the ramp on the left for I-95 and head toward 16W / SOUTH / TURNPIKE ▲ <i>Serious congestion</i> • <i>Toll road</i>	10.3 mi, 22 min
↗	12. At Exit 14-14C , head right on the ramp for US-1 / US-9 / I-78 toward Holland Tunnel / Newark Airport • <i>Toll road</i>	1.4 mi
	13. Keep right , heading toward Newark Airport • <i>Toll road</i>	58.7 mi, 59 min










	14. Keep straight to stay on I-78 W • Toll road • Entering Pennsylvania	23.3 mi, 25 min
	15. Keep left to stay on I-78 W ▲ Minor congestion • Roadwork on I-78 westbound between 1.8 miles west of Exit 45: PA 863 - LYNNPORT/NEW SMITHVILLE and Mile Post: 35.5. There is a traffic disruption. • Roadwork on I-78 westbound between Mile Post: 31.0 and Mile Post: 29.0. There is a traffic disruption.	53.9 mi, 51 min
	16. Keep straight to get onto I-81 S	126.3 mi, 1 hr 51 min
	17. Keep straight to stay on I-81 S ▲ Minor congestion • Entering Virginia	242.6 mi, 3 hr 24 min
	18. At Exit 81 , head right on the ramp for I-77 South toward Charlotte / NC	33.0 mi, 29 min
	19. Keep straight to stay on I-77 S • Entering North Carolina	31.6 mi, 26 min
	20. At Exit 73B , head right on the ramp for US-421 North toward Boone / Wilkesboro ▲ Serious congestion • Heavy traffic expected on US 421 near the North Wilkesboro Speedway 5/16 through 5/21.	42.1 mi, 40 min
	21. Take the ramp on the left for Blue Ridge Pkwy	0.1 mi
	22. Turn right onto Blue Ridge Pkwy	15.4 mi, 21 min
	23. Take the ramp on the left for US-221 S / US-321 S / Valley Blvd	0.1 mi
	24. Turn right onto US-221 S / US-321 S / Valley Blvd	1.2 mi
	25. Arrive at US-321 S / Valley Blvd The last intersection before your destination is Jamie Fort Rd	

E Blowing Rock, NC

E to F

5 hr 18 min (313.9 mi)

E Blowing Rock, NC

	1. Head west on Sunset Dr toward Ransom St	0.1 mi
	2. Turn right onto Ransom St hillwinds inn on the corner	0.1 mi
	3. Turn left onto US-321 S Bus / US-221 S / Main st	0.3 mi
	4. Turn right onto US-221 S / Yonahlossee Rd ▲ Minor congestion	1.6 mi
	5. Turn right onto Cone Rd	492 ft
	6. Turn left onto Blue Ridge Pkwy	11.4 mi, 17 min
	7. Take the ramp on the right for US-221 S / Little Parkway	0.1 mi
	8. Turn right onto US-221 S / Little Parkway ▲ Moderate congestion	3.1 mi
	9. Keep straight to get onto Newland Hwy	0.6 mi
	10. Keep straight to get onto NC-181 / Newland Hwy	3.4 mi

➤	11.	Turn right onto NC-194 / Pineola St Newland Valero on the corner	8.1 mi
↑	12.	Keep straight to stay on US-19E N / TN-37 / Highway 19 E Pass BP on the left in 4.6 mi ▲ <i>Minor congestion</i> ● <i>Entering Tennessee</i>	14.9 mi, 17 min
↶	13.	Turn left onto Gap Creek Rd / TN-361	2.5 mi
↑	14.	Keep straight to get onto TN-2377 / Gap Creek Rd	5.7 mi
↶	15.	Turn left onto US-321 S / TN-67 / W Elk Ave ▲ <i>Moderate congestion</i>	4.7 mi
	16.	Take the ramp on the right for US-19W North / US-23 North / I-26 West and head toward Kingsport	15.4 mi, 14 min
	17.	At Exit 8A , head right on the ramp for I-81 South toward Knoxville	56.5 mi, 46 min
	18.	Take the ramp on the right for I-40 West and head toward Knoxville ▲ <i>Moderate congestion</i>	53.4 mi, 59 min
	19.	Keep right to stay on I-40 W ▲ <i>Moderate congestion</i>	128.3 mi, 1 hr 46 min
➤	20.	At Exit 239 , head right on the ramp for US-70 toward Lebanon / Watertown	0.2 mi
↑↑	21.	Keep right , heading toward Lebanon / Ward Center	3.1 mi
↶	22.	Turn left onto N Castle Heights Ave	0.3 mi
	23.	Arrive at N Castle Heights Ave The last intersection before your destination is Armstrong Dr	

F Lebanon, TN

F to G

3 hr 33 min (242.4 mi)

F Lebanon, TN









	1.	Head south on N Castle Heights Ave toward Cadet Ct	0.3 mi
➤	2.	Turn right onto US-70 W Bus / W Main St	0.9 mi
↶	3.	Turn left onto S Hartmann Dr	2.4 mi
	4.	Take the ramp on the right for I-40 West and head toward Nashville ▲ <i>Serious congestion</i>	25.2 mi, 25 min
	5.	Keep left , heading toward Huntsville / Memphis	3.4 mi
	6.	Keep left to stay on I-40 W ● <i>Interstate 40 both directions in Madison County - Between MILE MARKER 78 (Mile Marker: 78) and MILE MARKER 80 (Mile Marker: 80), a widening project will result in lane closures every day. This work is expected to be completed by 05/31/2024.</i>	209.9 mi, 2 hr 54 min
↑	7.	At Exit 1A , head right on the ramp for N 2nd St / TN-3 / TN-14 toward Third St	0.5 mi
↶	8.	Turn left onto Poplar Ave	92 ft
	9.	Arrive at Poplar Ave The last intersection before your destination is N 2nd St / TN-14 / TN-3 If you reach Lyceum Ln, you've gone too far	

G Memphis, TN

G to H

6 hr 12 min (458.7 mi)

G Memphis, TN











1.	Head west on Poplar Ave toward N 2nd St / TN-14 / TN-3	0.2 mi
 2.	Turn right onto N Front St	0.3 mi
 3.	Take the ramp on the left and follow signs for I-40 West / US-64 West	1.0 mi
 4.	Keep straight to stay on I-40 W / US-64 W <ul style="list-style-type: none">• <i>Entering Arkansas</i>	7.1 mi
 5.	Keep left to stay on I-40 W	276.9 mi, 3 hr 42 min
 6.	Keep straight to stay on I-40 W <ul style="list-style-type: none">▲ <i>Minor congestion</i>• <i>Entering Oklahoma</i>• <i>Roadwork on I-40 W from OK-82/Exit 297 (I-40) to OK-100/Exit 287 (I-40).</i>	170.8 mi, 2 hr 15 min
 7.	At Exit 159B , head right on the ramp for S Douglas Blvd toward Douglas Blvd / Lancer Gate / Liberator Gate / MWC HOSPITAL / Marauder Gate	518 ft
 8.	Keep right , heading toward Midwest City	2.1 mi
 9.	Turn left	0.1 mi
10.	Arrive at destination The last intersection before your destination is S Douglas Blvd	









H Oklahoma

H to I

4 hr 21 min (283.1 mi)

H Oklahoma

1.	Depart and head toward S Douglas Blvd	0.1 mi
 2.	Turn right onto S Douglas Blvd	1.8 mi
 3.	Take the ramp on the right for I-40 W / US-270 W <ul style="list-style-type: none">▲ <i>Moderate congestion</i>• <i>Roadwork on I-40 W - US-270 W from Anderson Rd/Exit 162 (I-40) to F Ave/Exit 157 (I-40).</i>	159.5 mi, 2 hr 16 min
 4.	Keep straight to stay on I-40 W <ul style="list-style-type: none">• <i>Entering Texas</i>	91.2 mi, 1 hr 14 min
 5.	At Exit 85 , head right on the ramp for I-40 Bus West toward Amarillo Blvd	0.3 mi
 6.	Keep straight to get onto I-40 W Bus / E Business 40	4.0 mi
 7.	Turn left onto I-40 W Bus / US-60 W / US Highway 60 <ul style="list-style-type: none">▲ <i>Moderate congestion</i>	5.9 mi
 8.	Take the ramp on the right for TX-335 Loop / State Loop 335 <ul style="list-style-type: none">▲ <i>Minor congestion</i>	8.3 mi
 9.	Take the ramp on the right for Broadway Dr / FM-2176	0.4 mi
 10.	Turn right onto Broadway Dr / FM-2176	2.0 mi
 11.	Turn left onto W Cherry Ave	1.0 mi









	12. Make a U-turn to stay on W Cherry Ave • <i>U-Turns may not be allowed</i>	1.8 mi
	13. Turn right onto Dumas Dr	394 ft
	14. Take the ramp on the left and follow signs for US-287 South / US-87 South	4.5 mi
	15. Keep right to stay on US-287 S / N US Highway 287	1.8 mi
	16. Turn right onto SE 10th Ave	374 ft
	17. Road name changes to SW 10th Ave	0.1 mi
	18. Turn left onto S Harrison St	381 ft
	19. Turn left onto SW 11th Ave	292 ft
	20. Arrive at SW 11th Ave on the right The last intersection before your destination is S Harrison St If you reach S Tyler St, you've gone too far	

I Amarillo, TX

I to **J**

4 hr 2 min (286.9 mi)

I Amarillo, TX



	1. Head east on SW 11th Ave toward S Tyler St	463 ft
	2. Road name changes to SE 11th Ave	374 ft
	3. Turn right onto US-287 S / S Taylor St ▲ <i>Minor congestion</i>	0.4 mi
	4. Take the ramp on the right for I-40 West and head toward Albuquerque	70.4 mi, 58 min
	5. Keep straight to stay on I-40 W ▲ <i>Minor congestion</i> • <i>Entering New Mexico</i> • <i>Roadwork on I-40 W - Historic US 66 W from CR-4AA/Exit 243 (I-40) to NM-3/Exit 230 (I-40).</i>	212.9 mi, 2 hr 56 min
	6. At Exit 159B,159C , head right on the ramp for I-25 South toward Las Cruces	1.7 mi
	7. At Exit 224B , head right on the ramp for Locust St NE toward Central Ave / Martin L King Jr Ave ▲ <i>Minor congestion</i>	0.5 mi
	8. Turn right onto Central Ave NE toward Downtown Alb / Central Ave W ▲ <i>Moderate congestion</i>	0.6 mi
	9. Bear right onto Central Ave NW / Historic Highway 66	433 ft
	10. Arrive at Central Ave NW / Historic Highway 66 The last intersection before your destination is 1st St SW If you reach NM-314 / 2nd St SW, you've gone too far	

J Albuquerque, NM

J to **K**

2 hr 59 min (208.3 mi)

J Albuquerque, NM



	1.	Head west on Central Ave NW / Historic Highway 66 toward NM-314 / 2nd St SW	72 ft
➤	2.	Turn right onto NM-314 / 2nd St NW	1.5 mi
⬅	3.	Turn left onto I 40 Frontage Rd NW	0.1 mi
	4.	Take the ramp on the left and follow signs for I-40 West ▲ <i>Serious congestion</i> ● <i>Roadwork on I-40 W from Indian Service Rte 491/Exit 117 (I-40) to NM-124/Exit 114 (I-40).</i>	158.1 mi, 2 hr 11 min
	5.	Keep straight to stay on I-40 W ● <i>Entering Arizona</i>	47.7 mi, 38 min
➤	6.	At Exit 311 , head right on the ramp for Petrified Forest Rd toward Petrified Forest National Park	0.4 mi
➤	7.	Turn right onto Petrified Forest Rd toward Petrified Forest National Park	0.5 mi
➤	8.	Turn right onto Park Rd	318 ft
	9.	Arrive at Park Rd on the left The last intersection before your destination is Petrified Forest Rd	

K Petrified Forest National Park

K to L

4 hr 54 min (261.3 mi)

K Petrified Forest National Park

	1.	Head northeast on Park Rd toward Petrified Forest Rd	318 ft
⬅	2.	Turn left onto Petrified Forest Rd	0.5 mi
	3.	Take the ramp on the right and follow signs for I-40 West	24.2 mi, 20 min
➤	4.	At Exit 286 , head right on the ramp for I-40 Bus Loop / AZ-377 South / AZ-77 South / US-180 East toward Heber / Show Low	0.3 mi
	5.	Turn left onto I-40 Bus Loop / AZ-77 / Navajo Blvd toward Heber / Show Low / AZ-77 South	47.4 mi, 51 min
➤	6.	Turn right onto US-60 W / AZ-77 / E Deuce of Clubs ▲ <i>Minor congestion</i> ● <i>Roadway reduced to one lane on US-60 Southbound from Sierra Pines Trl (MP 339) to Stardust Dr (MP 337) . Lane Affected. 5/9/2023 6:00 AM to 5/19/2023 5:00 PM</i>	86.6 mi, 1 hr 32 min
⬅	7.	Turn left onto US-70 E / AZ-77 / E Ash St Taco Bell on the corner ▲ <i>Minor congestion</i>	33 ft
↑	8.	Keep straight to get onto US-70 E / AZ-77 / E Ash St	2.0 mi
➤	9.	Turn right onto AZ-77 / State Route 77 ▲ <i>Serious congestion</i>	97.2 mi, 1 hr 55 min
↑	10.	Continue on N Oracle Rd	1.5 mi
➤	11.	Bear right onto N Main Ave	0.7 mi
↑	12.	Keep straight to get onto N Granada Ave	0.6 mi
↑	13.	Road name changes to W Broadway Blvd	62 ft
⬅	14.	Turn left onto W Broadway Blvd	56 ft






↑	15.	Road name changes to W Broadway Blvd	0.3 mi
↑	16.	Road name changes to E Broadway Blvd	430 ft
↩	17.	Turn left onto S Scott Ave	177 ft
Arrive at S Scott Ave			
	18.	The last intersection before your destination is E Broadway Blvd If you reach E Congress St, you've gone too far	






L Tucson

L to **M**

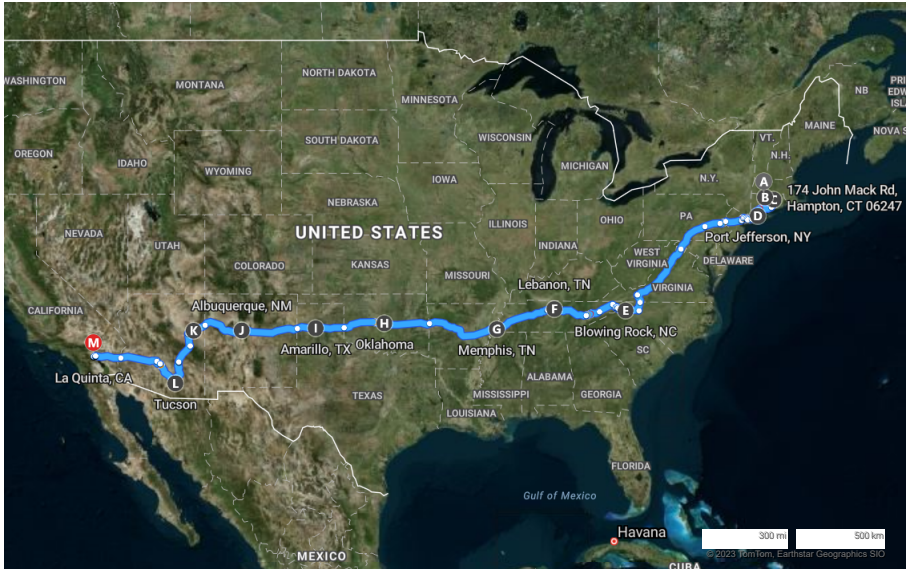
5 hr 26 min (366.1 mi)

L Tucson

	1.	Head north on S Scott Ave toward E Congress St	128 ft
↩	2.	Turn left onto E Congress St Jimmy John's on the corner	436 ft
↑	3.	Road name changes to W Congress St	0.5 mi
↗	4.	Turn right onto N Freeway Circle K on the corner ▲ Moderate congestion	387 ft
	5.	Take the ramp on the left and follow signs for I-10 West ▲ Minor congestion • Narrow lanes on I-10 Westbound from Orange Grove Rd. (MP 250) to Ina Rd (MP 249) Width Restriction: 41ft Speed Restriction: 55mph 4/29/2023 5:00 AM to 9/1/2024 5:00 AM	96.7 mi, 1 hr 20 min
↗	6.	At Exit 161A-B , head on the ramp right and follow signs for AZ-202 Loop West	1.8 mi
↑	7.	Keep straight to get onto AZ-202 N Loop • Disabled vehicle on the right shoulder on 202-LOOP Eastbound near W Broadway Rd (MP 74)	18.5 mi, 15 min
	8.	Road name changes to AZ-202 S Loop	141 ft
	9.	Road name changes to AZ-202 N Loop	2.2 mi
	10.	At Exit 78A , head right on the ramp for I-10 West toward Los Angeles ▲ Minor congestion • Roadway reduced to one lane on I-10 Westbound from Verrado Way (MP 121) to Sun Valley Pkwy (MP 112) . Right Lane Closed. Width Restriction: 12ft 2/16/2023 9:00 PM to 6/30/2023 5:00 AM • Roadway reduced to one lane on I-10 Westbound from Verrado Way (MP 121) to Sun Valley Pkwy (MP 112) . Right Lane Closed. Width Restriction: 12ft 2/16/2023 9:00 PM to 6/30/2023 5:00 AM • Roadway reduced to one lane on I-10 Westbound from Verrado Way (MP 121) to Sun Valley Pkwy (MP 112) . Right Lane Closed. Width Restriction: 12ft 2/16/2023 9:00 PM to 6/30/2023 5:00 AM • Roadway reduced to one lane on I-10 Westbound from Verrado Way (MP 121) to Sun Valley Pkwy (MP 112) . Right Lane Closed. Width Restriction: 12ft 2/16/2023 9:00 PM to 6/30/2023 5:00 AM	139.0 mi, 1 hr 59 min
	11.	Keep straight to stay on I-10 W / US-95 N ▲ Minor congestion • Entering California • Roadwork on I-10 W from Paled Dunes Dr/Chuckwalla Valley Rd (I-10) to CA-177/Desert Center Rice Rd (I-10).	96.4 mi, 1 hr 19 min
↗	12.	At Exit 146 , head right on the ramp for CA-86 toward Coachella	0.2 mi
↩	13.	Turn left onto Dillon Rd	1.8 mi
↩	14.	Turn left onto Avenue 48	0.3 mi
↩	15.	Turn left onto Van Buren St	1.0 mi

	16. Turn right onto Avenue 50	5.5 mi
	17. Turn left onto Washington St	0.8 mi
	18. Turn right onto Avenue 52	0.5 mi
	19. At the roundabout, take the 3rd exit for Avenida Bermudas	0.5 mi
	20. Turn right onto Calle Nogales	0.2 mi
	Arrive at Calle Nogales	
	21. The last intersection before your destination is Avenida Martinez	

M La Quinta, CA



A Bradley International Airport, Schoephoe...

B Max BMW Motorcycles, 1535 John Fitch B...

C 174 John Mack Rd, Hampton, CT 06247

D Port Jefferson, NY

E Blowing Rock, NC

F Lebanon, TN

G Memphis, TN

H Oklahoma

I Amarillo, TX

J Albuquerque, NM

K Petrified Forest National Park, 1 Park Rd, ...

L Tucson

M La Quinta, CA

These directions are subject to the Microsoft® Service Agreement and are for informational purposes only. No guarantee is made regarding their completeness or accuracy. Construction projects, traffic, or other events may cause actual conditions to differ from these results. Map and traffic data © 2023 TomTom.