


NAMES THE COUNTRIES

1. PROINTEACH




A



B



C



D



NAME THE COUNTRIES⁶⁶


A



B



C



D



1 POINT EACH

NAME THE COUNTRIES

1 POINT EACH