



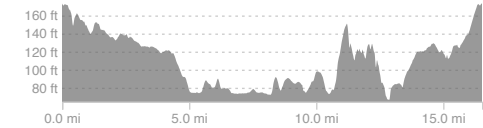
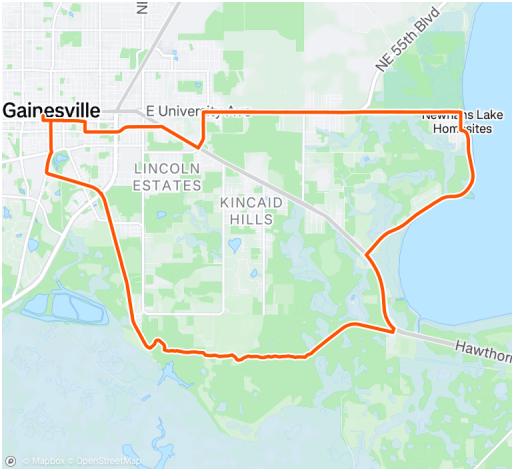
Volta Coffee

https://www.strava.com/routes/3887824

16.5 mi  
Distance

344 ft  
Elevation Gain

1:05:59  
Est. Moving Time



Route recommendations may be incomplete and/or inaccurate and may contain sections of private land and/or sections of terrain that could be challenging or hazardous. Always use your best judgement about the safety of road and trail conditions and follow traffic and property laws.

DIRECTION	DISTANCE
Proceed onto Southwest 2nd Street	0.0 mi
Proceed onto Southwest 2nd Avenue	0.0 mi
Continue on Southeast 2nd Avenue	0.1 mi
Proceed onto Southeast Second Avenue	0.3 mi
Continue on Southeast 2nd Avenue	0.3 mi
Proceed onto Southeast 7th Street	0.5 mi
Proceed onto Southeast 4th Avenue	0.7 mi

- Continue on Southeast 3rd Avenue
- Proceed onto Hawthorne Road
- Proceed onto Hawthorne Road
- Left onto Southeast 24th Street
- Proceed onto East University Avenue
- Proceed onto Southeast 74th Street
- Left onto Lakeshore Drive
- Proceed onto Lakeshore Drive
- Left onto Hawthorne Road
- Proceed onto Southeast 60th Terrace
- Continue on Southeast 30 Street
- Proceed onto Gainesville-Hawthorne Stat
- Left onto Camp Ranch Road
- Proceed onto Gainesville-Hawthorne Stat
- Continue on Downtown Connector Rail-Tr
- Right onto Southeast 21st Avenue
- Proceed onto Downtown Connector Rail-T
- Right onto Southeast Williston Road
- Proceed onto Southeast Williston Road
- Right onto Downtown Connector Rail-Trail
- Continue on 6th Street Rail-Trail
- Proceed onto South Main Street
- Right onto Southwest Depot Avenue



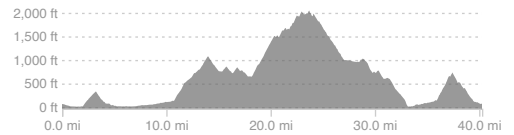
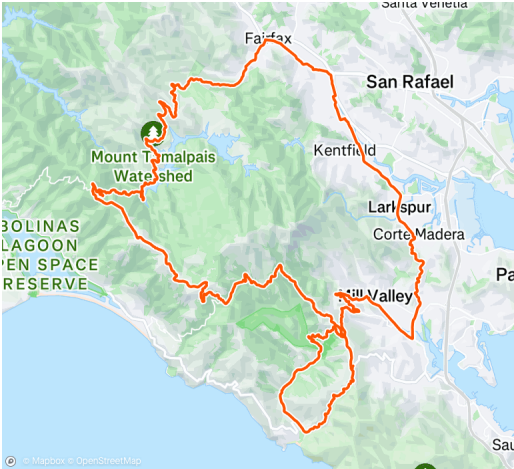
Alpine Dam + Muir Woods Loop

https://www.strava.com/routes/2070559

40.2 mi  
Distance

4,307 ft  
Elevation Gain

2:40:52  
Est. Moving Time



Route recommendations may be incomplete and/or inaccurate and may contain sections of private land and/or sections of terrain that could be challenging or hazardous. Always use your best judgement about the safety of road and trail conditions and follow traffic and property laws.

DIRECTION	DISTANCE
Proceed onto Miller Avenue	0.0 mi
Left onto Sunnyside Avenue	0.0 mi
Left onto Miller Avenue	0.0 mi
Proceed onto Miller Avenue	0.0 mi
Proceed onto Camino Alto	1.3 mi
Proceed onto Camino Alto	1.8 mi
Continue on Corte Madera Avenue	3.2 mi

- Proceed onto Corte Madera Avenue
- Continue on Magnolia Avenue
- Proceed onto Magnolia Avenue
- Proceed onto Magnolia Avenue
- Continue on College Avenue
- Proceed onto College Avenue
- Proceed onto College Avenue
- Proceed onto off-road waypoint. No data available
- Continue on Kent Avenue
- Proceed onto Kent Avenue
- Proceed onto Kent Avenue
- Continue on Poplar Avenue
- Continue on Ross Common
- Proceed onto Lagunitas Road
- Right onto Shady Lane
- Proceed onto Shady Lane
- Proceed onto Shady Lane
- Proceed onto Shady Lane
- Proceed onto Bolinas Avenue
- Left onto San Anselmo Avenue
- Proceed onto San Anselmo Avenue
- Continue on Sycamore Avenue
- Proceed onto Center Boulevard

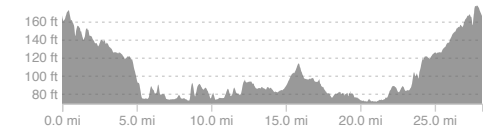
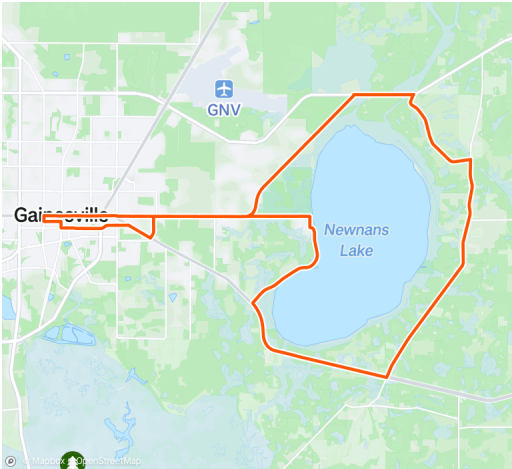
Newnans loop

https://www.strava.com/routes/2192899

28.1 mi  
Distance

429 ft  
Elevation Gain

1:52:32  
Est. Moving Time



Route recommendations may be incomplete and/or inaccurate and may contain sections of private land and/or sections of terrain that could be challenging or hazardous. Always use your best judgement about the safety of road and trail conditions and follow traffic and property laws.

DIRECTION	DISTANCE
Proceed onto Southwest 6th Street	0.0 mi
Proceed onto off-road waypoint. No data available	0.1 mi
Continue on Southwest 2nd Avenue	0.1 mi
Proceed onto South Main Street	0.4 mi
Proceed onto Southwest 4th Avenue	0.6 mi
Continue on Southeast 4th Avenue	0.6 mi
Proceed onto off-road waypoint. No data available	1.0 mi

- Continue on Southeast 4th Avenue
- Continue on Southeast 3rd Avenue
- Proceed onto Hawthorne Road
- Proceed onto Southeast 24th Street
- Proceed onto East University Avenue
- Proceed onto Southeast 74th Street
- Proceed onto Southeast 74th Street
- Left onto Lakeshore Drive
- Proceed onto Hawthorne Road
- Proceed onto CR 234
- Proceed onto CR 234
- Proceed onto off-road waypoint. No data available
- Proceed onto off-road waypoint. No data available
- Left onto FL 26
- Proceed onto FL 26
- Proceed onto FL 26
- Continue on Northeast 55th Boulevard
- Proceed onto Northeast 55th Boulevard
- Continue on East University Avenue
- Proceed onto off-road waypoint. No data available
- Left onto East University Avenue
- Continue on West University Avenue
- Arrive at Finish



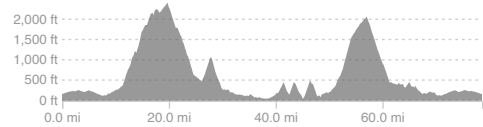
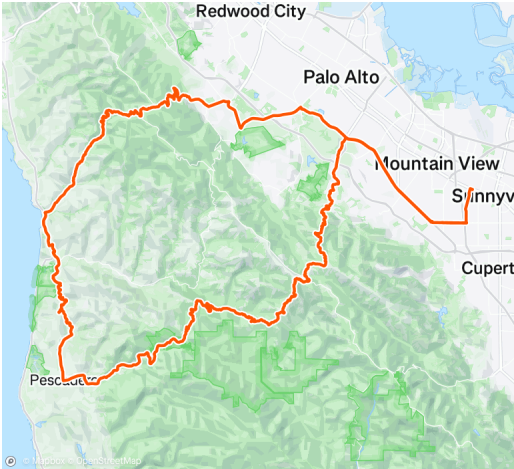
Big coast loop

https://www.strava.com/routes/2115427

78.7 mi  
Distance

7,351 ft  
Elevation Gain

5:14:45  
Est. Moving Time



Route recommendations may be incomplete and/or inaccurate and may contain sections of private land and/or sections of terrain that could be challenging or hazardous. Always use your best judgement about the safety of road and trail conditions and follow traffic and property laws.

DIRECTION	DISTANCE
Proceed onto East El Camino Real	0.0 mi
Proceed onto South Bernardo Avenue	0.1 mi
Proceed onto West Fremont Avenue	1.6 mi
Continue on Fremont Avenue	1.8 mi
Right onto Miramonte Avenue	3.1 mi
Proceed onto off-road waypoint. No data available	3.1 mi
Continue on Fremont Avenue	3.1 mi

Proceed onto off-road waypoint. No data available

Proceed onto Foothill Expressway

Proceed onto Foothill Expressway

Proceed onto Foothill Expressway

Left onto Page Mill Road

Proceed onto Page Mill Road

Proceed onto off-road waypoint. No data available

Continue on Old Page Mill Road

Proceed onto Old Page Mill Road

Continue on Page Mill Road

Left onto Arastradero Road

Right onto Page Mill Road

Proceed onto Page Mill Road

Proceed onto Page Mill Road

Continue on Skyline Boulevard

Left onto Alpine Road

Proceed onto Alpine Road

Proceed onto Alpine Road

Proceed onto Alpine Road

Proceed onto Alpine Road

Proceed onto Alpine Road

Proceed onto Alpine Road

Continue on Pescadero Road