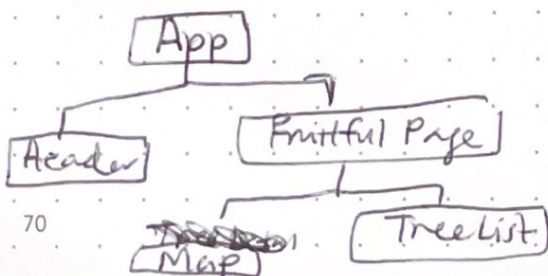

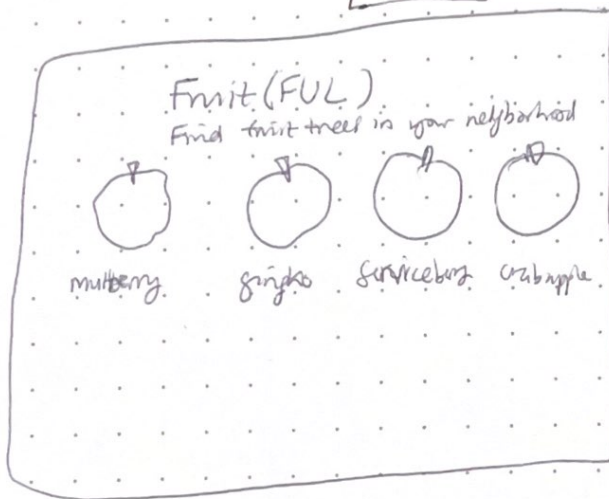
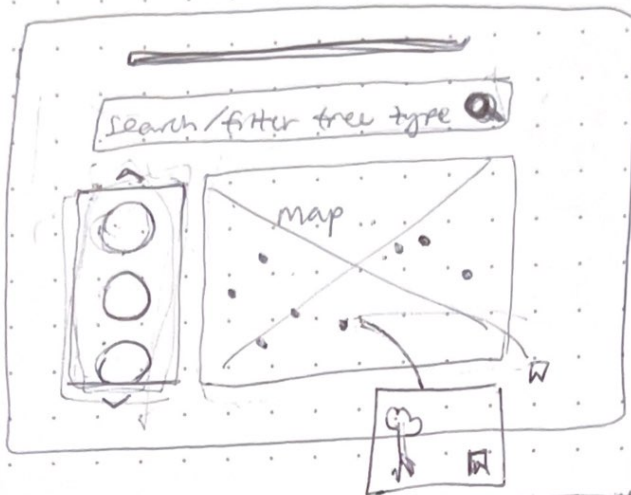
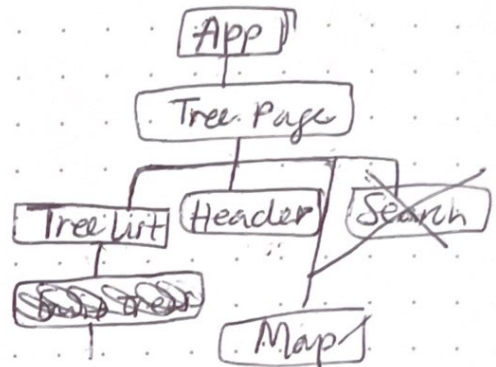


Fruiting Trees (FruitFUL)



- fruits [spec - common]
- mulberry
 - gingko
 - serviceberry
 - crabapple
 - hawthorn
- fruits
- black walnut



map libraries

- > mapbox
- > google maps
- > leaflet *

① which is easiest to implement?

② npm install map into react


③ customizing

Foraging Tracker


- ~~Form~~
- > picture
- > location (cross streets)
- > item name:
- > notes

- ① pulling all the types of trees by name
- > mulberry, gingko, etc
 - > each time an icon is clicked, a loader (fetches)

index.js



<App />



fruit tree types

