

Cédric LEMAÎTRE

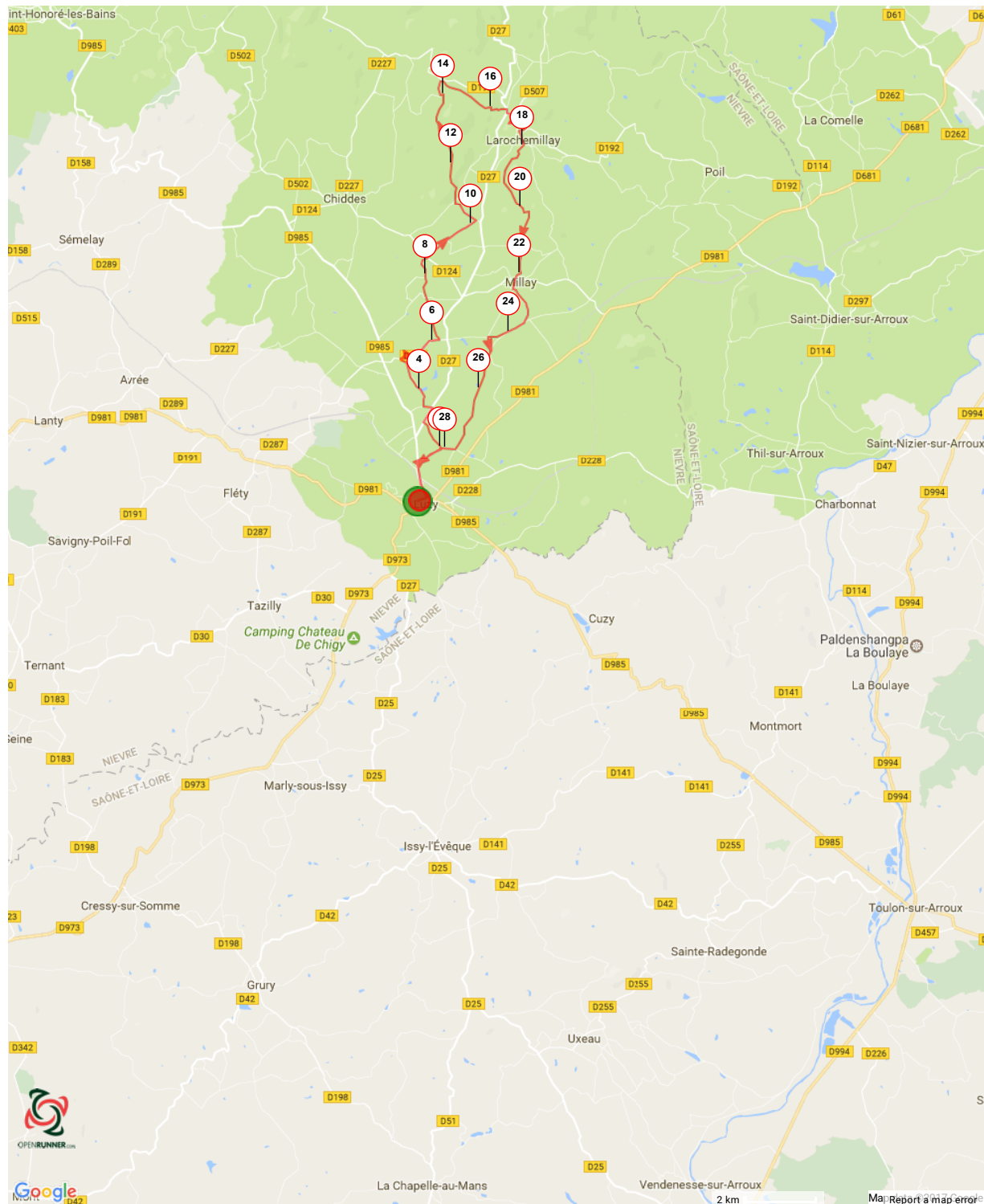
Parcours de la Sud Morvandelle 2017

June 15, 2017

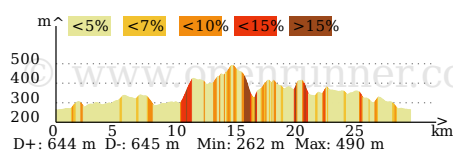
1 Parcours VTT

1.1 Petit parcours

Reproduction rights are restricted to personal and private use only. When practicing your activity, respect the properties and private roads.

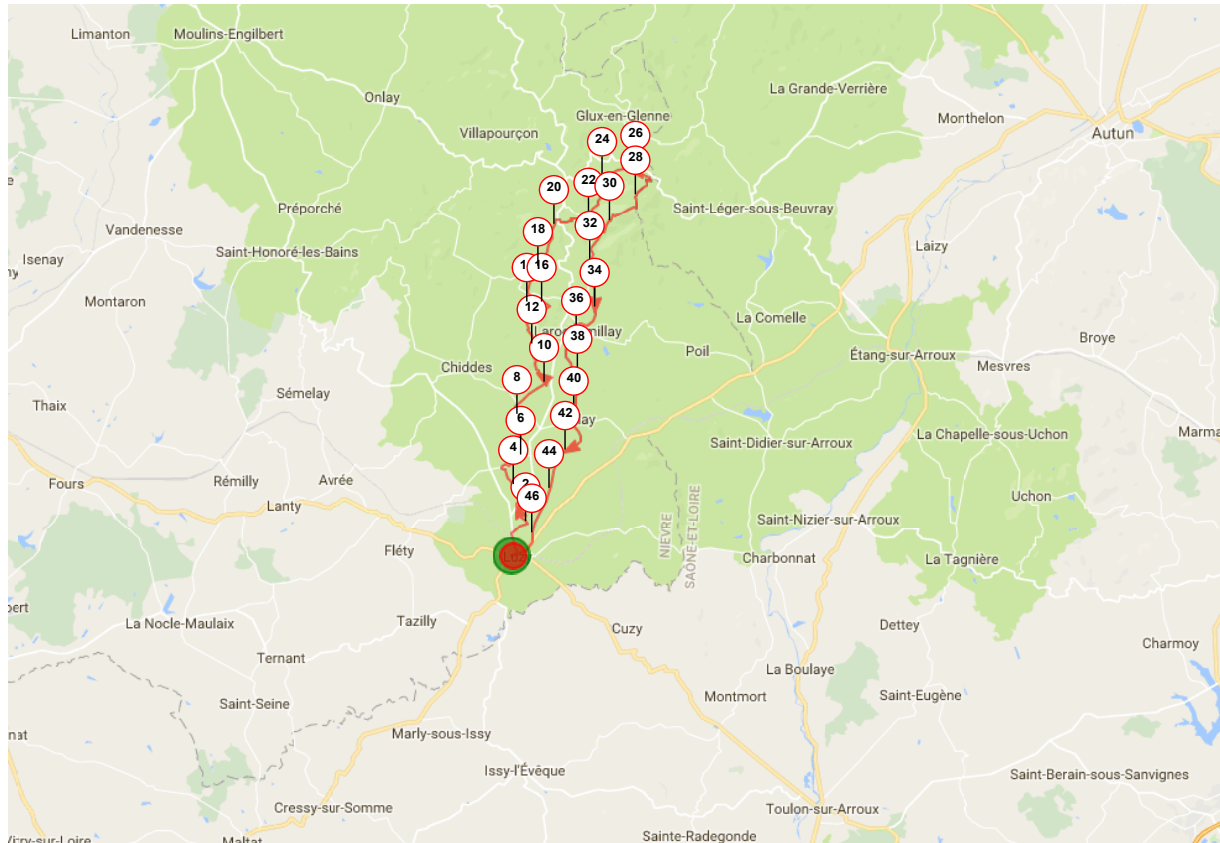


©2017 www.openrunner.com Route #7322231 - SM2017PPVTT - Mountain Biking, 29.997 (km) : Luzu -> Luzu



1.2 Grand parcours

Reproduction rights are restricted to personal and private use only. When practicing your activity, respect the properties and private roads.



©2017 www.openrunner.com Route #6972769 - SM2017 Grand-Circuit VTT - Mountain Biking, 47.426 (km) : Luzy -> Luzy

Profil Altimétrique openrunner.com

2 km

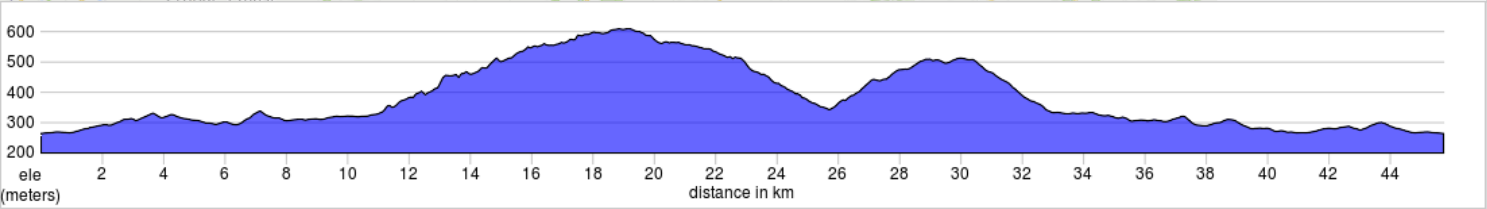
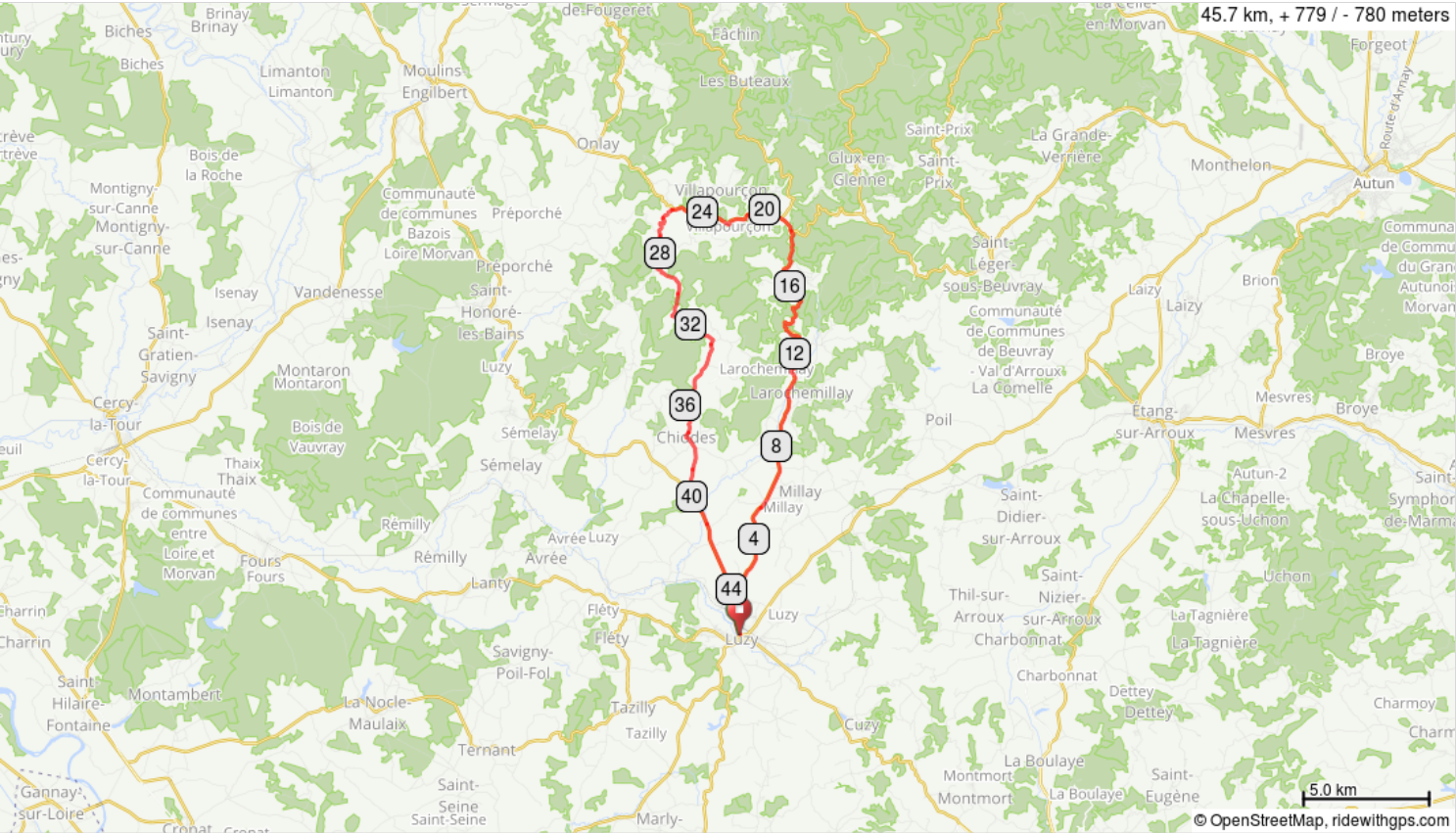
Map Report a map error



2 Pacours Vélo de route

2.1 Petit parcours

Sud-Morvandelle 2017 - Petit Parcours vélo



Sud-Morvandelle 2017 - Petit Parcours vélo

Num	Dist	Prev	Type	Note	Next
1.	0.0	0.0		Start of route	1.5
2.	1.5	1.5		R onto Les Brûlés/D27	11.3
3.	12.9	11.3		Slight L	0.7
4.	13.5	0.7		Continue onto D27	5.0

13.5 kilometers. +304/-110 meters

Num	Dist	Prev	Type	Note	Next
7.	25.7	0.2		Continue onto Le Moulin du Mousseau	0.2
8.	26.0	0.2		Continue onto Le Mousseau	0.5
9.	26.5	0.5		Slight L to stay on Le Mousseau	0.4
10.	26.9	0.4		L	0.8

1.3 kilometers. +73/-0 meters

Num	Dist	Prev	Type	Note	Next
5.	18.6	5.0		L onto Le Puits/D18 (signs for Villapourçon/Moulins-Engilbert/St Honoré les B./Château-Chinon)	7.0
6.	25.5	7.0		L onto Le Pont du Mousseau	0.2

12.0 kilometers. +8/-262 meters

Num	Dist	Prev	Type	Note	Next
11.	27.6	0.8		Slight R toward Domaine de la Vouavre	0.4
12.	28.0	0.4		Continue onto Domaine de la Vouavre	0.2
13.	28.2	0.2		R onto D227	0.7
14.	28.9	0.7		L onto Sanglier/D227	2.2
15.	31.1	2.2		L onto Les Garennés/D227	1.9

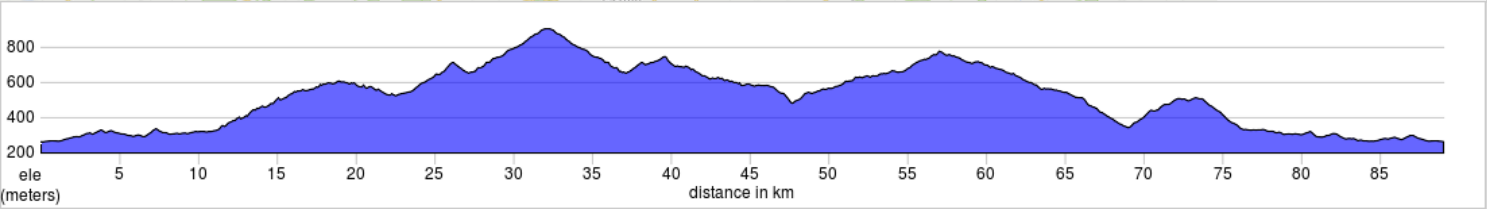
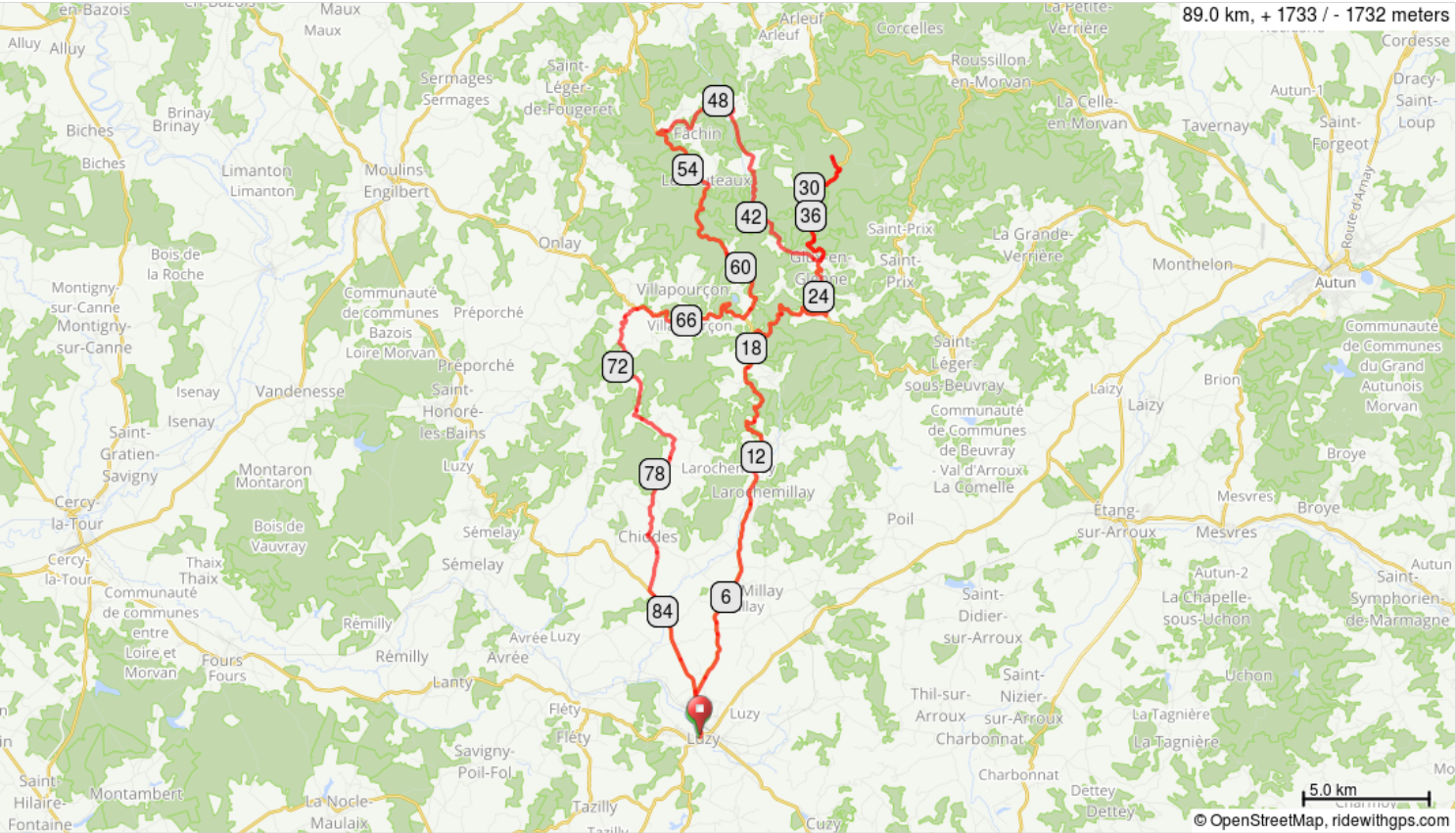
4.2 kilometers. +76/-65 meters

Num	Dist	Prev	Type	Note	Next
16.	33.0	1.9	➡	R to stay on D227	4.3
17.	37.3	4.3	⬅	L onto Le Bourg/ D124	0.6
18.	37.8	0.6	➡	R	1.7
19.	39.6	1.7	⬅	L onto D985	6.2
20.	45.7	6.2	🚩	End of route	0.0

14.7 kilometers. +102/-170 meters

2.2 Grand parcours

Sud-Morvandelle 2017 - Grand Parcours vélo



Sud-Morvandelle 2017 - Grand Parcours vélo

Num	Dist	Prev	Type	Note	Next
1.	0.0	0.0		Start of route	0.1
2.	0.1	0.1	↑	Continue onto Rue Victor Hugo	0.1
3.	0.2	0.1	↑	Continue onto Avenue du Dr Dollet/D 985	1.5
4.	1.7	1.5	→	Right onto Les Brûlés/D27	17.0
5.	18.7	17.0	→	Right onto Le Puits/D 18	4.6

18.7 kilometers. +482/-143 meters

Num	Dist	Prev	Type	Note	Next
14.	35.0	0.2	↑	Continue onto Le Pré du Masse/D500	3.4
15.	38.4	3.4	→	Right onto D300	3.8
16.	42.1	3.8	→	Right onto D197	5.2
17.	47.3	5.2	←	Slight Left onto Le Châtelet	0.2
18.	47.5	0.2	←	Left onto Le Châtelet/D177	3.9
19.	51.4	3.9	←	Left onto D27	11.2

16.6 kilometers. +275/-414 meters

Num	Dist	Prev	Type	Note	Next
6.	23.3	4.6	←	Left onto D300	2.1
7.	25.4	2.1	←	Left onto Le Bourg/D300	0.5
8.	25.9	0.5	↑	Continue onto D500	3.4
9.	29.3	3.4	↑	Continue onto Le Bas Folin	0.2
10.	29.4	0.2	→	Slight Right	2.1
11.	31.5	2.1	←	Left	1.2
12.	32.7	1.2	→	Right	2.1
13.	34.8	2.1	↑	Continue onto Le Bas Folin	0.2

16.1 kilometers. +422/-206 meters

Num	Dist	Prev	Type	Note	Next
20.	62.6	11.2	→	Right onto Croix des Cerisiers/D18 (signs for Villapourçon/Moulins-Engilbert/St Honoré les B.)	6.2
21.	68.8	6.2	←	Left onto Le Pont du Mousseau	0.2

17.4 kilometers. +3/-254 meters

Num	Dist	Prev	Type	Note	Next
22.	69.0	0.2	↑	Continue onto Le Moulin du Mousseau	0.2
23.	69.3	0.2	↑	Continue onto Le Mousseau	0.5
24.	69.8	0.5	←	Slight L to stay on Le Mousseau	0.4
25.	70.1	0.4	←	L	0.8

1.3 kilometers. +73/-0 meters

Num	Dist	Prev	Type	Note	Next
31.	76.3	1.9	→	R to stay on D227	4.3
32.	80.6	4.3	←	L onto Le Bourg/D124	0.6
33.	81.1	0.6	→	R	1.7
34.	82.9	1.7	←	L onto D985	6.1
35.	89.0	6.1	→	Slight R onto Rue Victor Hugo	0.0
36.	89.0	0.0	🚧	End of route	0.0

14.6 kilometers. +102/-171 meters

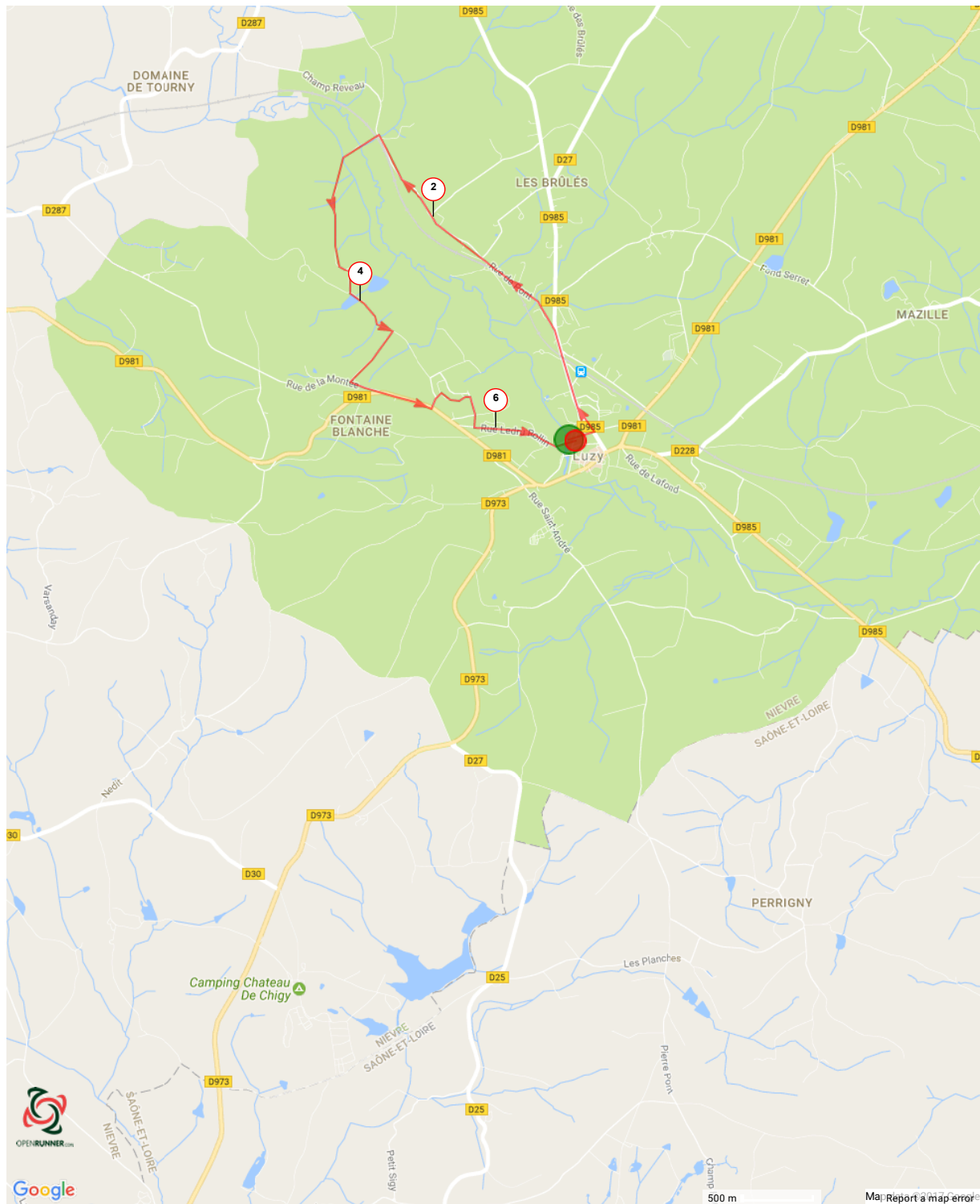
Num	Dist	Prev	Type	Note	Next
26.	70.9	0.8	→	Slight R toward Domaine de la Vouavre	0.4
27.	71.3	0.4	↑	Continue onto Domaine de la Vouavre	0.2
28.	71.5	0.2	→	R onto D227	0.7
29.	72.2	0.7	←	L onto Sanglier/D227	2.2
30.	74.4	2.2	←	L onto Les Garennés/D227	1.9

4.2 kilometers. +77/-65 meters

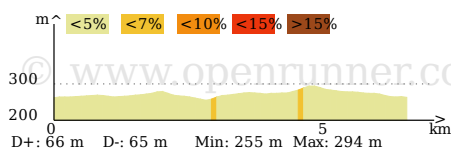
3 Parcours de marche

3.1 Petit parcours

Reproduction rights are restricted to personal and private use only. When practicing your activity, respect the properties and private roads.

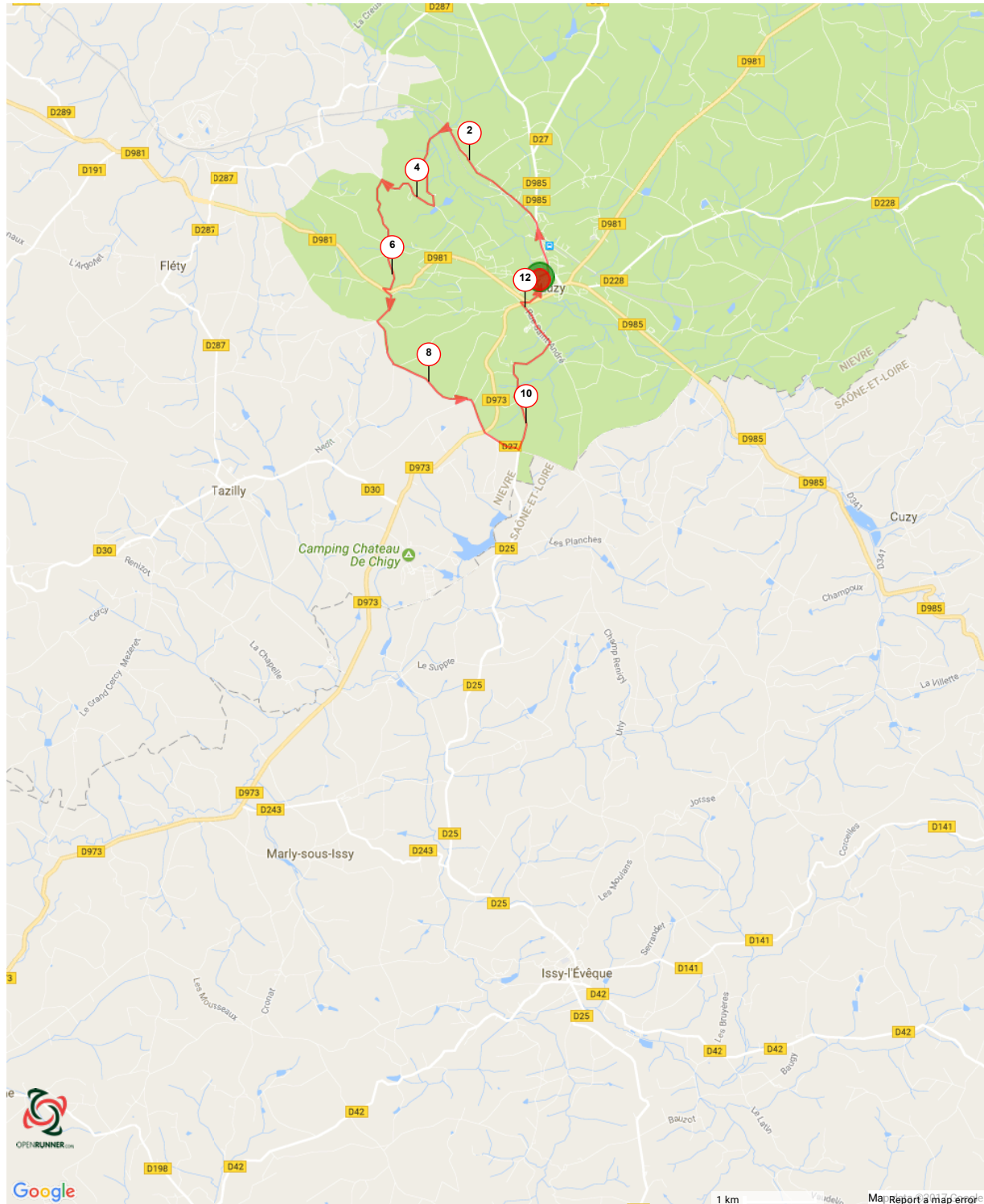


©2017 www.openrunner.com Route #7085496 - SM 2017 MPP - Walking, 6.553 (km) : Luzy -> Luzy

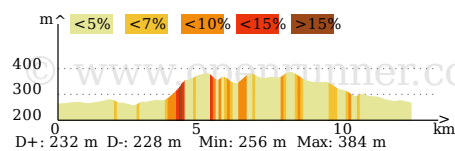


3.2 Parcours intermédiaire

Reproduction rights are restricted to personal and private use only. When practicing your activity, respect the properties and private roads.



©2017 www.openrunner.com Route #7085525 - SM 2017 MMP - Walking, 12.593 (km) : Luzuy -> Luzuy



3.3 Grand parcours

Reproduction rights are restricted to personal and private use only. When practicing your activity, respect the properties and private roads.

