



City of Atlanta
Department of Public Works
55 Trinity Avenue, SW, Suite 4700
Atlanta, GA 30303



Council District 1

ID	Projects	Type	Plan	Notes
1	Atlanta Avenue	Signal Upgrade	Citywide	
2	Ayr Place SE	Unpaved Road	Citywide	
3	Berne Street	Resurfacing	Citywide	
4	Berne Street (Boulevard to Moreland Avenue)	Resurfacing	Citywide	
5	Boulevard	Resurfacing	Citywide	
6	Boulevard (Lower End)	Resurfacing	Citywide	Complete street project for Monroe Drive/Boulevard
7	Constitution Road and Forrest Park Road	Signal Upgrade/Signage	Citywide	
8	Decatur Street	Signal Upgrade	Citywide	
9	Jackson High School	School Zone Flashers	Citywide	
10	Lakewood Avenue (Langford Parkway to Jonesboro Road)	Resurfacing	Citywide	
11	Macon Drive (Cleveland Avenue to Lakewood Avenue)	Resurfacing	Citywide	
12	McDonough and Moreland	Signal Upgrades	Citywide	
13	Oakland CH1	Sidewalks	Citywide	Traffic signal project
14	Piedmont	Resurfacing/Sidewalks	Citywide	Traffic Comm Corridor
15	Pryor Road	Resurfacing/Sidewalks	Citywide	Traffic Signal and resurfacing projects
16	Ralph David Abernathy	Sidewalks/Resurfacing	Citywide	Complete street project
17	Sydney Street (from Hill to Cherokee)	Resurfacing	Citywide	Hill St included in resurfacing project from Connally to Cherokee
18	Ayr Street	Roadway Construction	Local	
19	Fisher Road	Roadway Construction	Local	
20	George Street	Roadway Construction	Local	
21	Naomi Avenue	Roadway Construction	Local	
22	Pear Street	Roadway Construction	Local	
23	Meador Avenue	Resurfacing	Local	
24	Thomasville Estates Court	Resurfacing	Local	
25	Thomasville Estates Drive	Resurfacing	Local	
26	Thomasville Estates Way	Resurfacing	Local	
27	Atlanta Youth Academy	School Zone Flashers	Not Proposed	
28	Blayton Lane (2117 and 2141)	Flooding	Not Proposed	
29	Capitol Avenue	Sidewalks/Signal Upgrade/Resurfacing/Other	Not Proposed	
30	Capitol Avenue and Hank Aaron Drive	Street Car	Not Proposed	
31	Chosewood Park	Parks/Rec Center Upgrade	Not Proposed	
32	Claire Drive	Resurfacing	Not Proposed	Traffic Comm Corridor
33	Constitution Rd (Jonesboro Road to Moreland Avenue)	Resurfacing	Not Proposed	
34	Forrest Park Road (Railroad Bridge to Constitution)	Sidewalks	Not Proposed	Forrest Road under resurfacing between Constitution and I-285
35	Forrest Park Road at Thomasville Drive	Resurfacing	Not Proposed	Forrest Road under resurfacing between Constitution and I-285
36	Glenwood Avenue at Boulevard	Sidewalks	Not Proposed	
37	Grant Park	Parks/Rec Center Upgrade	Not Proposed	
38	Hank Aaron Drive	Sidewalks/Signal Upgrade/Crosswalks/Lights	Not Proposed	University Drive complete street stops at Hank Aaron Drive
39	John Wesley Dobbs Elementary School (Jonesboro Road and Harper Road)	Sidewalks	Not Proposed	
40	Jonesboro Road	Resurfacing/Sidewalks	Not Proposed	and under several sections of other roads - i.e. road x to Jonesboro Road
41	Jonesboro Road from Schoen Street	Resurfacing	Not Proposed	
42	McDonough Avenue SE	TSPLOST Project	Not Proposed	
43	Memorial Drive Extension (through Moreland Avenue SE)	Resurfacing/Sidewalks/Signal Upgrades	Not Proposed	Traffic signal upgrade at Memorial Drive at Maynard & Wyman Street
44	Moreland Ave (McDonough Blvd to I285)	Resurfacing	Not Proposed	
45	Moreland/Glenwood Avenue	Sidewalks/Resurfacing	Not Proposed	Glenwood Traffic Comm Corridor project
46	Mureslone/Jonesboro Road NPU-Z	Signal Upgrade	Not Proposed	
47	Rachael Street	Resurfacing	Not Proposed	
48	Rachael Street (2160 and 2162)	Unpaved Road	Not Proposed	
49	Thomasville Heights	Other: Vacant Lot Utilization	Not Proposed	
50	University Avenue Extension (McDonough Avenue SE to Moreland Avenue SE)	Sidewalks/Resurfacing/Signal Upgrades	Not Proposed	Complete street project includes Metro Pkwy to Hank Aaron Drive

Projects currently not on the citywide or local project list
Projects currently on the citywide or local project list



City of Atlanta
Department of Public Works
55 Trinity Avenue, SW, Suite 4700
Atlanta, GA 30303



Council District 2

ID	Projects	Type	Plan	Notes
1	10th Street	Resurfacing	Citywide	
2	14th Street	Sidewalks/Resurfacing	Citywide	
3	Candler Park Neighborhood	Sidewalks/Signal Upgrade	Citywide	Candler Park Drive projects in resurfacing
4	Decatur Street	Signal Upgrade	Citywide	Decatur Street under resurfacing and Traffic Comm Corridor
5	DeKalb Avenue (Rockyford Road and DeKalb Place)	Signal Upgrade/Resurfacing	Citywide	
6	DeKalb Avenue Complete Streets (Krog Street Tunnel, Beltline Zone, Rockyford)	Sidewalks/Resurfacing	Citywide	
7	Forsyth Street	Resurfacing/Sidewalks	Citywide	
8	Fort Street	Resurfacing	Citywide	
9	Harris Street	Resurfacing	Citywide	
10	Henry Grady High School	School Zone Flashers	Citywide	
11	Krog St. and Lake Ave.	Resurfacing	Citywide	Lake Ave Resurfacing
12	Lake Avenue	Resurfacing	Citywide	
13	Lin Elementary School	School Zone Flashers	Citywide	
14	Linden Ave between Piedmont & Courtland	Sidewalks	Citywide	Resurfacing between Piedmont and Spring Ave
15	M.L. King Natatorium	Parks/Rec Center Upgrade	Citywide	
16	Marietta	Resurfacing	Citywide	
17	Marietta Street (Peachtree Street to West Marietta Street)	Resurfacing	Citywide	
18	Monroe Drive/Boulevard*	Resurfacing	Citywide	
19	North Angier Avenue	Resurfacing/Sidewalks	Citywide	
20	North Avenue and Freedom Parkway	Signal Upgrade	Citywide	Several Traffic Comm Corridors
21	North Avenue and Myrtle Street	Signal Upgrade/Sidewalks	Citywide	Several Traffic Comm Corridors
22	North Avenue and Pennsylvania Avenue	Signal Upgrade/Sidewalks	Citywide	Several Traffic Comm Corridors
23	Parkway Drive and Linden Avenue	Signal Upgrade	Citywide	
24	Peachtree Street/Road	Resurfacing/Sidewalks	Citywide	Several resurfacing projects
25	Piedmont	Resurfacing/Sidewalks/Signal Upgrades	Citywide	
26	15th Street Extension	Sidewalks/Signal Upgrade/Resurfacing	Local	
27	Auburn and Edgewood	Resurfacing/Sidewalks	Local	
28	16th Street (Spring Street and West Peachtree)	Resurfacing	Not Proposed	
29	Andrew Young International Blvd	Resurfacing	Not Proposed	
30	Clifton	Sidewalks	Not Proposed	
31	DeKalb Avenue and Krog	Dangerous Intersection	Not Proposed	
32	DeKalb Avenue (extending Complete Street to Jackson)	Resurfacing/Sidewalks	Not Proposed	
33	Howell	Resurfacing	Not Proposed	
34	M.L. King and Centennial Olympic Park Drive SW	Sidewalks	Not Proposed	
35	McLendon Avenue	Sidewalks	Not Proposed	
36	Midtown	Resurfacing/Signal Upgrade	Not Proposed	
37	NE Beltline Trail - Phase I	Resurfacing/Sidewalks	Not Proposed	
38	Poncey-Highland Community	Sidewalks/Signal Upgrade/Resurfacing	Not Proposed	
39	Ralph McGill Blvd (Georgia Power)	Signal Upgrade	Not Proposed	
40	Summerhill Neighborhood	Improvements	Not Proposed	

Projects currently not on the citywide or local project list

Projects currently on the citywide or local project list





City of Atlanta
Department of Public Works
55 Trinity Avenue, SW, Suite 4700
Atlanta, GA 30303



Council District 3

ID	Projects	Type	Plan	Notes
1	10th Street (Georgia Tech)	Resurfacing	Citywide	
2	14th Street	Sidewalks/Resurfacing	Citywide	
3	Bankhead Bridge	Bridge	Citywide	
4	Bethune Elementary School	School Zone Flashers	Citywide	
5	Howell Mill Road	Resurfacing/Signal Upgrade	Citywide	
6	JE Boone Boulevard	Sidewalks/Resurfacing	Citywide	
7	JE Lowery Boulevard (White Street to West Marietta Street)	Resurfacing/ Sidewalks	Citywide	
8	Jefferson Street	Resurfacing	Citywide	
9	Marietta Street	Resurfacing	Citywide	
10	Marietta Street (Peachtree Street to West Marietta Street)	Resurfacing	Citywide	
11	North Avenue	Resurfacing	Citywide	
12	Peachtree Street/Road	Resurfacing/Sidewalks	Citywide	
13	West Marietta Street	Sidewalks/Signal Upgrade	Citywide	Signal upgrade
14	Baylor Street	Roadway Construction	Local	
15	Flynn Street	Roadway Construction	Local	
16	Hirsch Street NW	Roadway Construction	Local	
17	Marktwo Place	Roadway Construction	Local	
18	Spring Lane	Roadway Construction	Local	
19	15th Street Extension	Sidewalks/Signal Upgrade/Resurfacing	Not Proposed	
20	16th Street	Resurfacing	Not Proposed	
21	Bankhead Avenue	Resurfacing	Not Proposed	
22	Donald Lee Hollowell Parkway	Sidewalks/ Street Lights	Not Proposed	
23	Juniper Street	Resurfacing	Not Proposed	
24	Marietta Street (King Plow Center to Johnson Road)	Resurfacing/Sidewalks	Not Proposed	Resurfacing Marietta Street from Peachtree Street to West Marietta Street
25	Sunset Avenue	Sidewalks	Not Proposed	
26	Tech Parkway	Resurfacing	Not Proposed	
27	West Lake and Boone	Parks/Rec Center Upgrade	Not Proposed	
28	Willis Street	Sidewalks	Not Proposed	

 Projects currently not on the citywide or local project list
 Projects currently on the citywide or local project list



City of Atlanta
Department of Public Works
55 Trinity Avenue, SW, Suite 4700
Atlanta, GA 30303



Council District 4

ID	Projects	Type	Plan	Notes
1	Avon Avenue (Lee Street to Cascade Avenue)	Sidewalks/Resurfacing	Citywide	Located under resurfacing project
2	Beecher Street (Donnelly Avenue to Ferris Street)	Resurfacing / Sidewalks	Citywide	Located under resurfacing projects
3	Brown Middle School	School Zone Flashers	Citywide	
4	Cascade Road	Sidewalks/Resurfacing	Citywide	Complete street project
5	Dill Avenue	Unpaved Road	Citywide	Located under resurfacing projects
6	Forsyth Street	Resurfacing/Sidewalks	Citywide	Complete street project
7	Harris Street	Resurfacing	Citywide	
8	Joseph E Lowery Boulevard (White Street to West Marietta Street)	Resurfacing/ Sidewalks	Citywide	Located under resurfacing projects
9	Lawton Street (Fair Street to Donnelly Avenue)	Resurfacing / Sidewalks / Street Lighting	Citywide	Located under resurfacing projects
10	Lawton Street Bridge	Bridge	Citywide	Located under citywide bridge improvements
11	Luckie Street and Pine Street	Signal Upgrade / Traffic Flow	Citywide	Located under traffic signals
12	Marietta Street	Resurfacing	Citywide	Extent not specified in comment. Project list is from Peachtree Street to West Marietta Street.
13	Marietta Street (Peachtree Street to West Marietta Street)	Resurfacing	Citywide	
14	Nelson Street Bridge	Bridge	Citywide	
15	Oakland Drive (Richland to Campbellton Road)	Resurfacing	Citywide	
16	Peachtree Street/Road	Resurfacing/Sidewalks	Citywide	Complete street project
17	Ralph David Abernathy	Sidewalks/Resurfacing/Signage/Crosswalks	Citywide	Complete street project
18	Ralph David Abernathy @ Lee Street	Signal Upgrade	Citywide	Complete street project on Ralph David Abernathy. Extents not specified.
19	Brewster Street	Roadway Construction	Local	Roadway construction project
20	I-20 Bridge (Langhorn and I-20)	Bridge	Not Proposed	
21	Atwood Street SW Resurfacing	Resurfacing	Not Proposed	
22	CA Scott Recreation Center	Parks/Rec Center Upgrade	Not Proposed	
23	City Hall Tower	Government Building	Not Proposed	
24	Culberson	Sidewalks	Not Proposed	
25	Culberson (Oak and RDA)	Sidewalks/Street Lighting	Not Proposed	
26	Dragon Place (b/w Oak Street and Lucile Avenue)	Remove 2-Sided Parking	Not Proposed	
27	Eggleston	Sidewalks/Remove 2-Sided Parking	Not Proposed	
28	Epworth Street	Resurfacing	Not Proposed	
29	Fire Station 7	Fire Station	Not Proposed	
30	Gordon and White	Resurfacing, Bike Lanes	Not Proposed	
31	Gordon Place	Sidewalks	Not Proposed	
32	Grady Place	Sidewalks/Remove 2-Sided Parking	Not Proposed	
33	Greenwich Street	Sidewalks	Not Proposed	
34	Historic West End (all residential streets)	Resurfacing/Sidewalks	Not Proposed	
35	Holderness Street SW	Resurfacing/Sidewalks	Not Proposed	
36	Hopkins Street SW	Resurfacing	Not Proposed	
37	Howell	Bike Lanes	Not Proposed	
38	I-20 East R/W (Lucile and Peeples) Noise Barrier	Noise Barrier	Not Proposed	
39	Langhorn Street SW Resurfacing	Resurfacing/Sidewalks	Not Proposed	
40	Latham (Langhorn and Hopkins)	Sidewalks/Street Lighting	Not Proposed	
41	Lawton Place and Lawton Street	Sidewalks/Street Lighting	Not Proposed	Lawton Street is on the list for resurfacing, but not street lights
42	Lee and York (where many people cross to MARTA)	Signals/Signage	Not Proposed	
43	Lee Street	Complete Street, Sidewalks/Signal Upgrade/Resurfacing	Not Proposed	
44	Lucile (all residential streets perpendicular b/w Atwood and Langhorn)	Sidewalks/Street Lighting	Not Proposed	
45	Lucile (Lawton and Dargan) Signage and calming	Signage/Traffic Calming	Not Proposed	
46	Lucile Avenue	Bridge	Not Proposed	
47	Matthews	Sidewalks	Not Proposed	
48	MLK and Spring Street	Sidewalks	Not Proposed	
49	Oak Street	Sidewalks, Remove 2-Sided Parking	Not Proposed	
50	Oak Street (all residential streets perpendicular b/w Holderness and Langhorn)	Sidewalks/Street Lighting	Not Proposed	
51	Oak Street (Lawton and West End Place)	Signage/Traffic Calming	Not Proposed	
52	Oakland Nature Center	Parks/Rec Center Upgrade	Not Proposed	
53	Oglethorpe (Azalia and Joseph E. Lowery)	Sidewalks/Street Lighting	Not Proposed	
54	Oglethorpe (Lawton and Queen Street)	Sidewalks/Street Lighting	Not Proposed	
55	Oglethorpe Sidewalks	Sidewalks	Not Proposed	
56	Peeples Street	Sidewalks	Not Proposed	
57	Precinct Zone 4	Sidewalks	Not Proposed	
58	Reverend James Orange Park Recreation Center	Parks/Rec Center Upgrade	Not Proposed	
59	Rose Circle	Resurfacing, Bike Lanes	Not Proposed	
60	West End Park	Bike Lanes	Not Proposed	
61	White Street	Sidewalks/Street Lighting	Not Proposed	
62	White Street (perpendicular to Beltline trail)	Bridge	Not Proposed	

Projects currently not on the citywide or local project list
Projects currently on the citywide or local project list



City of Atlanta
Department of Public Works
55 Trinity Avenue, SW, Suite 4700
Atlanta, GA 30303



Council District 5

ID	Projects	Type	Plan	Notes
1	Baker and Highland Connector	Resurfacing	Citywide	
2	Coan Middle School	School Zone Flashers	Citywide	
3	College Avenue (Howard Street to City Limits)	Resurfacing	Citywide	
4	Decatur Street	Signal Upgrade/ Resurfacing	Citywide	Resurfacing and ATCC
5	DeKalb Avenue Complete Street (Krog Street Tunnel, Beltline Zone, Rockyford)	Sidewalks/Resurfacing/Signal Upgrade	Citywide	
6	Fort Street	Resurfacing	Citywide	
7	Harris Street	Resurfacing	Citywide	
8	Maynard Terrace	Signal Upgrades	Citywide	
9	Piedmont	Resurfacing/Sidewalks	Citywide	10th street to Ponce de Leon complete street project. Lies outside the bounds of council district 5
10	2nd Street	Roadway Construction	Local	
11	Braeburn Drive	Roadway Construction	Local	
12	George Street	Roadway Construction	Local	
13	Narrow Street	Roadway Construction	Local	
14	Northern Avenue	Roadway Construction	Local	
15	Weatherby Street	Roadway Construction	Local	
16	Glenaire Walk	Resurfacing	Local	
17	Andrew Young International Boulevard	Resurfacing	Not Proposed	
18	Auburn and Edgewood	Resurfacing/Sidewalks	Not Proposed	2 streets
19	Central Park Place (Highland to McGill)	Resurfacing	Not Proposed	
20	Clifton	Sidewalks	Not Proposed	
21	Hosea Williams Drive	Resurfacing	Not Proposed	Traffic Comm Corridor project
22	Lang Carson Recreation Center	Parks/Rec Center Upgrade	Not Proposed	
23	Lowry Street	Resurfacing/Sidewalks	Not Proposed	
24	Maynard Terrace	Sidewalks/Lighting	Not Proposed	Traffic Signal @ Maynard Terrace and Memorial Drive
25	Mollie Street		Not Proposed	
26	Moreland and Glenwood	Sidewalks	Not Proposed	2 streets

Projects currently not on the citywide or local project list
Projects currently on the citywide or local project list



City of Atlanta
 Department of Public Works
 55 Trinity Avenue, SW, Suite 4700
 Atlanta, GA 30303



Council District 6

ID	Projects	Type	Plan	Notes
1	10th Street	Resurfacing	Citywide	
2	14th Street	Sidewalks/Resurfacing	Citywide	
3	Beverly Road	Resurfacing	Citywide	
4	Beverly Road (Peachtree Street to Polo Drive)	Resurfacing	Citywide	
5	Lenox Road	Resurfacing	Citywide	
6	Monroe (10th and Eastside Trail)	Resurfacing/Sidewalks	Citywide	
7	Monroe Drive (Boulevard Ponce de Leon to Railroad)	Resurfacing	Citywide	Complete street project
8	Monroe Drive and Park Drive	Dangerous Intersection	Citywide	Traffic signal upgrade
9	Monroe Drive/Boulevard*	Resurfacing/Sidewalks	Citywide	
10	Montgomery Ferry Road (Polo Drive to Piedmont Avenue)	Resurfacing	Citywide	
11	Peachtree Street/Road	Resurfacing/Sidewalks	Citywide	
12	Piedmont	Resurfacing/Sidewalks	Citywide	Complete street project
13	Polo Drive (Beverly Road to Montgomery Ferry Road)	Resurfacing	Citywide	
14	Springdale Park Elementary School	School Zone Flashers	Citywide	
15	Fire Station No. 19	Municipal Facilities	Local	
16	Fire Station No. 29	Municipal Facilities	Local	
17	Piedmont Road from 10th to Monroe (possible over Cheshire Bridge)	Resurfacing	Local	
18	North Morningside from North Highland to Lanier Boulevard	Resurfacing	Local	
19	Traffic Calming on Lenox Road	Resurfacing	Local	
20	Traffic Calming on Johnson Road	Resurfacing	Local	
21	Westminster Drive	Roadway Construction	Local	
22	Monroe Drive Road Diet	Road Diet	Local	
23	15th Street Extension	Sidewalks/Signal Upgrade/Resurfacing	Not Proposed	
24	Ansley Park	Sidewalks	Not Proposed	
25	Clifton	Sidewalks	Not Proposed	
26	English Park	Improvements	Not Proposed	
27	Morningside	Sidewalks	Not Proposed	
28	NE Beltline Trail - Phase I	Resurfacing/Sidewalks	Not Proposed	
29	Park Drive and Elkmont	Sidewalks	Not Proposed	

	Projects currently not on the citywide or local project list
	Projects currently on the citywide or local project list



City of Atlanta
Department of Public Works
55 Trinity Avenue, SW, Suite 4700
Atlanta, GA 30303



Council District 7

ID	Projects	Type	Plan	Notes
1	Buckhead Area (Old Ivy and Wieuca)	Sidewalks/Signal Upgrade/Resurfacing	Citywide	Found under Old Ivy Road
2	Garden Hills Elementary School	School Zone Flashers	Citywide	
3	Lenox Road (Cheshire Road and Johnson Road)	Resurfacing	Citywide	
4	Peachtree Street/Road	Resurfacing/Sidewalks	Citywide	
5	Piedmont	Resurfacing/Sidewalks	Citywide	Complete Street
6	Smith Elementary School	School Zone Flashers	Citywide	
7	West Wieuca Road	Resurfacing	Citywide	Resurfacing 2 different segments
8	Lee Circle	Roadway Construction	Local	
9	Buckhead Trace	Resurfacing	Local	
10	Camden Park Court	Resurfacing	Local	
11	Carlton Road	Resurfacing	Local	
12	Haven Oaks Court	Resurfacing	Local	
13	Lovette Lane	Resurfacing	Local	
14	E. Roxboro Road (Railroad bridge to W. Roxboro Road)	Resurfacing	Local	
15	Lenox Road (Buford Highway to Peachtree Road)	Resurfacing	Local	
16	Loridans Drive (Wieuca to Peachtree Dunwoody Road)	Resurfacing	Local	
17	Old Ivy Road (Deadend to Wieuca Road)	Resurfacing	Local	
18	Peachtree Dunwoody Road (Roxboro Road to City Limit)	Resurfacing	Local	
19	Wieuca Road (Roxboro Road to Roswell Road)	Resurfacing	Local	
20	N Ivey Road	Resurfacing	Local	
21	Mountain Way	Resurfacing	Local	
22	Hope Hill Elementary 112 Boulevard NE 30312	School Zone Flashers	Not Proposed	
23	Mt. Paran (Randal Mill and W. Conway)	Signal Upgrades/Other	Not Proposed	
24	Phipps Boulevard	Sidewalks/Signal Upgrade/Resurfacing	Not Proposed	
25	Roswell Road	Sidewalks/Signal Upgrade/Resurfacing	Not Proposed	
26	West Wieuca Road (Loridans Drive to Lake Forrest Drive)	Resurfacing	Not Proposed	Resurfacing stops at Wieuca Road, which does not include Loridans Drive NE

Projects currently not on the citywide or local project list
Projects currently on the citywide or local project list





City of Atlanta
Department of Public Works
55 Trinity Avenue, SW, Suite 4700
Atlanta, GA 30303



Council District 8

ID	Projects	Type	Plan	Notes
1	Bohler Road	Resurfacing/Sidewalks	Citywide	Resurfacing from Defoors Ferry Road to West Wesley Road
2	Howell Mill Road	Resurfacing/Signal Upgrade	Citywide	Signal upgrades
3	Peachtree Street and Andrews	Signal Upgrade	Citywide	
4	Peachtree Street/Road	Resurfacing/Sidewalks	Citywide	Complete Street
5	Sutton Middle School	School Zone Flashers	Citywide	
6	West Wieuca Road (Loridans Drive to Lake Forrest Drive)	Resurfacing	Citywide	
7	Howell Mill Road at Moores Mill Road NW	Intersection Improvements	Local	
8	Mount Paran Road at Randall Mill Road and West Conway Drive	Intersection Improvements	Local	
9	Mount Paran Road (East Bound) Right Turn Lane at Northside Drive	Intersection Improvements	Local	
10	Moores Mill Road at West Wesley Road	Intersection Improvements	Local	
11	Beechwood Drive and Northside Parkway	Signal Upgrade	Not Proposed	
12	Beechwood Drive NW	Resurfacing	Not Proposed	
13	Beechwood Hills Court	Resurfacing	Not Proposed	
14	Chastain Park Swimming Pool	Repair and Improvements	Not Proposed	
15	Fire Station No. 26	Fire Station	Not Proposed	
16	Hillside Drive (near Chastain Park)	Resurfacing	Not Proposed	
17	Mount Paran Road At I-41 (Turning Lane Addition)	Resurfacing	Not Proposed	
18	Mount Paran Road at I-75	Signal Upgrade	Not Proposed	Found Under school flashers for elementary school
19	Peachtree Battle Avenue	Resurfacing	Not Proposed	Under traffic signals
20	Roswell Road	Sidewalks/Signal Upgrade/Resurfacing	Not Proposed	
21	Spring Valley Road (at very end in the cul-de-sac part)	Pave Unpaved Road	Not Proposed	
22	Wieuca Road at Chastain Park	Resurfacing/Sidewalks	Not Proposed	Several found under resurfacing but not at Chastain Park

 Projects currently not on the citywide or local project list
 Projects currently on the citywide or local project list



City of Atlanta
Department of Public Works
55 Trinity Avenue, SW, Suite 4700
Atlanta, GA 30303



Council District 9

ID	Projects	Type	Plan	Notes
1	Bohler Road	Resurfacing/Sidewalks	Citywide	Resurfacing from Defoors Ferry Road to West Wesley Road
2	Bunche Middle School	School Zone Flashers	Citywide	
3	Hollywood Road	Resurfacing/Lights	Citywide	Signal upgrades
4	Howell Mill Road	Resurfacing/Signal Upgrade	Citywide	Several Entries
5	Huff Road	Sidewalks/Resurfacing	Citywide	Resurfacing
6	Old Chattahoochee Avenue	Resurfacing	Citywide	Resurfacing and traffic signals
7	6th Street	Roadway Construction	Local	
8	Ford Street	Roadway Construction	Local	
9	James Drive / 5th Street	Roadway Construction	Local	
10	Marktwo Place	Roadway Construction	Local	
11	6th Street	Sidewalks	Not Proposed	Local roadway construction
12	Berkeley Park Neighborhood	Sidewalks	Not Proposed	
13	Bolton Road	Safety Improvements	Not Proposed	Found under several resurfacing projects
14	Defoors Ferry Road (Warren Road NW and Railroad Bridge)	Sidewalks	Not Proposed	Resurfacing project from Hills Avenue to Hyde Manor
15	Donald Lee Hollowell Parkway	Sidewalks/Street Lights	Not Proposed	
16	Earnest Street	Connect to street across RR tracks	Not Proposed	
17	Fire Station 23	Fire Station	Not Proposed	
18	H.E. Holmes to James Jackson Pkwy	Sidewalks	Not Proposed	Traffic signal projects proposed
19	Hightower Road and Hollywood Road	Parks/Rec Center Upgrade/ Street Lights	Not Proposed	Resurfacing project proposed
20	James Jackson Parkway	Street Lights	Not Proposed	
21	Jennie Drake Park	Parks/Rec Center Upgrade	Not Proposed	
22	Precinct Zone 1	Sidewalks	Not Proposed	
23	Spink Street and Forest Avenue	Resurfacing	Not Proposed	
24	Spring Circle NW	Pave Unpaved Road	Not Proposed	
25	Waterworks Park	Parks/Rec Center Upgrade	Not Proposed	

Projects currently not on the citywide or local project list
Projects currently on the citywide or local project list



City of Atlanta
Department of Public Works
55 Trinity Avenue, SW, Suite 4700
Atlanta, GA 30303



Council District 10

ID	Projects	Type	Plan	Notes
1	Beecher Street (Donnelly Avenue to Ferris Street)	Resurfacing / Sidewalks	Citywide	Resurfacing project from Donnelly Avenue to Ferris Street
2	MLK Street and Boulevard	Resurfacing/Street Lights	Citywide	Complete street. Intersection not specified
3	Cascade Road	Sidewalks/Resurfacing	Citywide	Complete street project
4	Ralph David Abernathy	Sidewalks/Resurfacing	Citywide	Complete street project
5	Bakers Ferry Road	Decorative Street Lights	Local	
6	Beecher Street and Road	Decorative Street Lights	Local	
7	Benjamin E. Mays Road	Decorative Street Lights	Local	
8	Boulder Park Drive	Decorative Street Lights	Local	
9	Brownlee Road	Decorative Street Lights	Local	
10	Burton Road	Decorative Street Lights	Local	
11	Collier Drive	Decorative Street Lights	Local	
12	Fairburn Road	Decorative Street Lights	Local	
13	Hamilton E. Holmes Drive	Decorative Street Lights	Local	
14	Harlan Road	Decorative Street Lights	Local	
15	Larchwood Street	Decorative Street Lights	Local	
16	Linkwood Road	Decorative Street Lights	Local	
17	Lynhurst Drive	Decorative Street Lights	Local	
18	Peyton Road	Decorative Street Lights	Local	
19	Ralph David Abernathy Drive	Decorative Street Lights	Local	
20	Roger Avenue	Decorative Street Lights	Local	
21	South Gordon Road	Decorative Street Lights	Local	
22	Tuckawanna Drive	Decorative Street Lights	Local	
23	Alvarado Terrace	Resurfacing	Local	
24	Ardley Road	Resurfacing	Local	
25	Barfield	Resurfacing	Local	
26	Basil Way	Resurfacing	Local	
27	Benjamin Court	Resurfacing	Local	
28	Bobwhite Road	Resurfacing	Local	
29	Brownlee Place	Resurfacing	Local	
30	Camrose Way	Resurfacing	Local	
31	Cativo Drive (possible patching)	Resurfacing	Local	
32	Cedar Island Drive	Resurfacing	Local	
33	Collier Court	Resurfacing	Local	
34	Derry Avenue	Resurfacing	Local	
35	Dogwood Court	Resurfacing	Local	
36	East Kildare Avenue	Resurfacing	Local	
37	Elmtree Drive	Resurfacing	Local	
38	Emerald Avenue	Resurfacing	Local	
39	Emerald Court	Resurfacing	Local	
40	English Circle	Resurfacing	Local	
41	Flagstone Drive	Resurfacing	Local	
42	Florida Avenue	Resurfacing	Local	
43	Hazelwood Road	Resurfacing	Local	
44	Hope Court	Resurfacing	Local	
45	Howell Terrace	Resurfacing	Local	
46	Kenora Drive	Resurfacing	Local	
47	Larchwood Street	Resurfacing	Local	
48	Laurel Circle	Resurfacing	Local	
49	Linkwood Drive from MLK to Collier Drive	Resurfacing	Local	
50	Lynfield Drive	Resurfacing	Local	
51	Manor Court	Resurfacing	Local	
52	Mays Court	Resurfacing	Local	
53	Mays Crossing	Resurfacing	Local	
54	McKenzie	Resurfacing	Local	
55	Mockingbird Lane	Resurfacing	Local	
56	Oakcliff Road	Resurfacing	Local	
57	Oriele Drive	Resurfacing	Local	
58	Peyton Place from Peyton Road south to end of street (patching)	Resurfacing	Local	
59	Plainsville Court	Resurfacing	Local	
60	Plainsville Way	Resurfacing	Local	
61	Redbud Lane	Resurfacing	Local	
62	Rodney Drive (patching)	Resurfacing	Local	
63	Rutgers Drive	Resurfacing	Local	
64	Santa Monica	Resurfacing	Local	
65	Stokes Avenue	Resurfacing	Local	
66	Valleydale Drive	Resurfacing	Local	
67	Veltre Place	Resurfacing	Local	
68	Veltre Terrace	Resurfacing	Local	
69	Waterford Road	Resurfacing	Local	
70	West Kildare Avenue	Resurfacing	Local	
71	Westwood Avenue	Resurfacing	Local	
72	Willis Mill Road (entrance to bike trail)	Resurfacing	Local	
73	Wisteria Lane	Resurfacing	Local	
74	Lasalle Way	Street Lights	Local	
75	Harlan Road	Other/Sewage	Not Proposed	
76	Annelaine Drive and Bobolink Circle	Resurfacing	Not Proposed	
77	Fielding Lane	Resurfacing	Not Proposed	
78	Flamingo Drive SW	Resurfacing	Not Proposed	
79	Lynn Drive SW	Resurfacing	Not Proposed	



City of Atlanta
Department of Public Works
55 Trinity Avenue, SW, Suite 4700
Atlanta, GA 30303



Council District 10

ID	Projects	Type	Plan	Notes
80	Rebecca Drive SW	Resurfacing	Not Proposed	
81	West End Park Resurfacing	Resurfacing	Not Proposed	
82	Beecher Road	Sidewalks	Not Proposed	
83	Beecher Street and Benjamin E. Mays	Sidewalks	Not Proposed	
84	Benjamin E. Mays and Boulder Park	Sidewalks	Not Proposed	
85	South Gordon Street	Sidewalks/Resurfacing	Not Proposed	Street lights on local project list
86	Adamsville Green and MLK Jr. Drive	Signage/Sidewalks	Not Proposed	
87	Adamsville	Signal Upgrade/Signage	Not Proposed	
88	Fairburn Road and Delmar Street	Signal Upgrade/Signage	Not Proposed	
89	Larchwood Street SW	Total street assessment	Not Proposed	

	Projects currently not on the citywide or local project list
	Projects currently on the citywide or local project list



City of Atlanta
Department of Public Works
55 Trinity Avenue, SW, Suite 4700
Atlanta, GA 30303



Council District 11

ID	Projects	Type	Plan	Notes
1	Beecher Street (Donnelly Avenue to Ferris Street)	Resurfacing	Citywide	
2	Campbellton Road	Signal Upgrade/Sidewalks/ Street Lights	Citywide	Signal upgrades
3	Cascade Road	Sidewalks/Resurfacing	Citywide	Complete street
4	Continental Colony Elementary School	School Zone Flashers	Citywide	
5	Fickett Elementary School	School Zone Flashers	Citywide	
6	Greenbriar Mall	Sidewalks / Traffic Flow	Citywide	Traffic signal at Campbellton Road and Greenbriar Parkway
7	Greenbriar Parkway (Campbellton Road to Barge Road)	Resurfacing	Citywide	
8	North Camp Creek Parkway (Stone Rd to Stone - Hogan Rd Connector)	Resurfacing	Citywide	
9	Stone Hogan Connector (Stone Road to City Limits)	Resurfacing	Citywide	
10	Blanton Avenue	Roadway Construction	Local	
11	Carolyn Street	Roadway Construction	Local	
12	Ewing Street	Roadway Construction	Local	
13	Roswell Street	Roadway Construction	Local	
14	Hampshire Walk	Resurfacing	Local	
15	Hamstead Way	Resurfacing	Local	
16	Landings South Drive	Resurfacing	Local	
17	Liverpool Way	Resurfacing	Local	
18	Portsmouth Way	Resurfacing	Local	
19	Adams Park Recreation Center	Parks/Rec Center Upgrade	Not Proposed	
20	Barge Road	Sidewalks/Resurfacing	Not Proposed	
21	Beecher Road	Sidewalks	Not Proposed	Beecher Street on the list
22	Beecher Street and Benjamin E. Mays	Sidewalks	Not Proposed	
23	Ben Hill Recreation Center	Parks/Rec Center Upgrade	Not Proposed	
24	Benjamin E. Mays and Boulder Park	Sidewalks	Not Proposed	
25	Campbellton Road (County Line Road to Fairburn Road)	Sidewalks	Not Proposed	
26	County Line Road and Niskey Lake Road SW	Pot Holes	Not Proposed	
27	County Line Road SW	Signal Upgrade/Sidewalks	Not Proposed	
28	County Line Road SW (Campbellton to Niskey Lake)	Sidewalks	Not Proposed	
29	Fairburn Road and Campbellton Road	Sidewalks/Signal Upgrade/Resurfacing	Not Proposed	Complete street does not go to Campbellton Road
30	Fairburn Road and Delmar Street	Signal Upgrade/Signage	Not Proposed	
31	Fire Station 31	Fire Station	Not Proposed	
32	Herring Road	Sidewalks	Not Proposed	
33	Hillside Baptist	Sidewalks/Unpaved Road	Not Proposed	
34	Ingledeale Drive SW	Other / Drainage Pipe	Not Proposed	
35	King Arthur Road	Other / Sewage	Not Proposed	
36	King's Forrest Community (Melvin and Fairburn)	Resurfacing	Not Proposed	
37	Niskey Lake (Campbellton and Butner)	Sidewalks	Not Proposed	School zone flasher
38	Wilson James Road SW	Unpaved Road High Priority	Not Proposed	

Projects currently not on the citywide or local project list
Projects currently on the citywide or local project list



City of Atlanta
Department of Public Works
55 Trinity Avenue, SW, Suite 4700
Atlanta, GA 30303



Council District 12

ID	Projects	Type	Plan	Notes
1	Avon Avenue	Resurfacing/Sidewalks	Citywide	
2	Cleveland Avenue	Resurfacing	Citywide	
3	Cleveland Avenue at I-85 Underpass	Sidewalks/Drainage	Citywide	No drainage
4	Dill Ave SW 30310	Resurfacing	Citywide	From Murphy Avenue to Metropolitan Parkway
5	Dill Avenue	Unpaved Road	Citywide	
6	Dill Avenue (Murphy Avenue to Metropolitan Parkway)	Resurfacing	Citywide	
7	Heritage Academy	School Zone Flashers	Citywide	
8	Lakewood Avenue	Sidewalks	Citywide	
9	Lakewood Avenue (Langford Parkway to Jonesboro Road)	Resurfacing	Citywide	
10	Lakewood Way (Pryor Road to Lakewood Avenue)	Resurfacing	Citywide	
11	Macon Drive (Cleveland Avenue to Lakewood Avenue)	Resurfacing	Citywide	
12	Murphy	Signal Upgrade/Sidewalks/Other	Citywide	Resurfacing segment of Murphy Ave, no signal upgrade noted
13	Murphy Avenue (Glenn Street to Dill Avenue)	Resurfacing	Citywide	
14	Old Hapeville Road (Macon Drive to Cleveland Avenue)	Resurfacing	Citywide	
15	Ralph David Abernathy	Sidewalks/Resurfacing	Citywide	Complete street project
16	Ruby Harper Boulevard (Macedonia and Browns Mill Road Intersection)	Resurfacing/Signaling	Citywide	Browns Mill to City limit
17	University Avenue	Sidewalks/Resurfacing	Citywide	Complete street project
18	University Avenue to 175	Sidewalk	Citywide	Complete street project
19	University Avenue to Beltline Trail Westside	Sidewalks/Resurfacing	Citywide	Complete street project
20	3rd Street	Roadway Construction	Local	
21	Beatie Avenue	Roadway Construction	Local	
22	Cleveland Circle	Roadway Construction	Local	
23	Harden Road	Roadway Construction	Local	
24	Sparta Street	Roadway Construction	Local	
25	Terrace View Circle	Roadway Construction	Local	
26	Tibbs Road	Roadway Construction	Local	
27	3rd Avenue SW	Sidewalks	Not Proposed	
28	Aiken and Upshaw Street	Resurfacing	Not Proposed	
29	Allen Avenue	Sidewalks	Not Proposed	
30	Ashwood Avenue (Pryor Road to Interstate)	Sidewalks	Not Proposed	
31	Belgarde Place SE 30354	Resurfacing	Not Proposed	
32	Bonnie Lane SE	Resurfacing	Not Proposed	
33	Bridge on Springdale Road (near 2611 Springdale Road)	Other	Not Proposed	
34	Brookline Street	Sidewalks	Not Proposed	
35	Campbellton Road (1830 to 1721)	Sidewalks	Not Proposed	
36	Emma McMillan Park	Erosion	Not Proposed	
37	Fire Station 20	Fire Station	Not Proposed	
38	Garden Park at 1479 Athens Avenue	Erosion	Not Proposed	
39	Gideon Elementary School	Sidewalks/Signal Upgrade/Resurfacing/School Zone Flashers	Not Proposed	
40	Glenrose Cir SW 30354	Resurfacing	Not Proposed	
41	Glenwood Drive and Springdale Road	Sidewalks	Not Proposed	
42	Grand Avenue SW	Sidewalks	Not Proposed	
43	Hipp Street and Joyland	Sidewalks	Not Proposed	
44	Jonesboro Road and Macedonia Road	Sidewalks/Signal Upgrade/Resurfacing	Not Proposed	
45	Langford Park	Parks/Rec Center Upgrade	Not Proposed	
46	Lee Street	Sidewalks/Signal Upgrade/Resurfacing	Not Proposed	Signal upgrade at White Oak Avenue
47	Metropolitan and Perkerson	Flooding	Not Proposed	
48	Metropolitan and Whitehall	Flooding	Not Proposed	
49	Metropolitan Parkway	Resurfacing	Not Proposed	
50	Metropolitan Parkway (Dill Avenue to Northside Drive)	Resurfacing	Not Proposed	Resurfacing on Dill Av from Murphy Avenue to Metropolitan Parkway
51	Oak Drive SE 30315	Resurfacing	Not Proposed	
52	Perkerson and Sylvan Road	Sidewalks	Not Proposed	
53	Perkerson Park	Parks/Rec Center Upgrade	Not Proposed	
54	Southwest Atlanta Grass Cutting and Trash Removal	Other	Not Proposed	
55	Sylvan Road (Deckner to Murphy)	Resurfacing	Not Proposed	
56	Sylvan Road SW 30310	Resurfacing	Not Proposed	
57	Villages at Oakshire (Oakshire Way, Ardwick Court, Litherland Court, Little Hampton Court)	Resurfacing	Not Proposed	
58	Ward Drive SW 30354	Resurfacing	Not Proposed	
59	Waters Road SE 30354	Resurfacing	Not Proposed	
60	Waynes Court SE 30354	Resurfacing	Not Proposed	
61	Whitehall	Resurfacing	Not Proposed	

Projects currently not on the citywide or local project list

Projects currently on the citywide or local project list