

Tableau Presentation

Prateetya Bajracharya

Connections Add

201801-citibike-tripdata
Text file

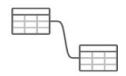
Files 🔍

☐ Use Data Interpreter
Data Interpreter might be able to clean your Text file workbook.

- 201801-citibike-tripdata.csv
- 201802-citibike-tripdata.csv
- 201803-citibike-tripdata.csv
- 201804-citibike-tripdata.csv
- 201805-citibike-tripdata.csv
- 201806-citibike-tripdata.csv
- 201807-citibike-tripdata.csv
- 201808-citibike-tripdata.csv
- 201809-citibike-tripdata.csv
- 201810-citibike-tripdata.csv
- 201811-citibike-tripdata.csv
- 201812-citibike-tripdata.csv

New Union

201801-citibike-tripdata.csv



Need more data?

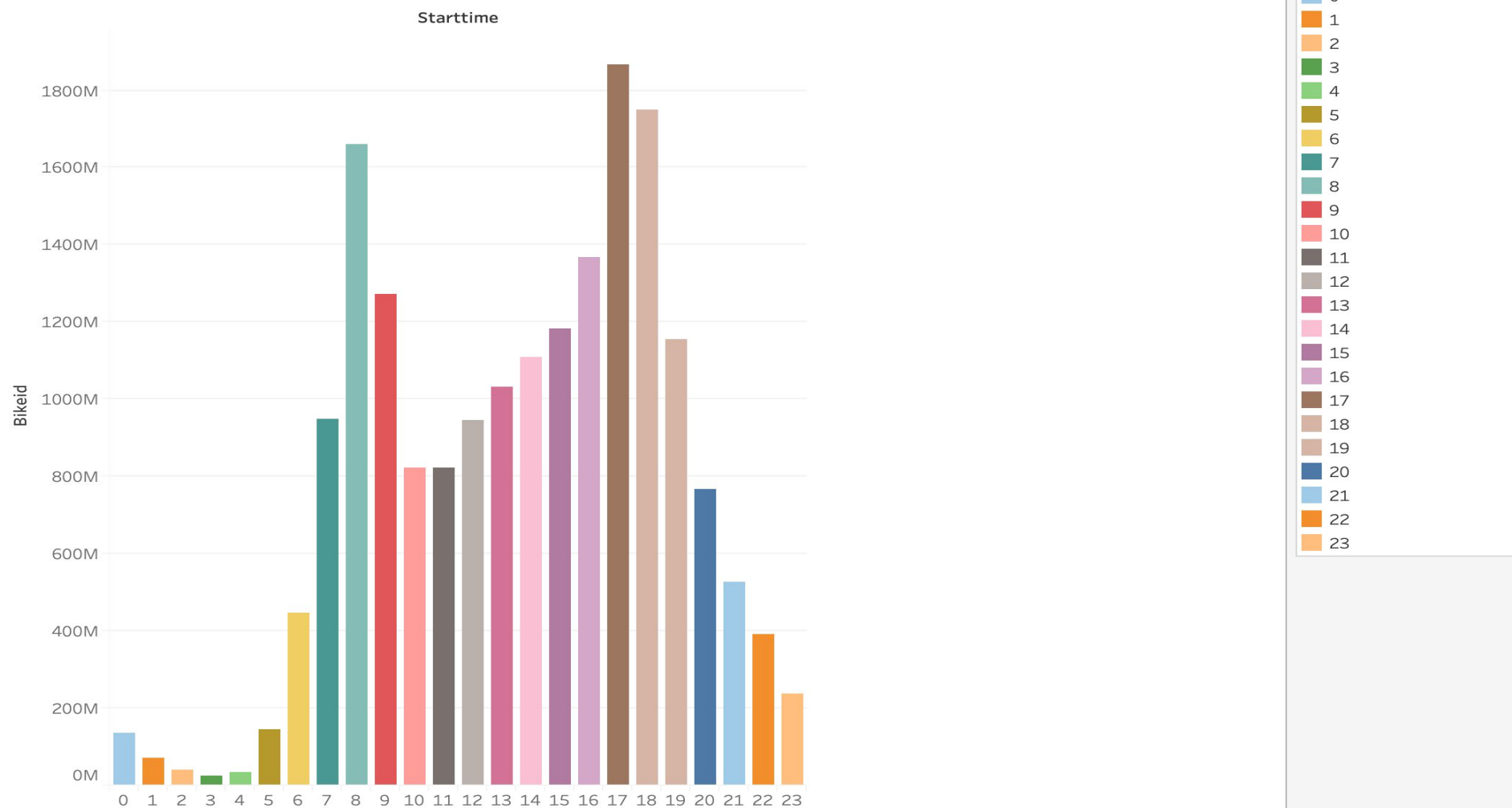
Drag tables here to relate them. [Learn more](#)

Sort fields Data source order

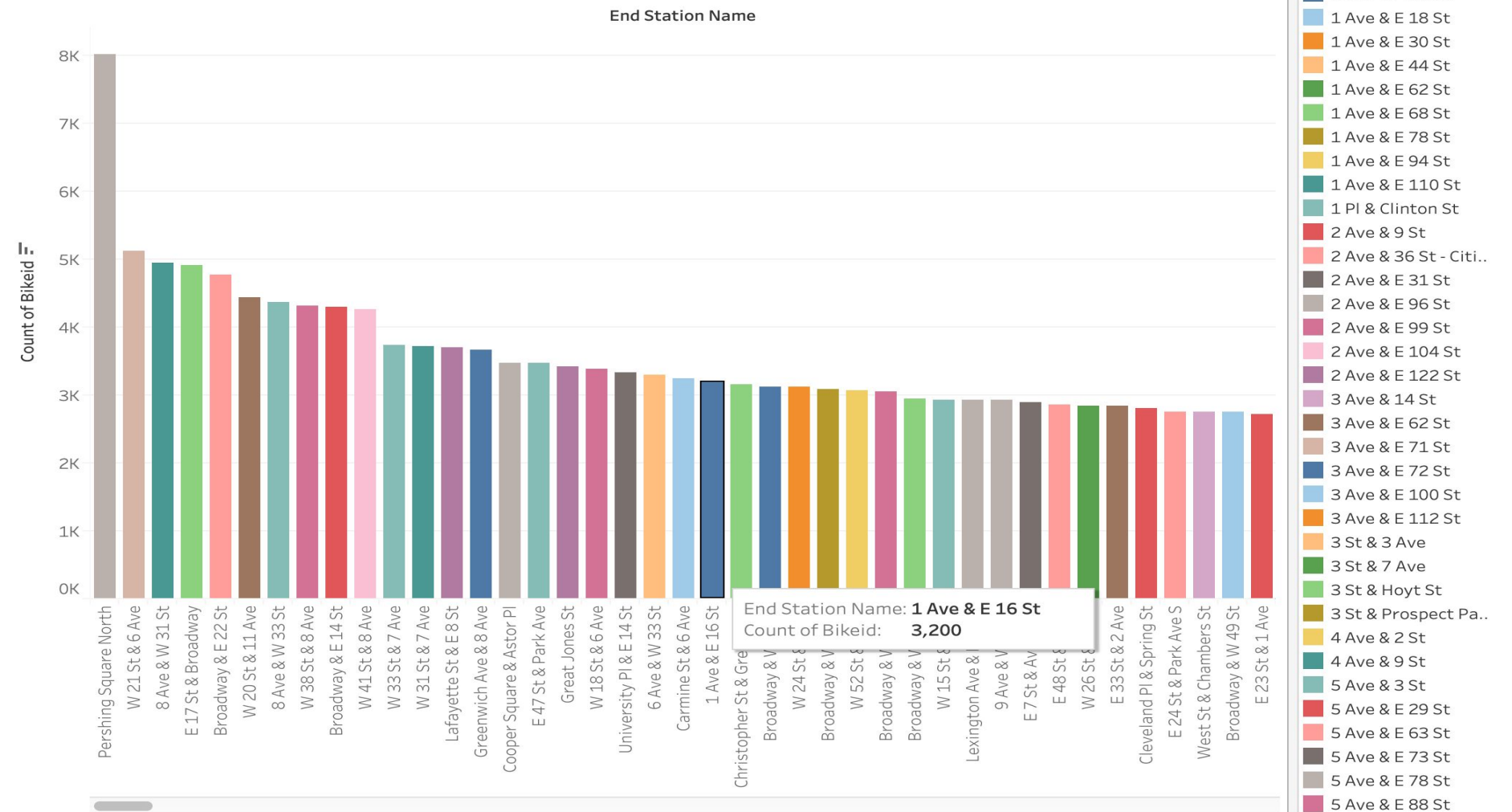
☐ Show aliases ☐ Show hidden fields 1,000 rows

# 201801-citibike-tripdata.csv Tripduration	# 201801-citibike-tripdata.csv Starttime	# 201801-citibike-tripdata.csv Stoptime	# 201801-citibike-tripdata.csv Start Station Id	Abc 201801-citibike-tripdata.csv Start Station Name	# 201801-citibike-tripdata.csv Start Station Latit...	# 201801-citibike-tripdata.csv Start Station Long...	# 201801-citibike-tripdata.csv End Station Id	Abc 201801-citibike-tripdata.csv End Station Name
574	1/24/2018 7:31:33 PM	1/24/2018 7:41:08 PM	265	Stanton St & Chrysti...	40.72229346	-73.9914754	483	E 12 St
141	1/24/2018 7:46:32 PM	1/24/2018 7:48:54 PM	265	Stanton St & Chrysti...	40.72229346	-73.9914754	531	Forsyth St
1,365	1/24/2018 7:54:55 PM	1/24/2018 8:17:40 PM	265	Stanton St & Chrysti...	40.72229346	-73.9914754	3,342	Pioneer Pl
1,644	1/24/2018 8:10:08 PM	1/24/2018 8:37:32 PM	265	Stanton St & Chrysti...	40.72229346	-73.9914754	3,069	Lorimer St
291	1/24/2018 8:23:42 PM	1/24/2018 8:28:34 PM	265	Stanton St & Chrysti...	40.72229346	-73.9914754	3,435	Grand St
227	1/24/2018 8:35:25 PM	1/24/2018 8:39:13 PM	265	Stanton St & Chrysti...	40.72229346	-73.9914754	3,656	E 2 St
489	1/24/2018 9:14:33 PM	1/24/2018 9:22:43 PM	265	Stanton St & Chrysti...	40.72229346	-73.9914754	387	Centre St
476	1/24/2018 9:35:38 PM	1/24/2018 9:43:35 PM	265	Stanton St & Chrysti...	40.72229346	-73.9914754	393	E 5 St
860	1/24/2018 9:57:57 PM	1/24/2018 10:12:18 ...	265	Stanton St & Chrysti...	40.72229346	-73.9914754	351	Front St
471	1/24/2018 10:31:42 ...	1/24/2018 10:39:34 ...	265	Stanton St & Chrysti...	40.72229346	-73.9914754	295	Pike St
402	1/24/2018 10:43:33 ...	1/24/2018 10:50:16 ...	265	Stanton St & Chrysti...	40.72229346	-73.9914754	296	Division St
333	1/24/2018 11:38:41 ...	1/24/2018 11:44:15 ...	265	Stanton St & Chrysti...	40.72229346	-73.9914754	504	1 Ave
317	1/25/2018 12:27:36 ...	1/25/2018 12:32:53 ...	265	Stanton St & Chrysti...	40.72229346	-73.9914754	400	Pitt St

Peak times of bike



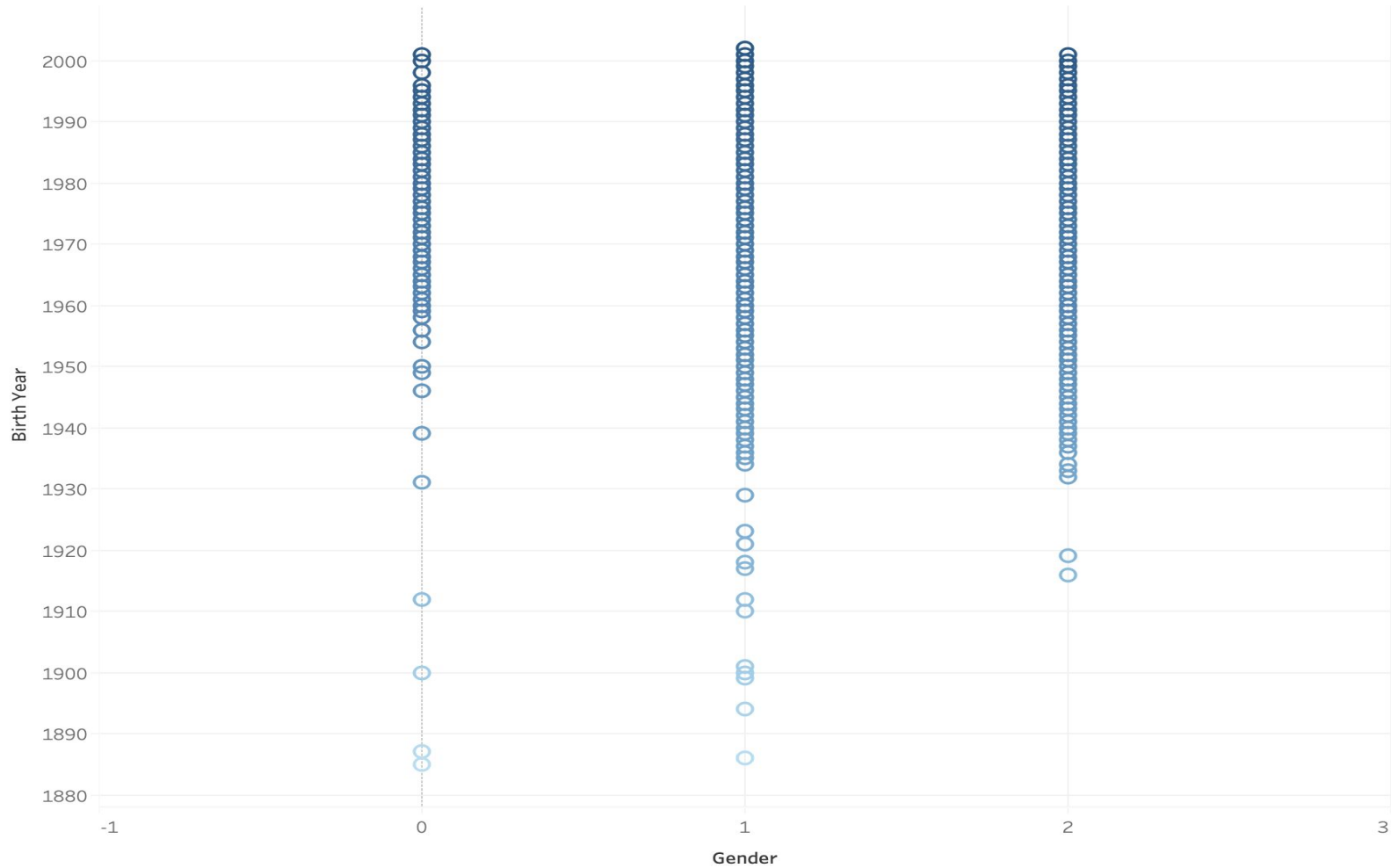
Top End Station Names



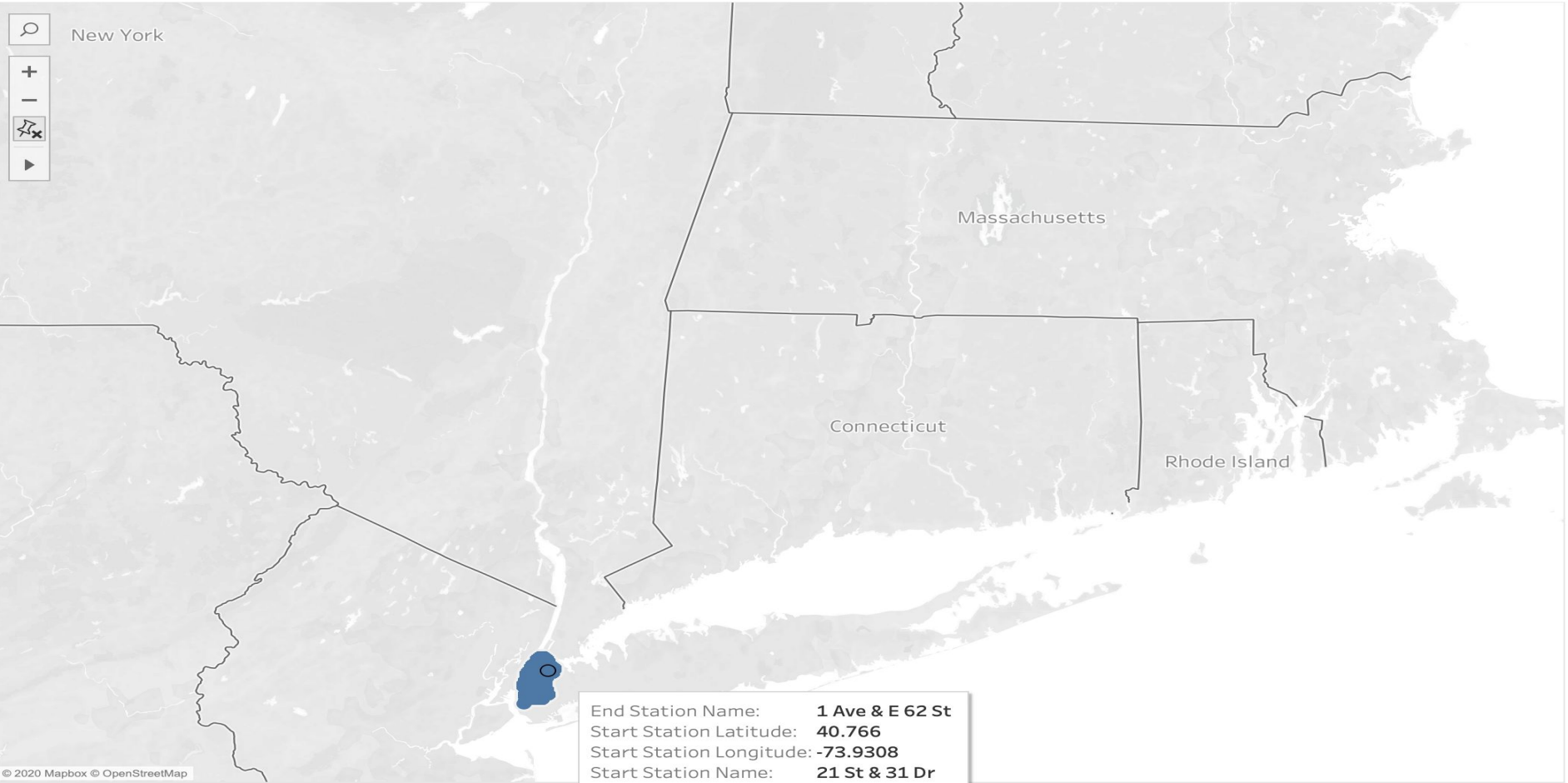
Birth Year



Birth year vs Gender



Map



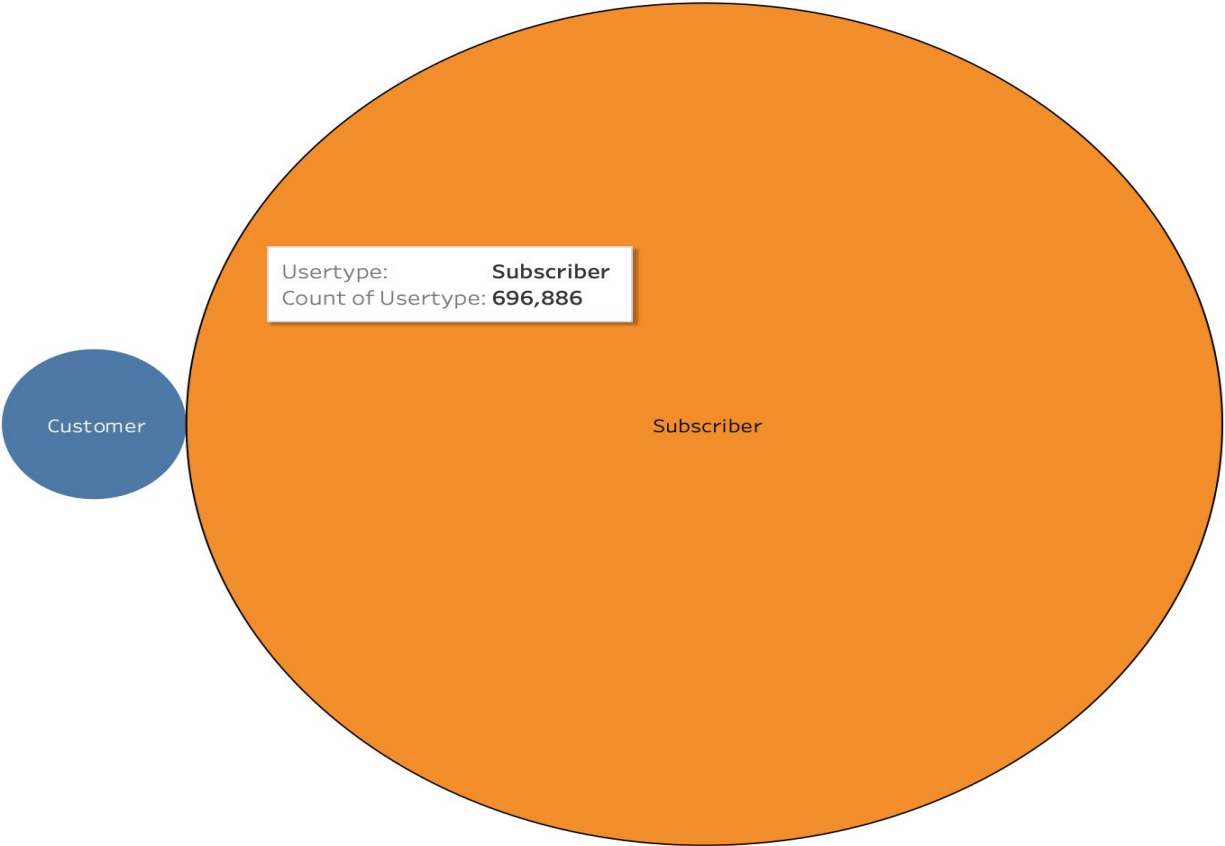
End Station Name:	1 Ave & E 62 St
Start Station Latitude:	40.766
Start Station Longitude:	-73.9308
Start Station Name:	21 St & 31 Dr
Bikeid:	33,211
Tripduration:	1,393

UserTypes

Usertype

Customer

Subscriber



2 Graphs

