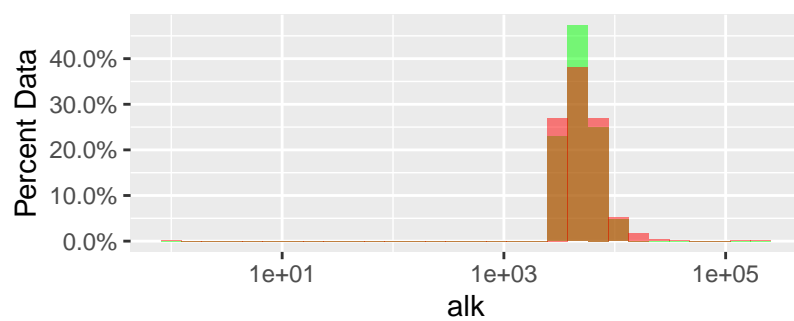
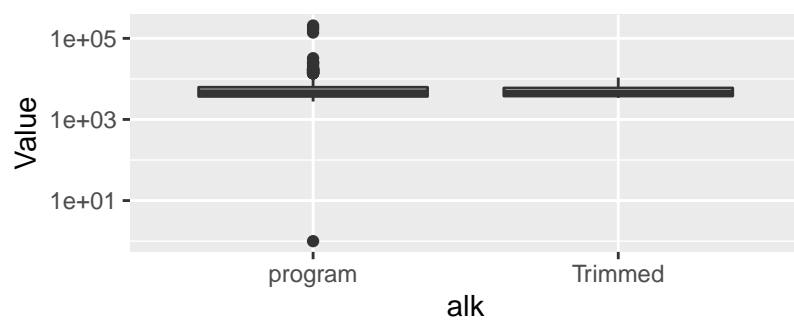


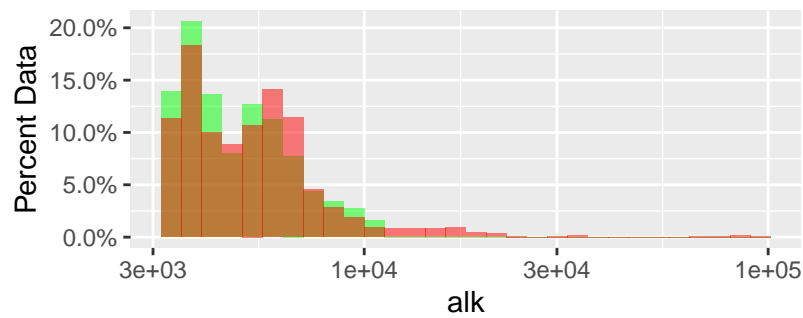
EPA\_NLA2012



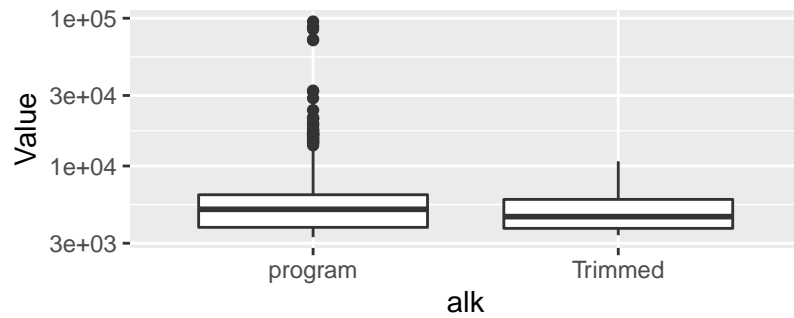
EPA\_NLA2012



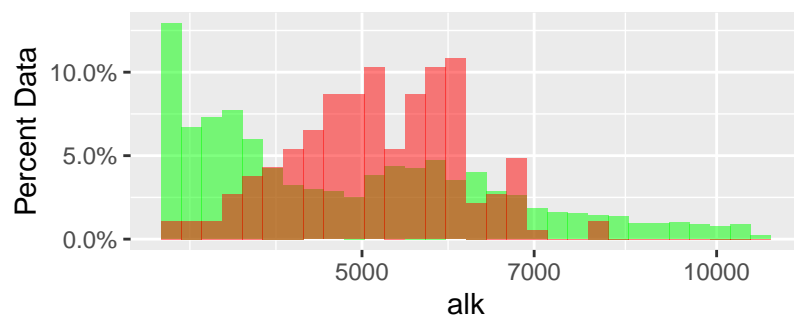
EPA\_NLA2007



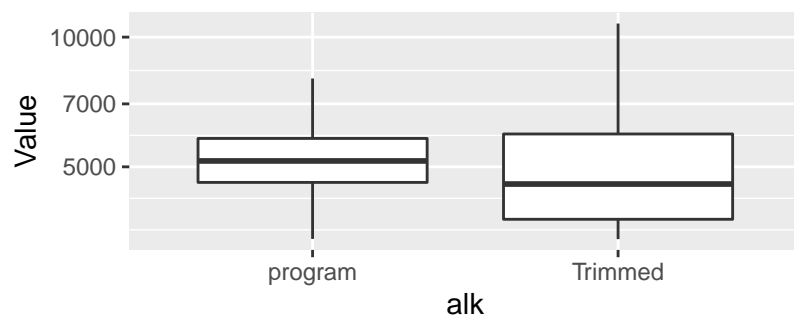
EPA\_NLA2007



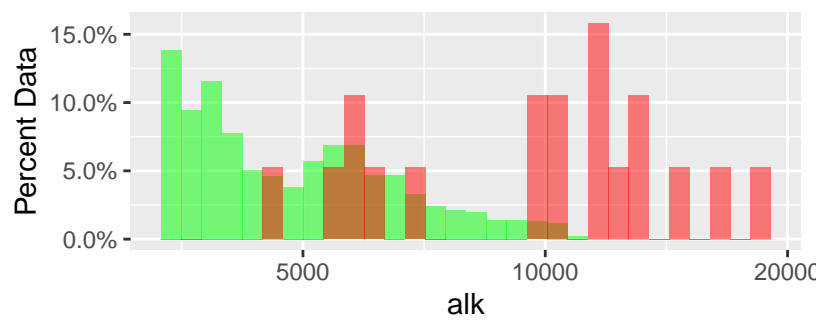
OH\_USGS



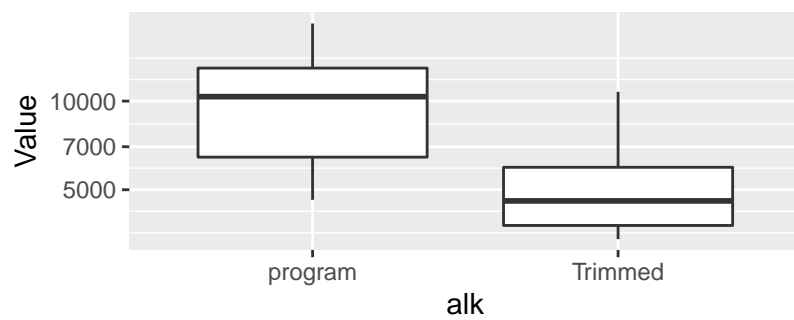
OH\_USGS



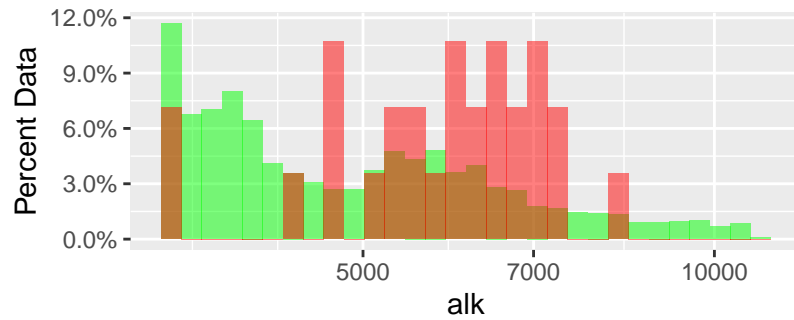
SD\_USGS



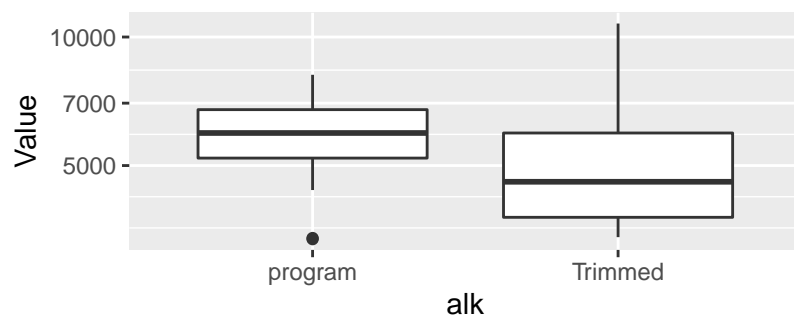
SD\_USGS



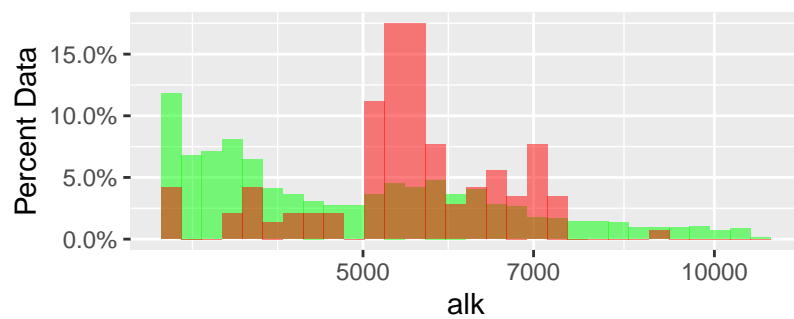
IL\_USGS



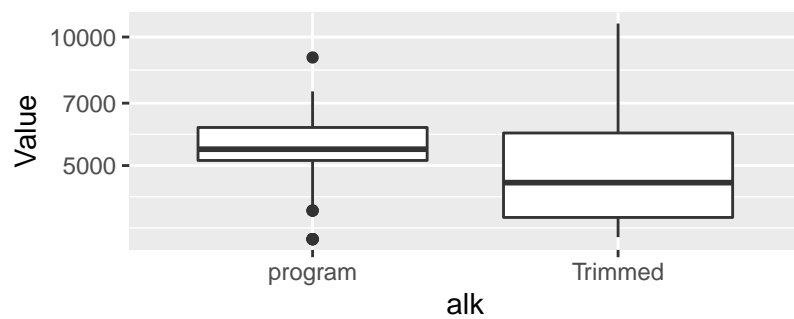
IL\_USGS



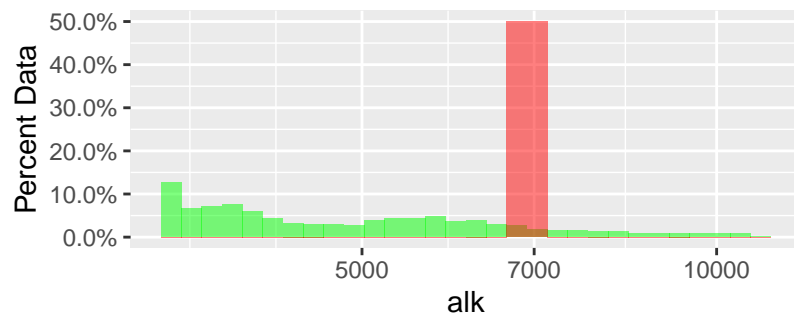
KS\_USGS



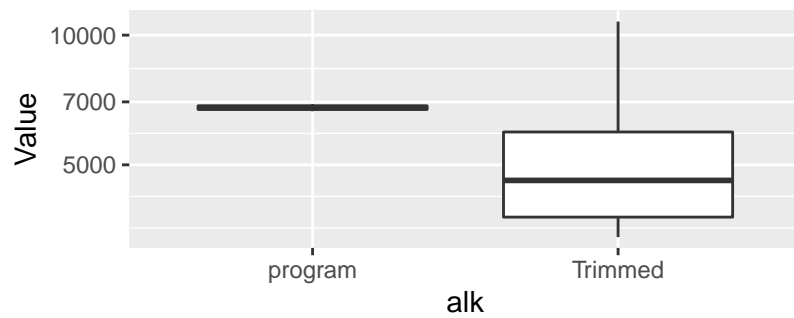
KS\_USGS



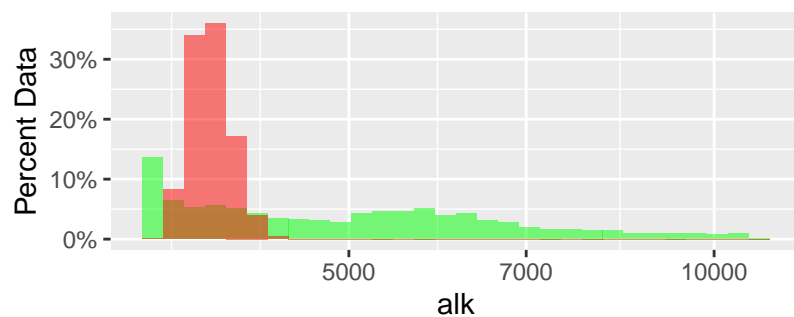
IA\_USGS



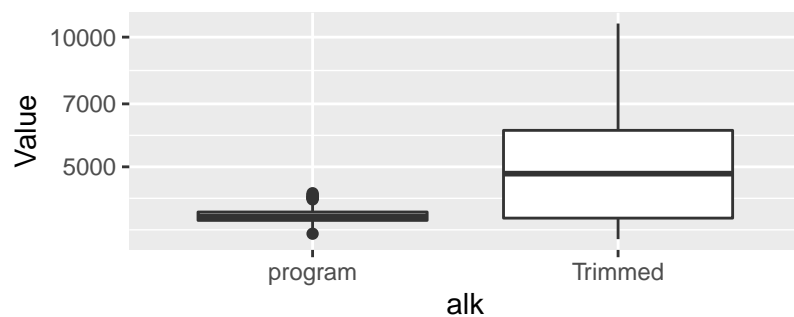
IA\_USGS



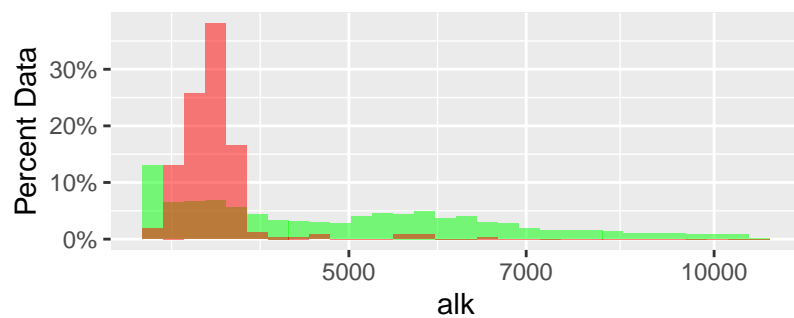
NC\_USGS



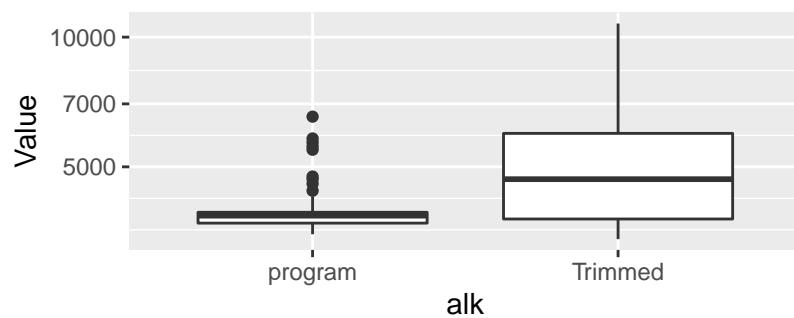
NC\_USGS



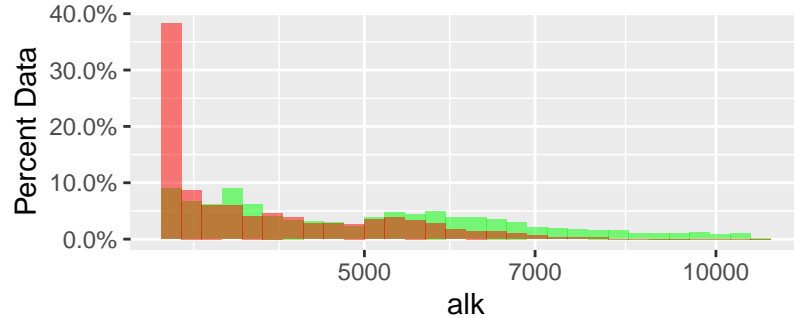
GA\_USGS



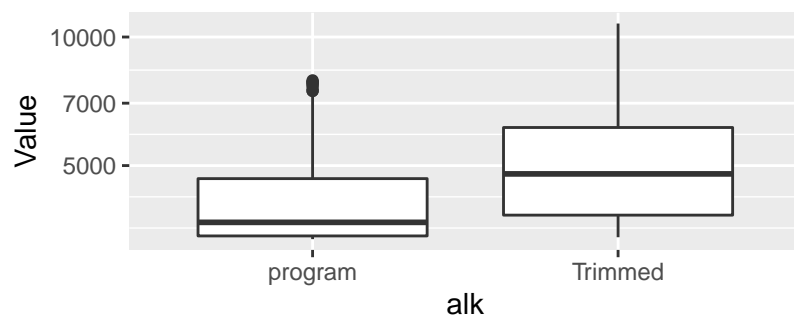
GA\_USGS



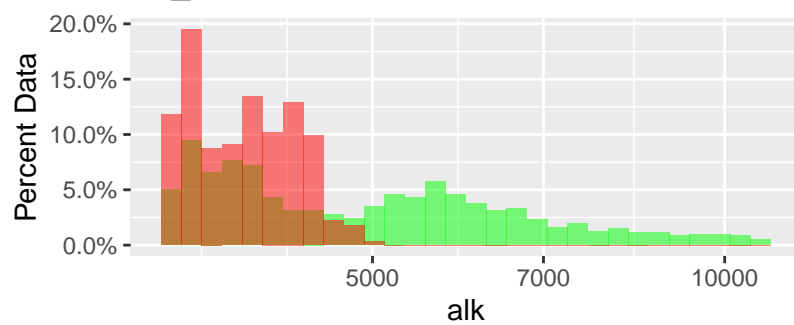
FL\_DEP\_FWMP



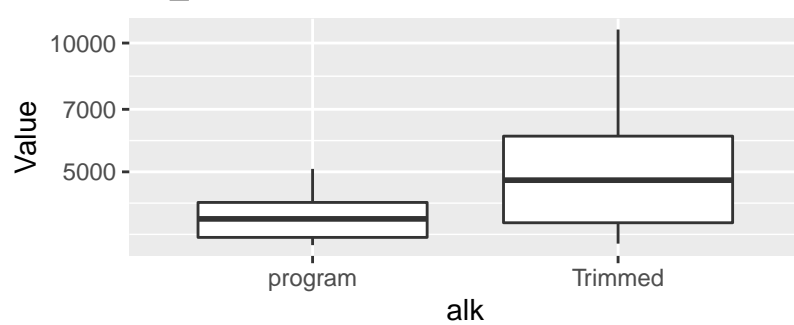
FL\_DEP\_FWMP



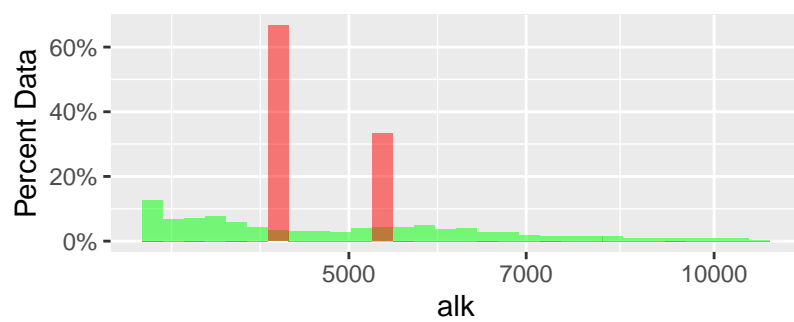
FL\_Seminole



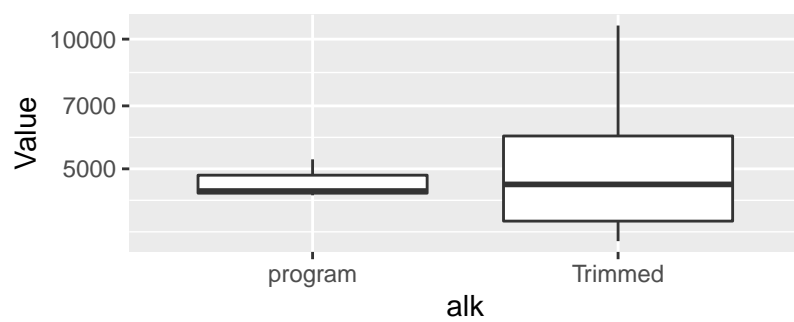
FL\_Seminole



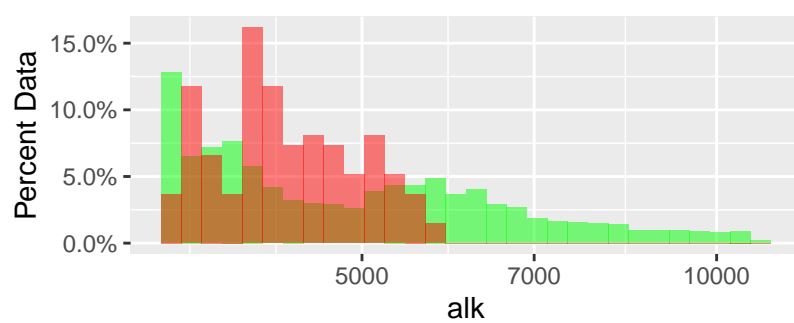
TN\_USGS



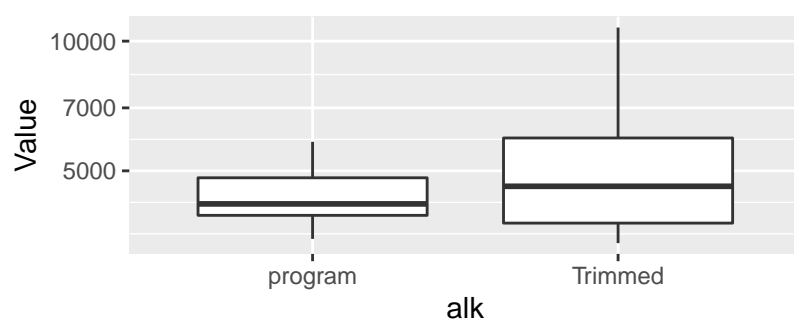
TN\_USGS



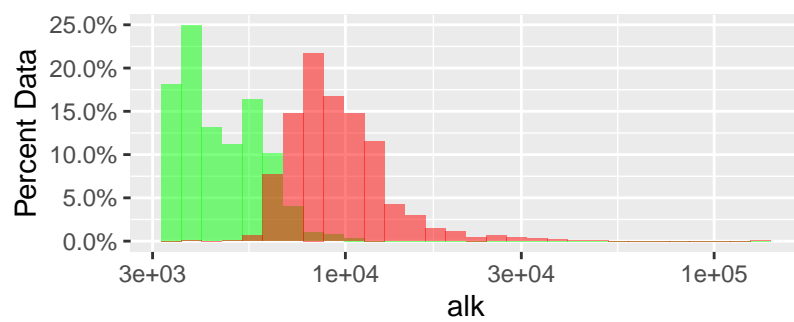
LA\_USGS



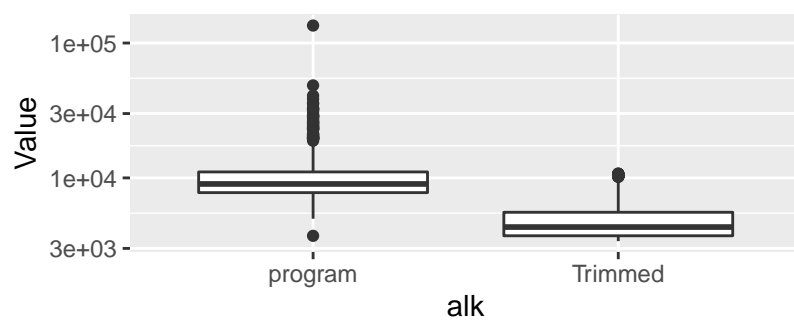
LA\_USGS



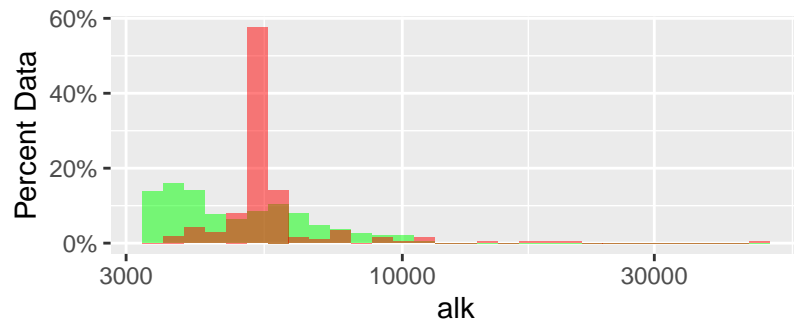
ND\_USGS



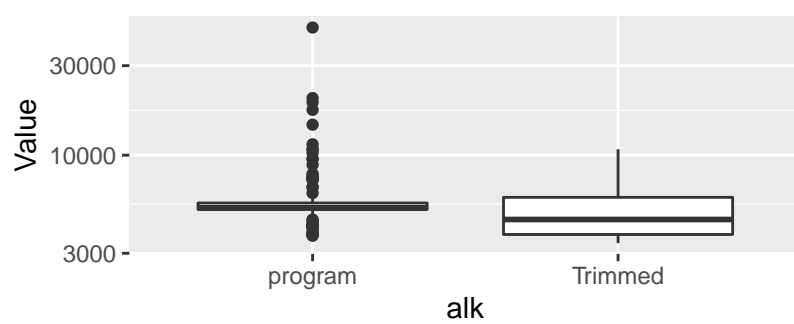
ND\_USGS



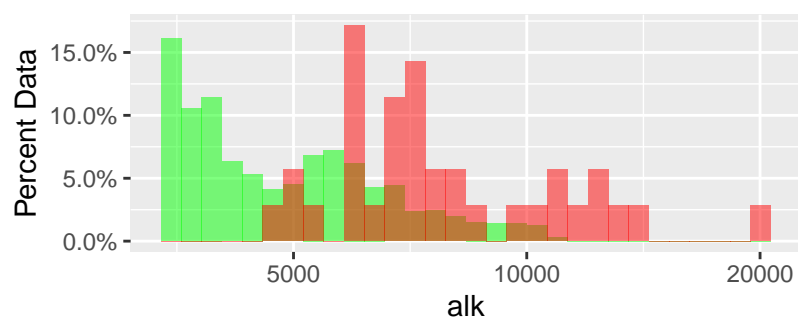
MT\_USGS



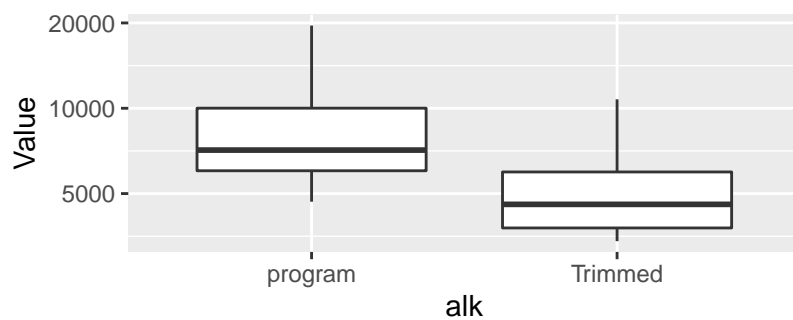
MT\_USGS



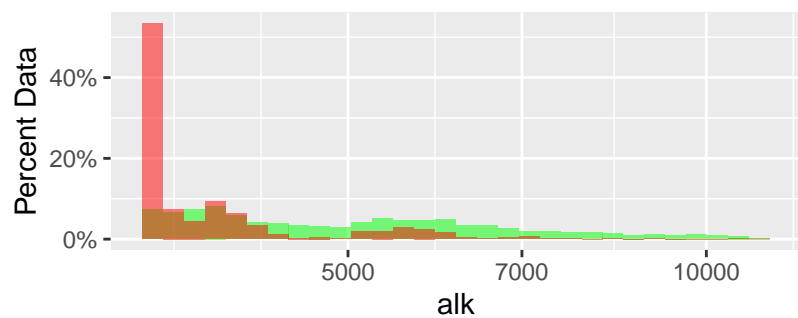
WY\_USGS



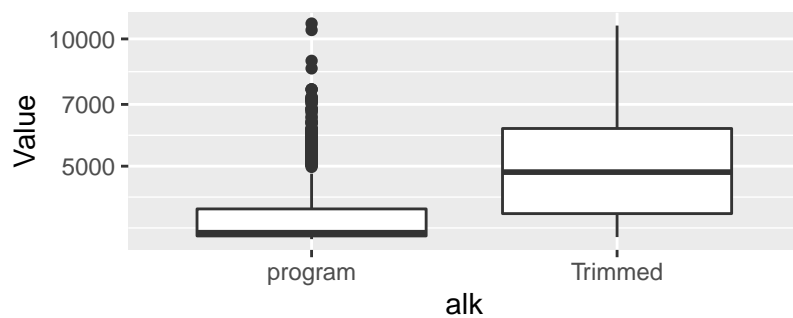
WY\_USGS



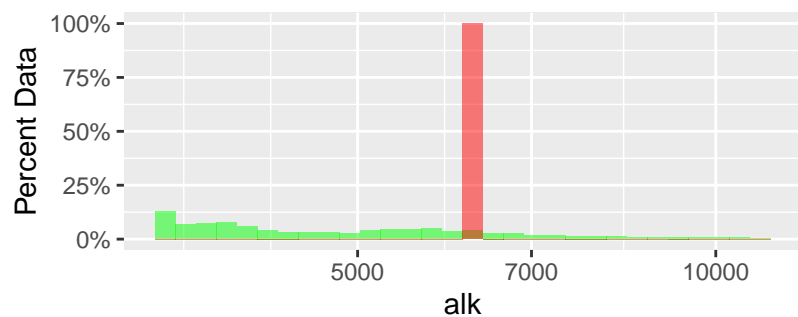
CO\_USGS



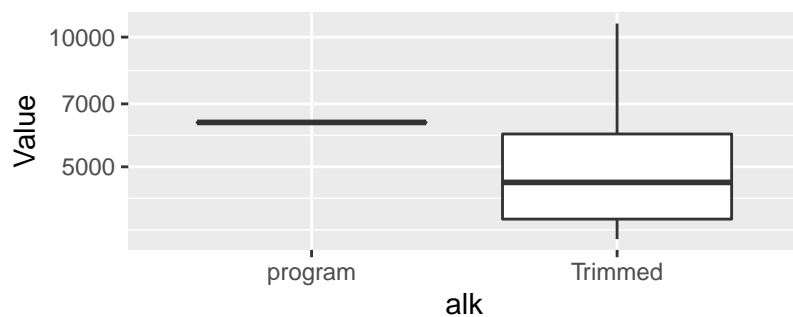
CO\_USGS



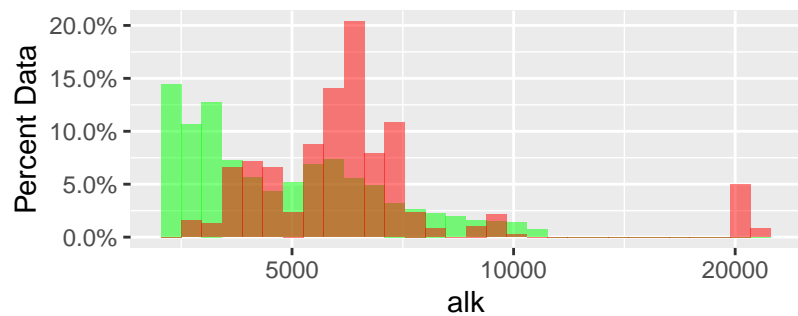
NE\_USGS



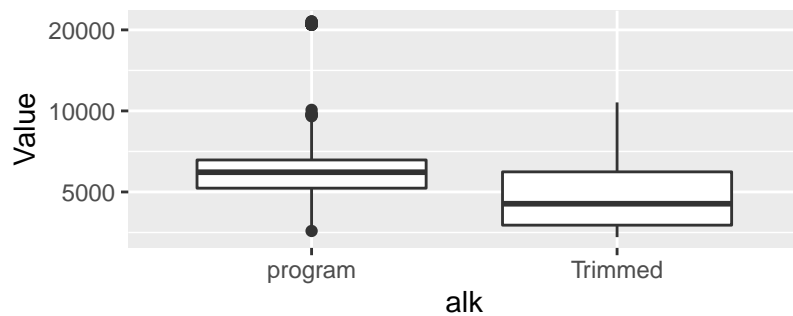
NE\_USGS



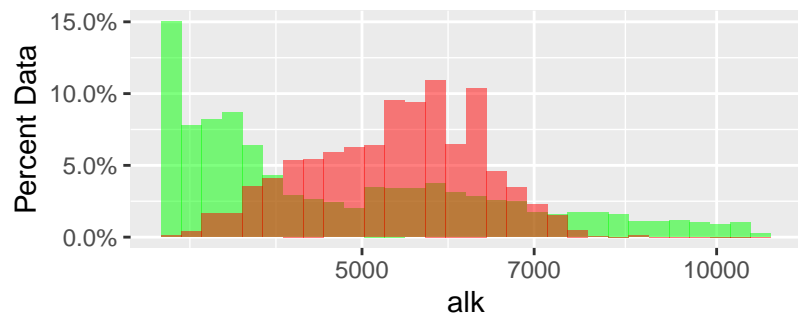
OK\_USGS



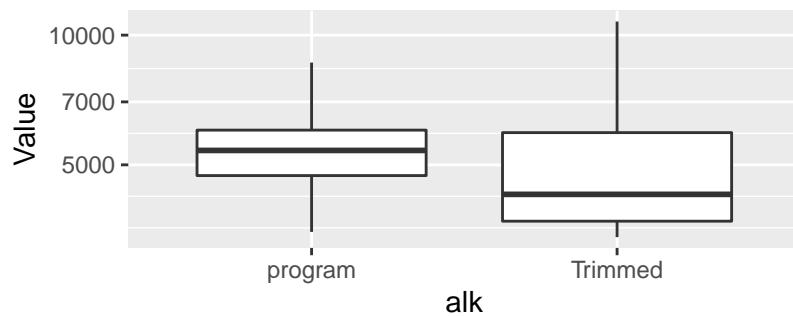
OK\_USGS



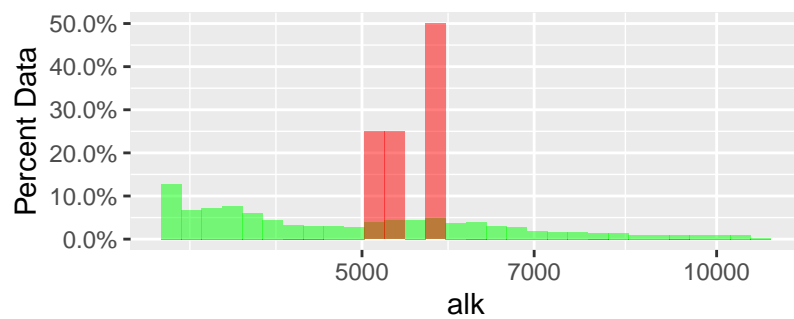
TX\_USGS



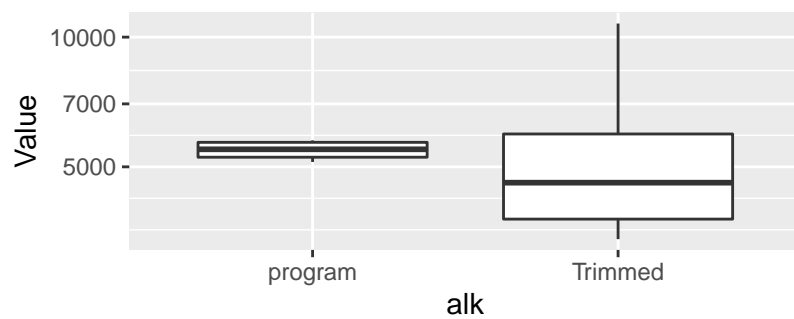
TX\_USGS



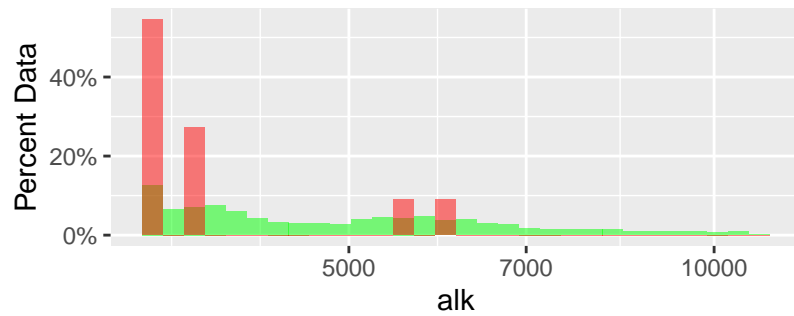
NM\_USGS



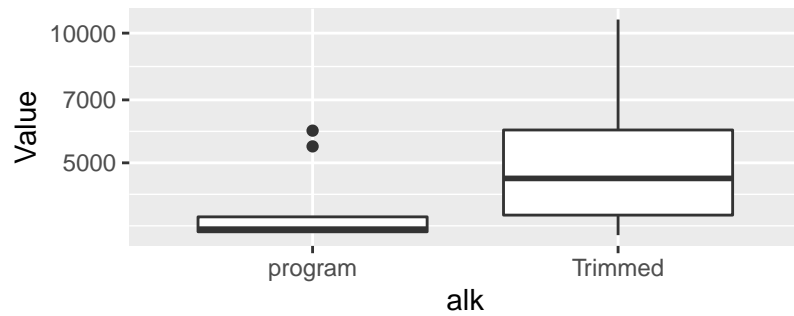
NM\_USGS



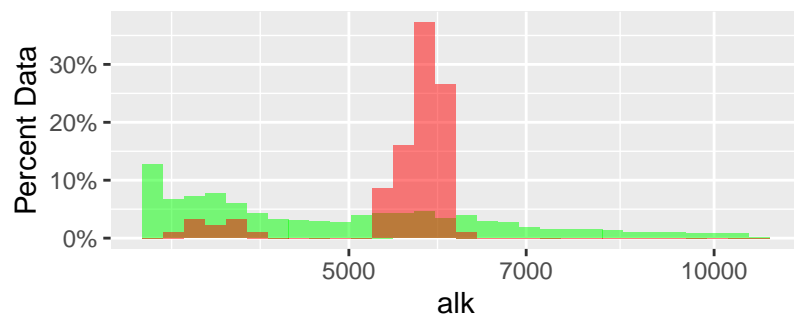
UT\_USGS



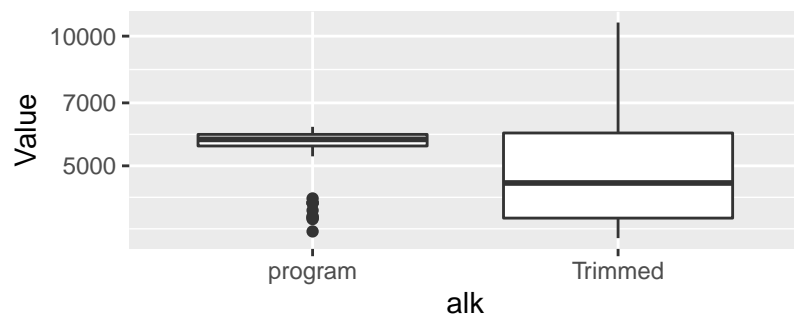
UT\_USGS



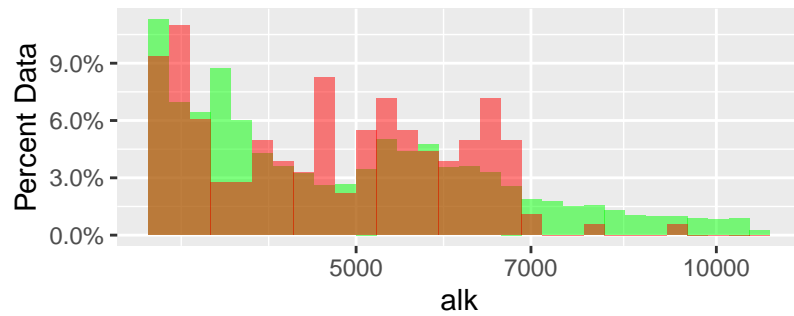
NV\_USGS



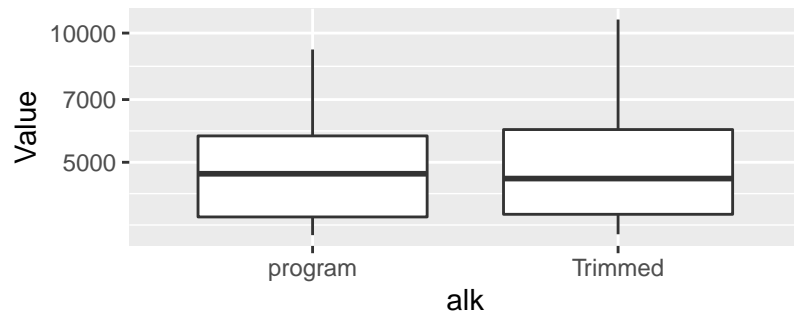
NV\_USGS



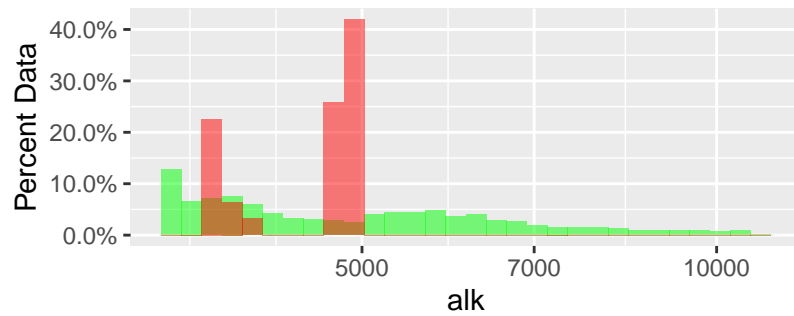
CA\_USGS



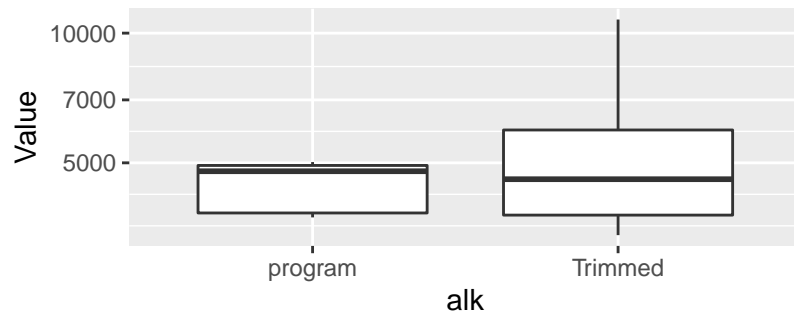
CA\_USGS



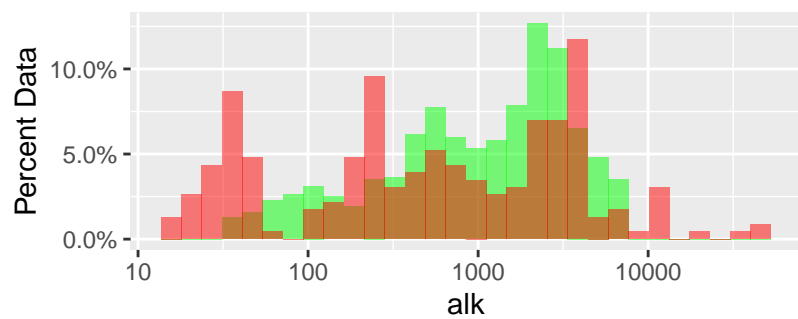
ID\_USGS



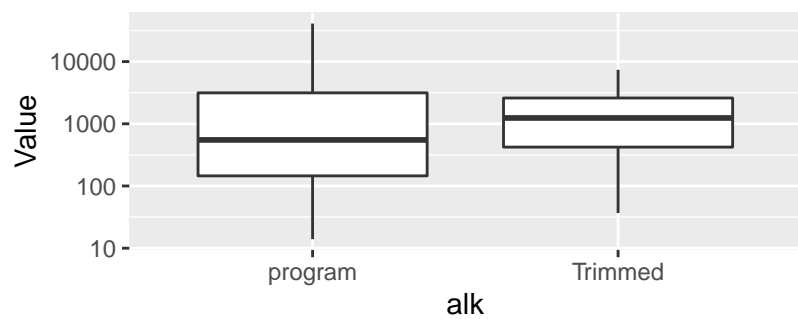
ID\_USGS



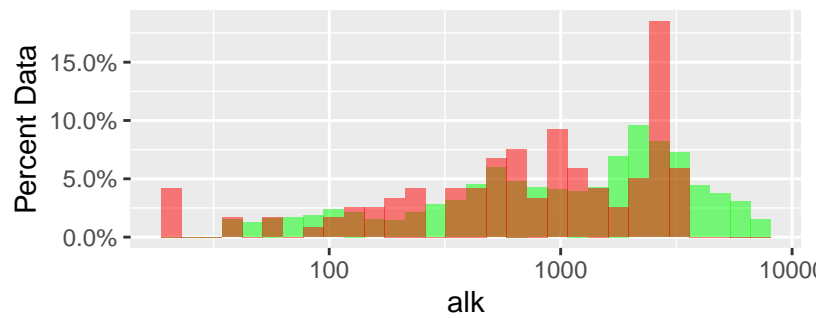
WA\_USGS



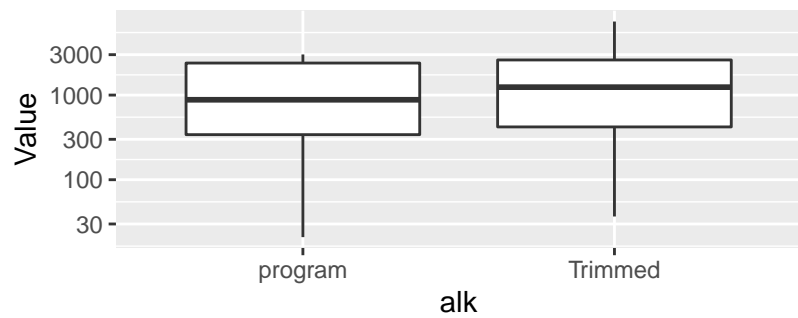
WA\_USGS



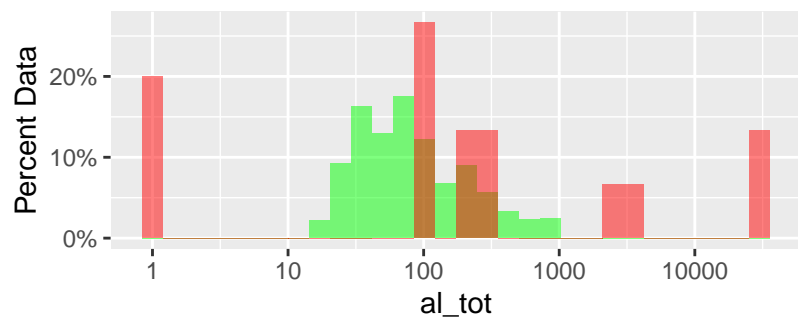
OR\_USGS



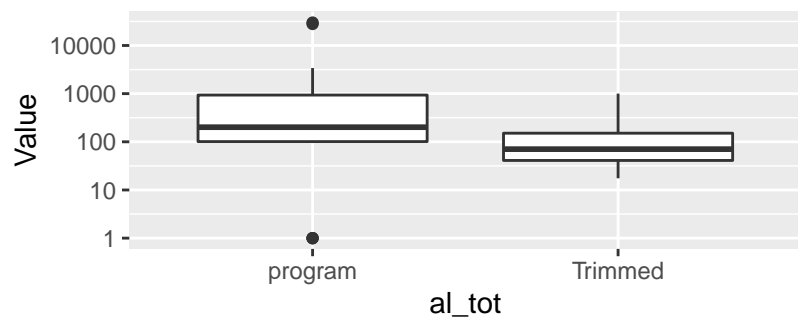
OR\_USGS



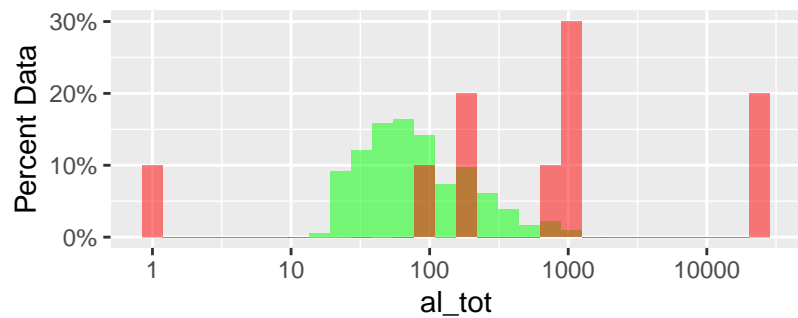
IL\_USGS



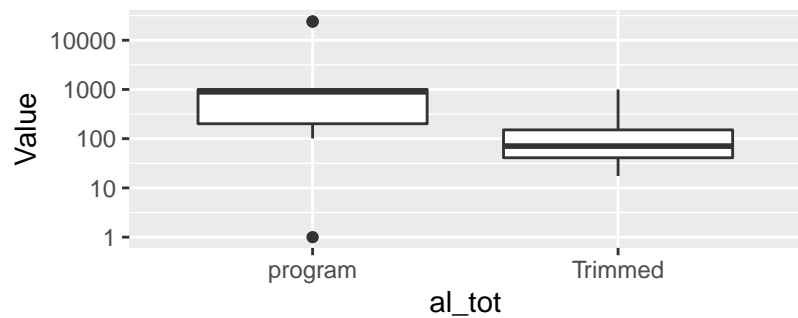
IL\_USGS



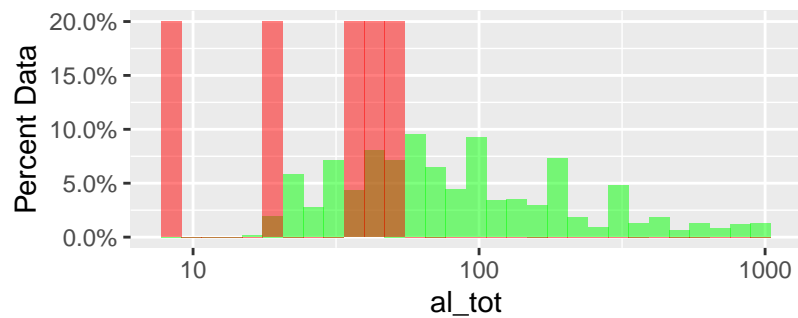
KS\_USGS



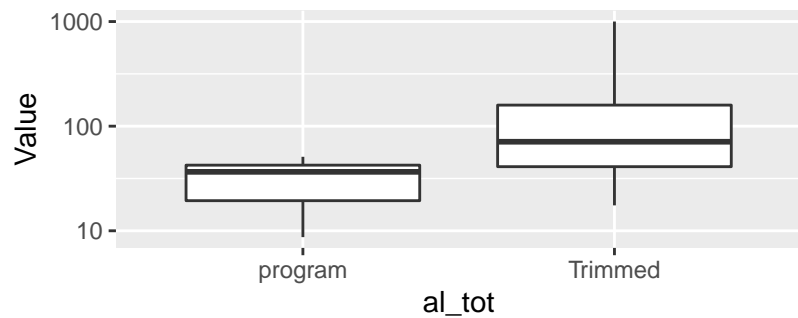
KS\_USGS



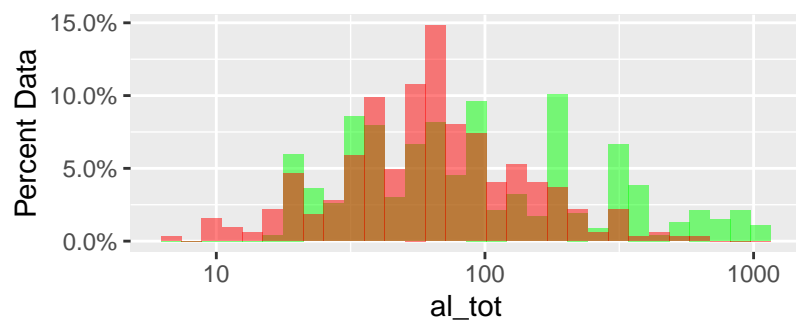
SD\_USGS



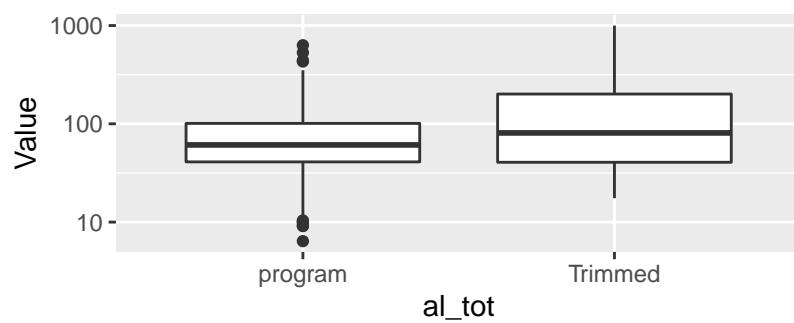
SD\_USGS



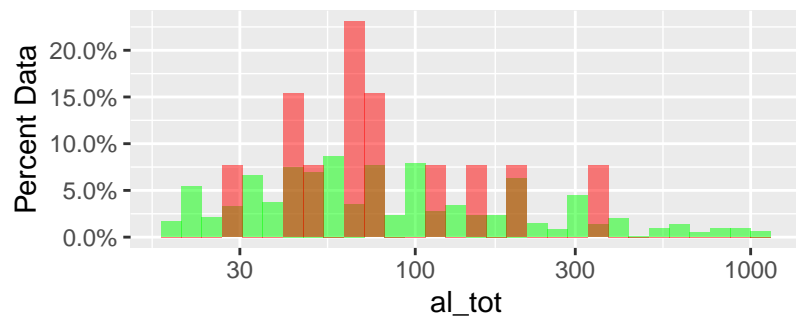
NC\_USGS



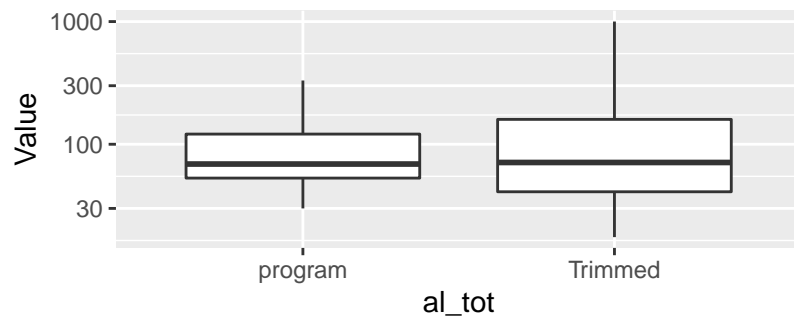
NC\_USGS



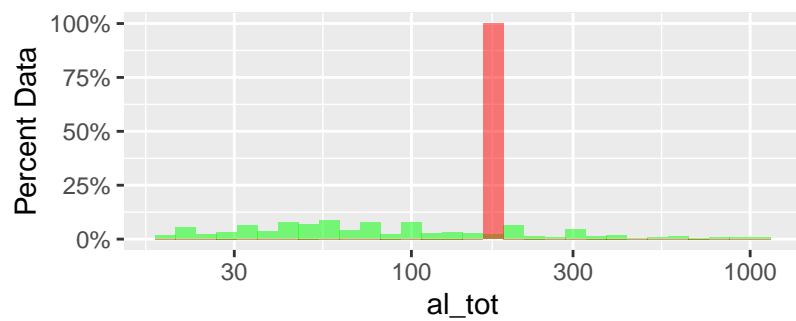
FL\_Seminole



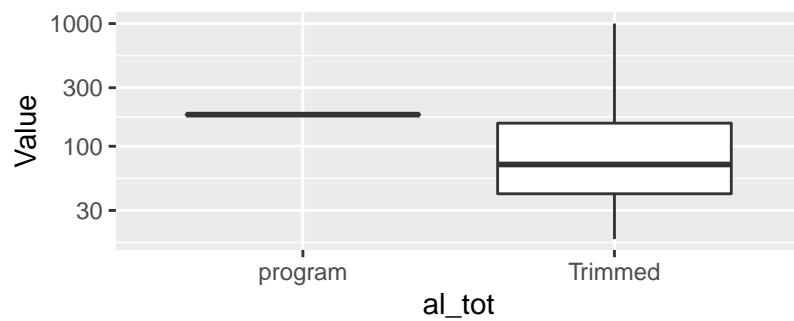
FL\_Seminole



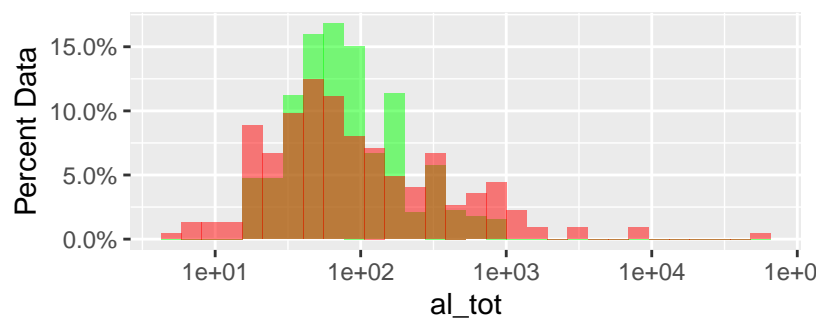
TN\_USGS



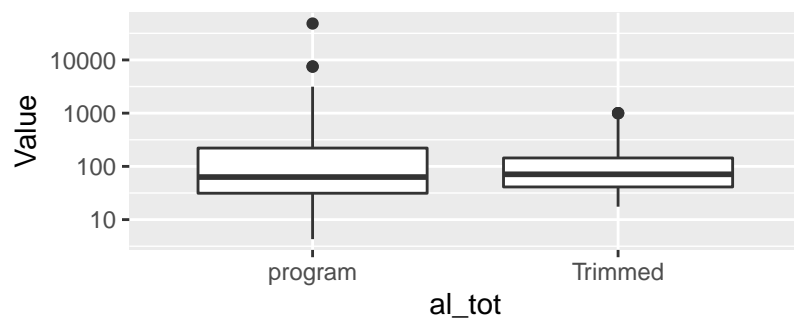
TN\_USGS



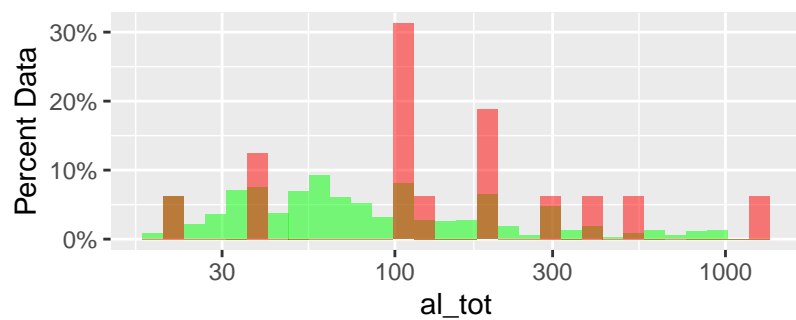
ND\_USGS



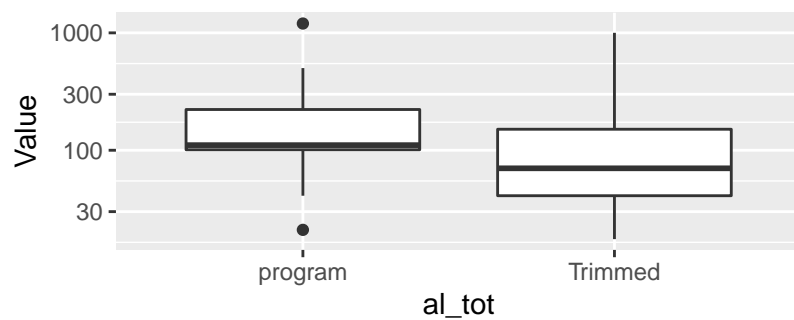
ND\_USGS



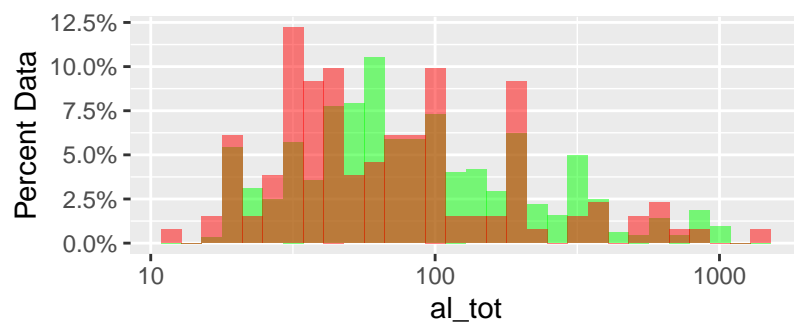
MT\_USGS



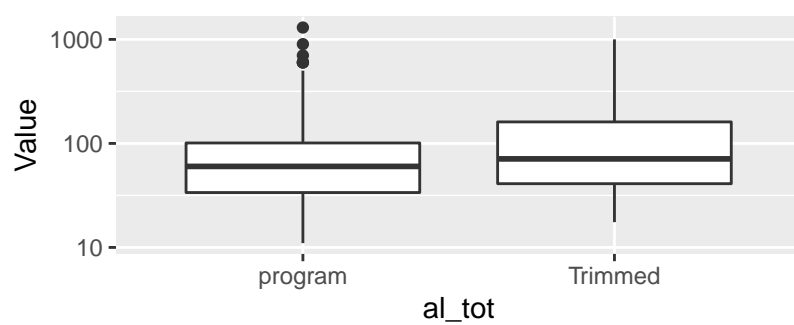
MT\_USGS



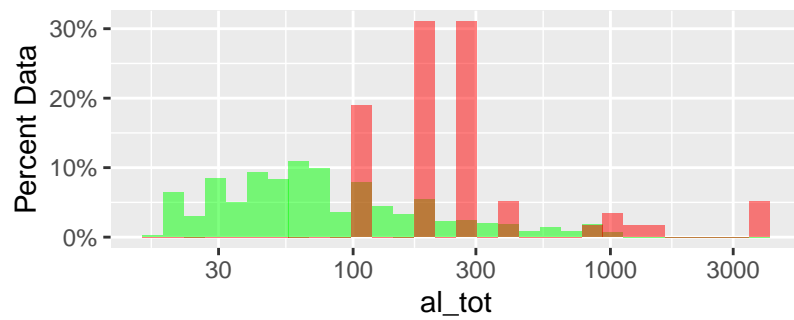
CO\_USGS



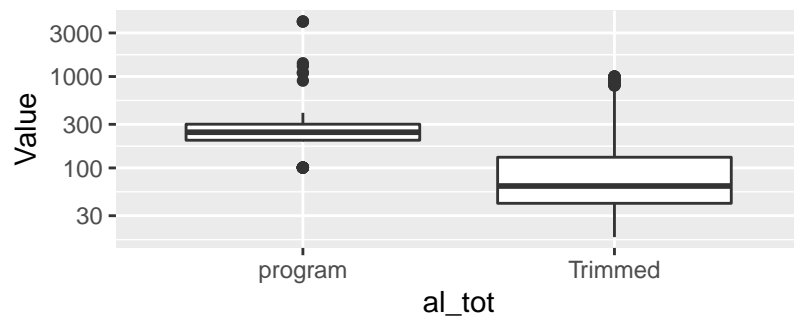
CO\_USGS



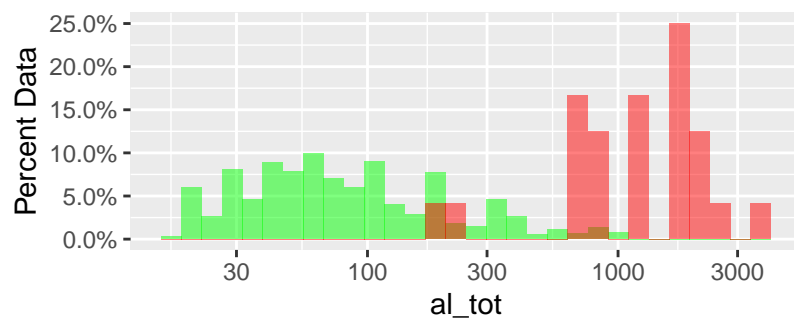
OK\_USGS



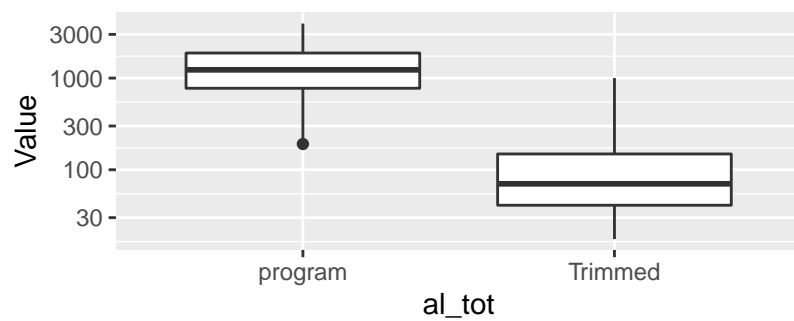
OK\_USGS



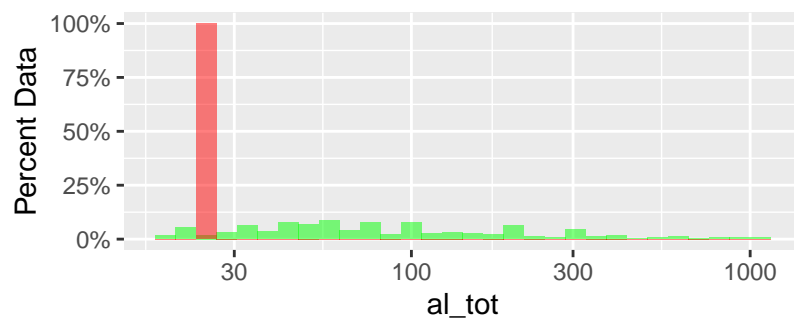
TX\_USGS



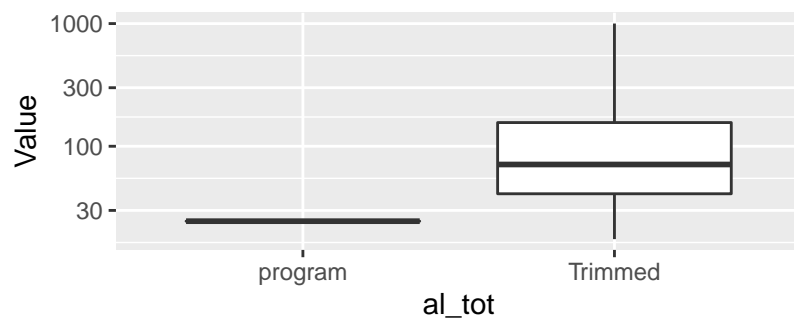
TX\_USGS



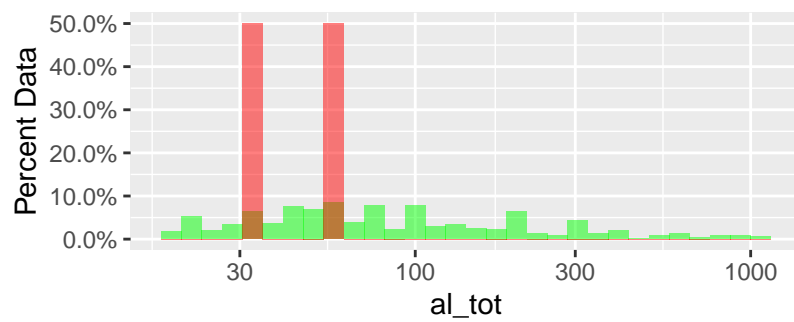
UT\_USGS



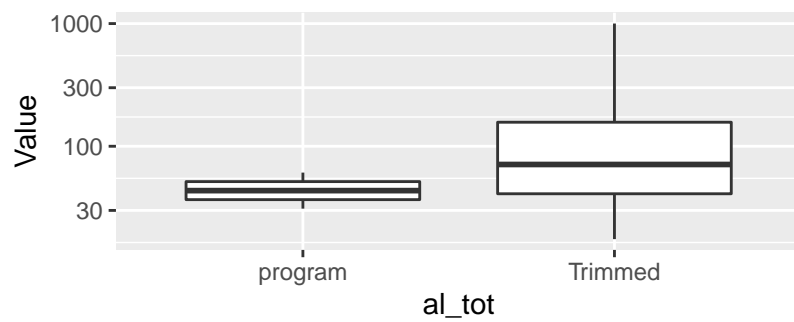
UT\_USGS



WA\_USGS

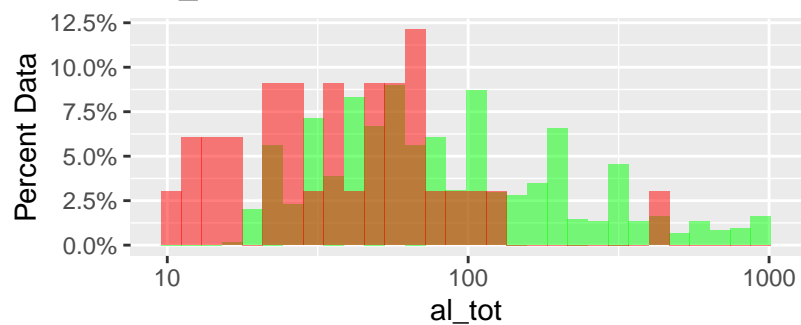


WA\_USGS

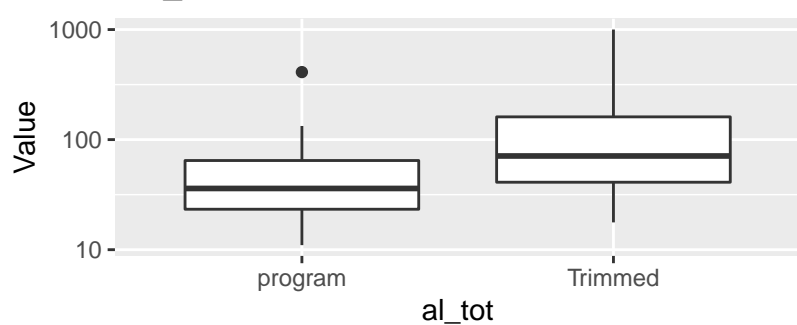




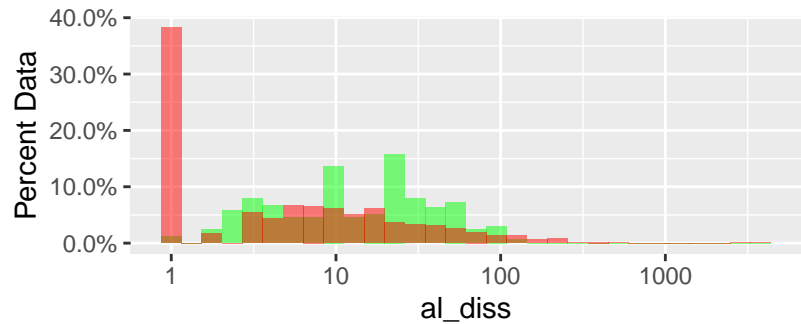
CA\_USGS



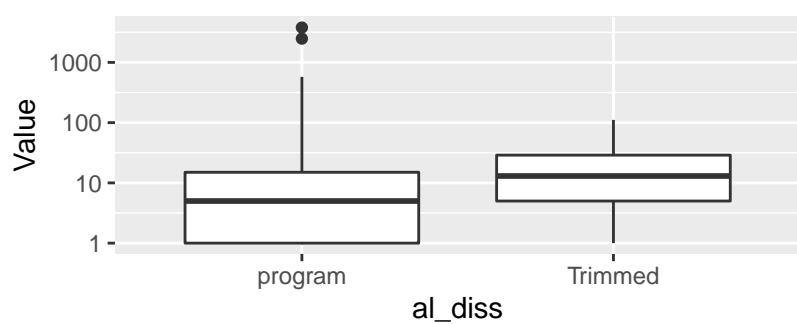
CA\_USGS



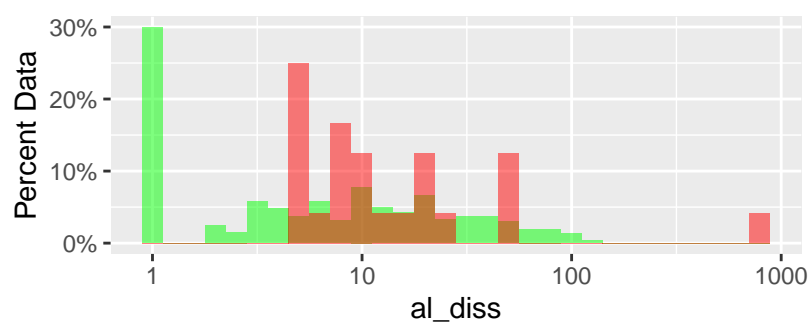
EPA\_NLA2012



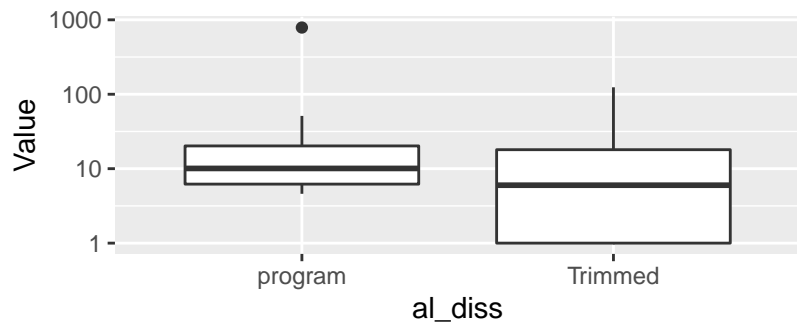
EPA\_NLA2012



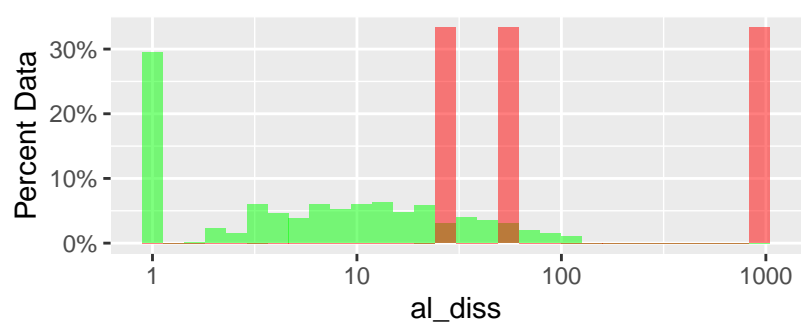
OH\_USGS



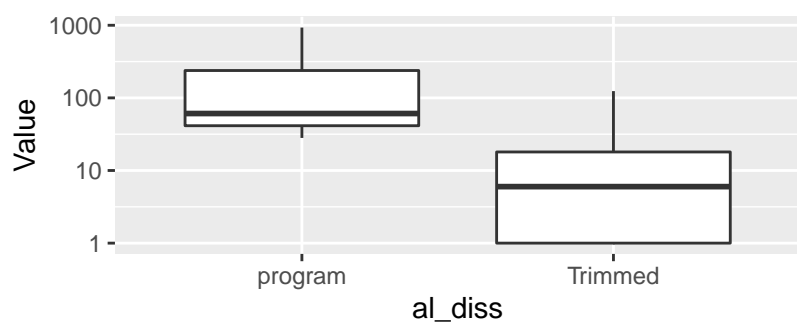
OH\_USGS



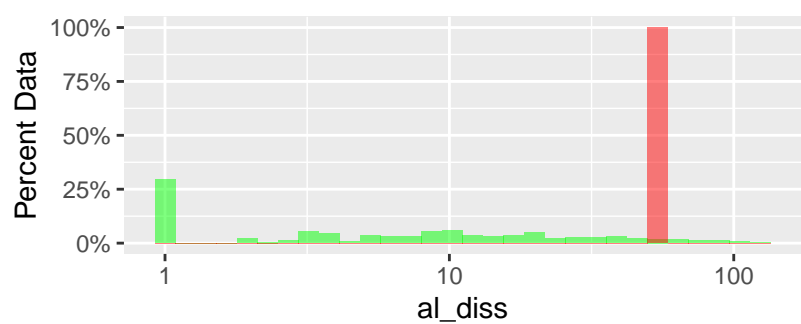
GA\_USGS



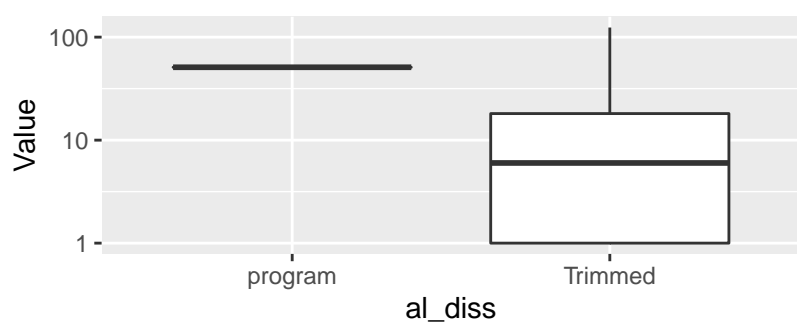
GA\_USGS



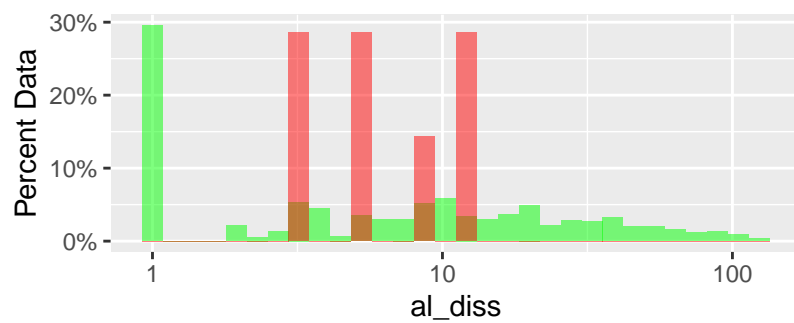
TN\_USGS



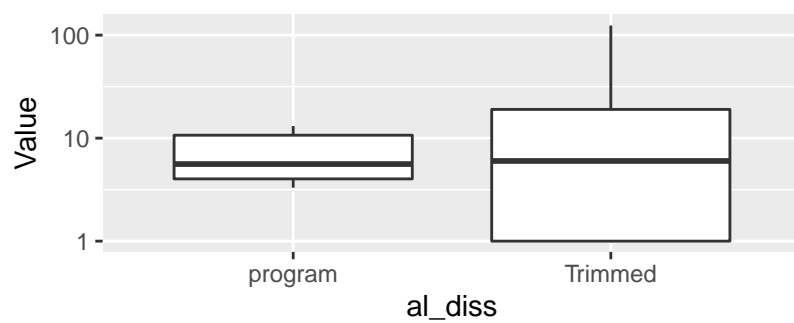
TN\_USGS



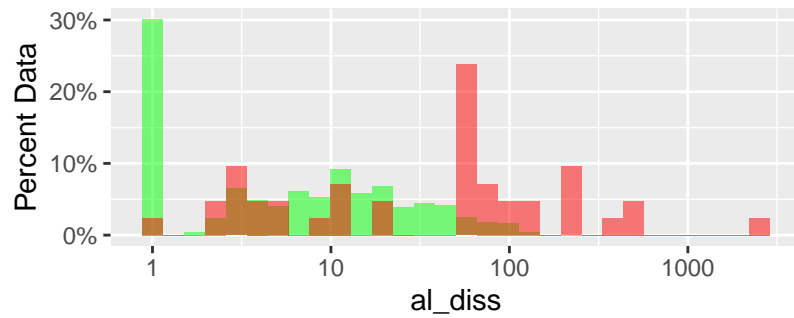
LA\_USGS



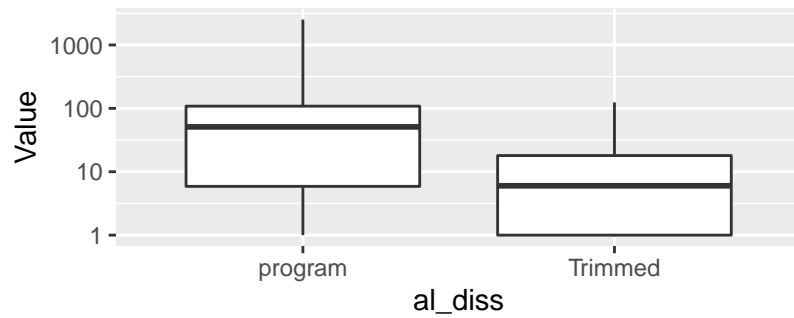
LA\_USGS



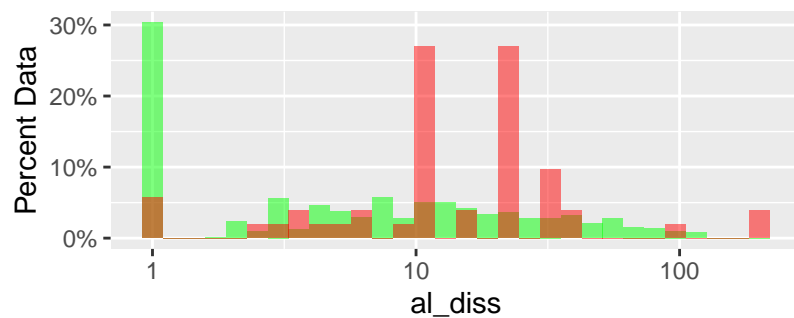
ND\_USGS



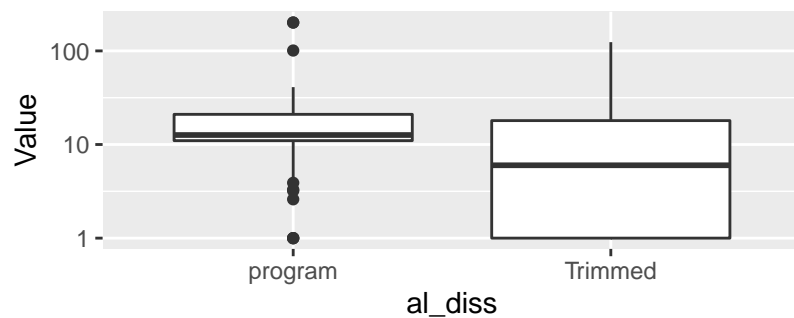
ND\_USGS



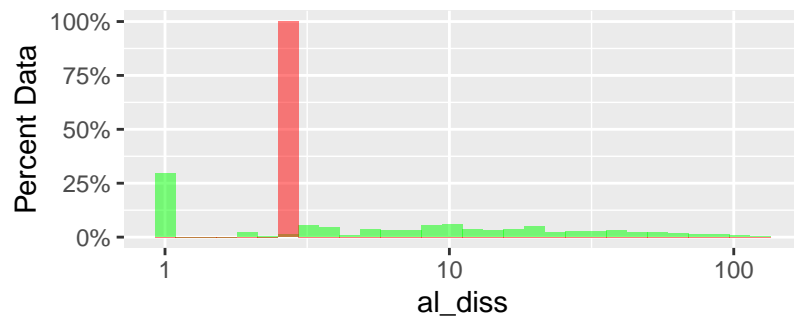
MT\_USGS



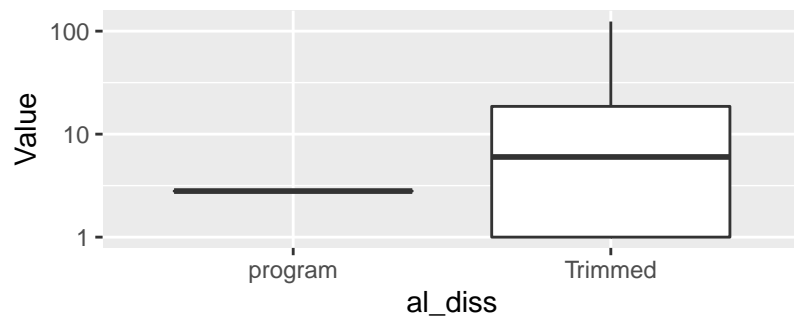
MT\_USGS



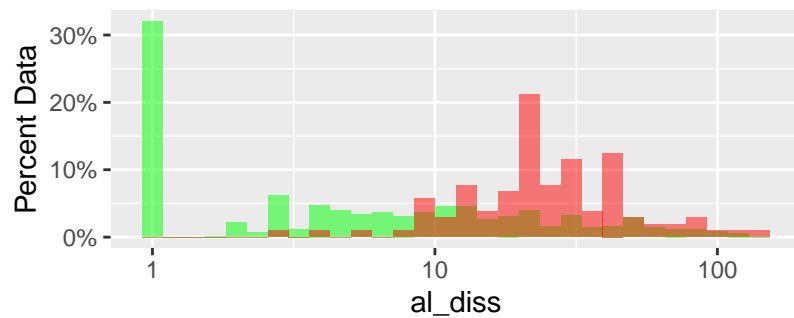
NE\_USGS



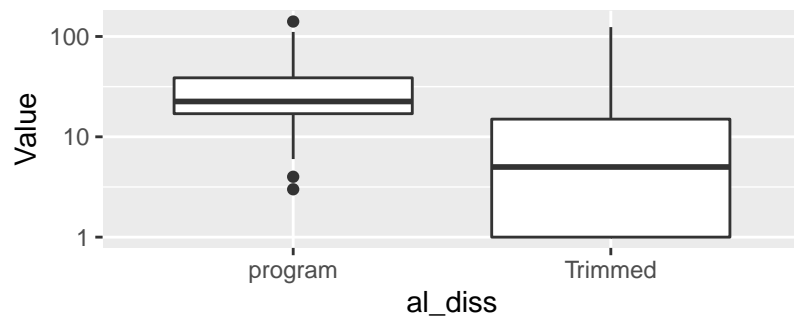
NE\_USGS



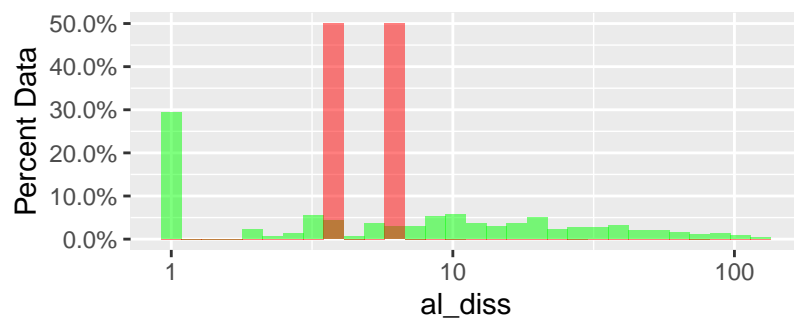
CO\_USGS



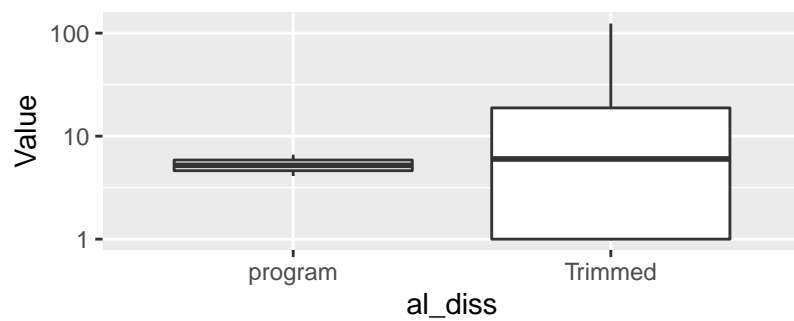
CO\_USGS



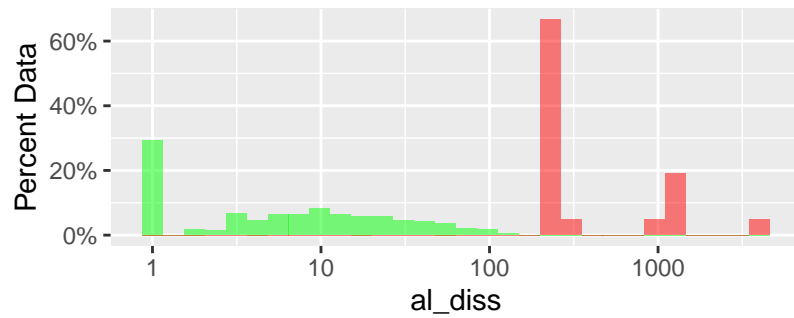
KS\_USGS



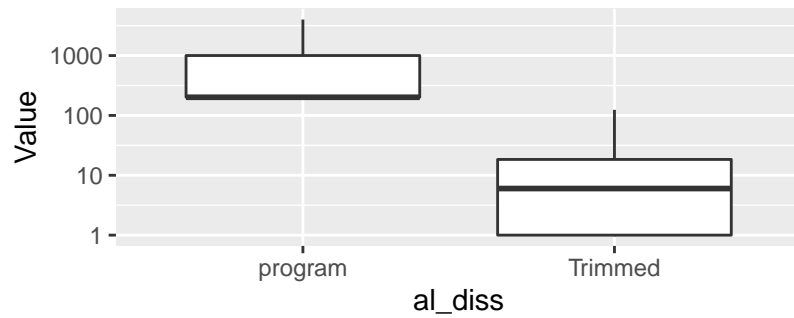
KS\_USGS



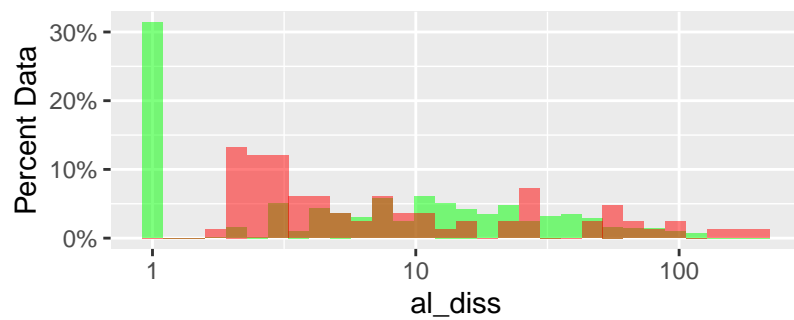
OK\_USGS



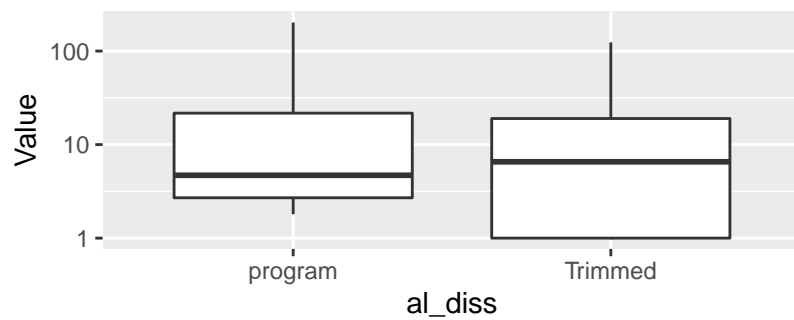
OK\_USGS



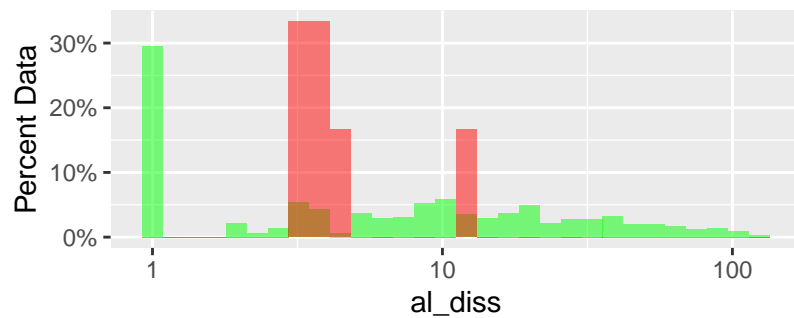
TX\_USGS



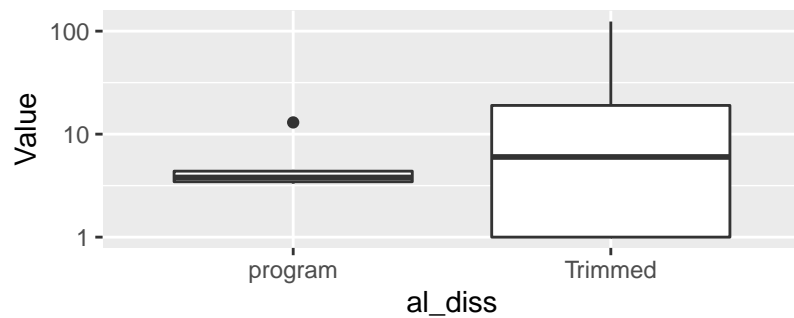
TX\_USGS



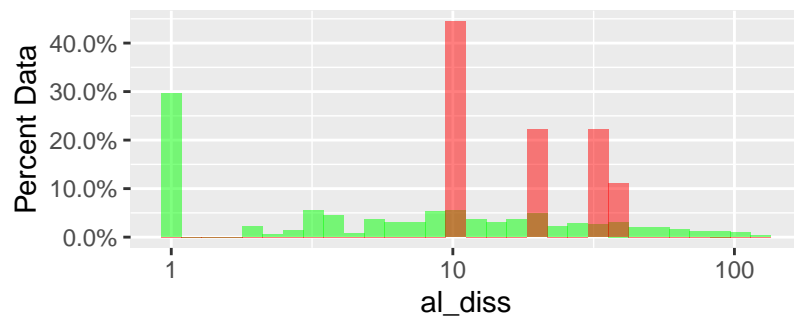
NM\_USGS



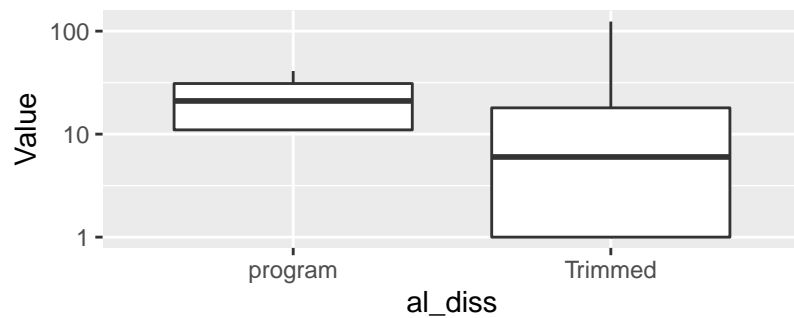
NM\_USGS



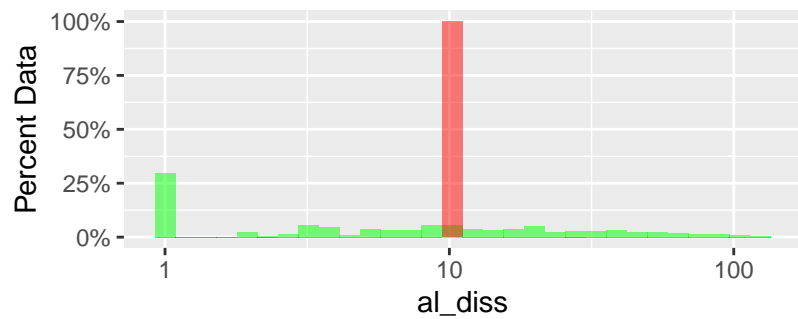
NV\_USGS



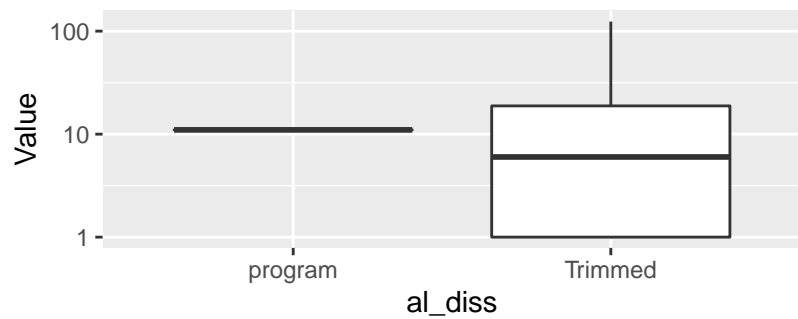
NV\_USGS



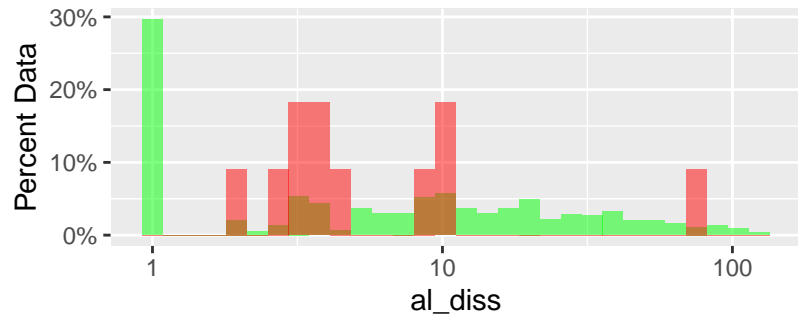
WA\_USGS



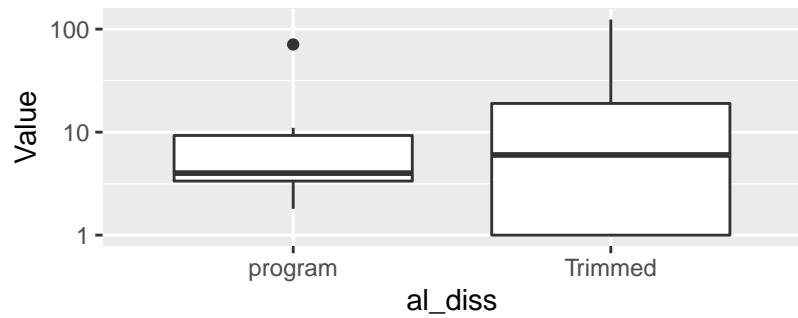
WA\_USGS



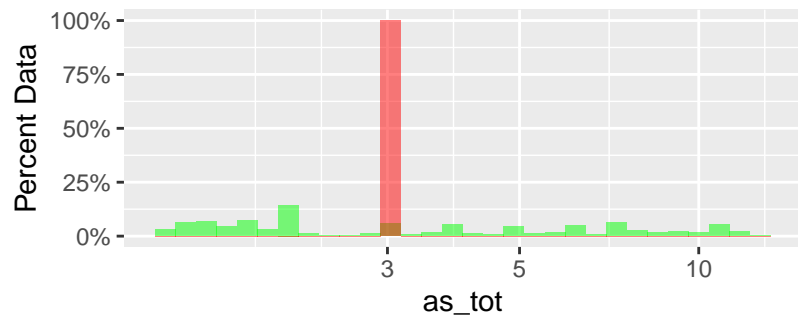
CA\_USGS



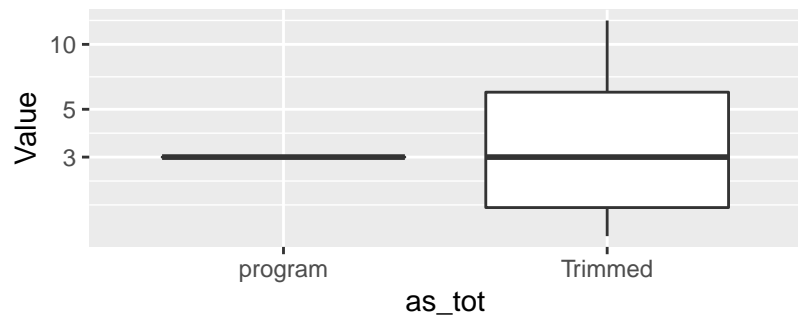
CA\_USGS



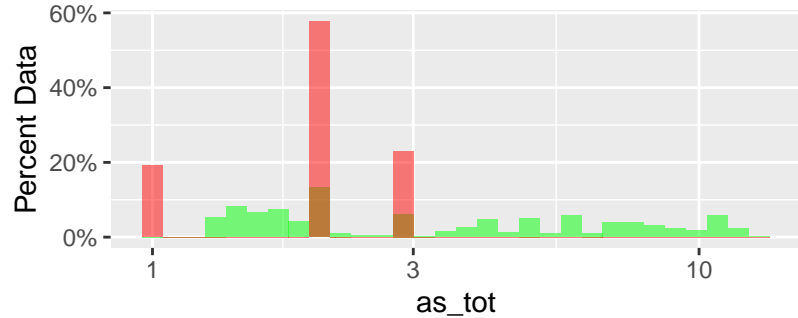
OH\_USGS



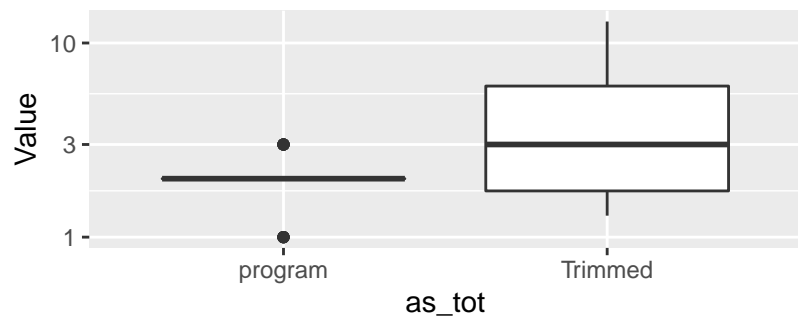
OH\_USGS



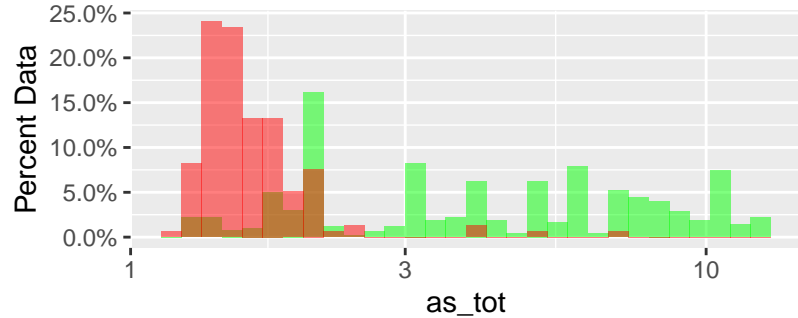
IL\_USGS



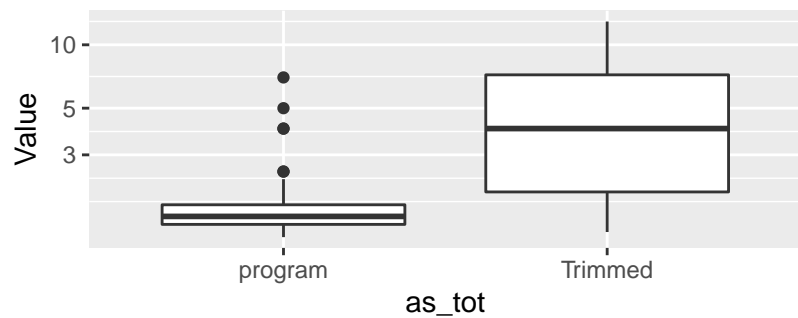
IL\_USGS



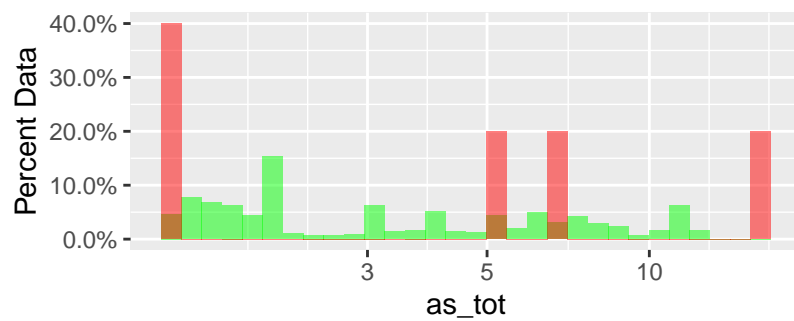
NC\_USGS



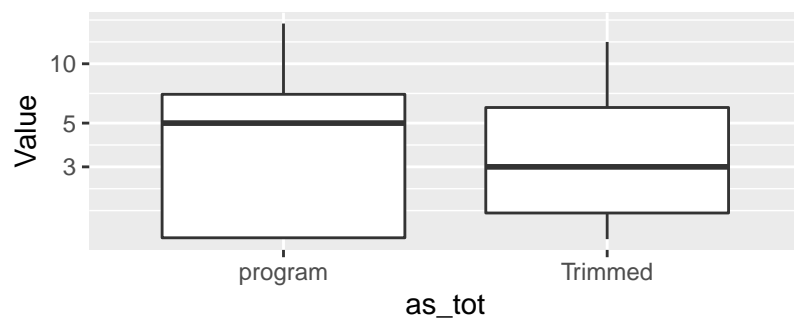
NC\_USGS



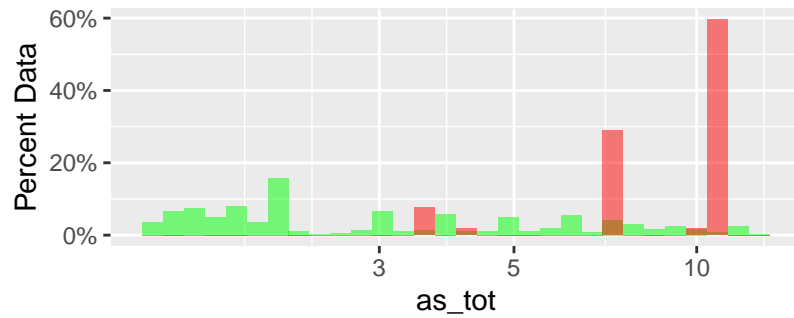
GA\_USGS



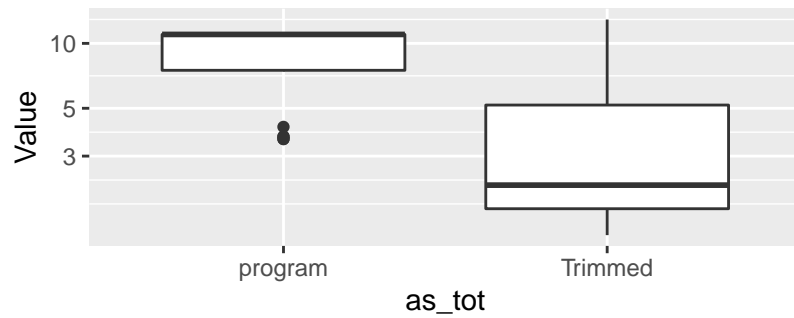
GA\_USGS



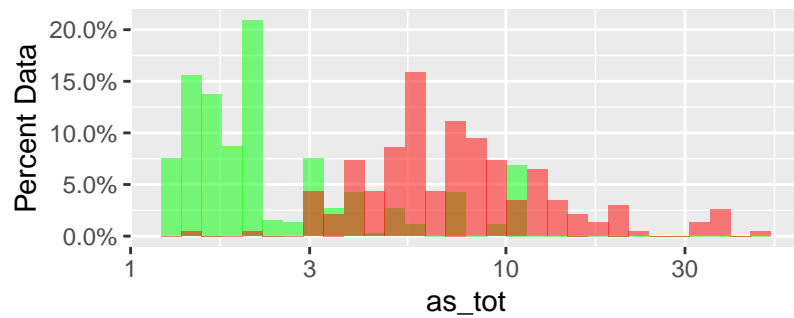
FL\_Seminole



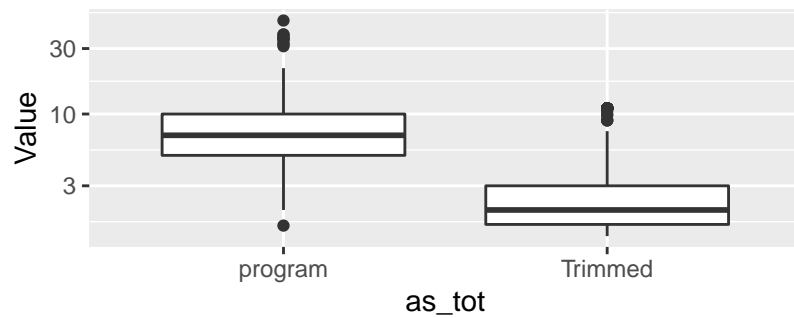
FL\_Seminole



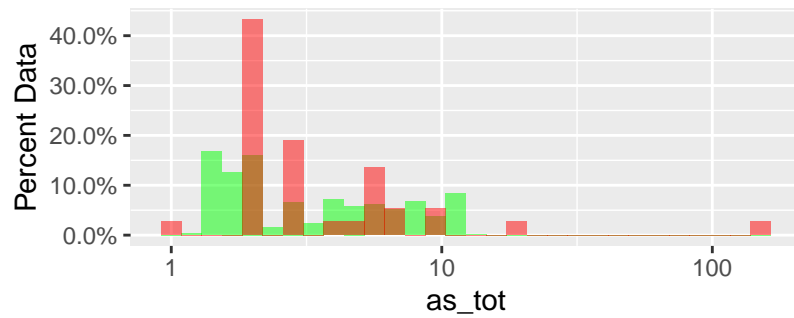
ND\_USGS



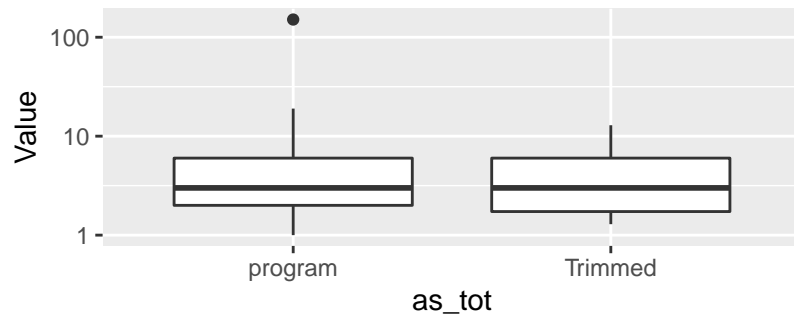
ND\_USGS



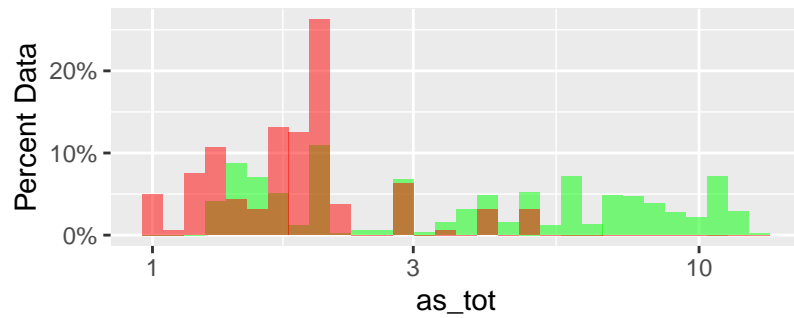
MT\_USGS



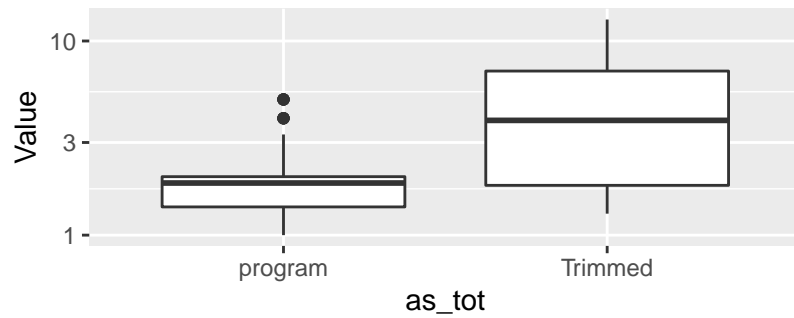
MT\_USGS



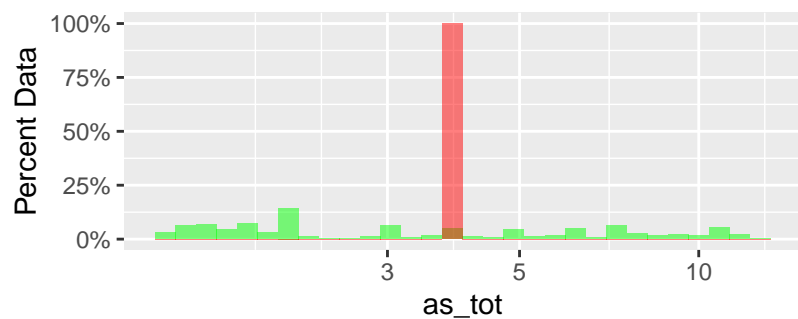
CO\_USGS



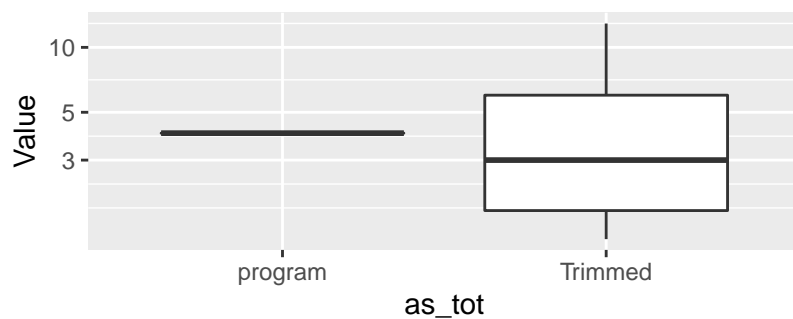
CO\_USGS



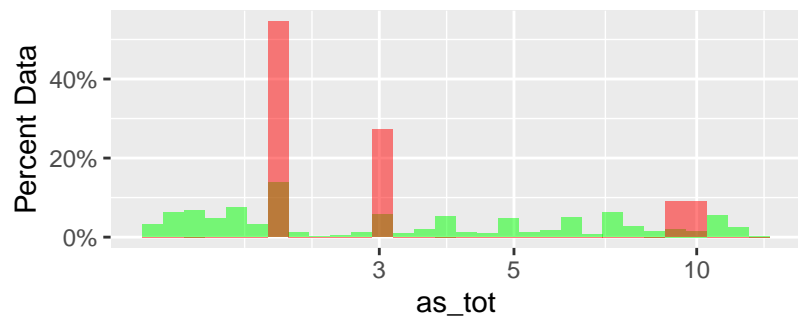
KS\_USGS



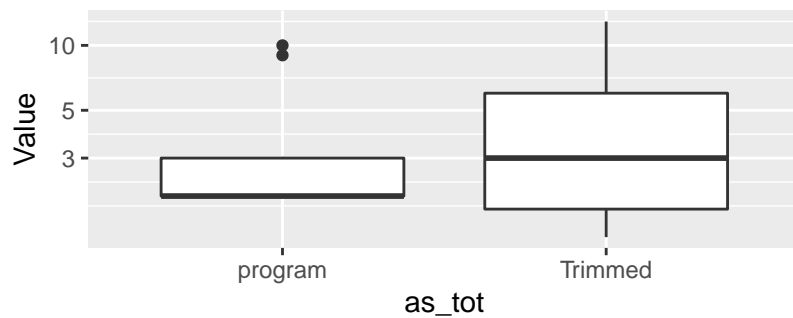
KS\_USGS



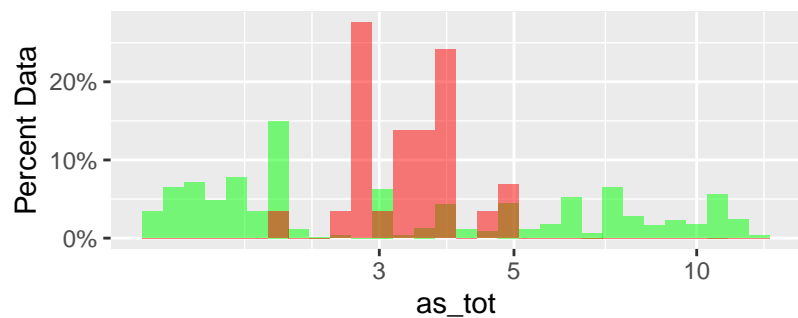
OK\_USGS



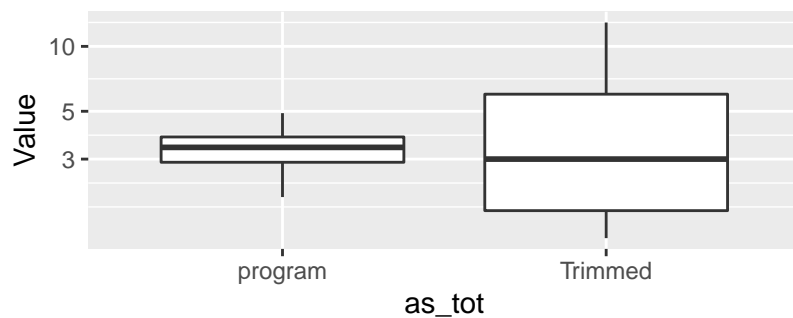
OK\_USGS



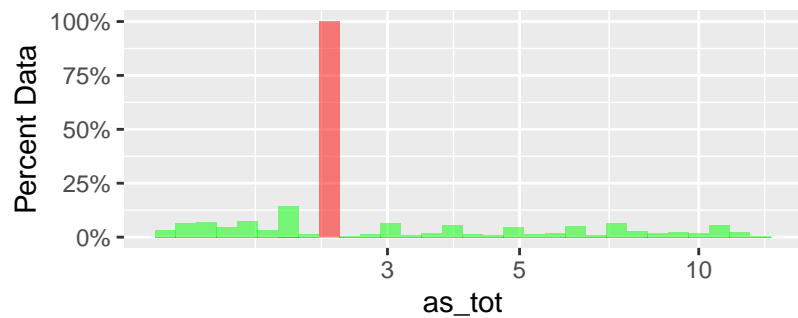
TX\_USGS



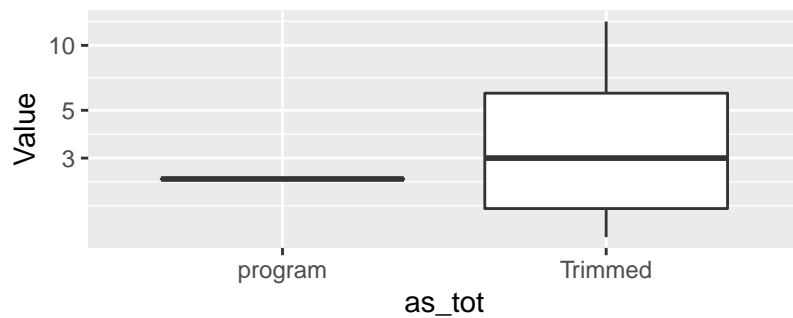
TX\_USGS



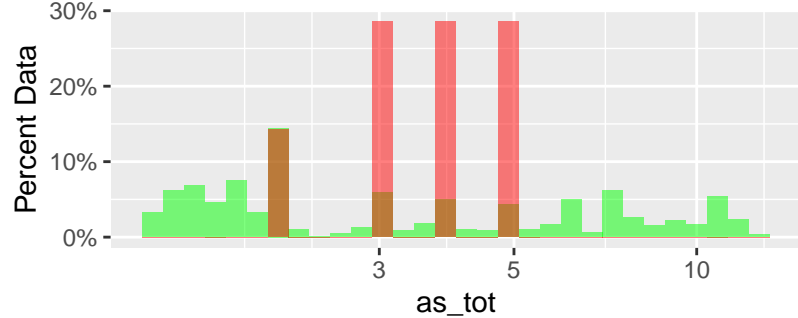
UT\_USGS



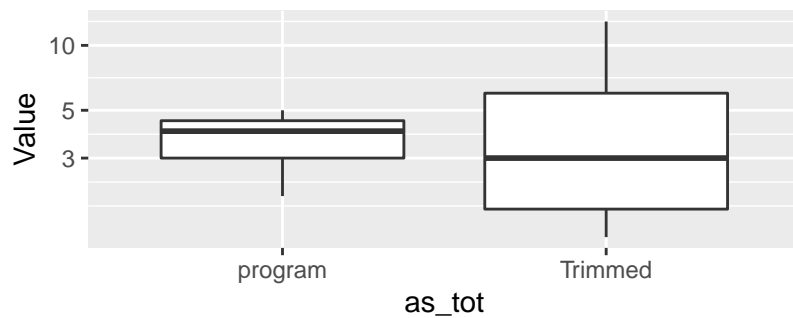
UT\_USGS



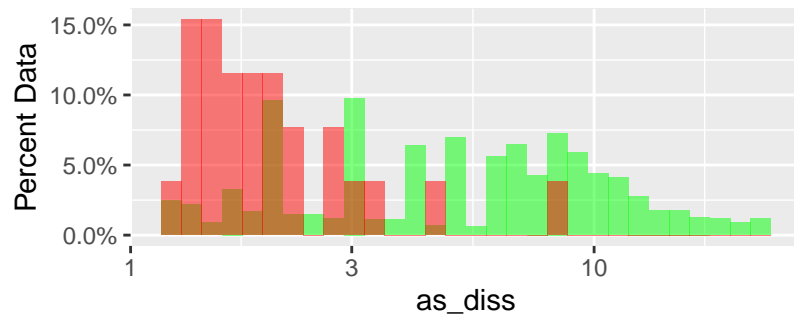
ID\_USGS



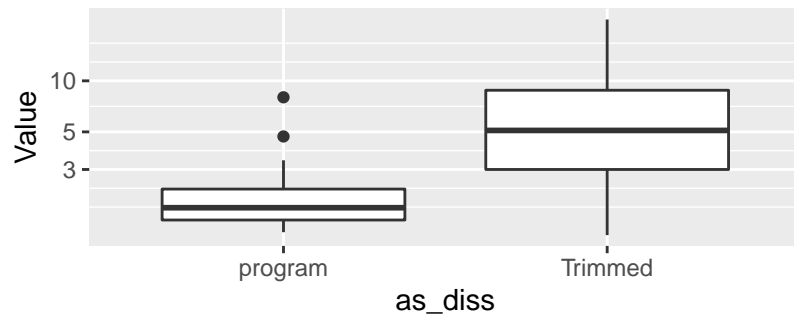
ID\_USGS



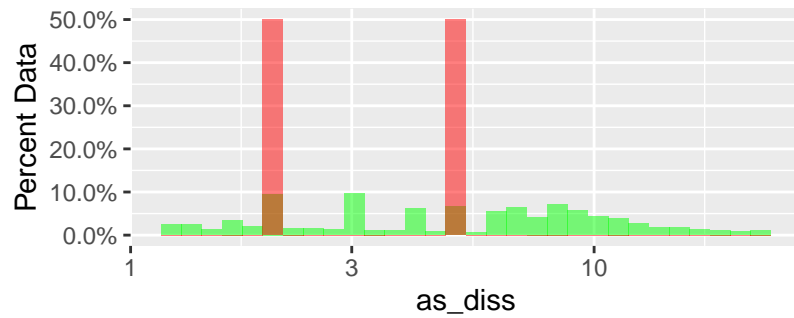
OH\_USGS



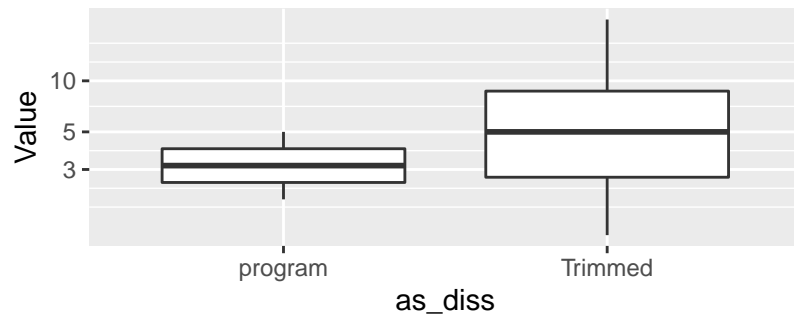
OH\_USGS



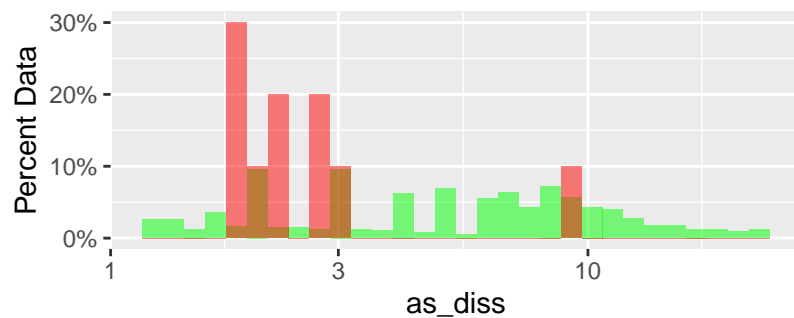
GA\_USGS



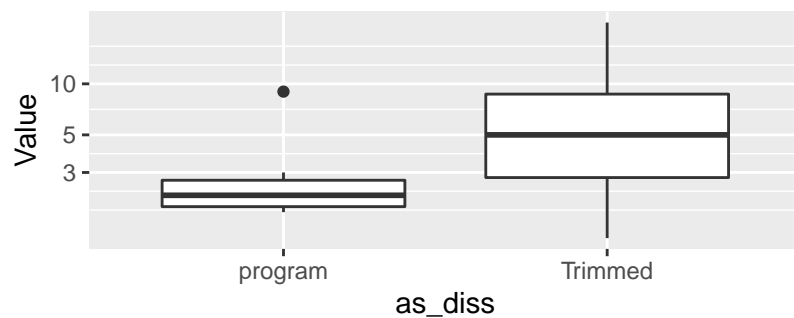
GA\_USGS



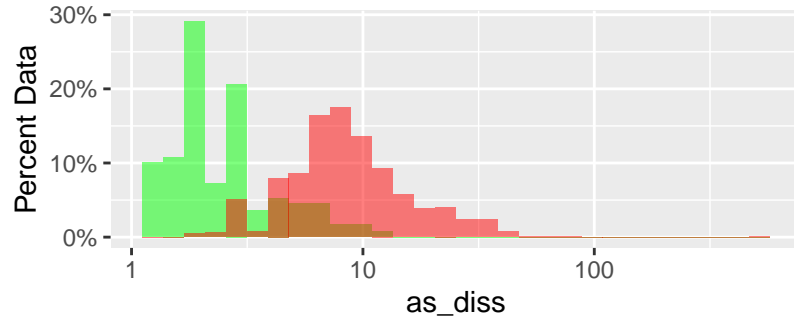
LA\_USGS



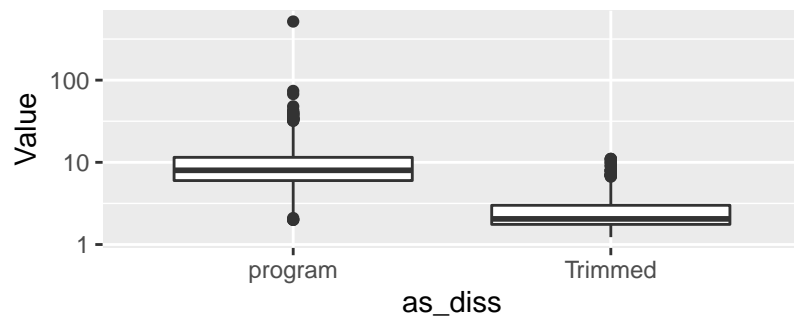
LA\_USGS



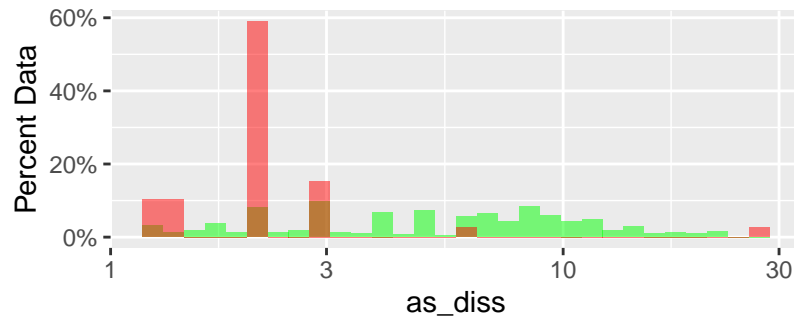
ND\_USGS



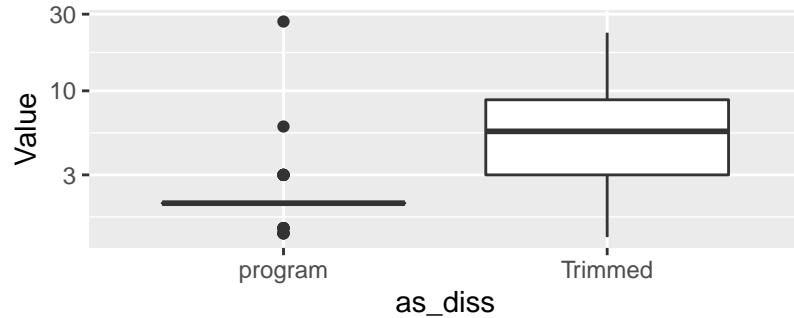
ND\_USGS



MT\_USGS



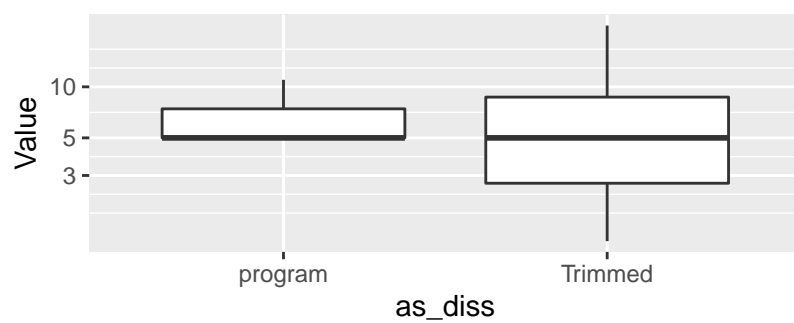
MT\_USGS



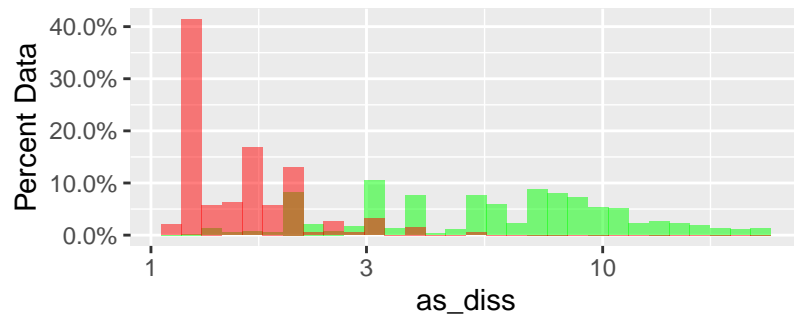
SD\_USGS



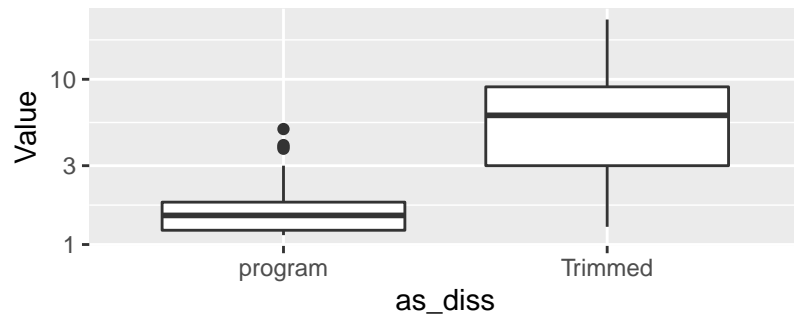
SD\_USGS



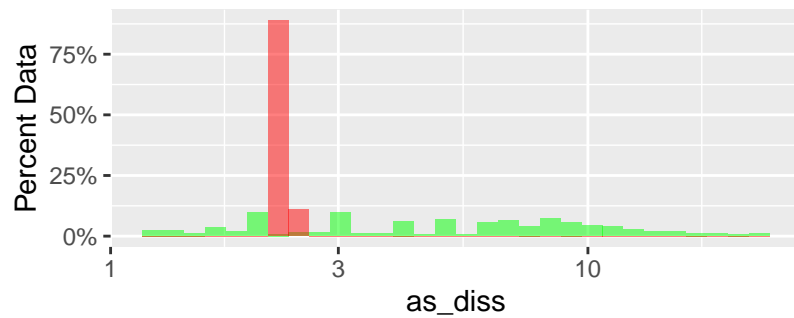
CO\_USGS



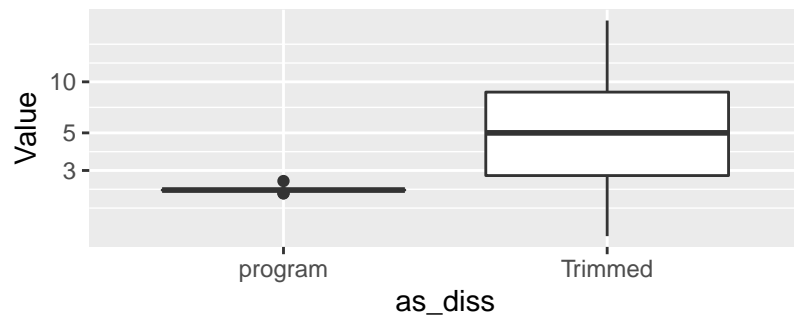
CO\_USGS



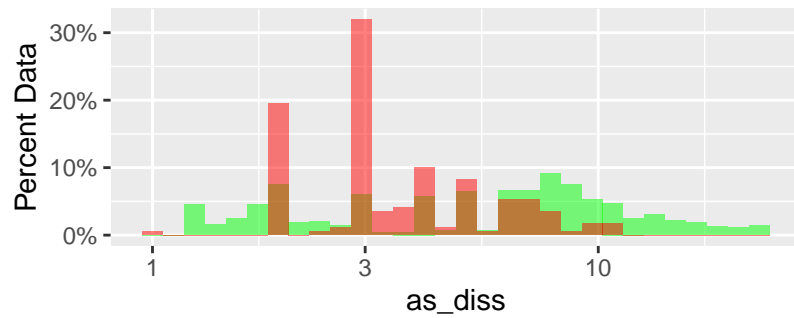
KS\_USGS



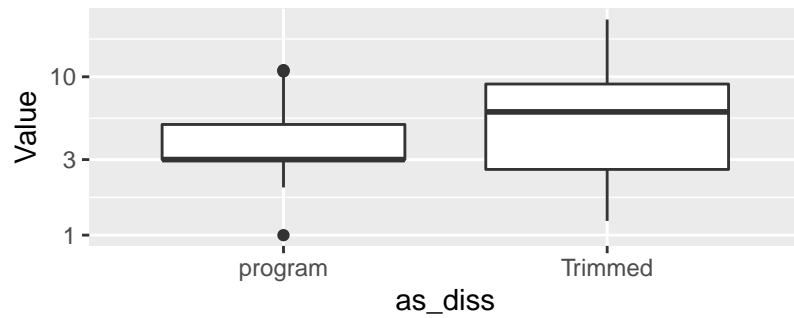
KS\_USGS



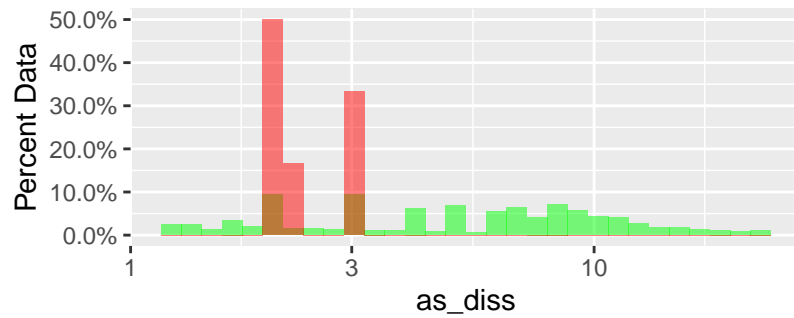
TX\_USGS



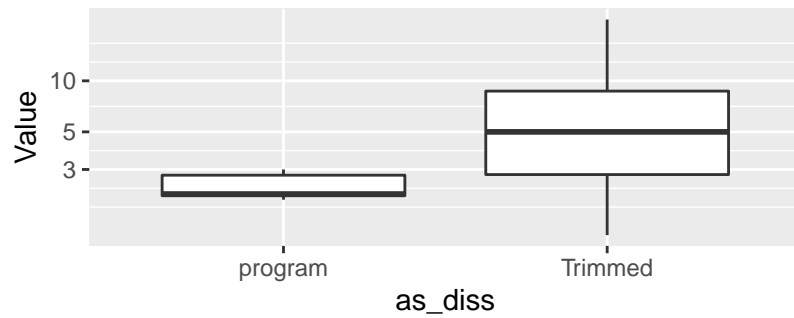
TX\_USGS



NM\_USGS

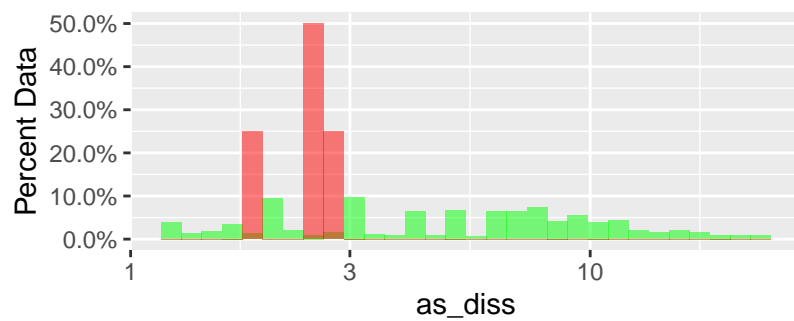


NM\_USGS

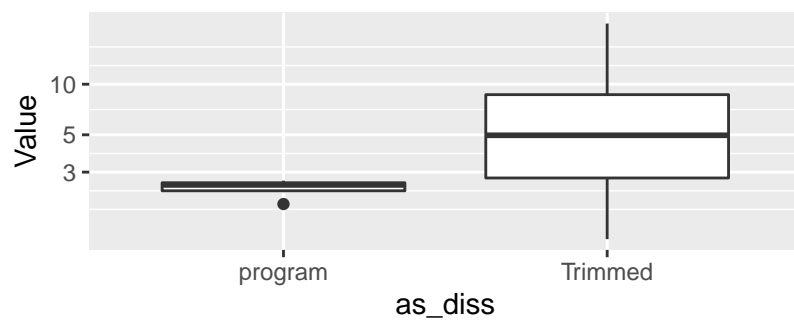




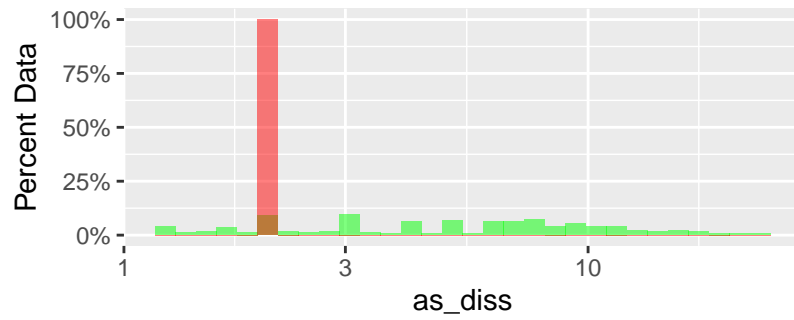
UT\_USGS



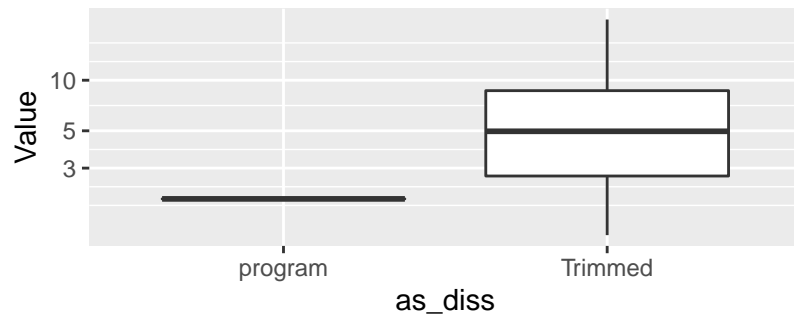
UT\_USGS



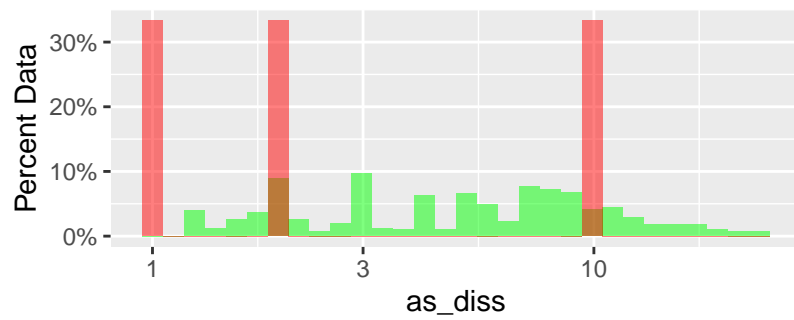
OR\_USGS



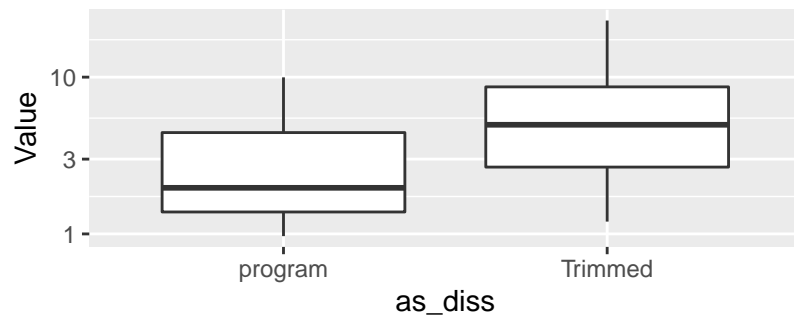
OR\_USGS



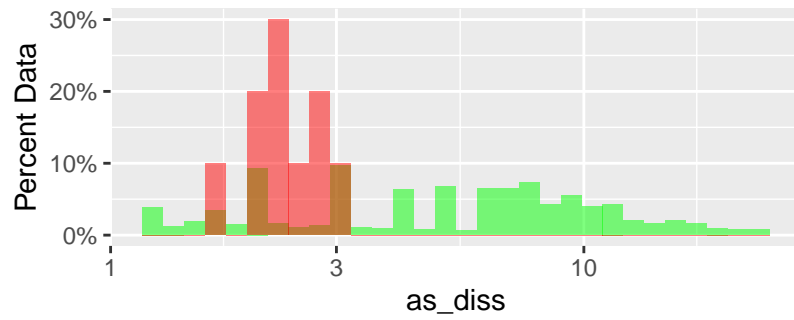
WA\_USGS



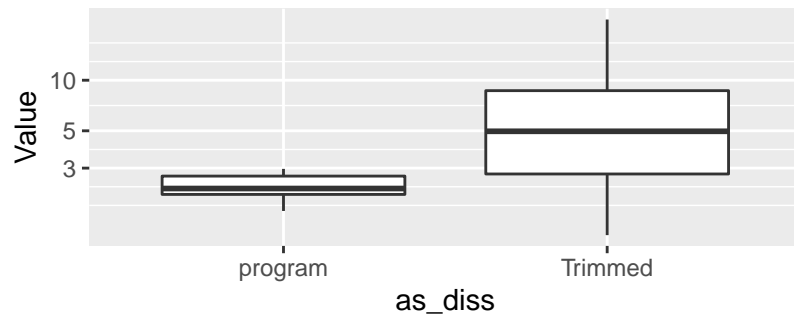
WA\_USGS



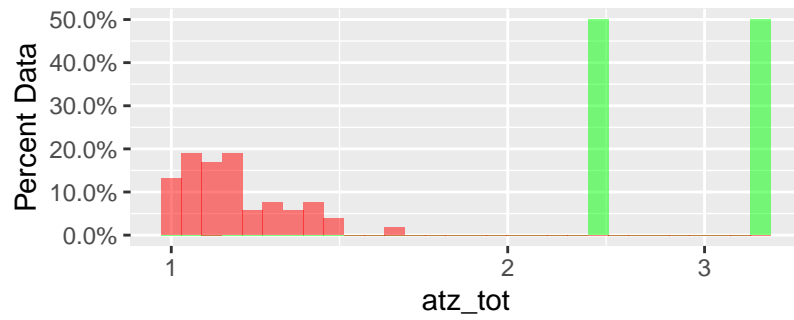
CA\_USGS



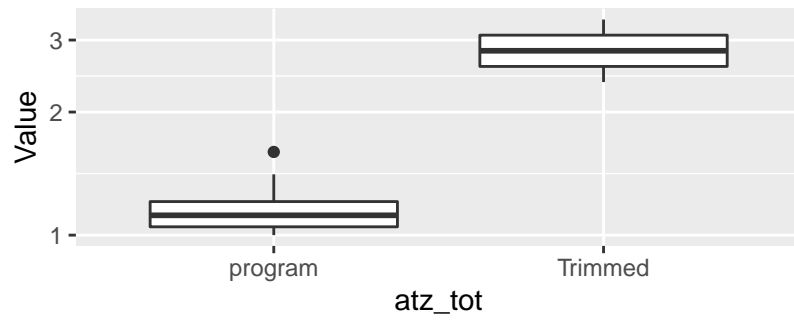
CA\_USGS



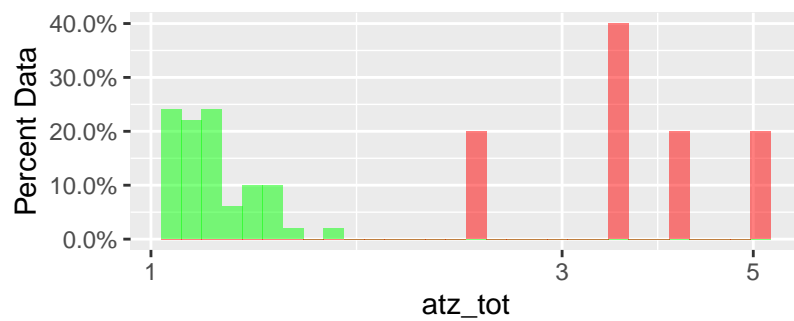
LA\_USGS



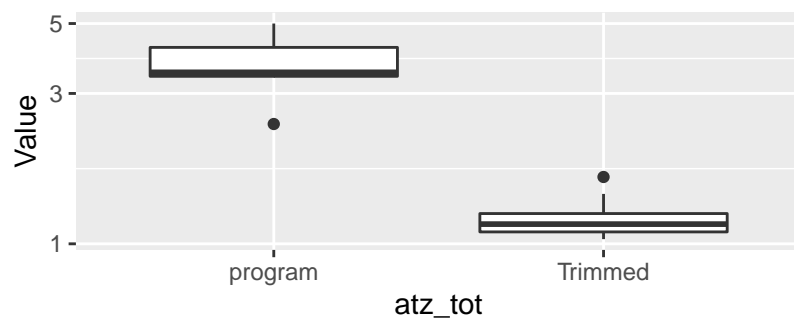
LA\_USGS



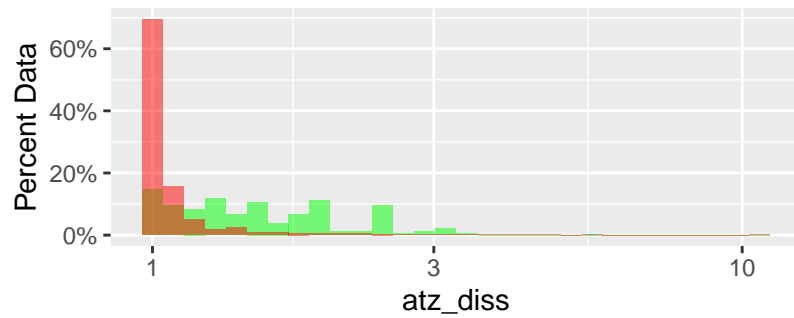
KS\_USGS



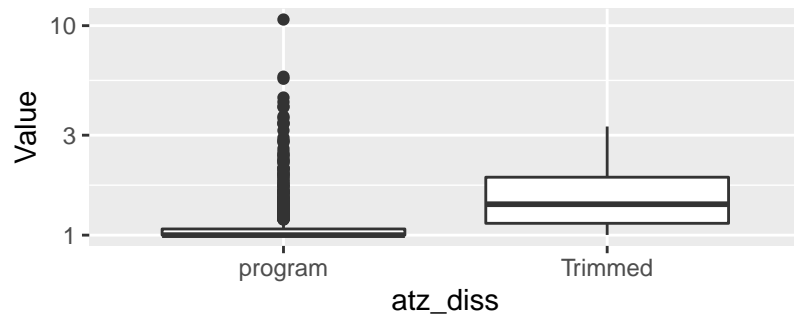
KS\_USGS



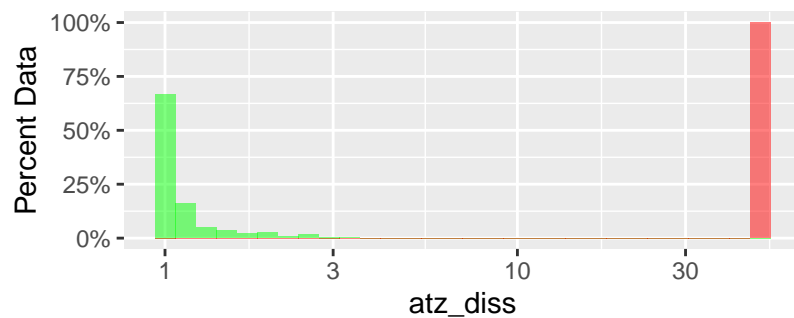
EPA\_NLA2012



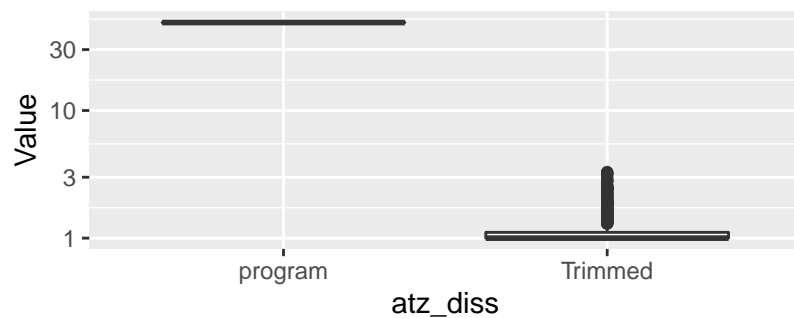
EPA\_NLA2012



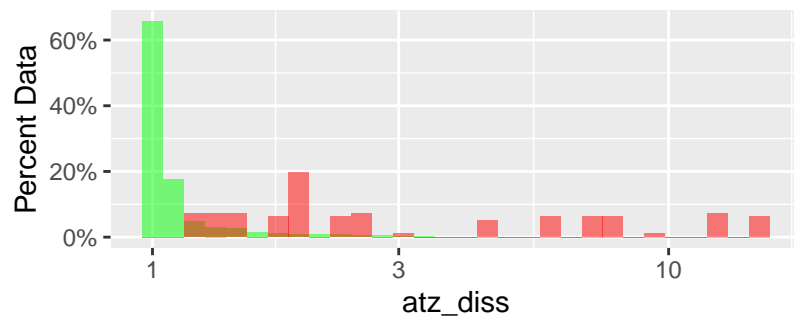
OH\_USGS



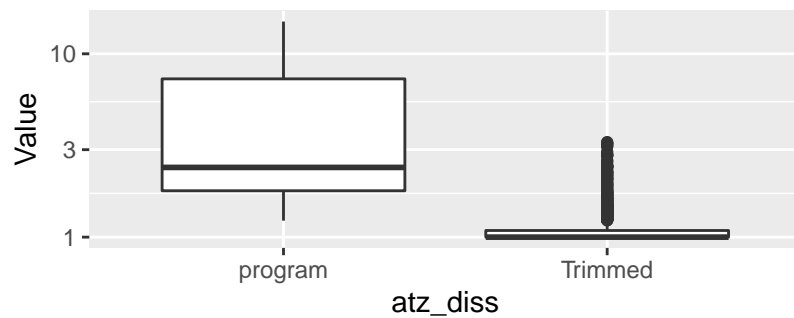
OH\_USGS



IA\_USGS



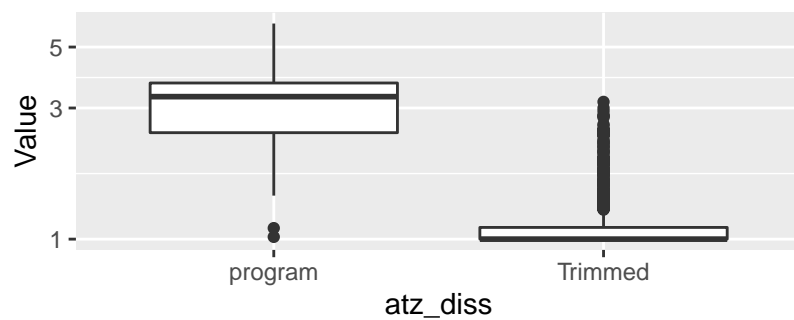
IA\_USGS



KS\_USGS



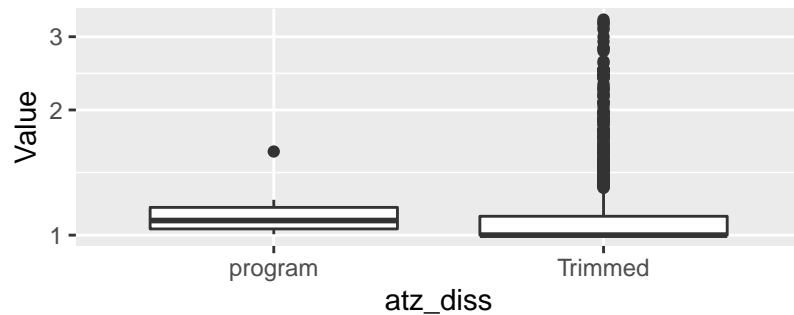
KS\_USGS



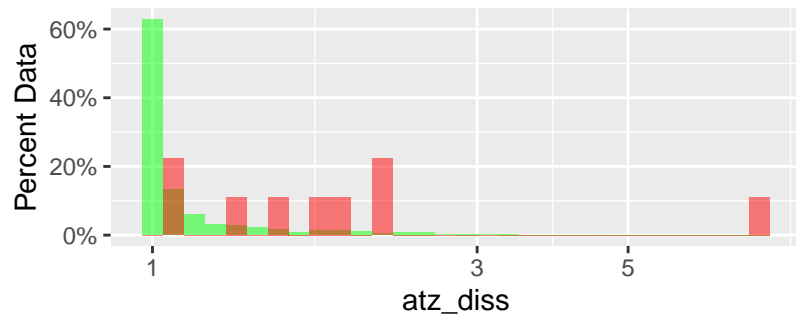
NC\_USGS



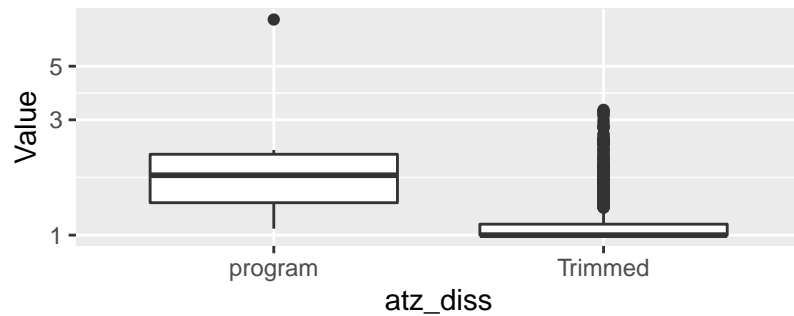
NC\_USGS



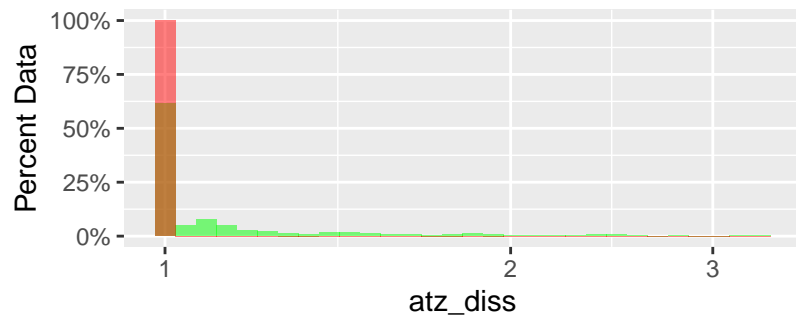
LA\_USGS



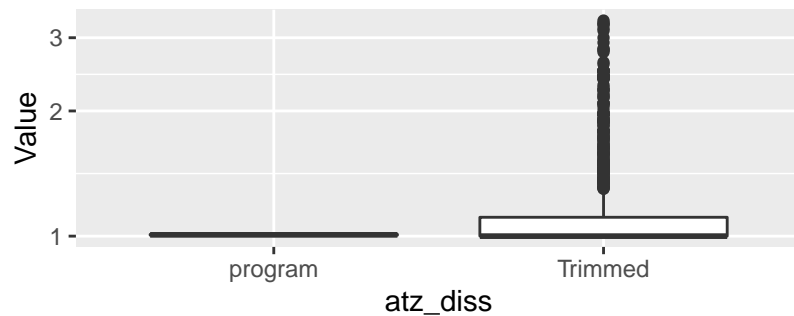
LA\_USGS



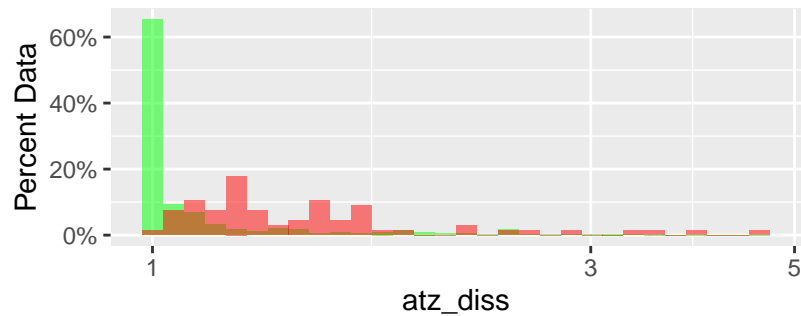
ND\_USGS



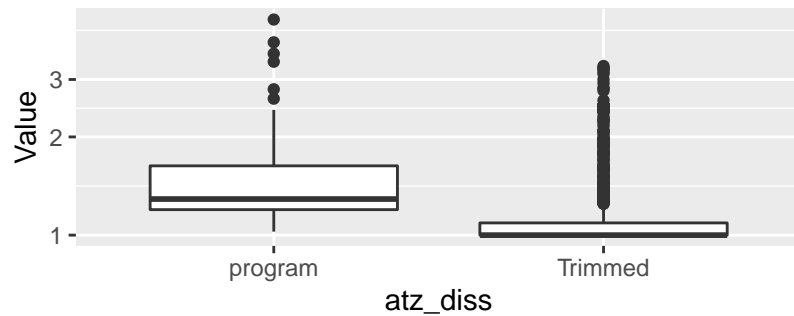
ND\_USGS



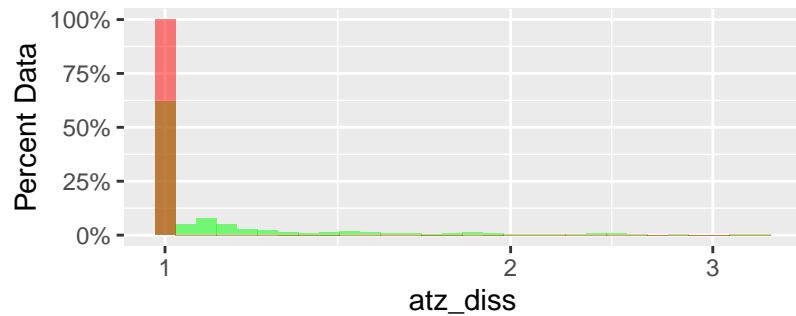
TX\_USGS



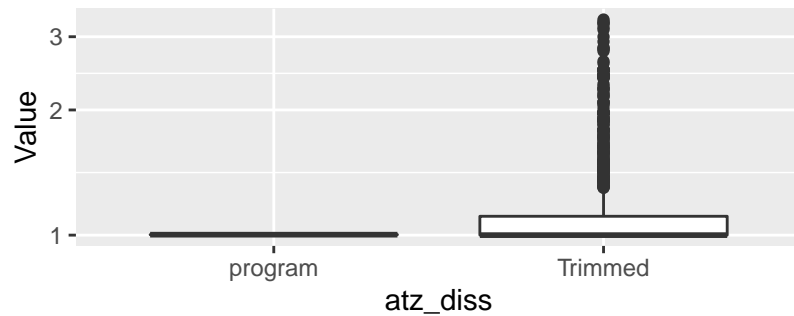
TX\_USGS



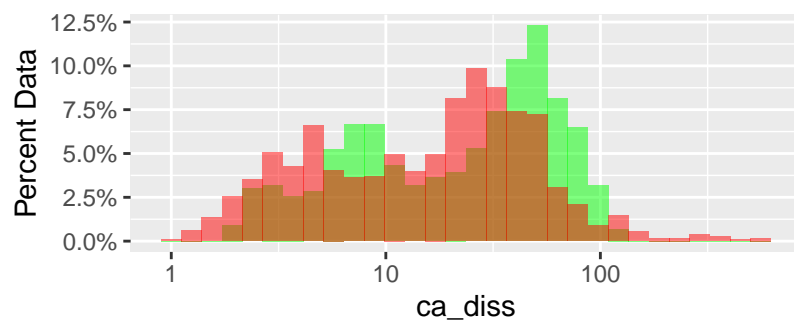
CA\_USGS



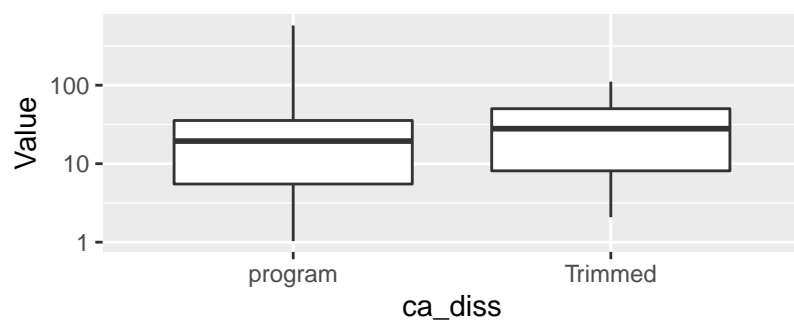
CA\_USGS



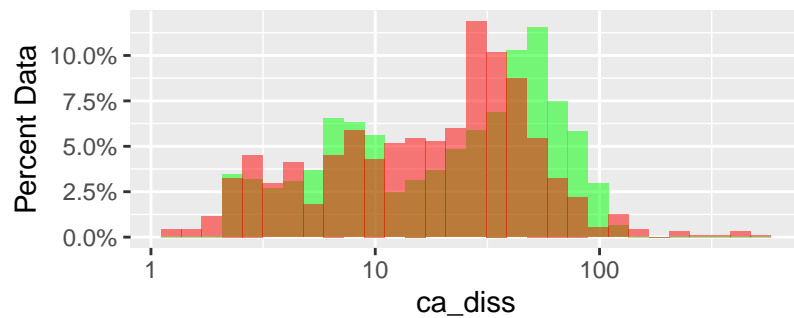
EPA\_NLA2012



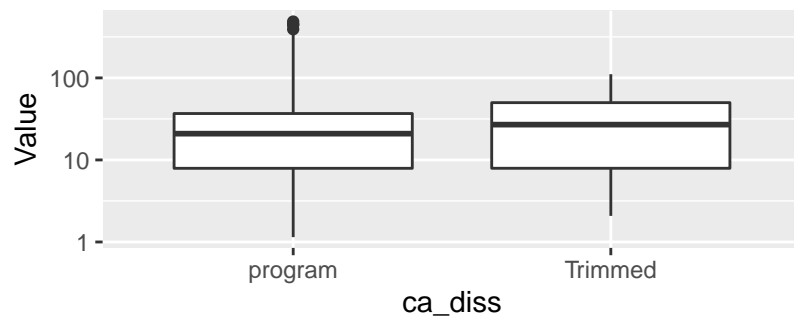
EPA\_NLA2012



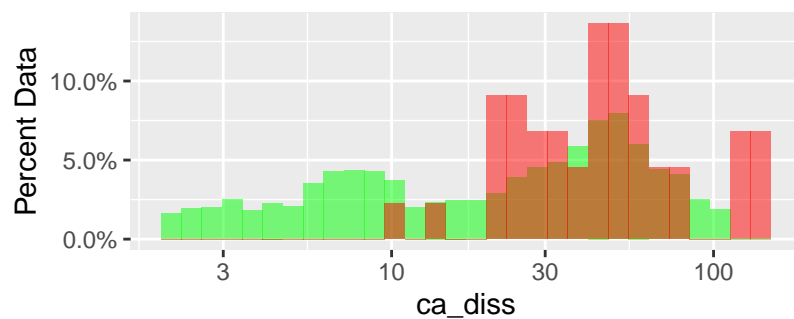
EPA\_NLA2007



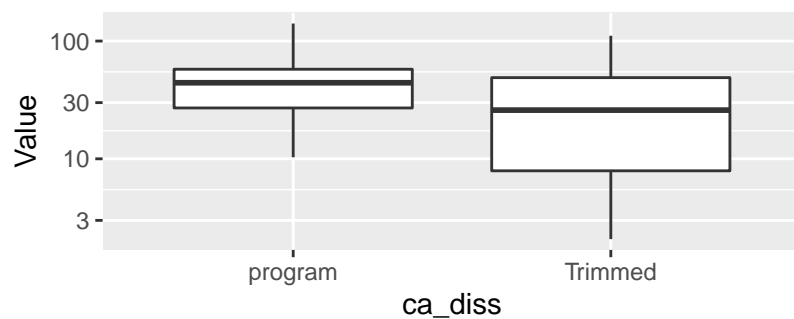
EPA\_NLA2007



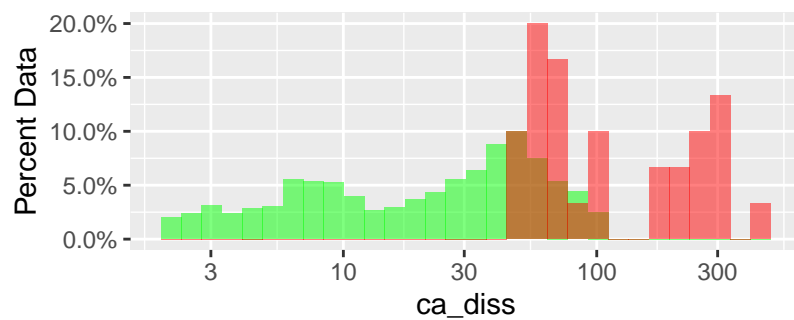
OH\_USGS



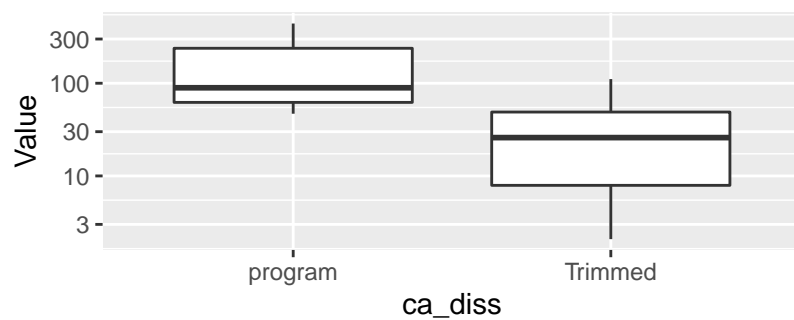
OH\_USGS



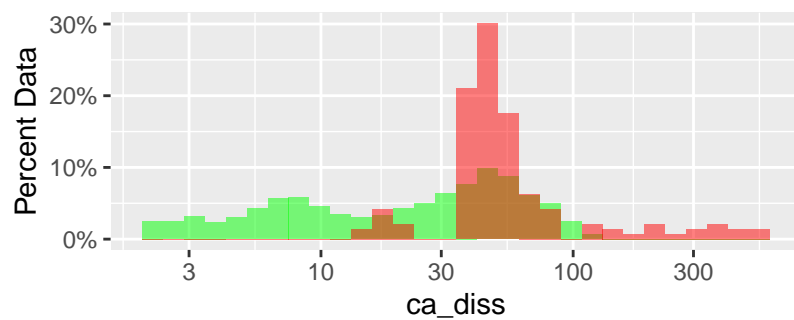
IL\_USGS



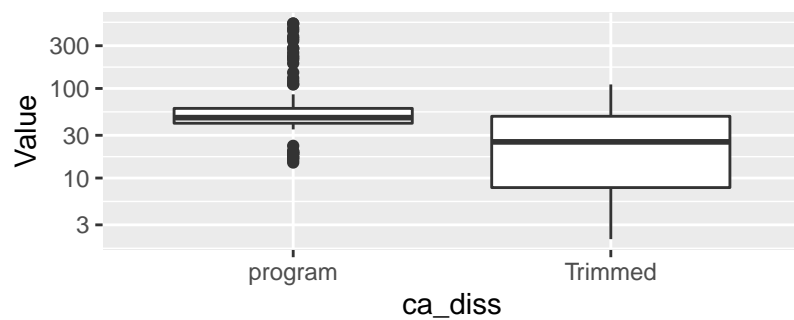
IL\_USGS



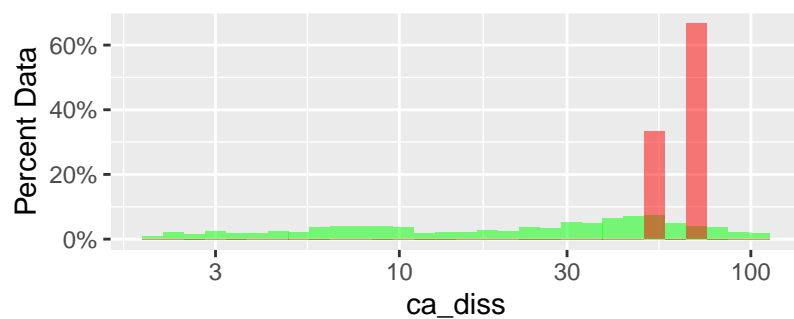
KS\_USGS



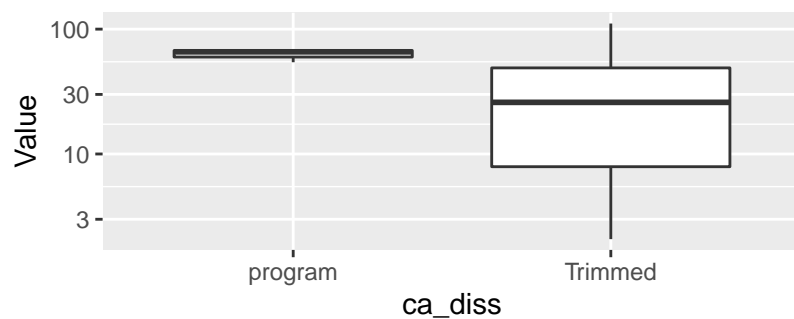
KS\_USGS



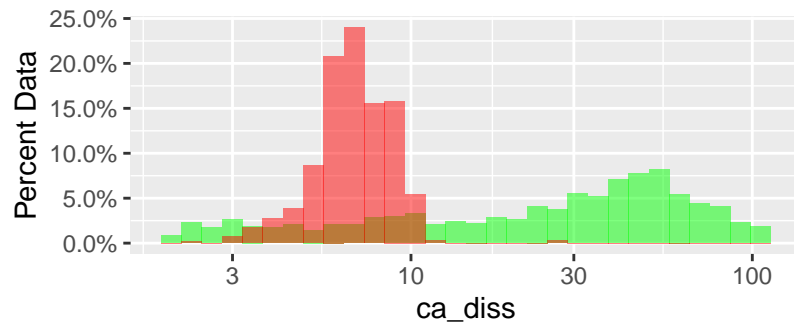
IA\_USGS



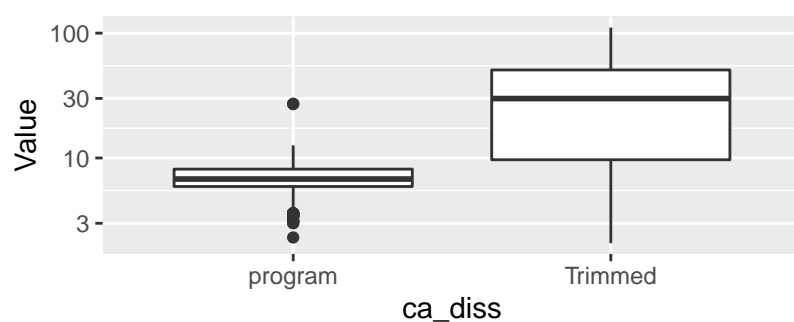
IA\_USGS



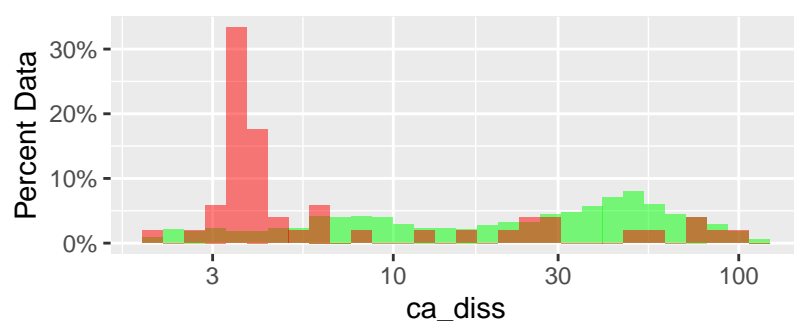
NC\_USGS



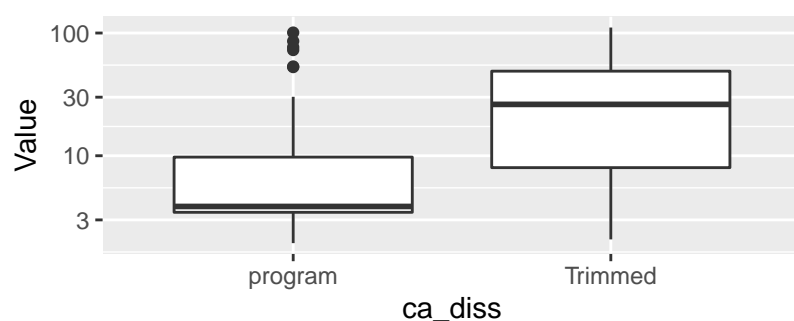
NC\_USGS



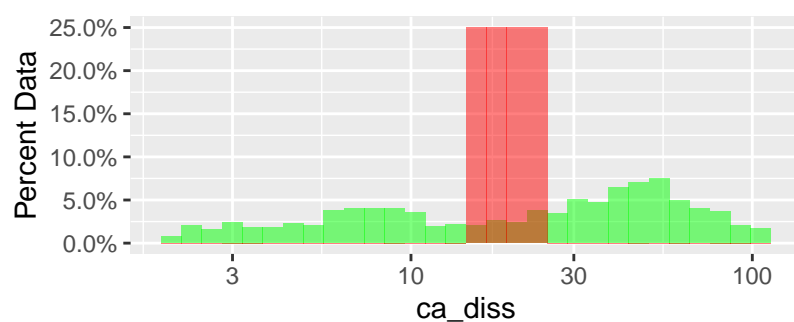
GA\_USGS



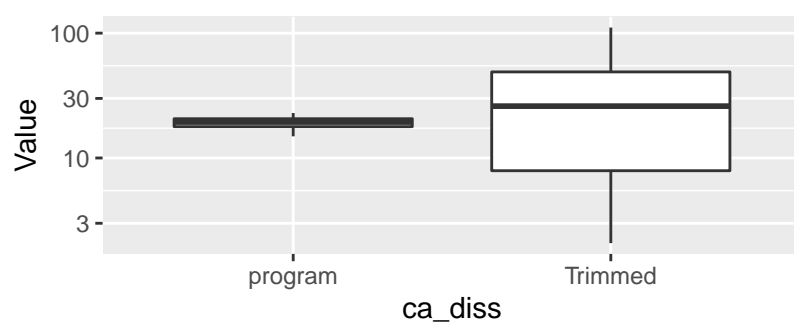
GA\_USGS



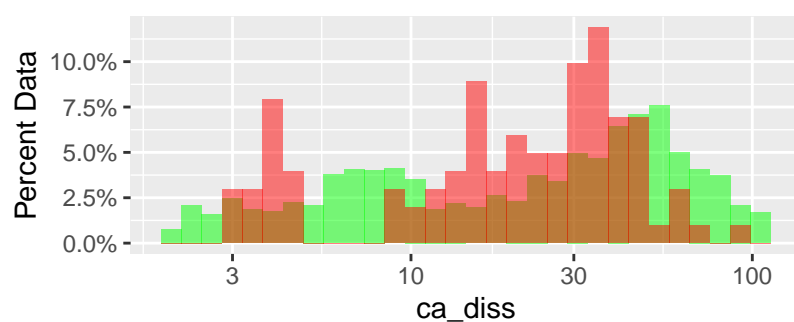
TN\_USGS



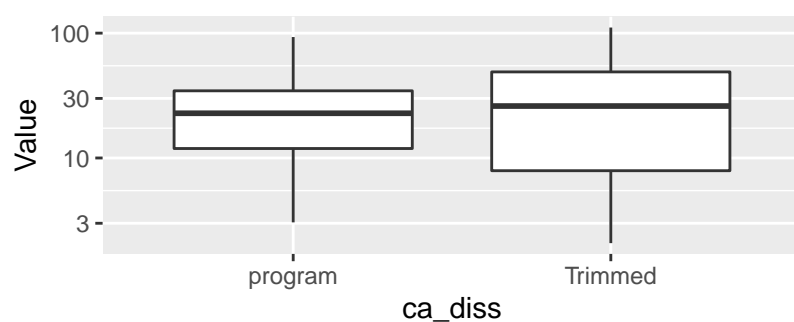
TN\_USGS



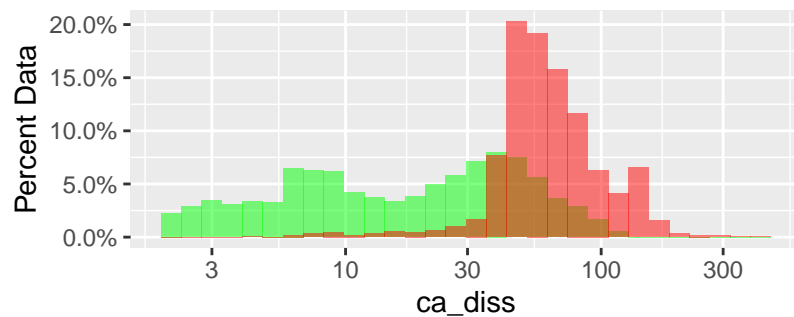
LA\_USGS



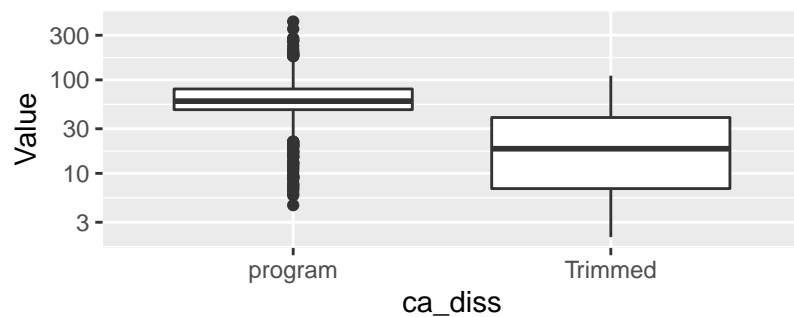
LA\_USGS



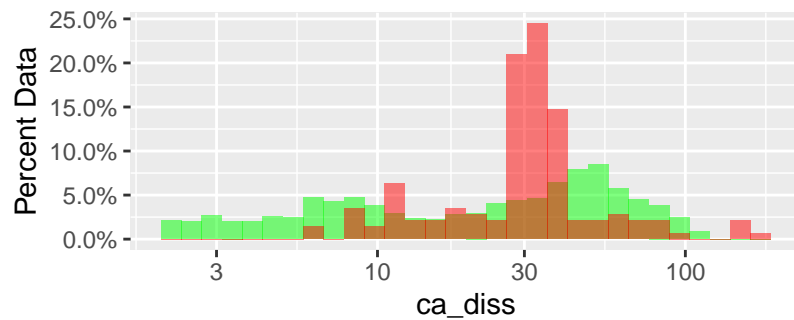
ND\_USGS



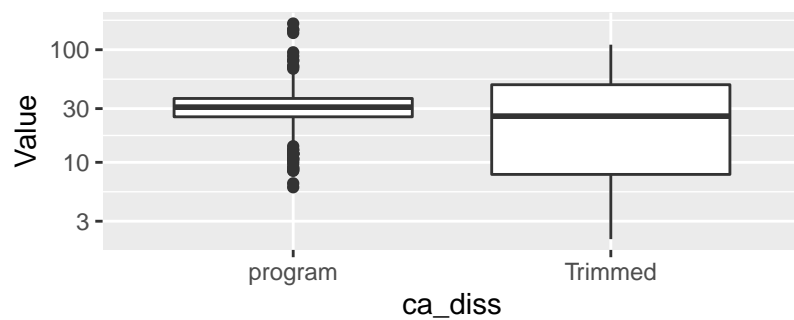
ND\_USGS



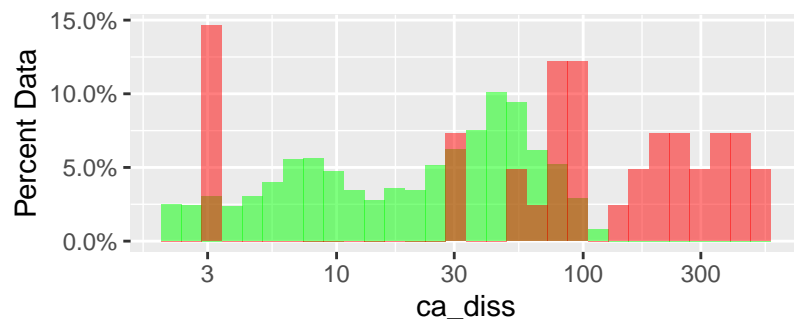
MT\_USGS



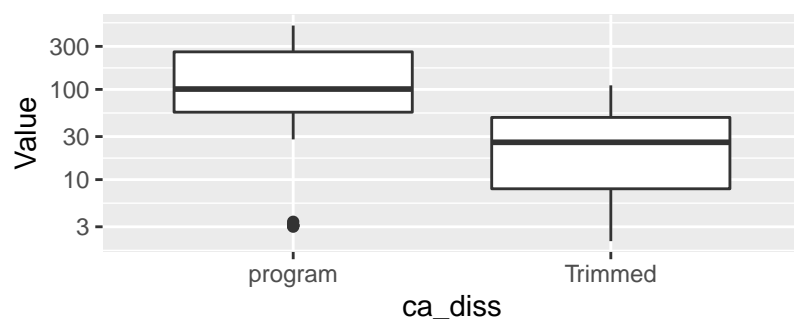
MT\_USGS



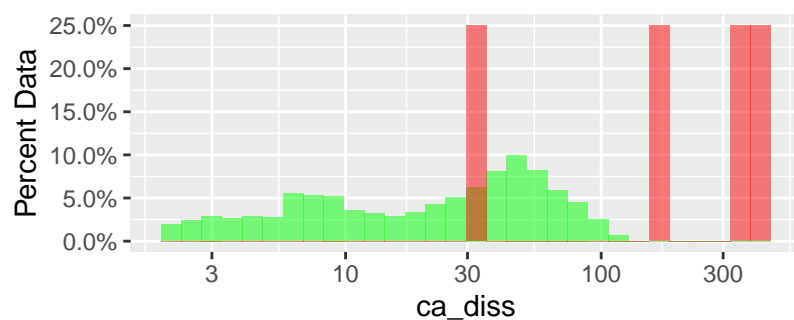
WY\_USGS



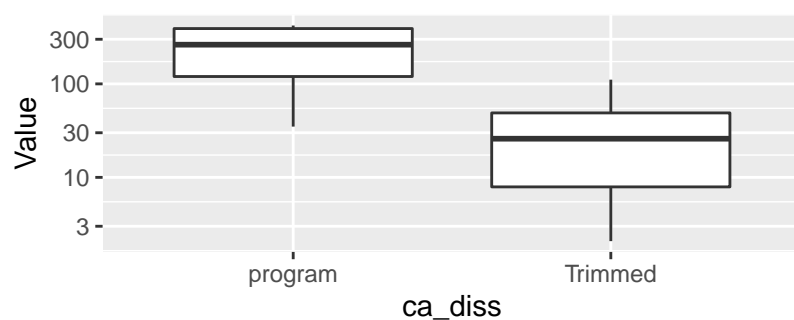
WY\_USGS



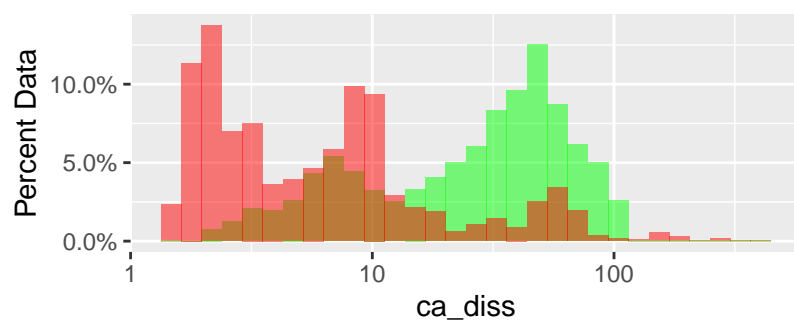
SD\_USGS



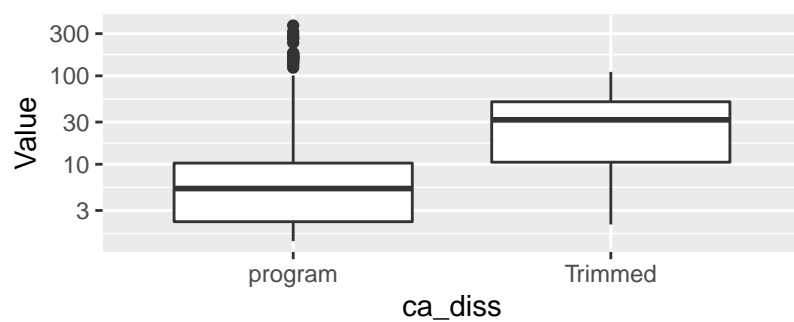
SD\_USGS



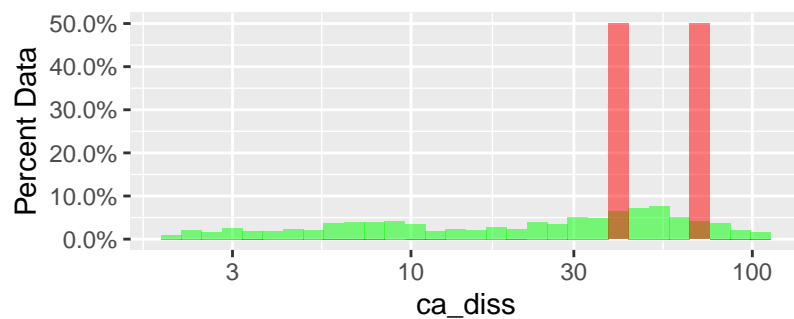
CO\_USGS



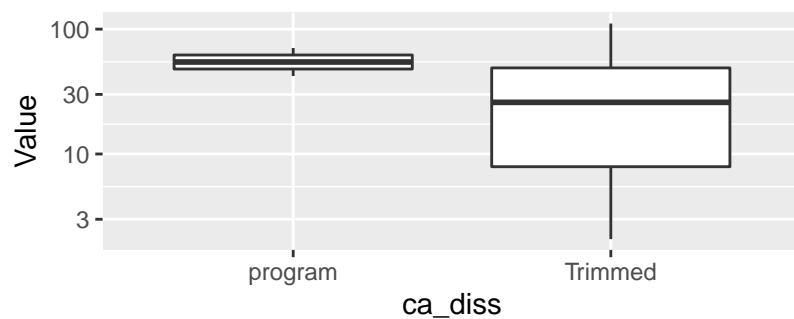
CO\_USGS



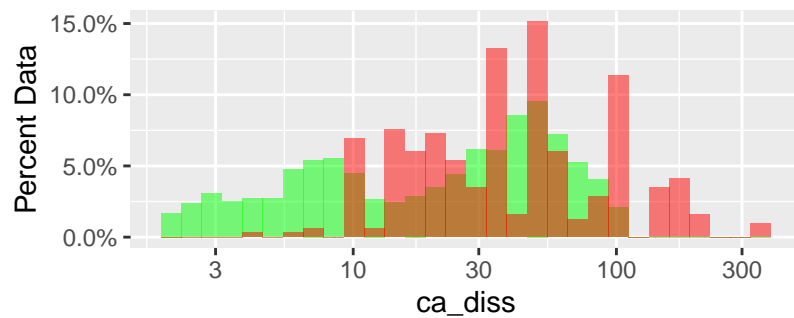
NE\_USGS



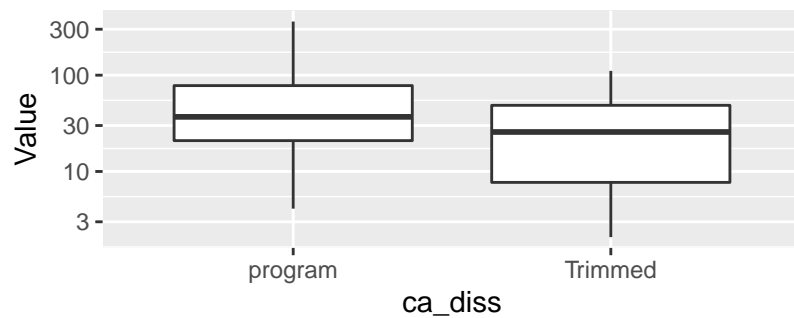
NE\_USGS



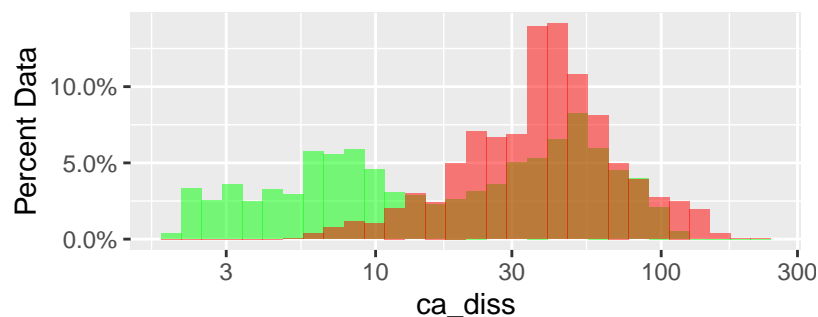
OK\_USGS



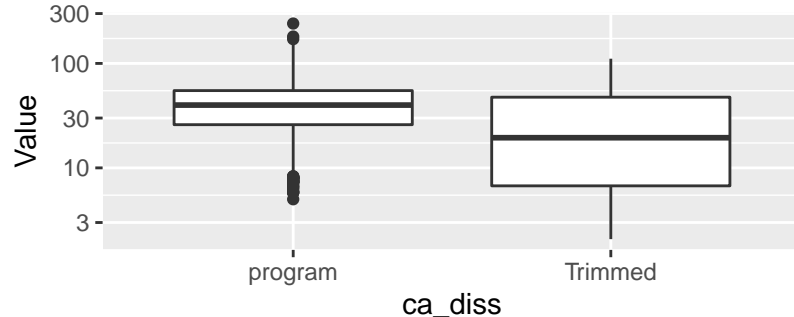
OK\_USGS



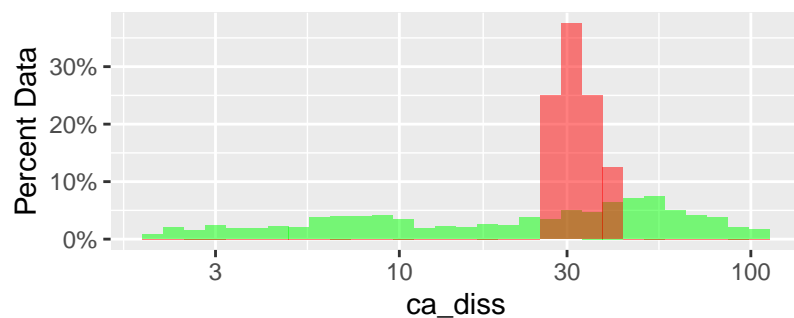
TX\_USGS



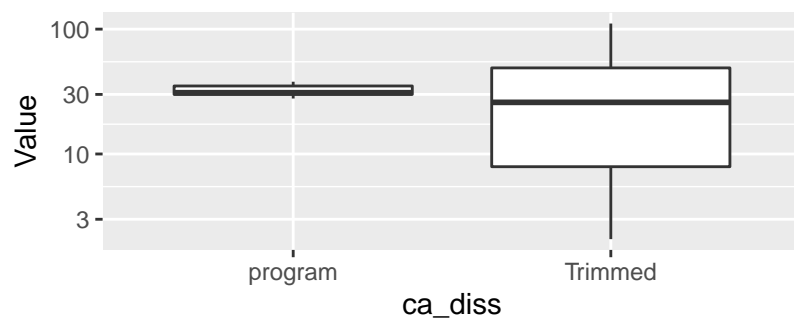
TX\_USGS



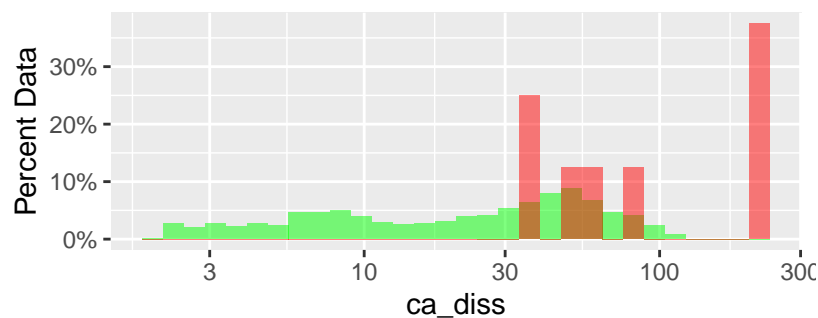
NM\_USGS



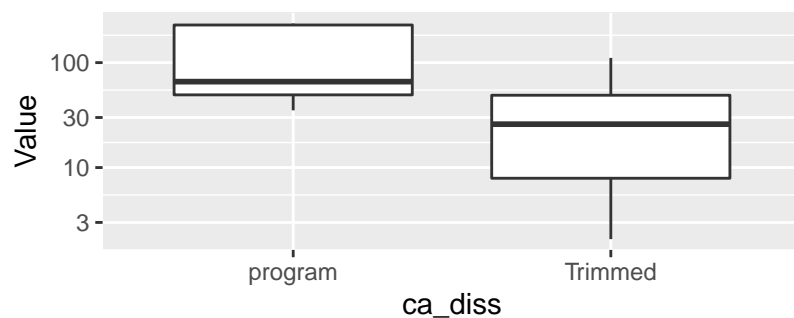
NM\_USGS



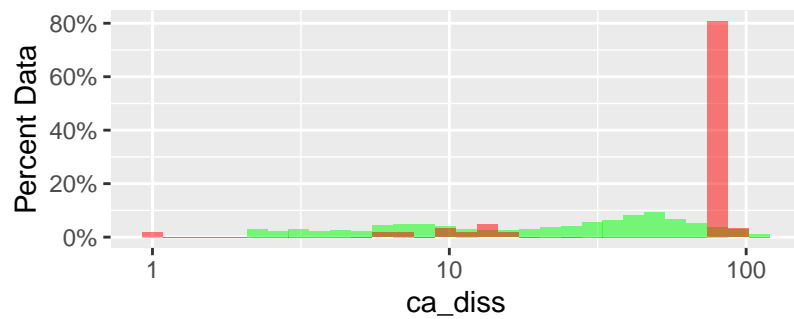
UT\_USGS



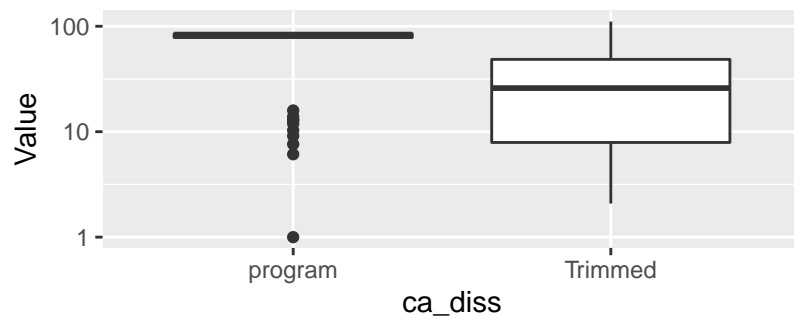
UT\_USGS



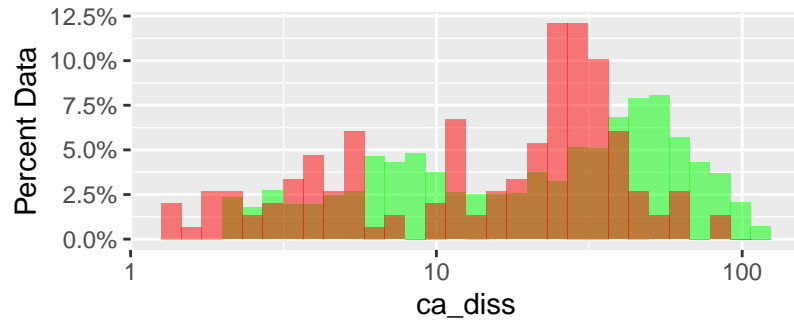
NV\_USGS



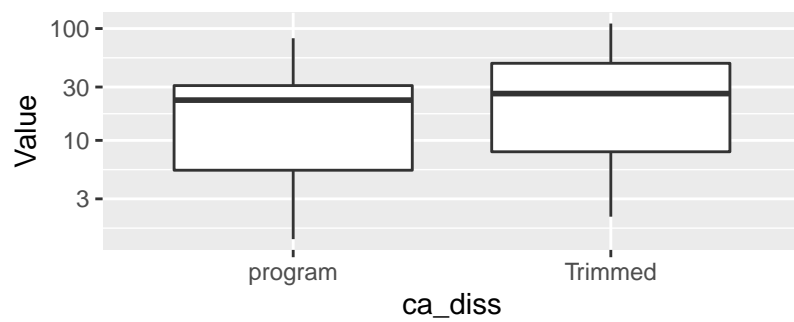
NV\_USGS



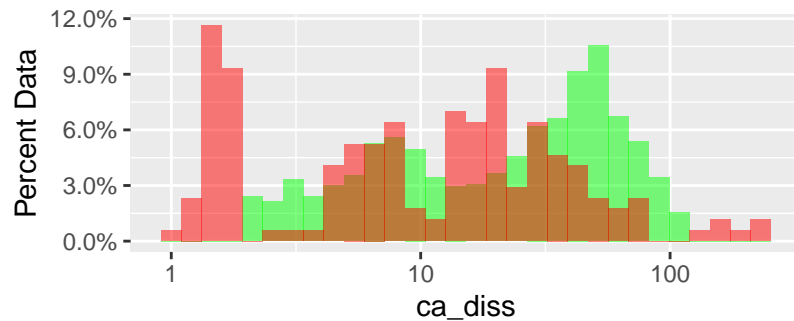
CA\_USGS



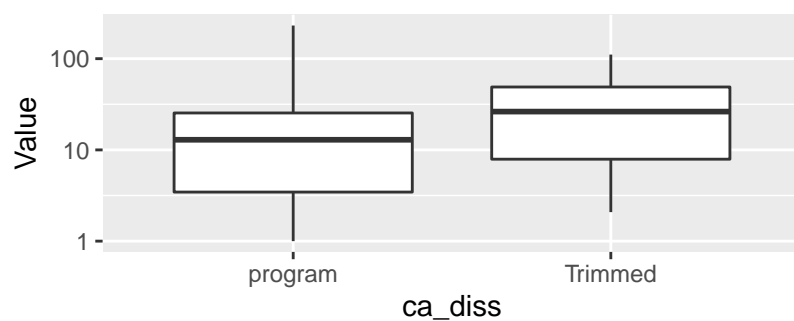
CA\_USGS



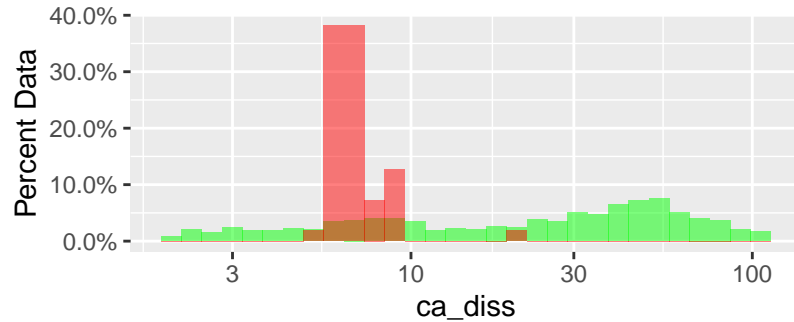
WA\_USGS



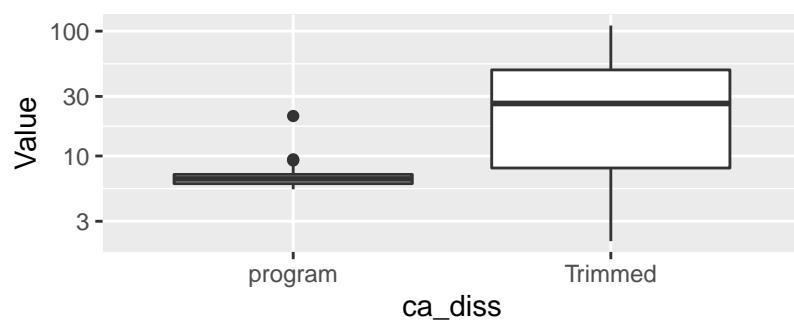
WA\_USGS



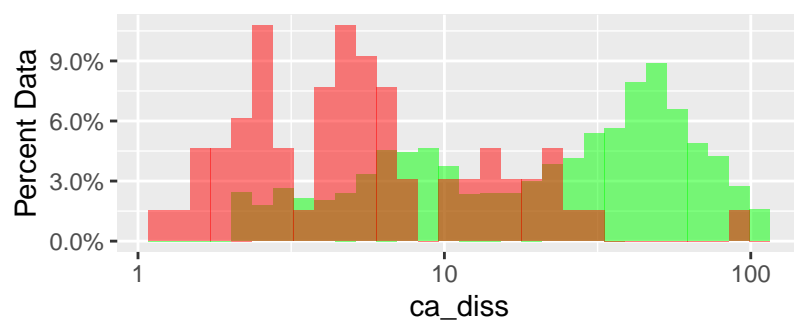
ID\_USGS



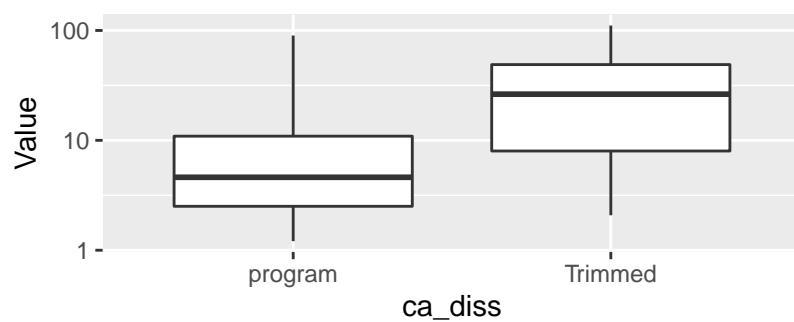
ID\_USGS



OR\_USGS

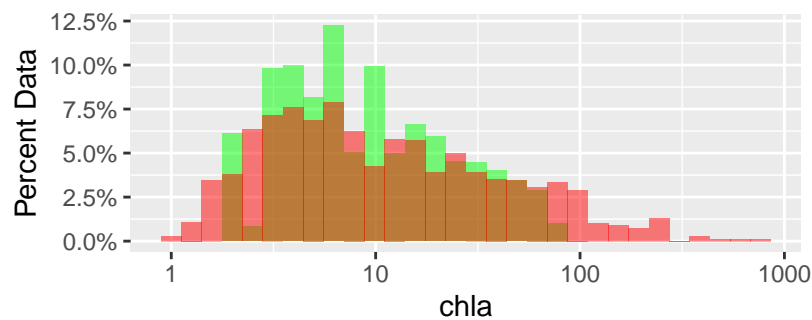


OR\_USGS

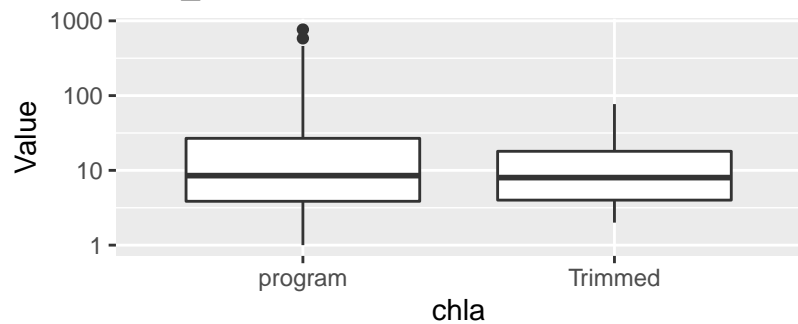




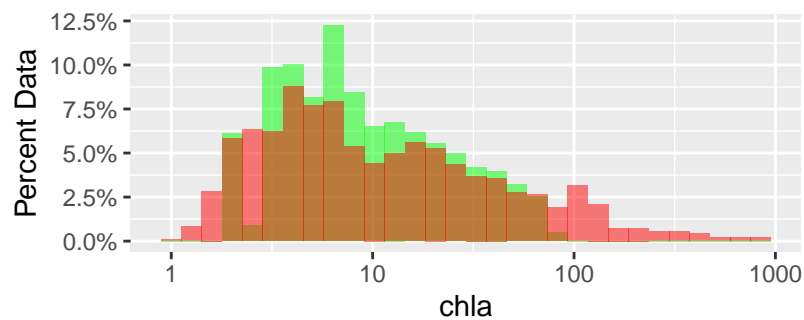
EPA\_NLA2012



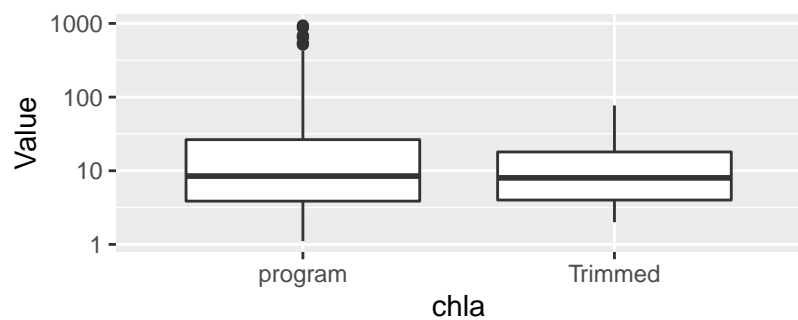
EPA\_NLA2012



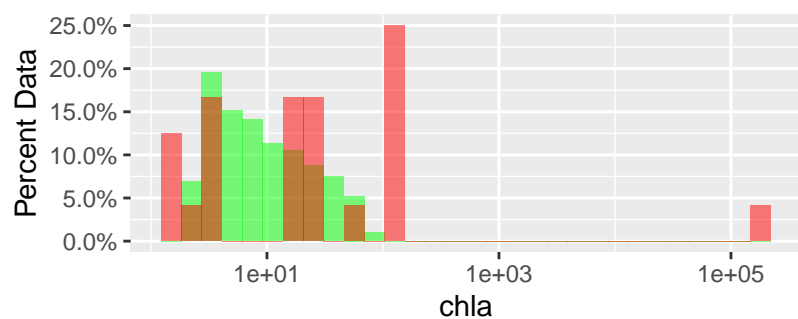
EPA\_NLA2007



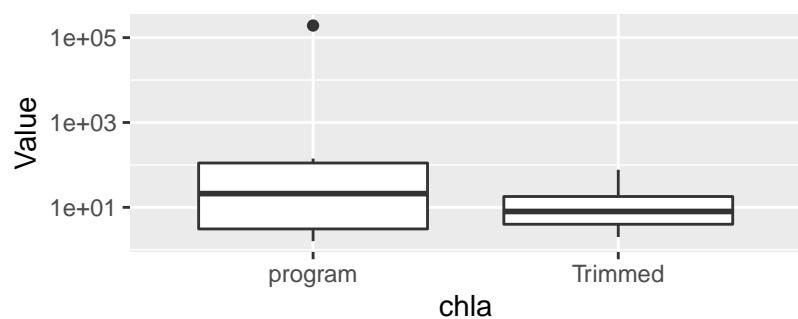
EPA\_NLA2007



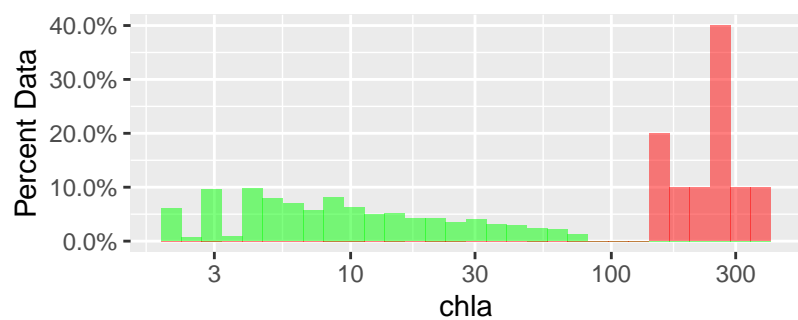
SD\_USGS



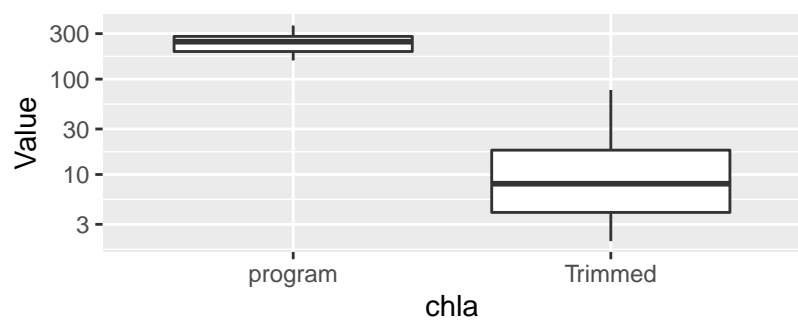
SD\_USGS



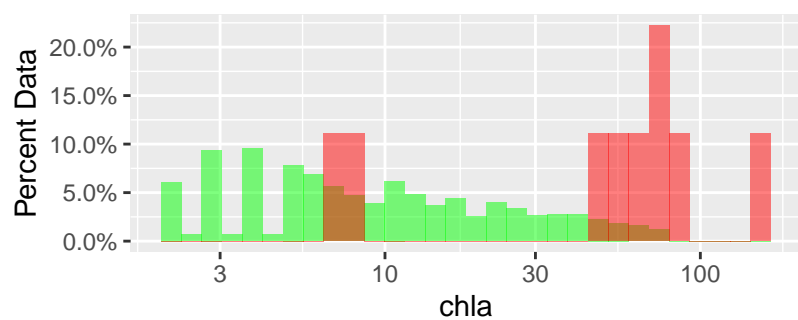
OH\_USGS



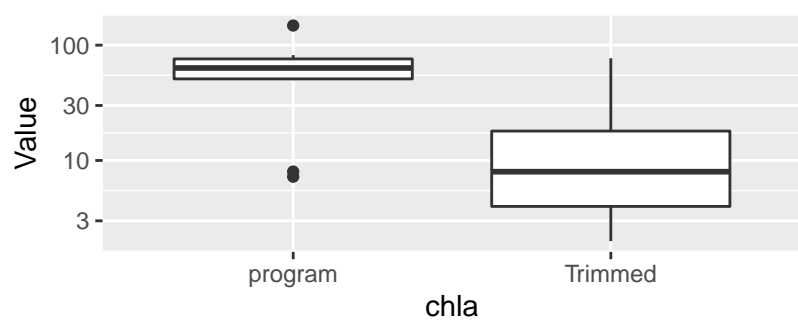
OH\_USGS



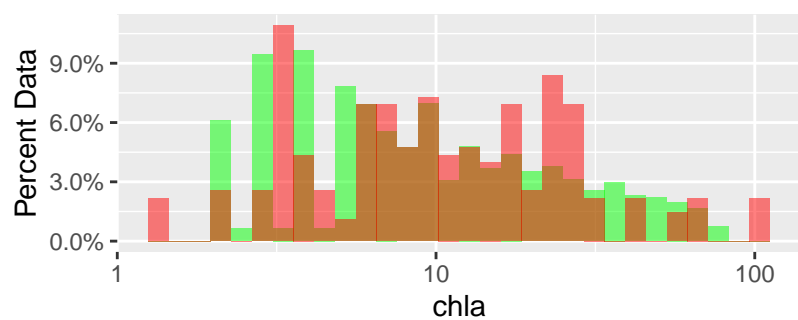
IL\_USGS



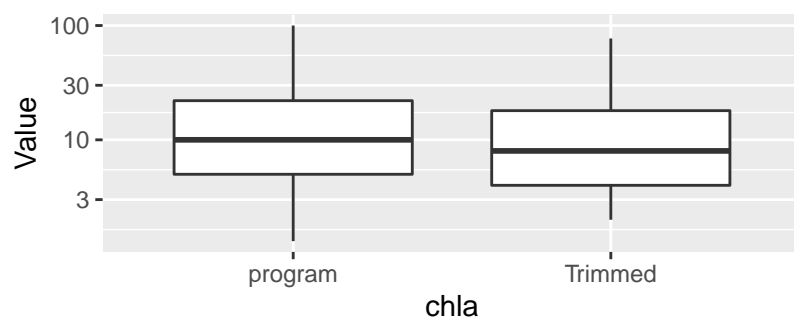
IL\_USGS



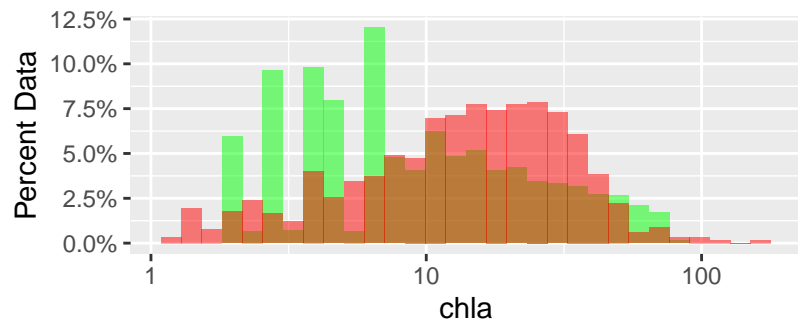
IA\_USGS



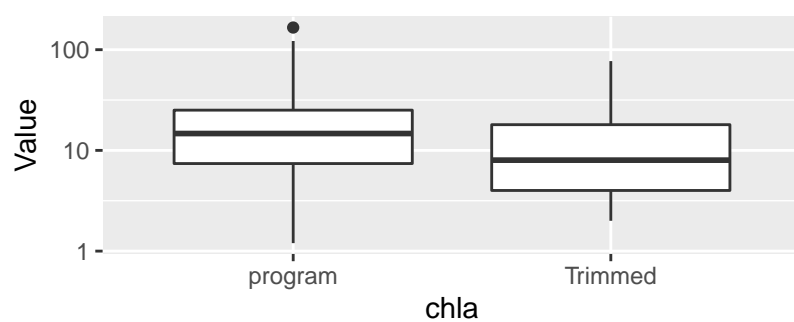
IA\_USGS



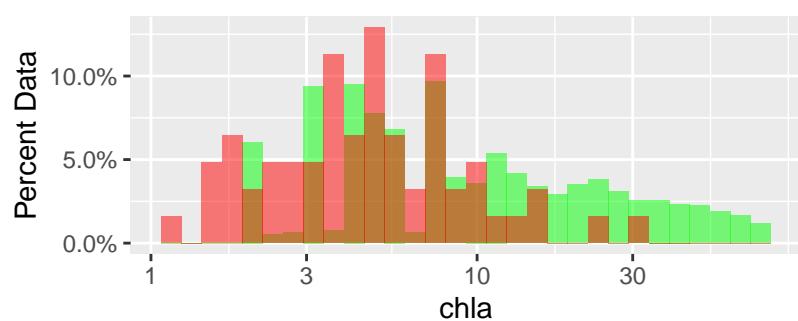
NC\_USGS



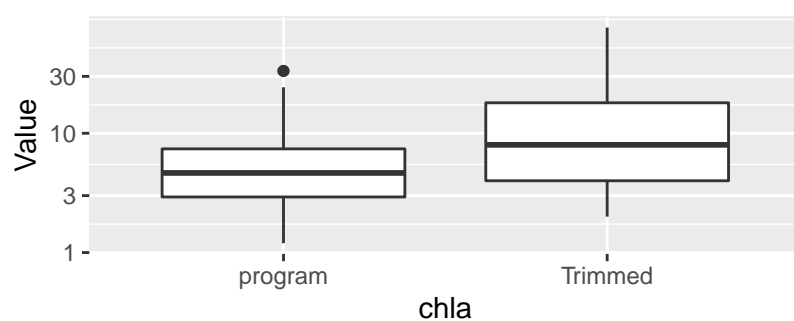
NC\_USGS



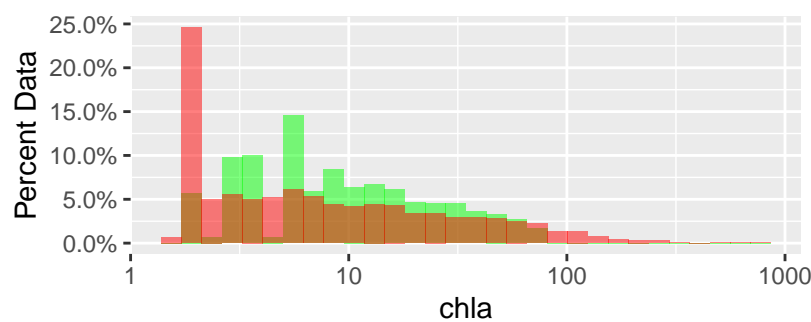
GA\_USGS



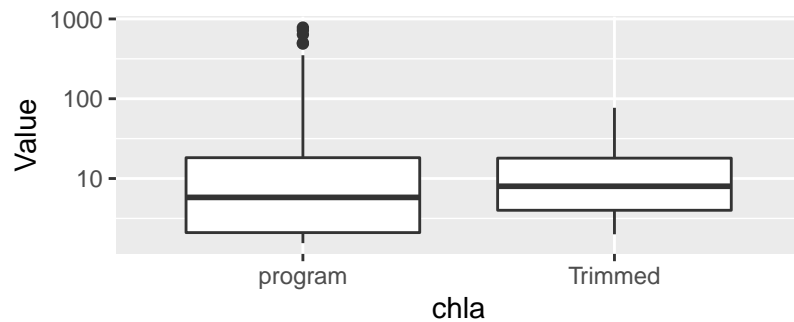
GA\_USGS



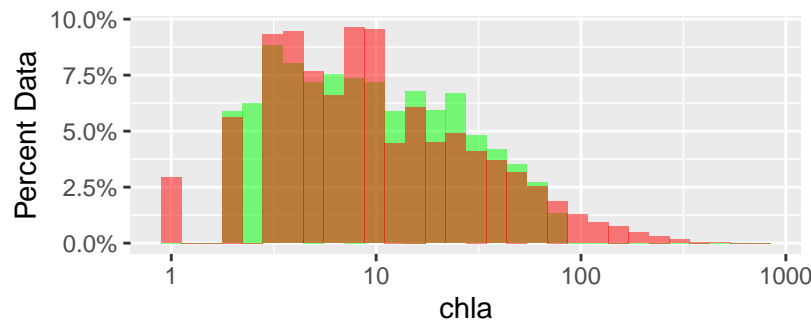
FL\_DEP\_FWMP



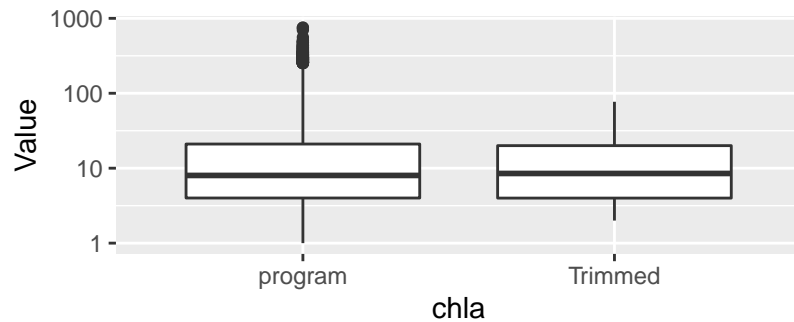
FL\_DEP\_FWMP

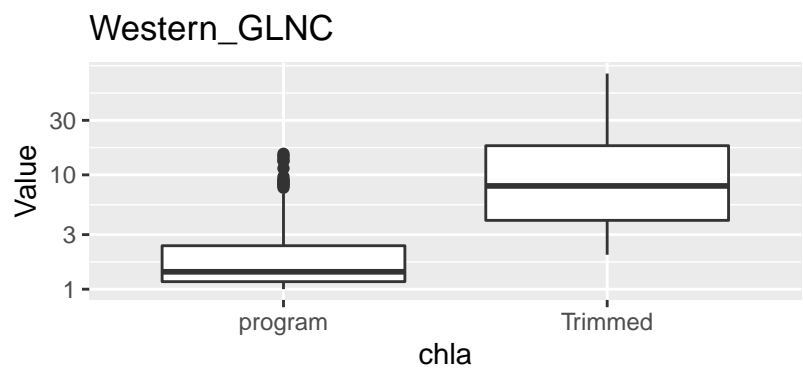
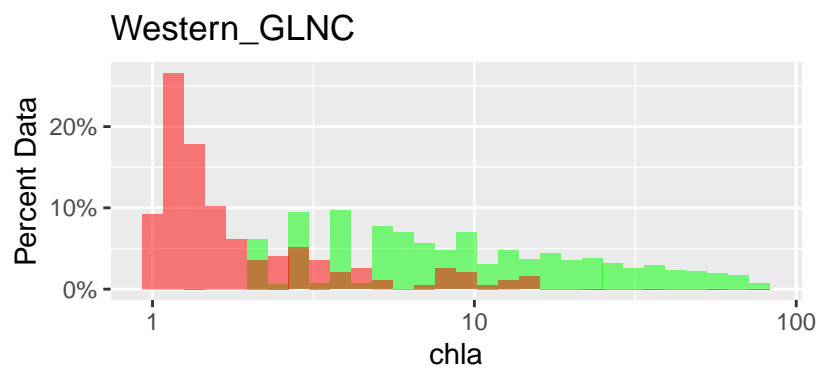
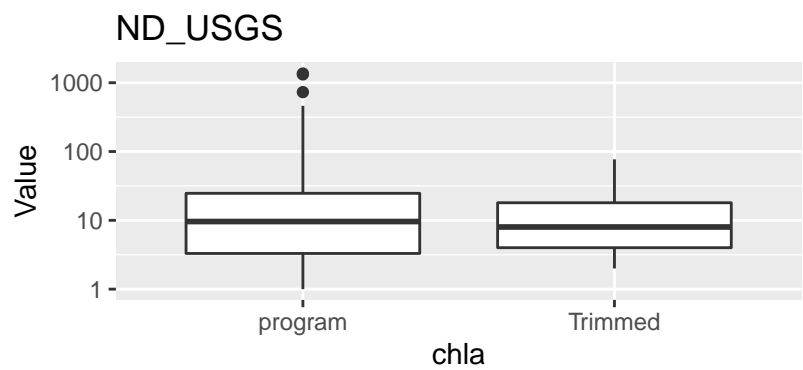
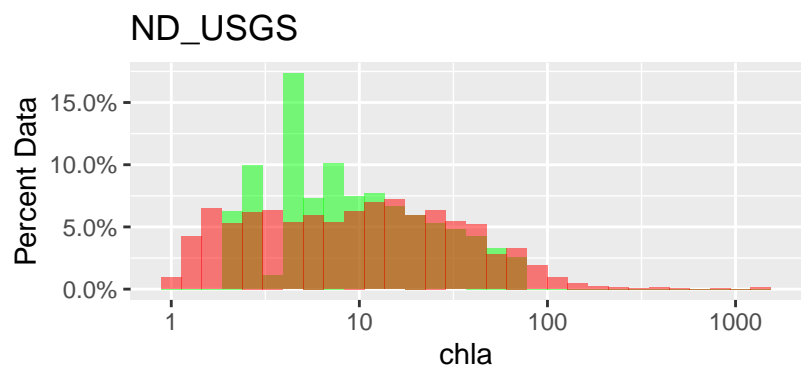
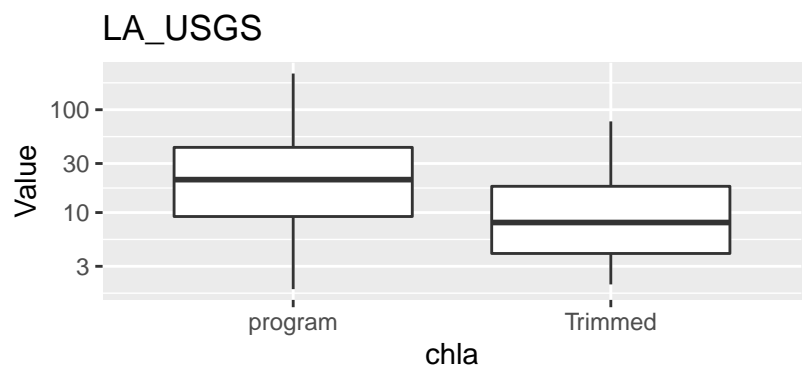
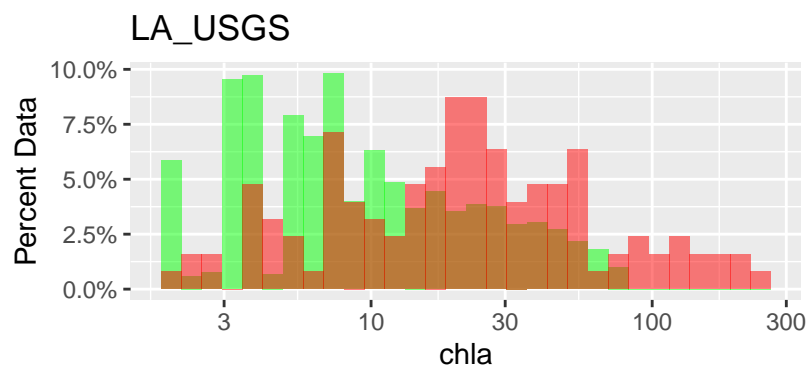
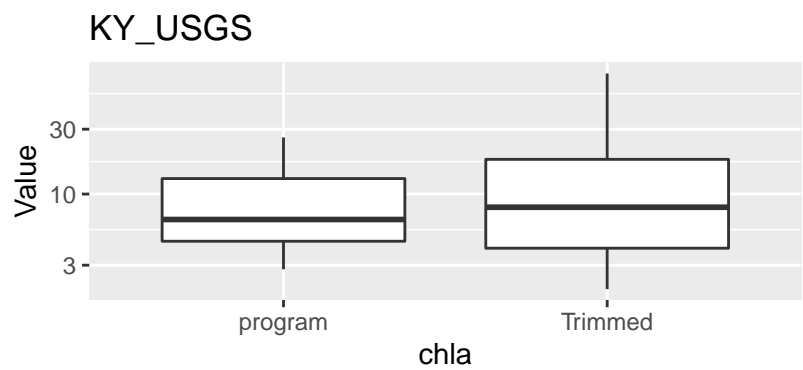
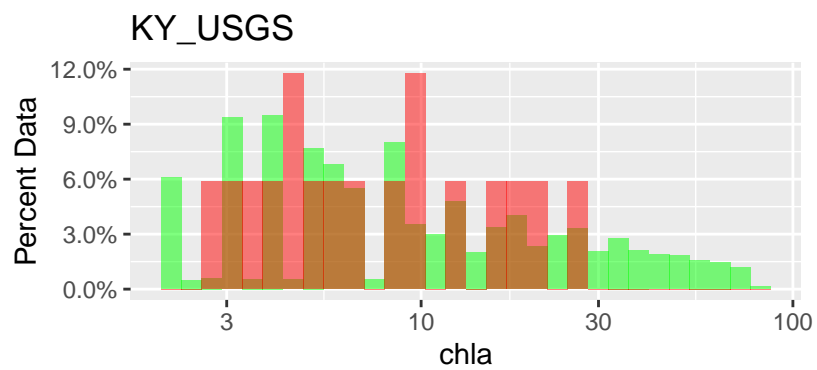
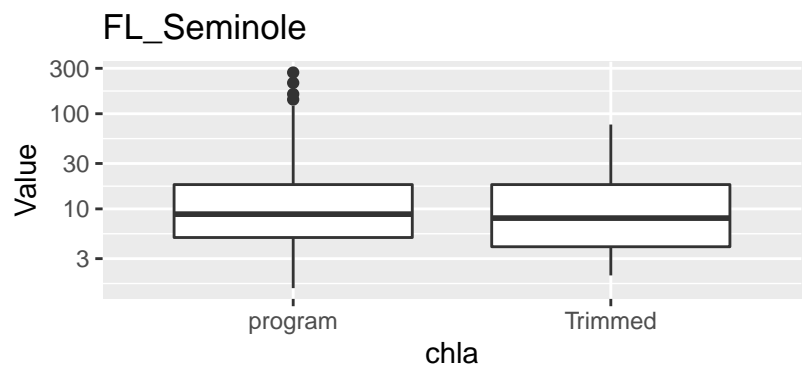
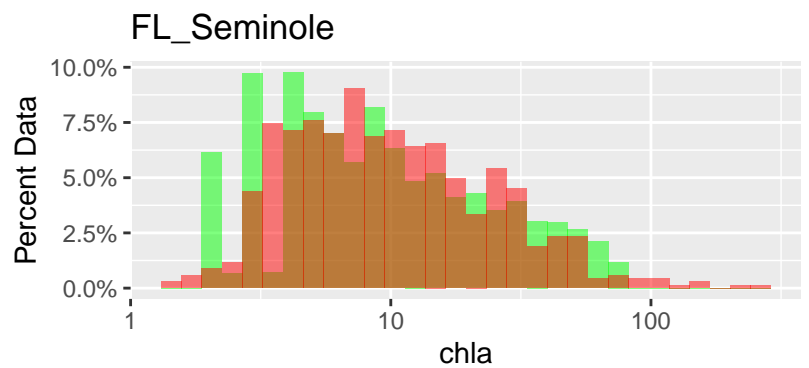


FL\_LAKEWATCH

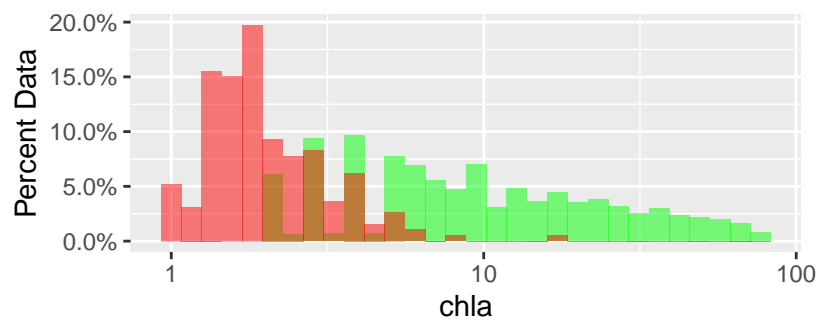


FL\_LAKEWATCH

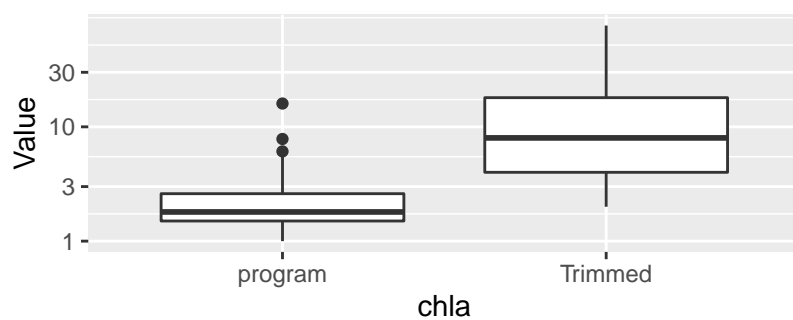




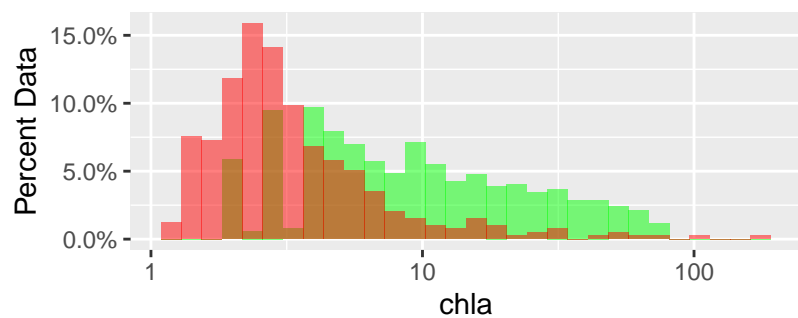
MT\_USGS



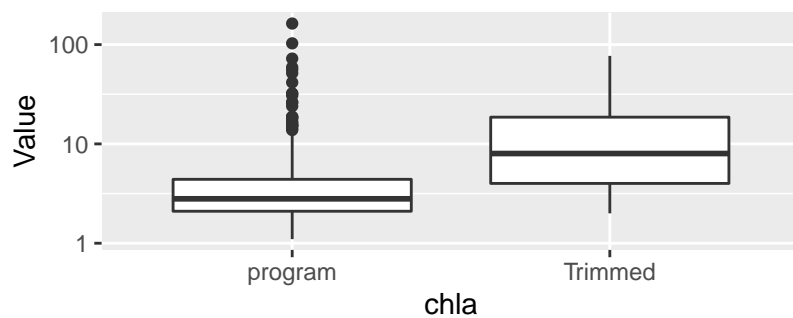
MT\_USGS



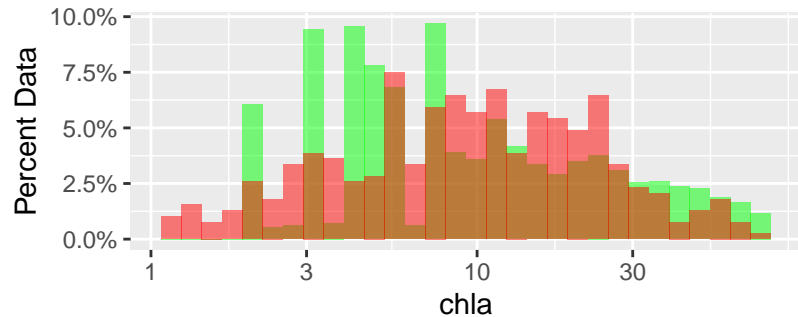
CO\_USGS



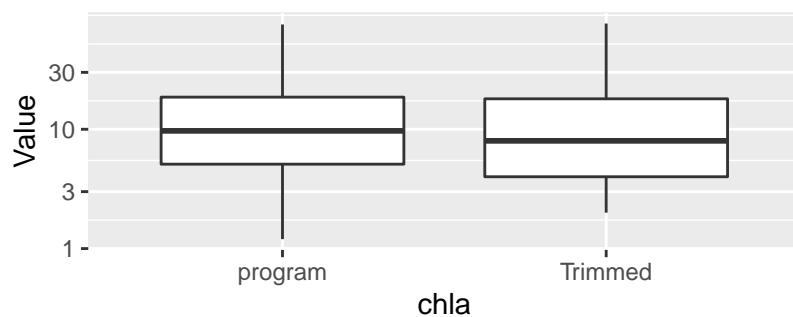
CO\_USGS



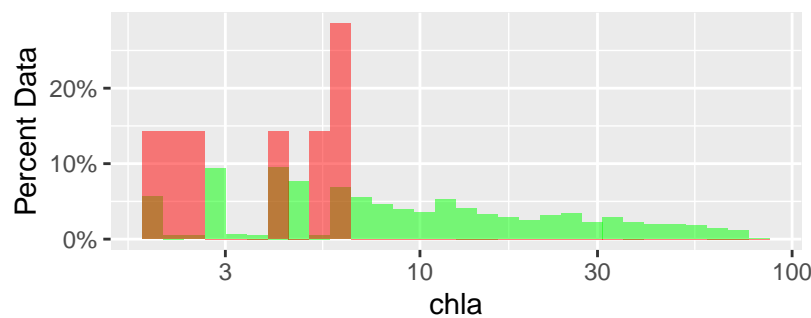
TX\_USGS



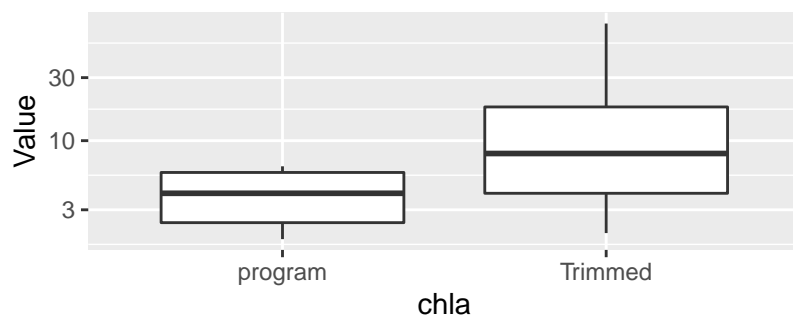
TX\_USGS



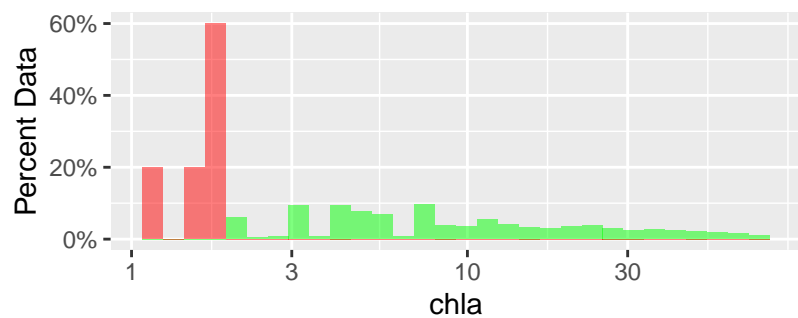
NM\_USGS



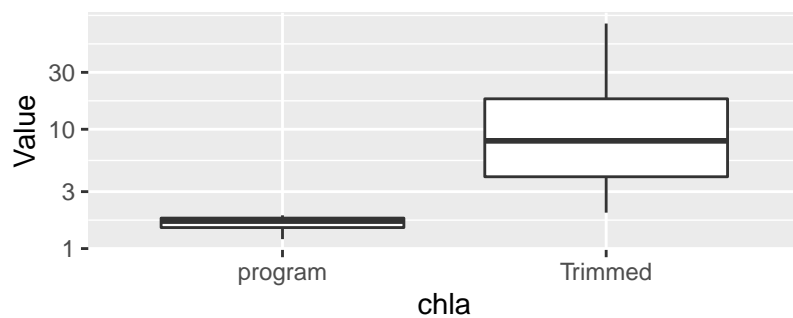
NM\_USGS



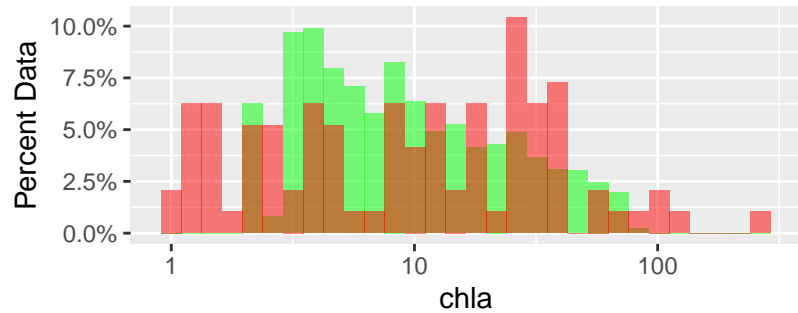
WY\_USGS



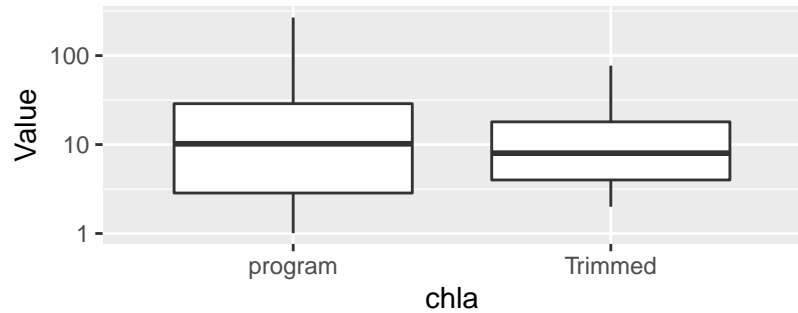
WY\_USGS



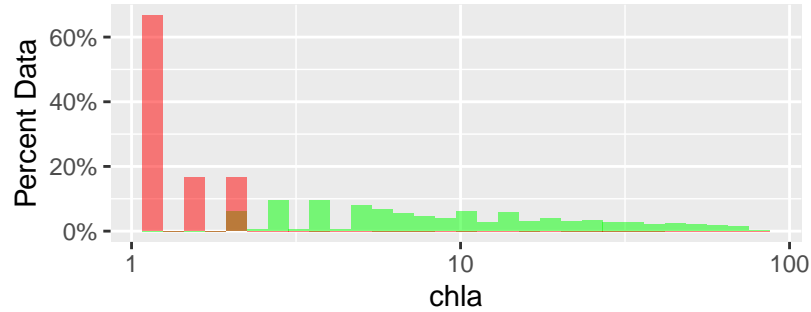
UT\_USGS



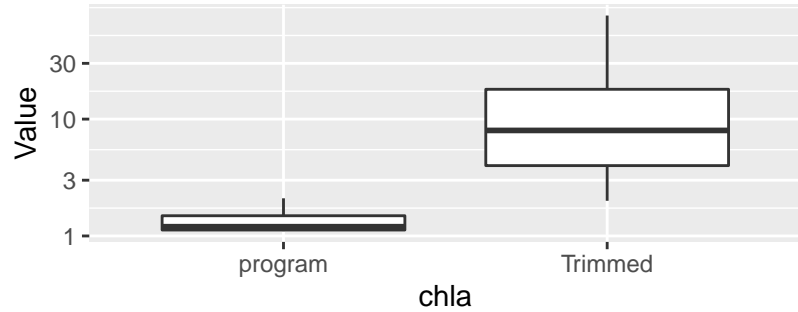
UT\_USGS



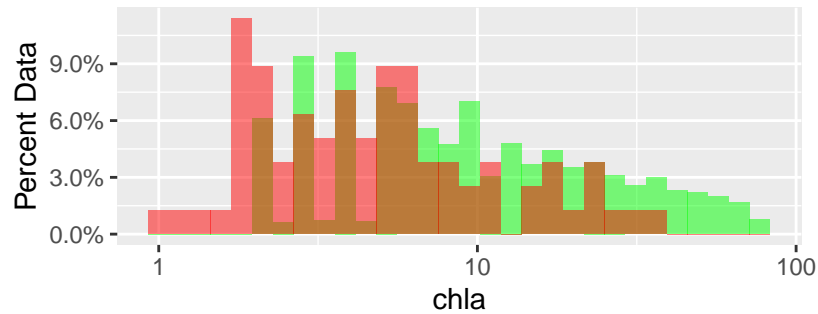
NV\_USGS



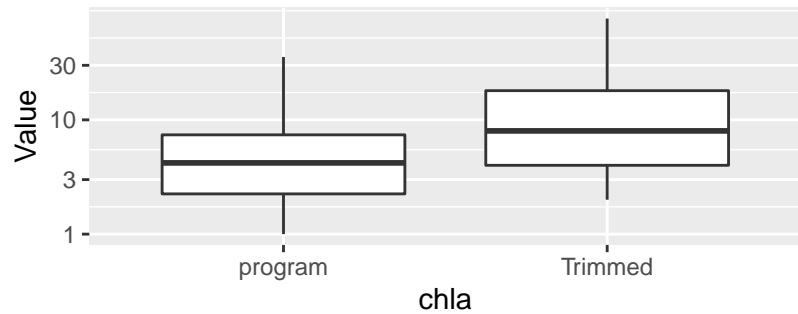
NV\_USGS



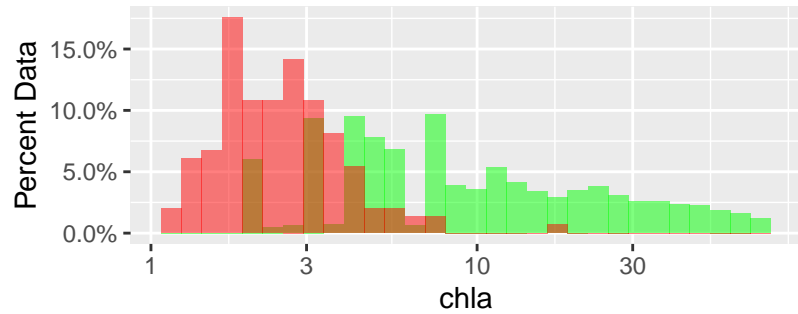
CA\_USGS



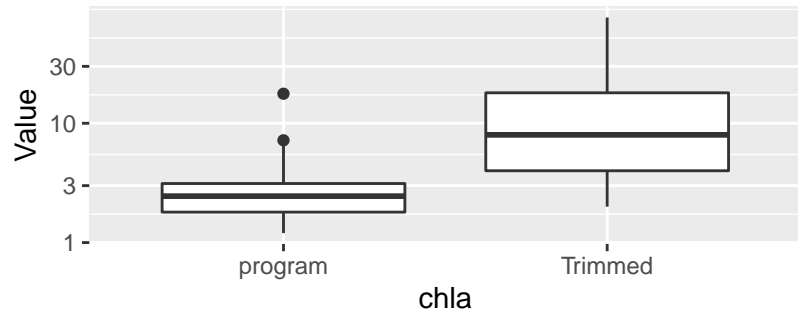
CA\_USGS



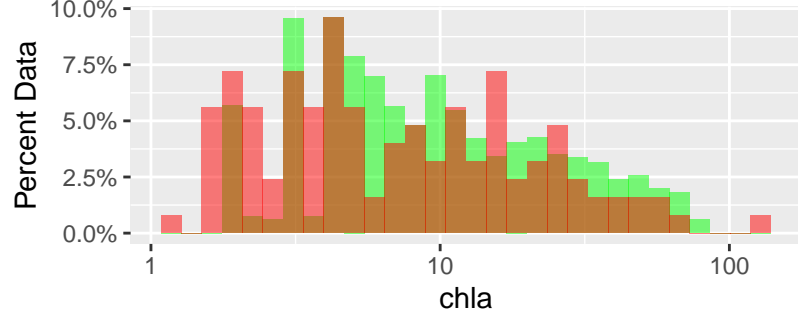
ID\_USGS



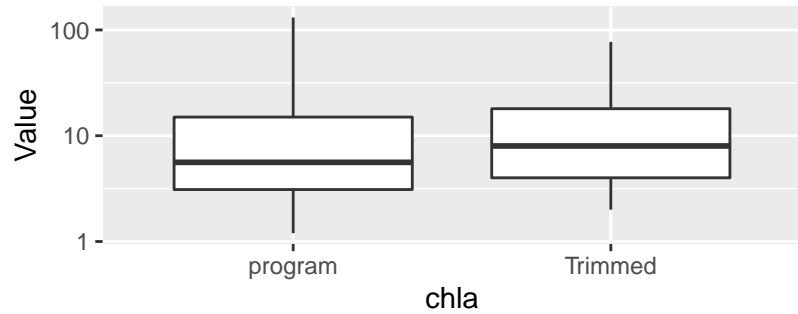
ID\_USGS



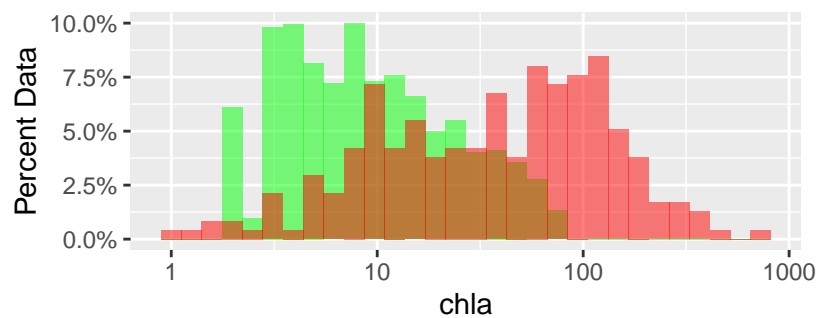
WA\_USGS



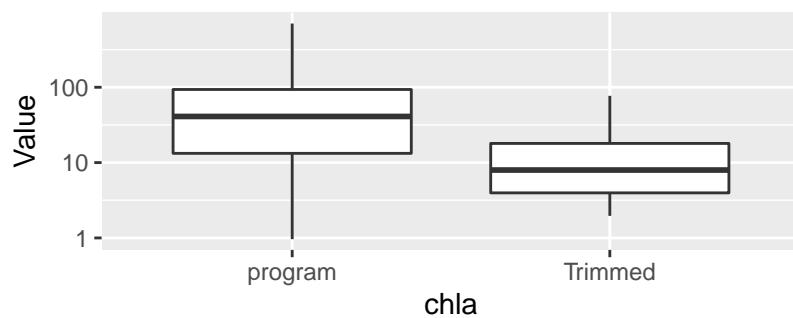
WA\_USGS



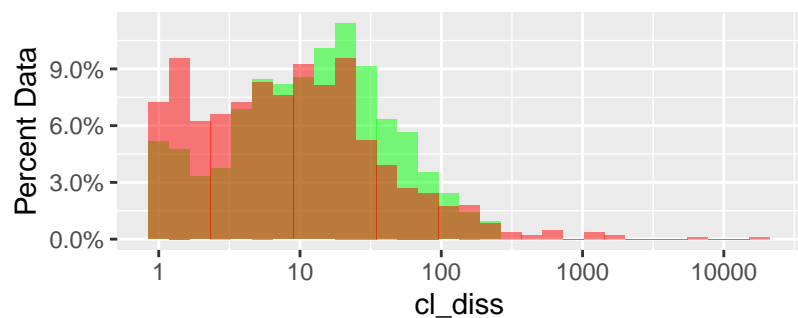
OR\_USGS



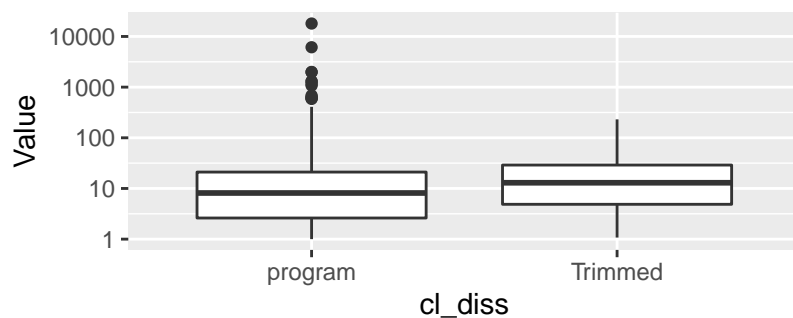
OR\_USGS



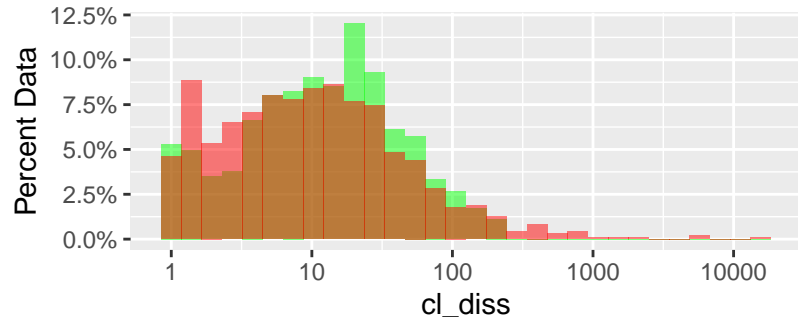
EPA\_NLA2012



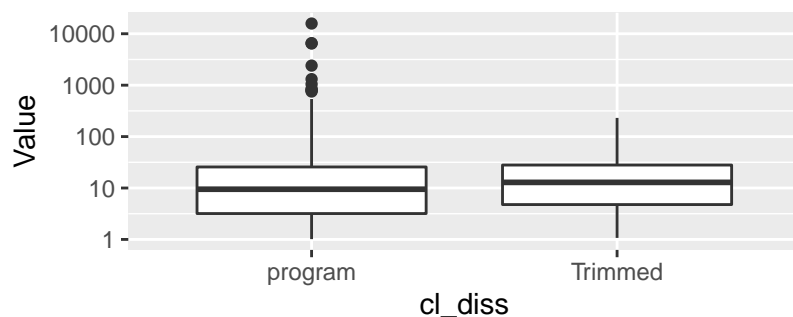
EPA\_NLA2012



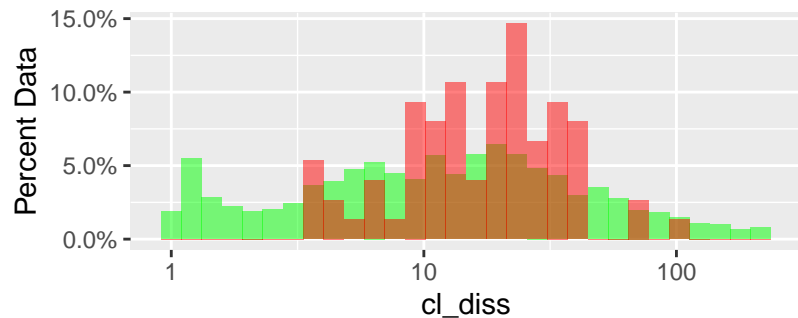
EPA\_NLA2007



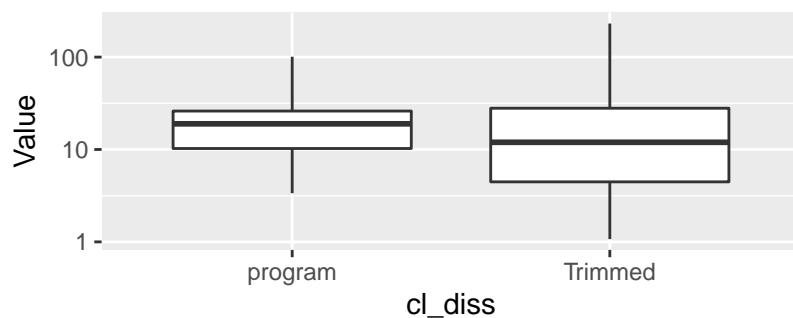
EPA\_NLA2007



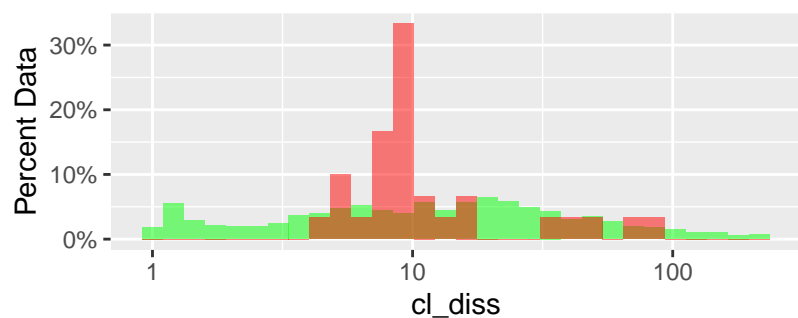
OH\_USGS



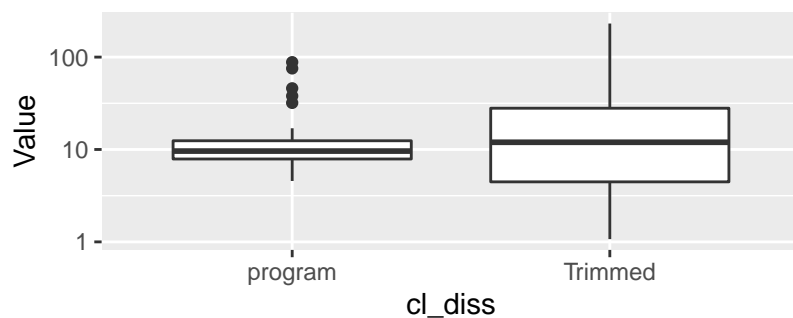
OH\_USGS



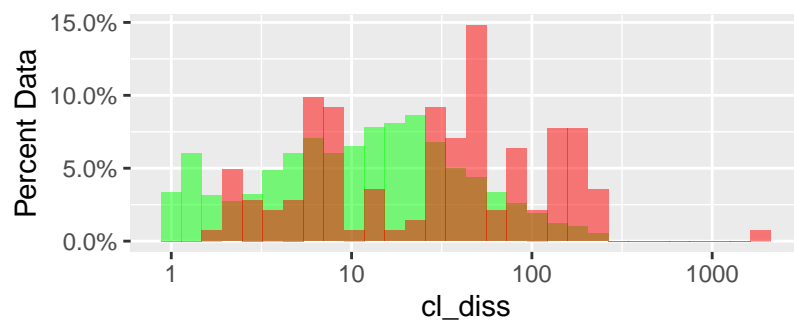
IL\_USGS



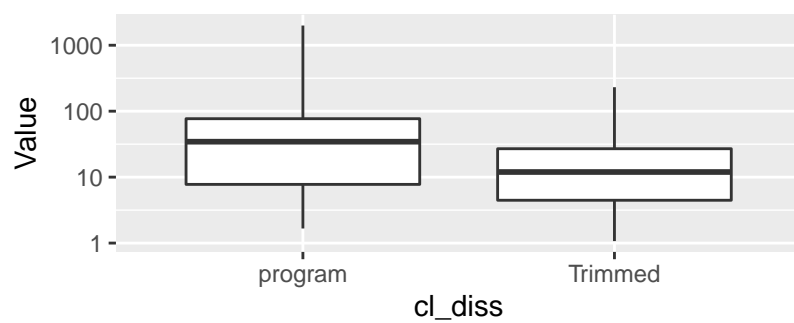
IL\_USGS



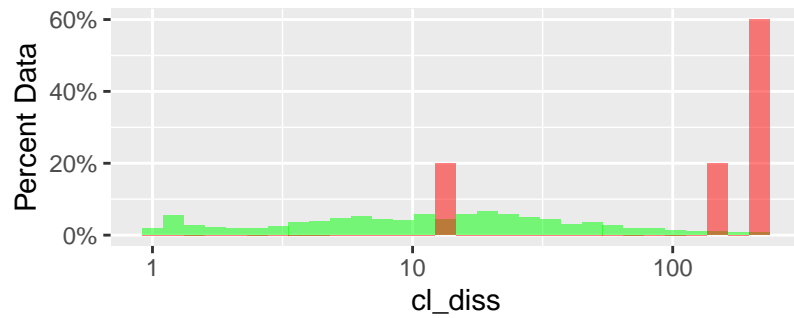
KS\_USGS



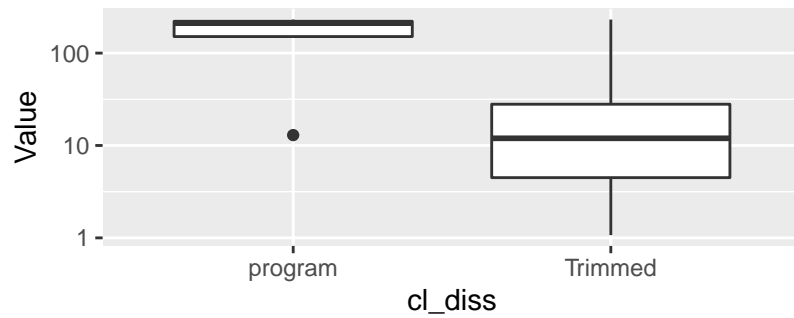
KS\_USGS



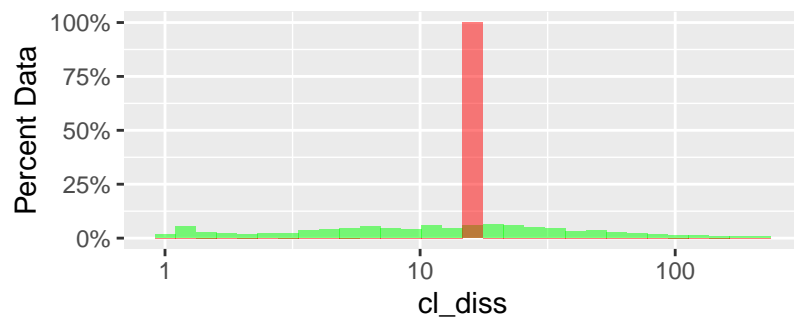
SD\_USGS



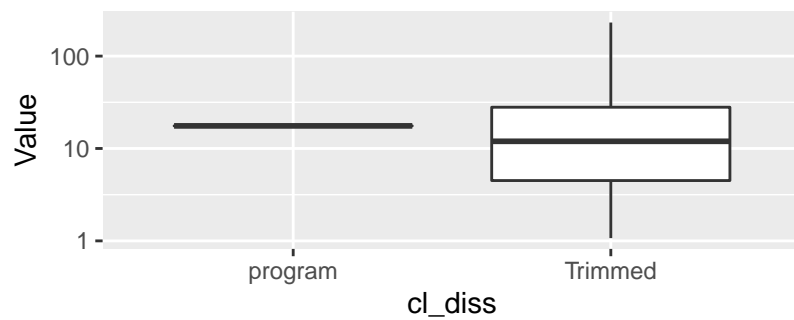
SD\_USGS



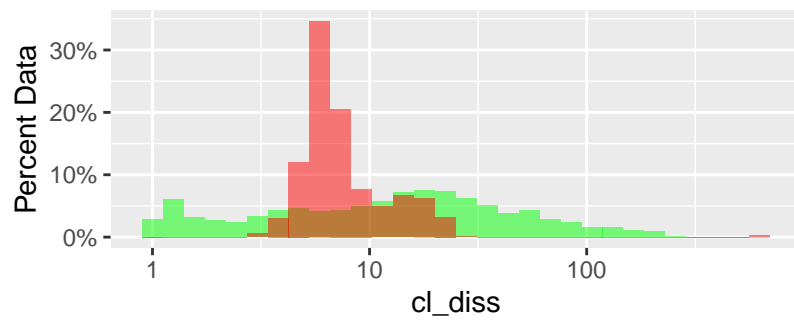
IA\_USGS



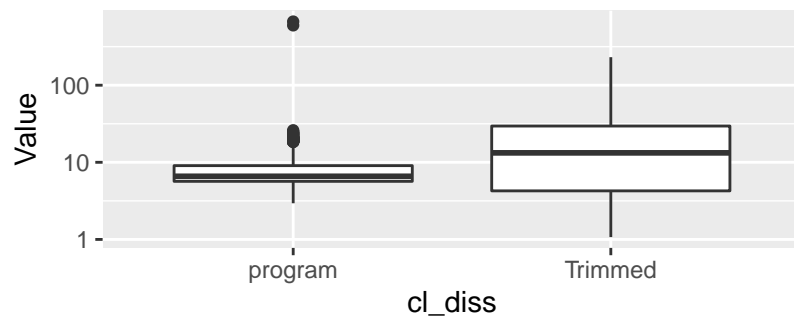
IA\_USGS



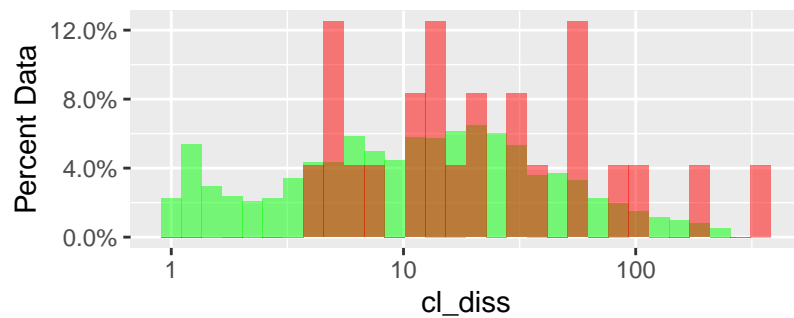
NC\_USGS



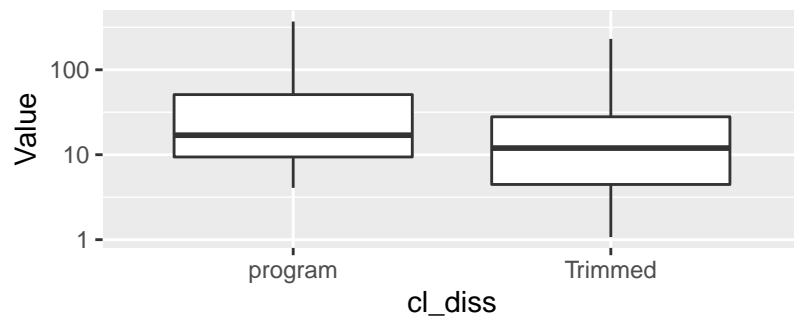
NC\_USGS



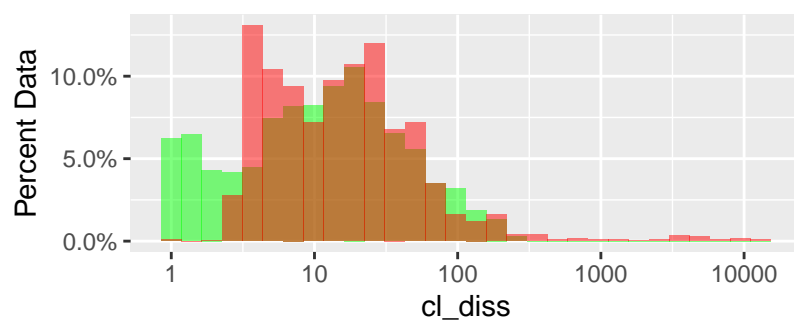
GA\_USGS



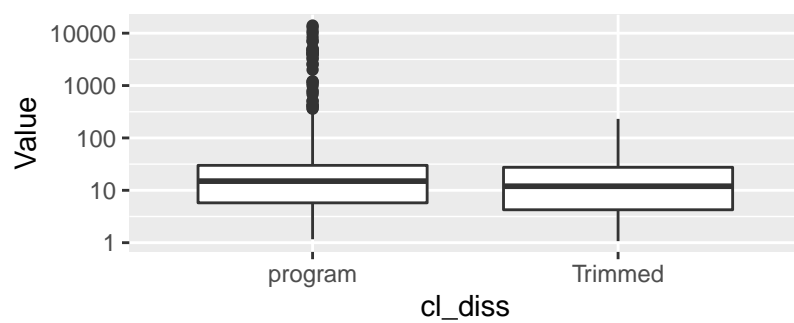
GA\_USGS



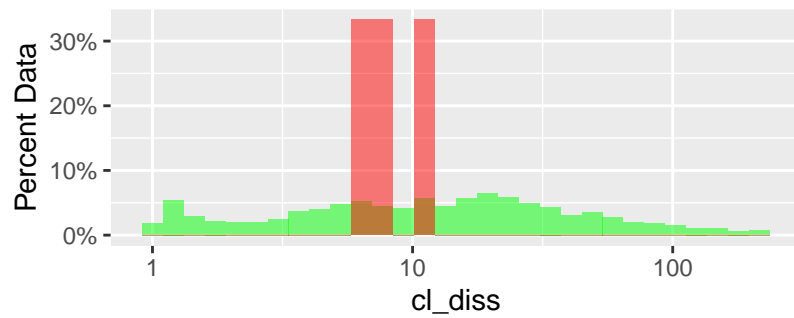
FL\_DEP\_FWMP



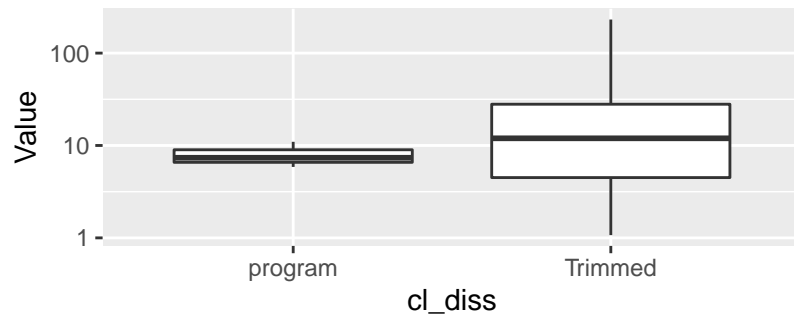
FL\_DEP\_FWMP



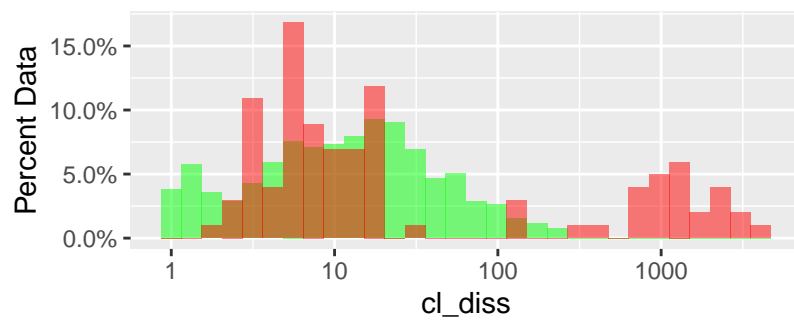
TN\_USGS



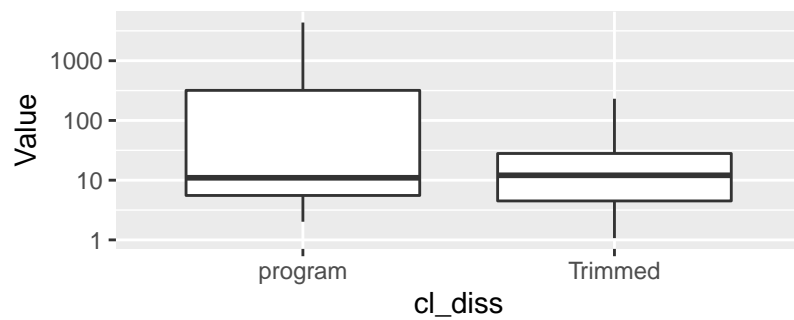
TN\_USGS



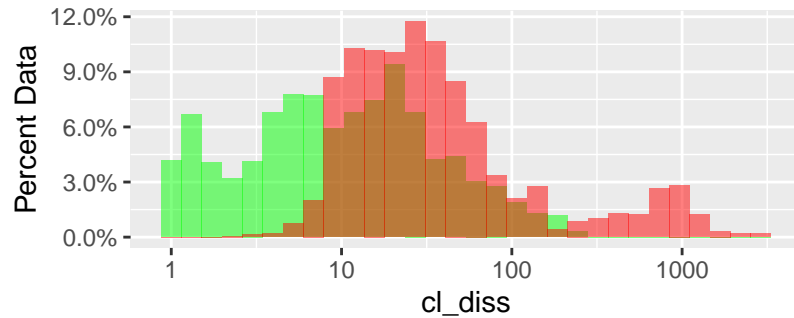
LA\_USGS



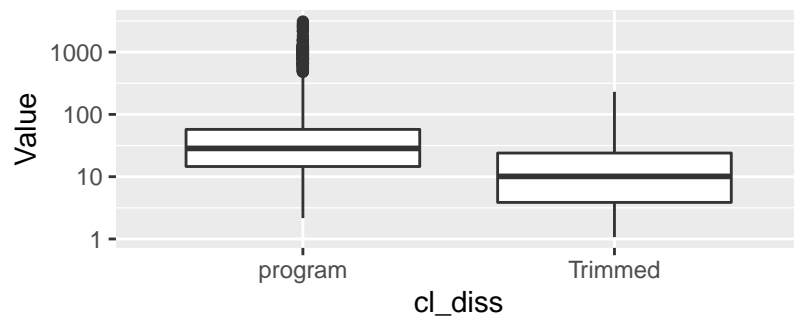
LA\_USGS



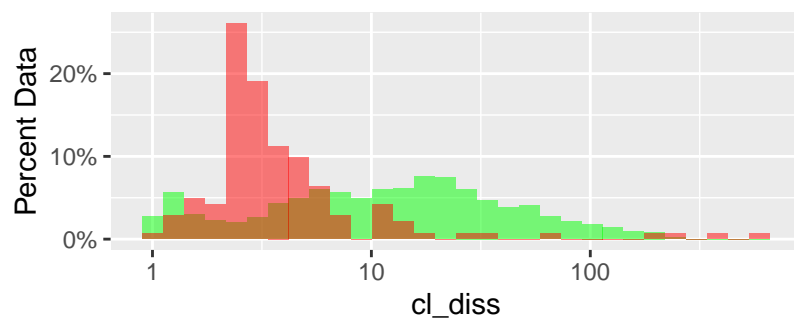
ND\_USGS



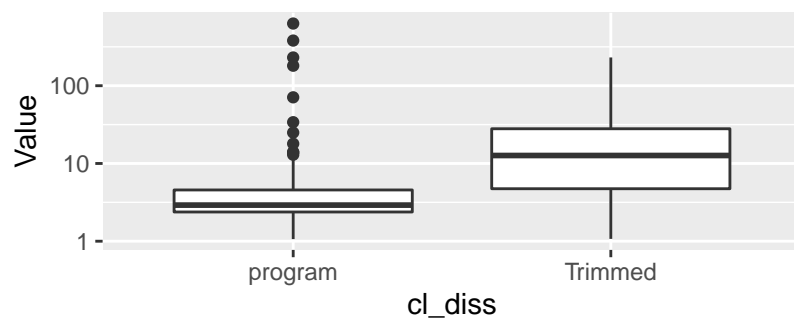
ND\_USGS



MT\_USGS

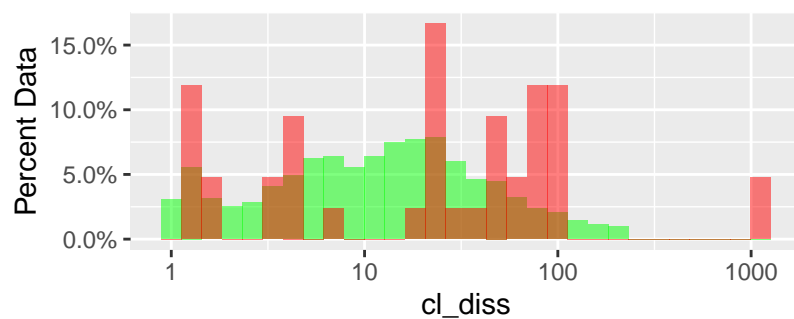


MT\_USGS

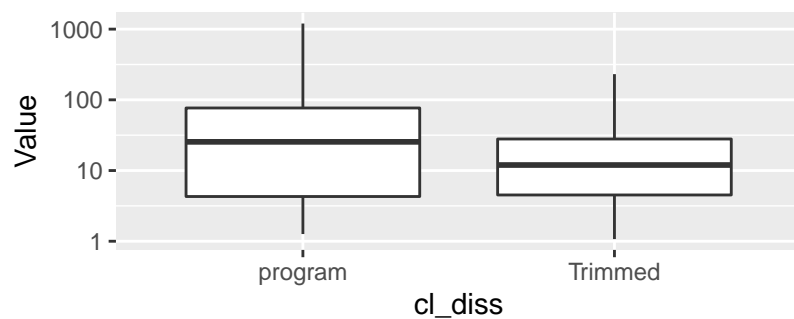




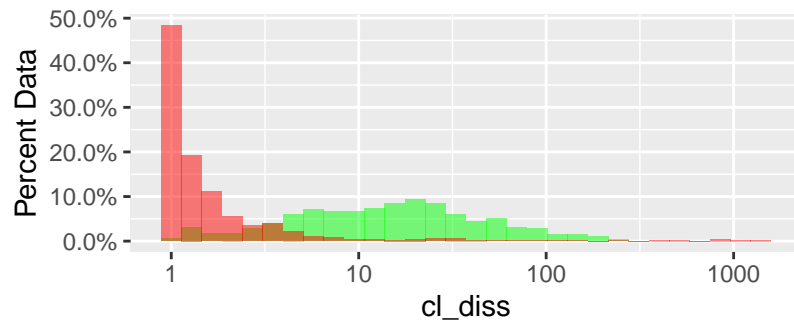
WY\_USGS



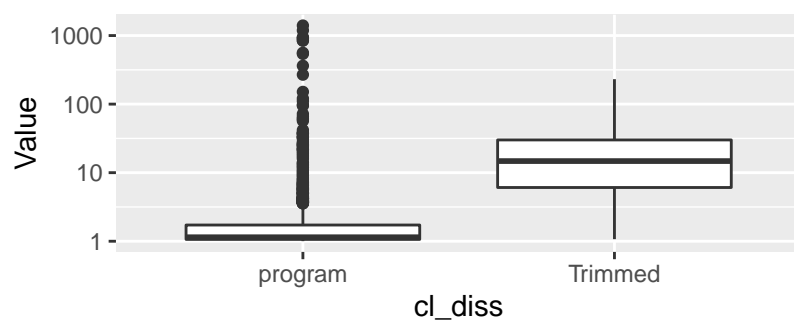
WY\_USGS



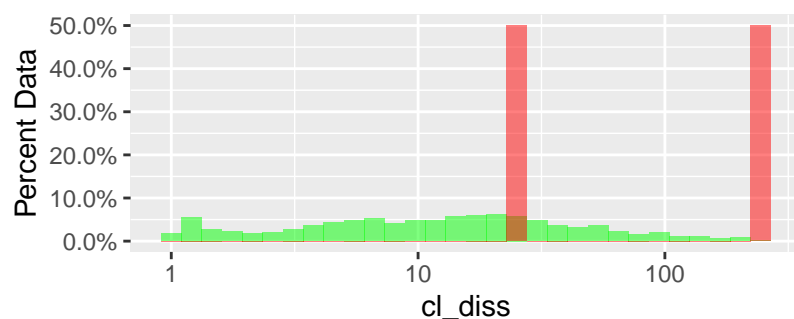
CO\_USGS



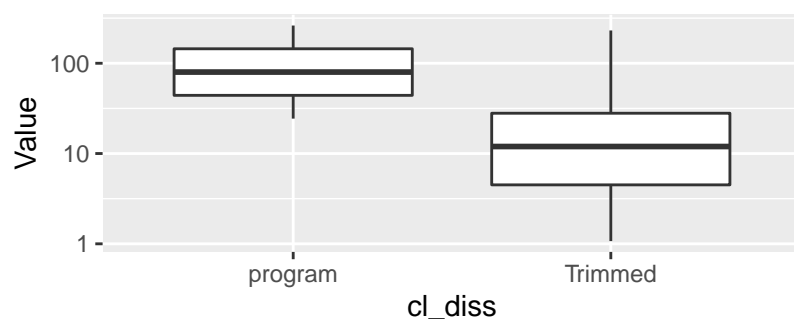
CO\_USGS



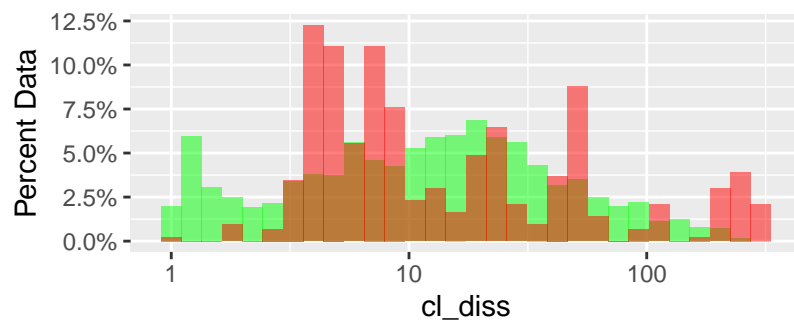
NE\_USGS



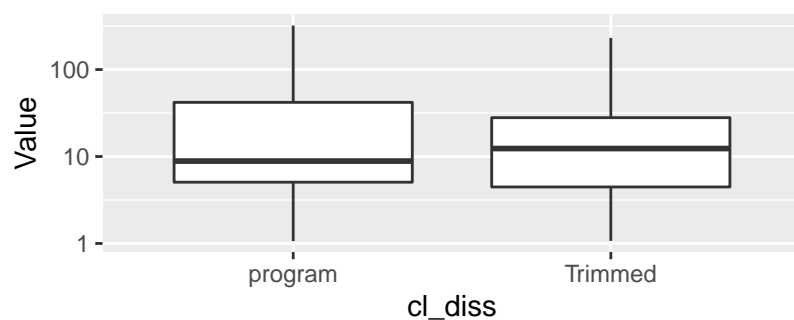
NE\_USGS



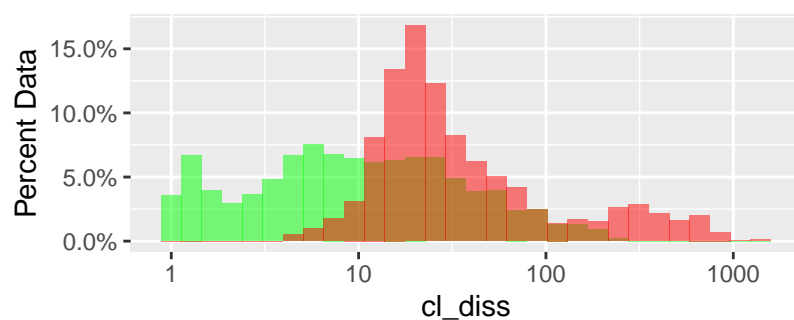
OK\_USGS



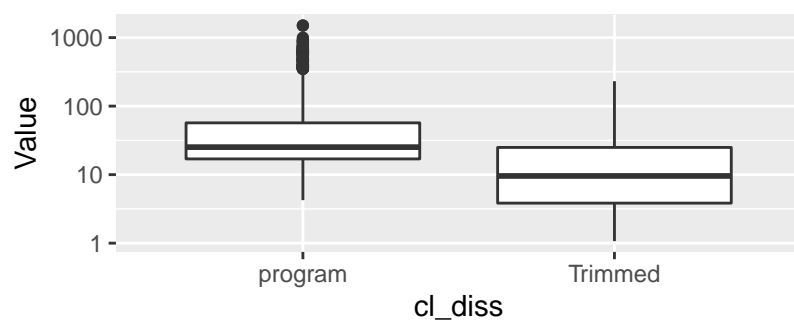
OK\_USGS



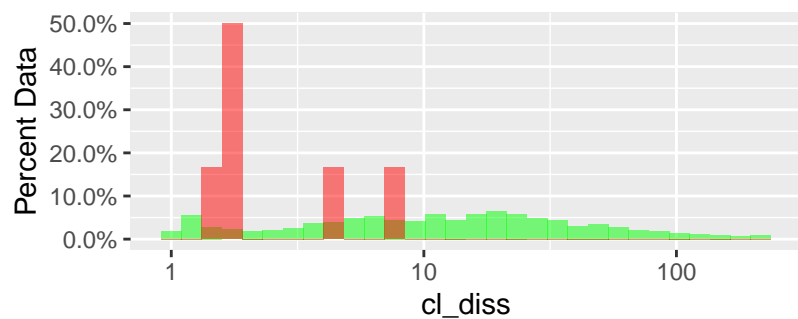
TX\_USGS



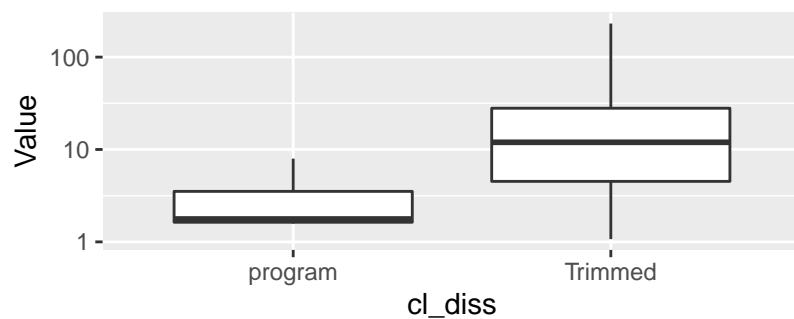
TX\_USGS



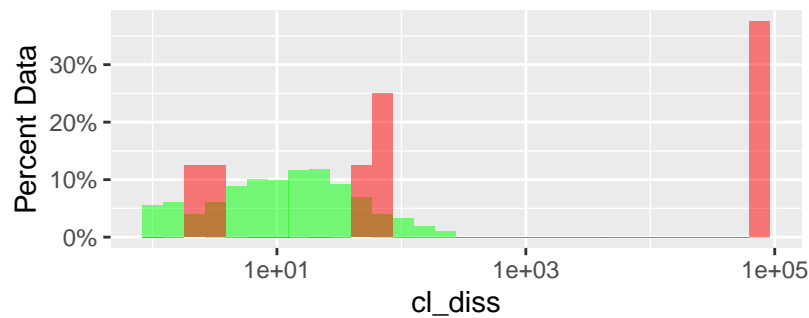
NM\_USGS



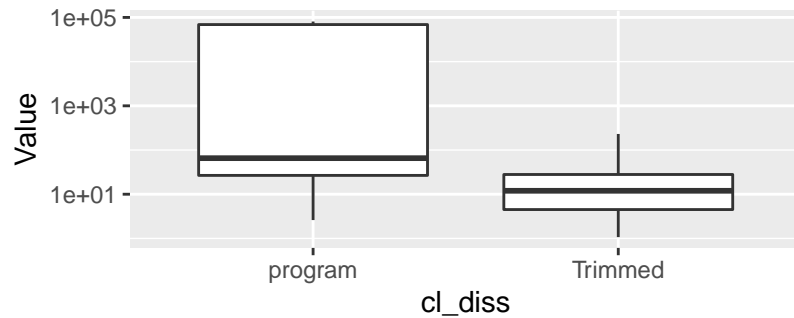
NM\_USGS



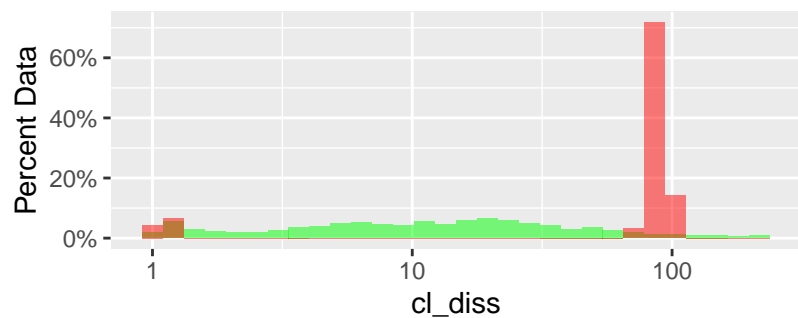
UT\_USGS



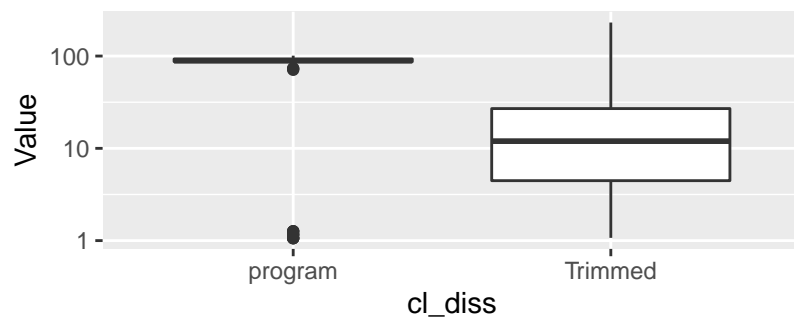
UT\_USGS



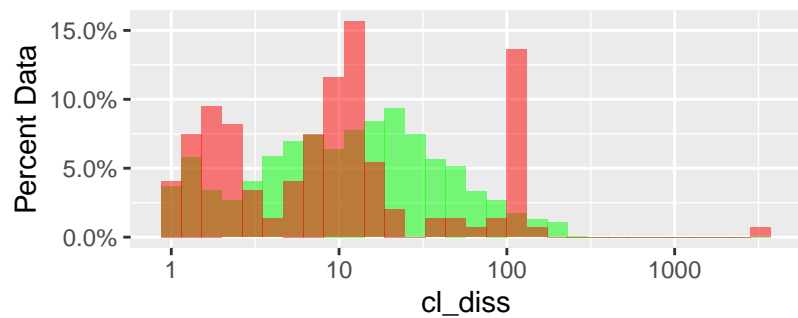
NV\_USGS



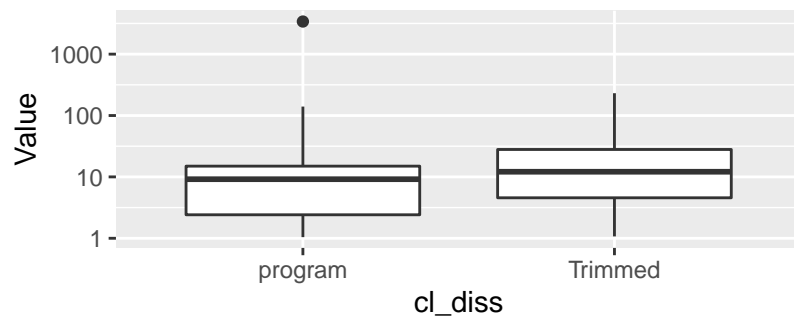
NV\_USGS



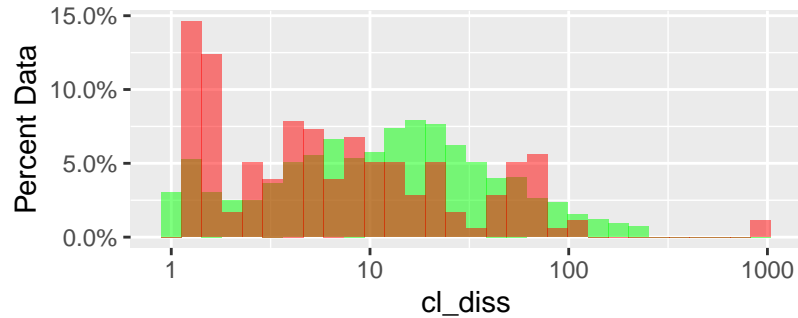
CA\_USGS



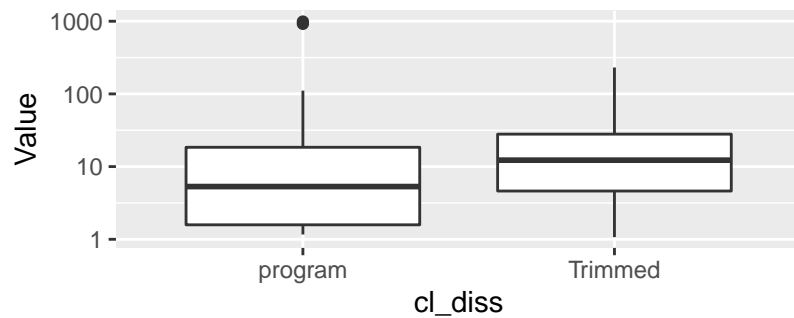
CA\_USGS



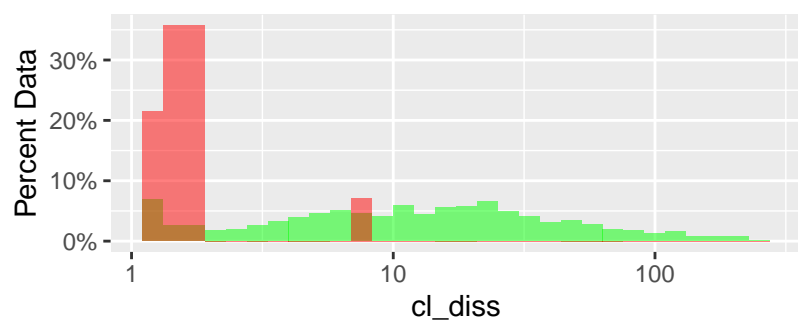
WA\_USGS



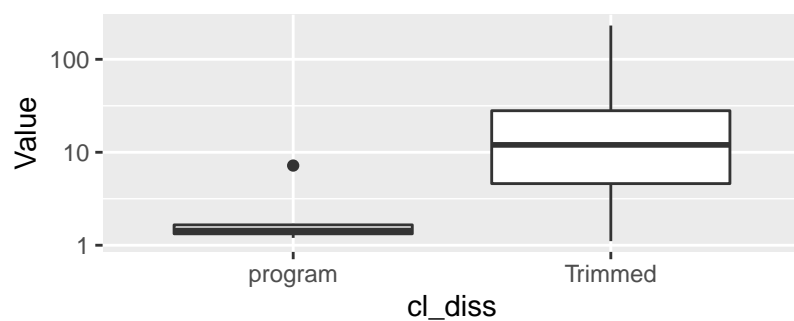
WA\_USGS



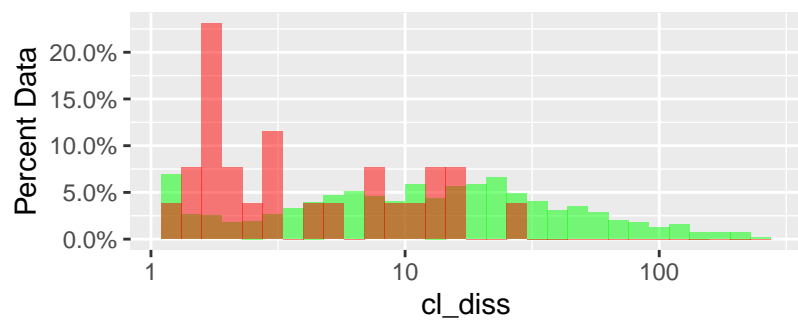
ID\_USGS



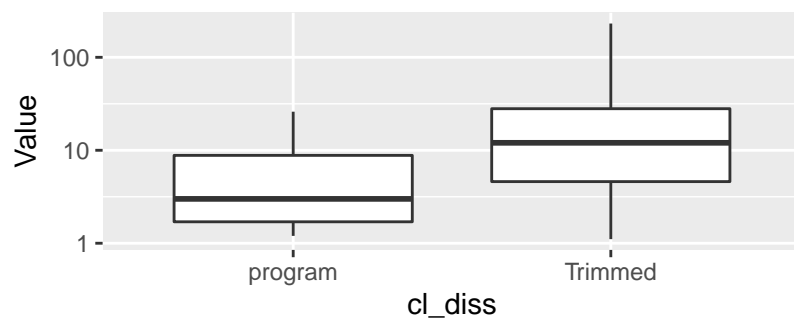
ID\_USGS



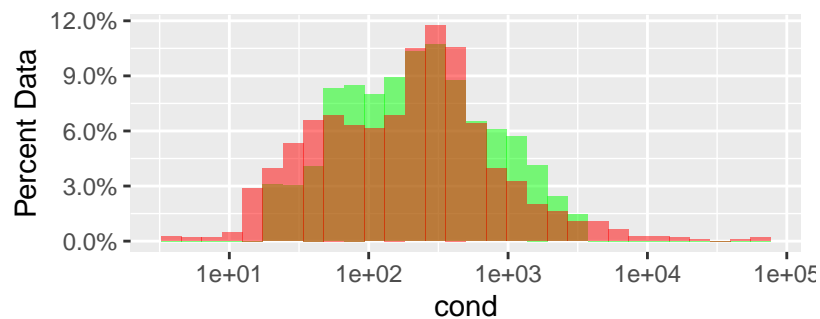
OR\_USGS



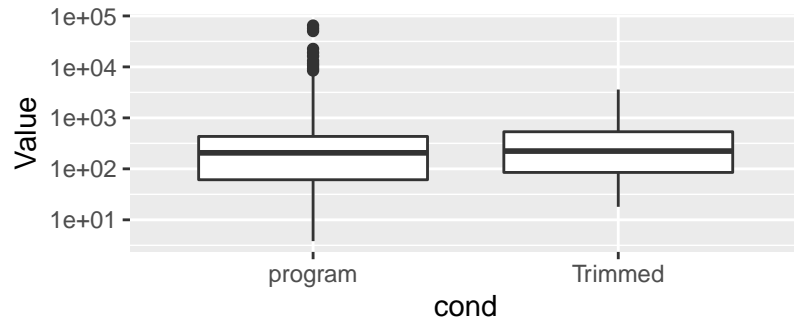
OR\_USGS



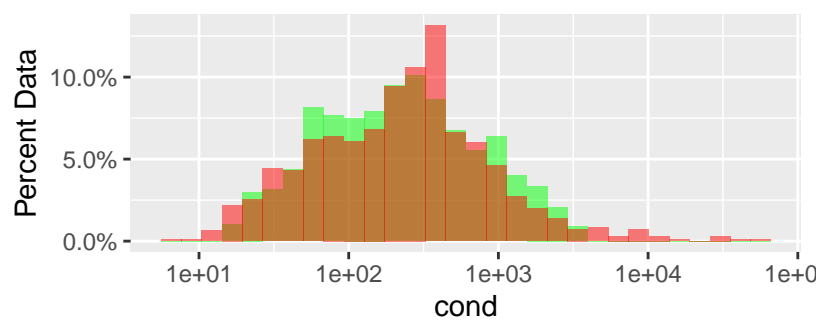
EPA\_NLA2012



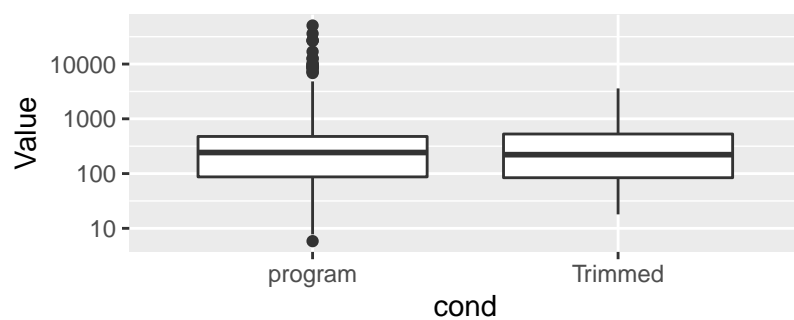
EPA\_NLA2012



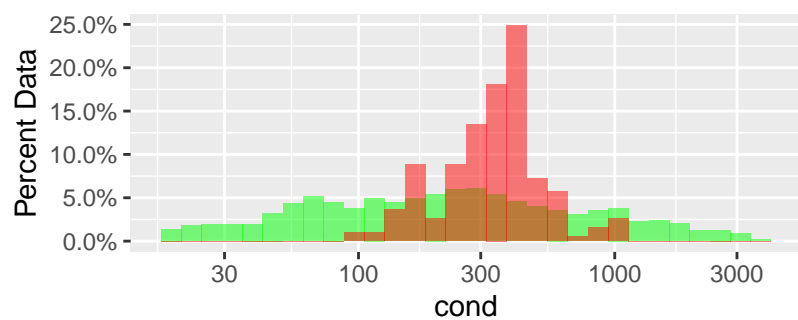
EPA\_NLA2007



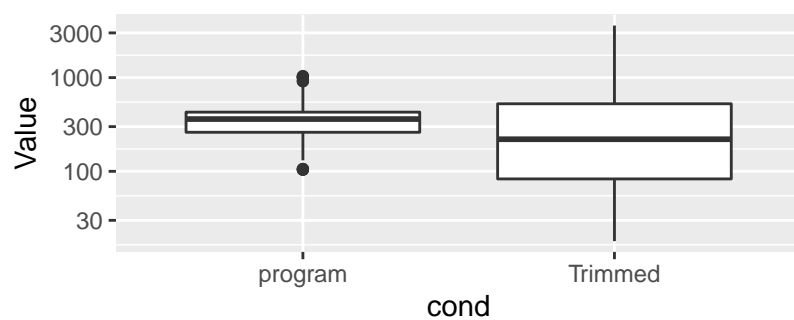
EPA\_NLA2007



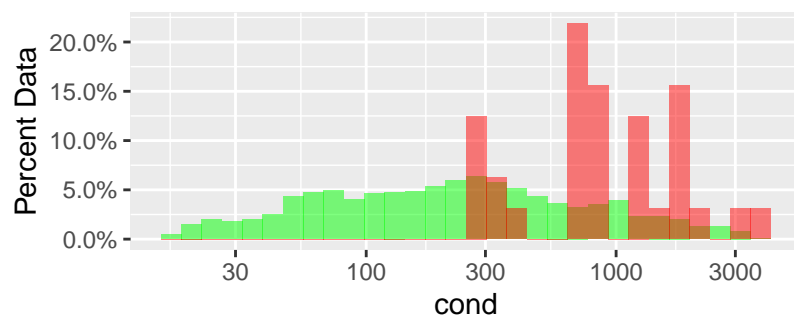
OH\_USGS



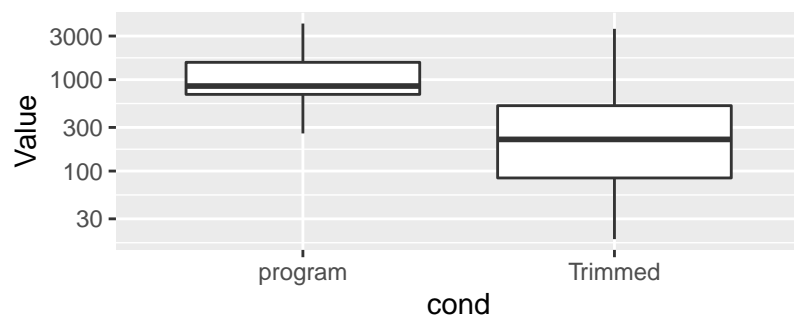
OH\_USGS



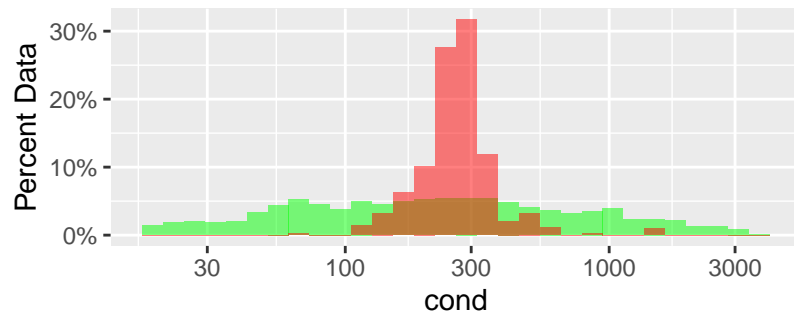
SD\_USGS



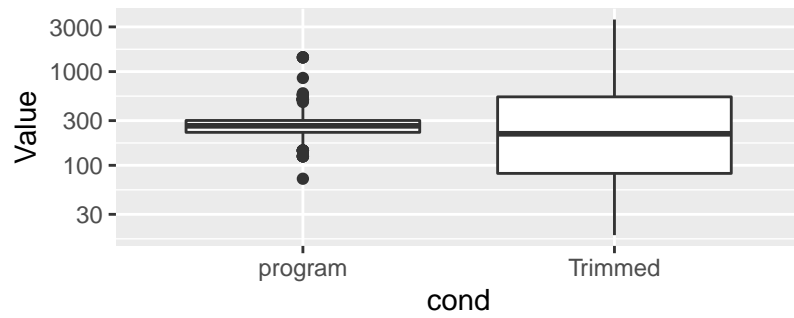
SD\_USGS



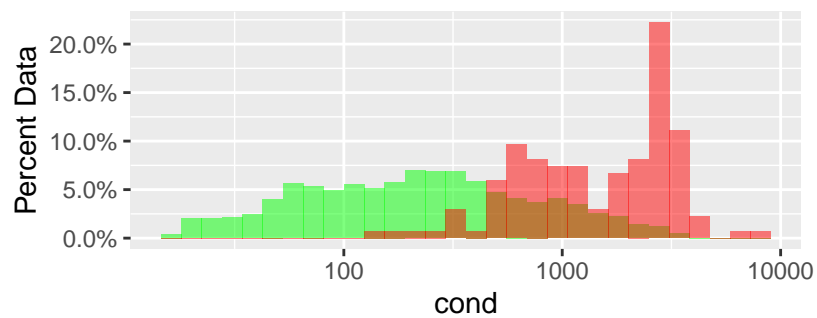
IA\_USGS



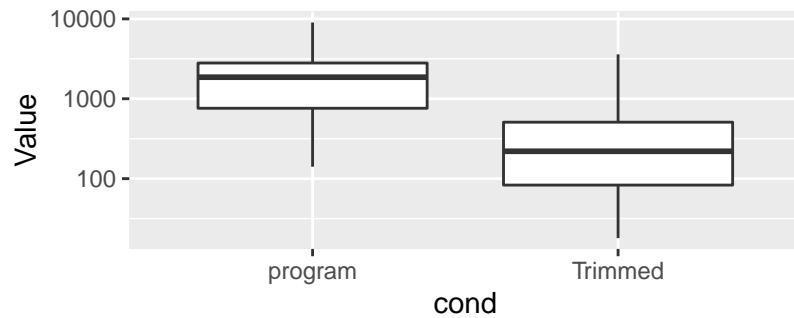
IA\_USGS



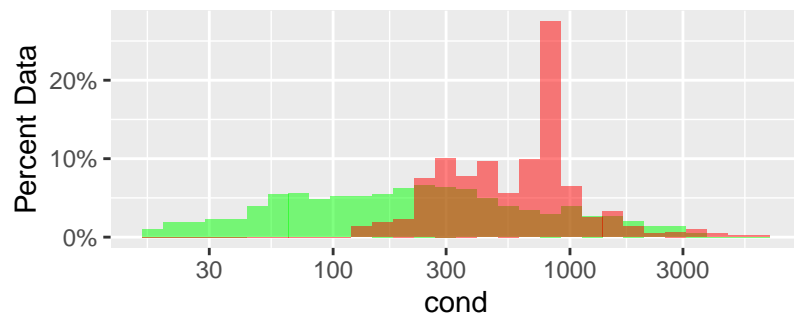
IL\_USGS



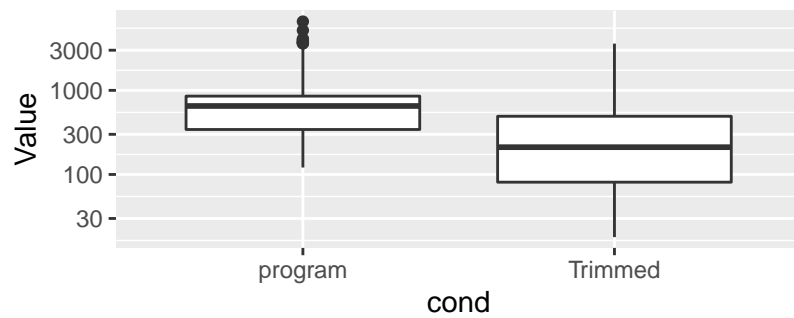
IL\_USGS



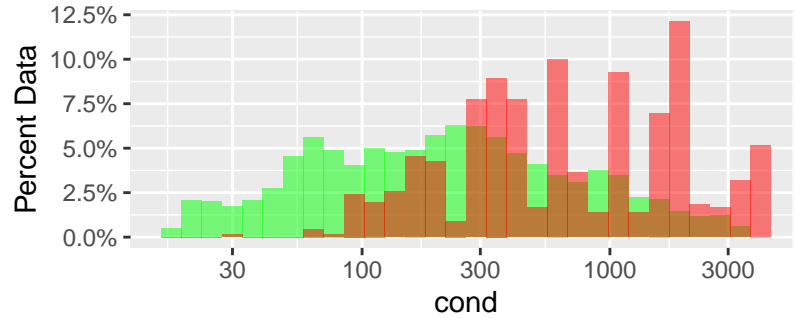
KS\_USGS



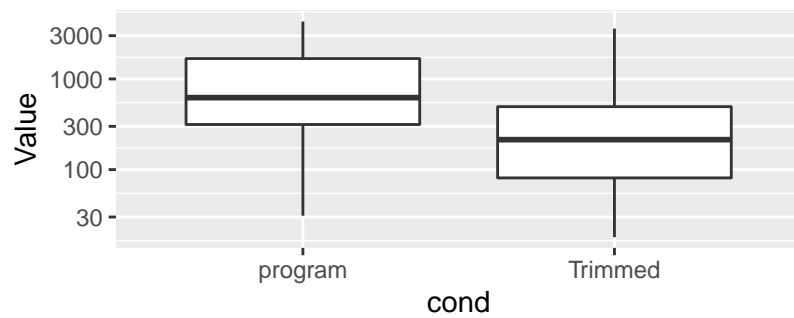
KS\_USGS



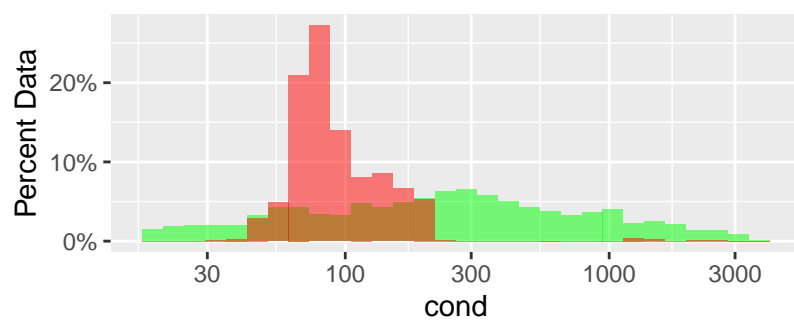
OK\_USGS



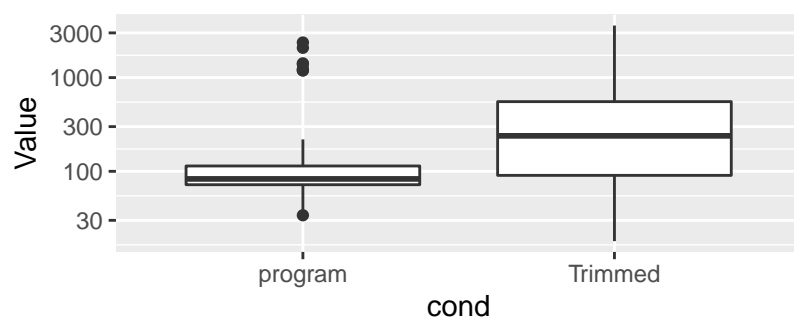
OK\_USGS



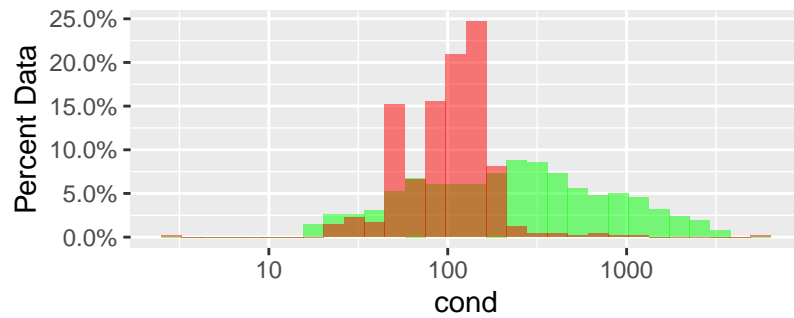
NC\_USGS



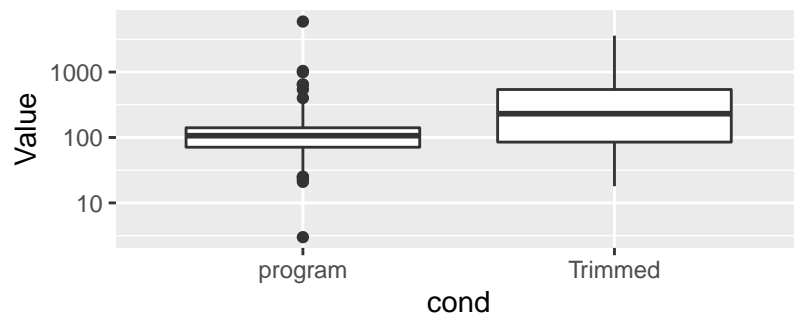
NC\_USGS



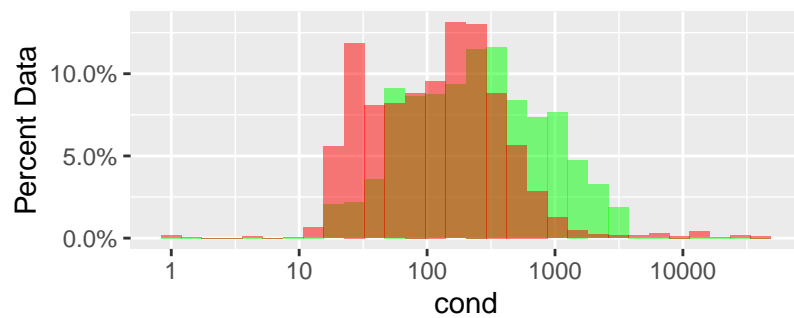
GA\_USGS



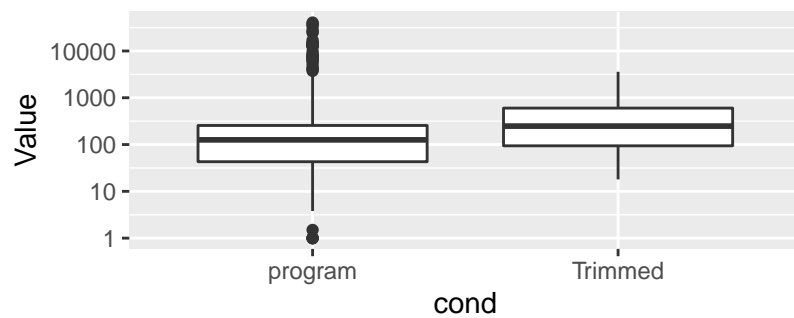
GA\_USGS



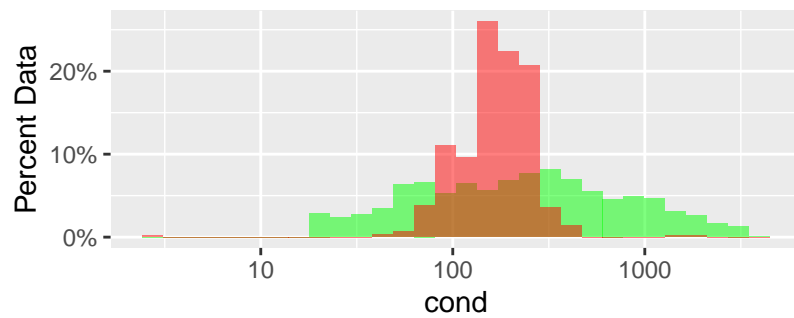
FL\_DEP\_FWMP



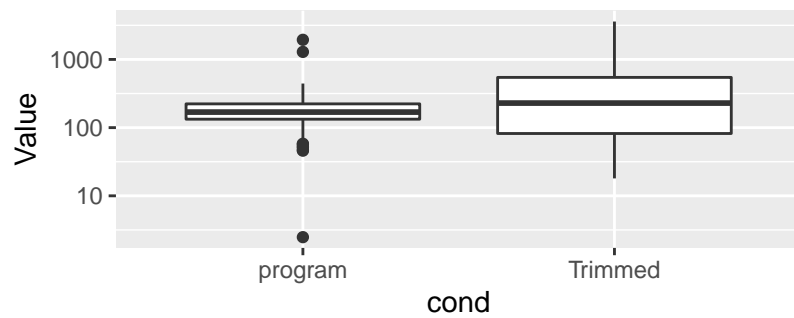
FL\_DEP\_FWMP



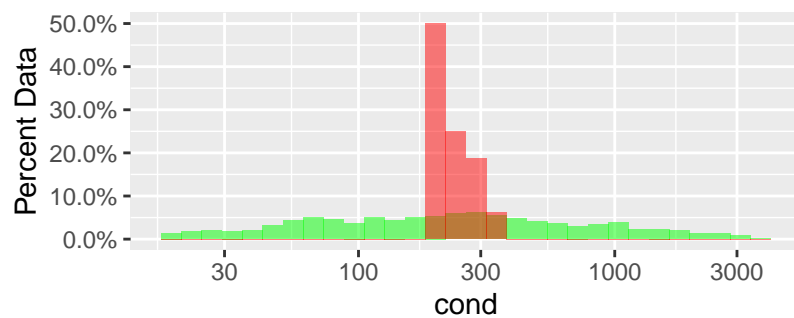
FL\_Seminole



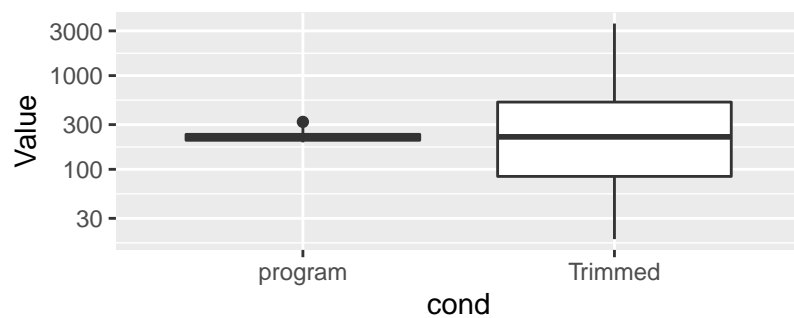
FL\_Seminole



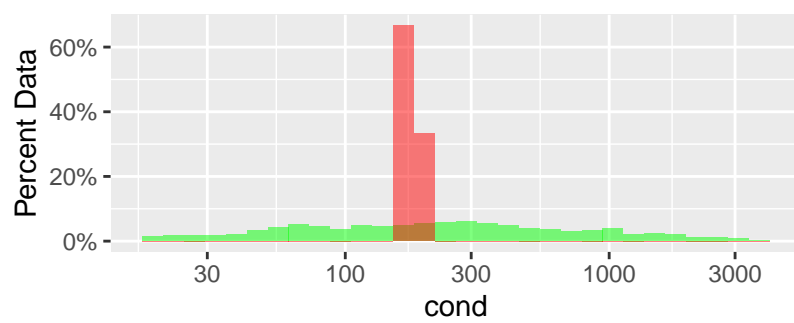
KY\_USGS



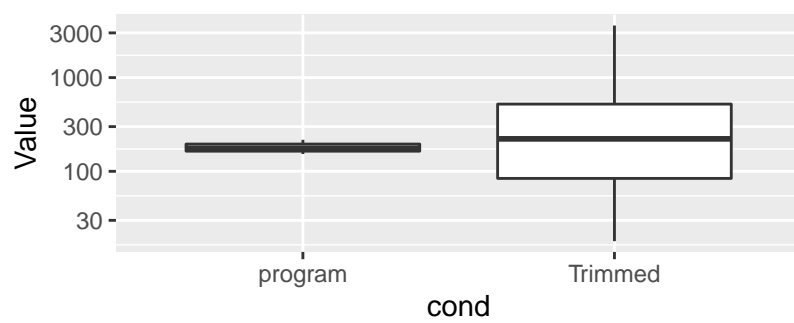
KY\_USGS



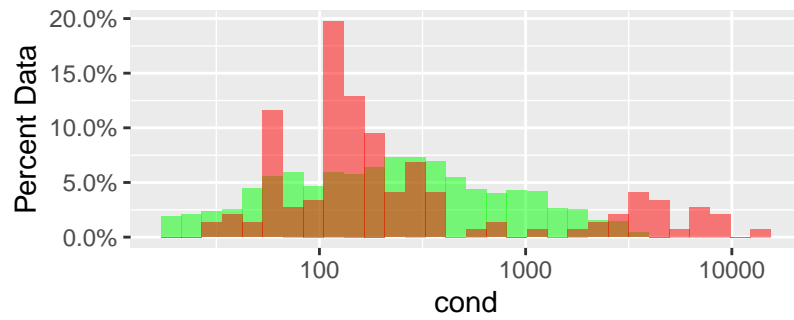
TN\_USGS



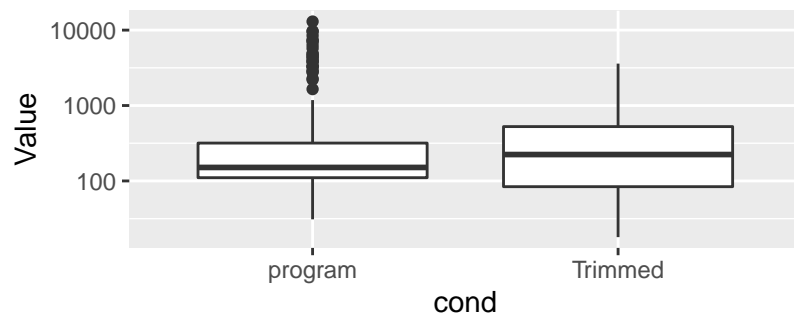
TN\_USGS



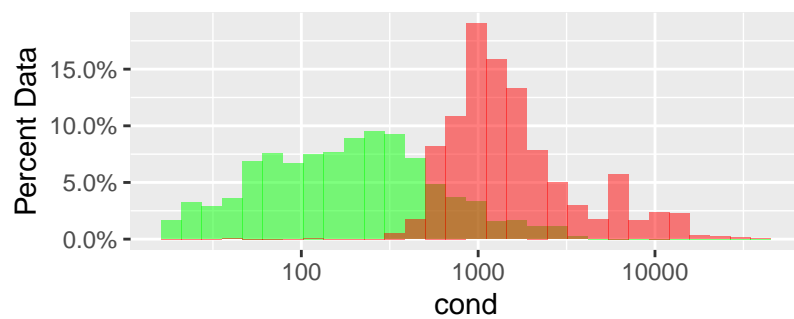
LA\_USGS



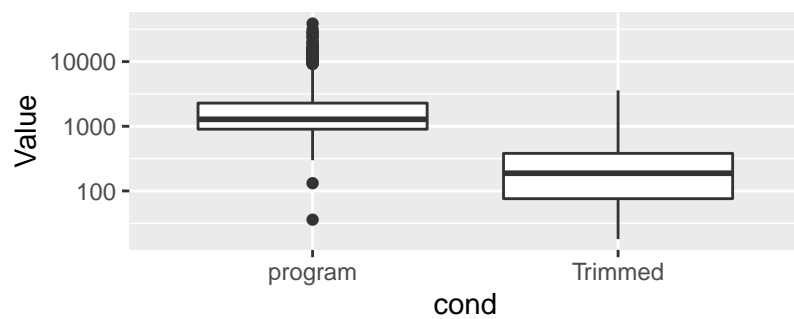
LA\_USGS



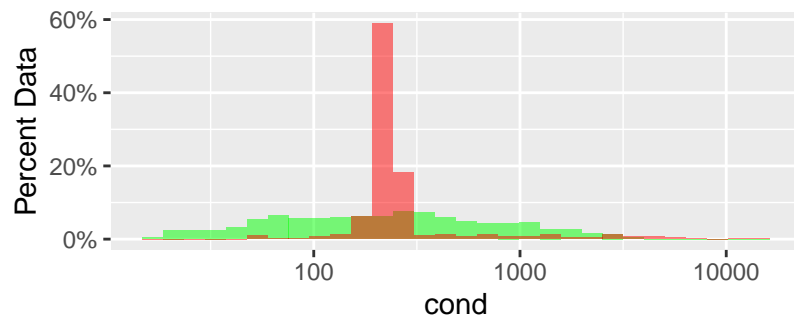
ND\_USGS



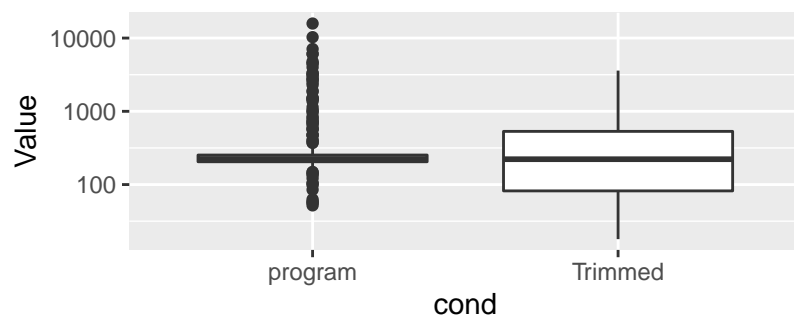
ND\_USGS



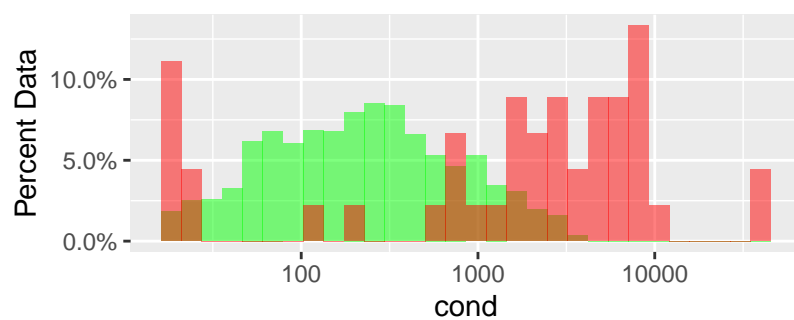
MT\_USGS



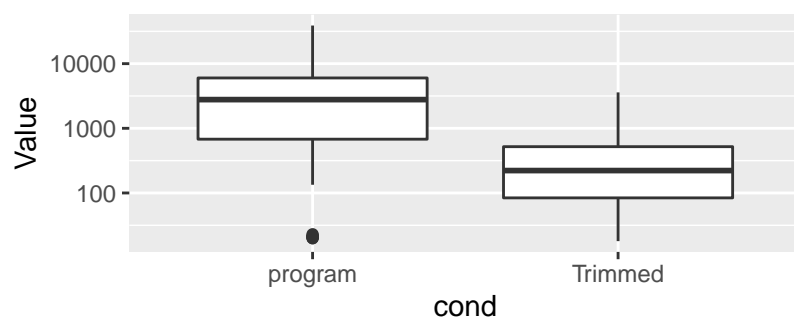
MT\_USGS



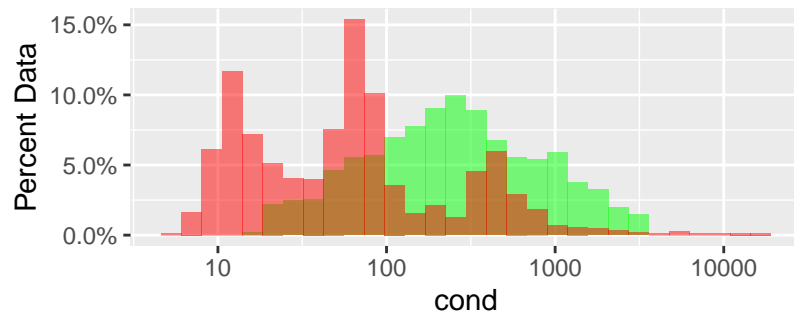
WY\_USGS



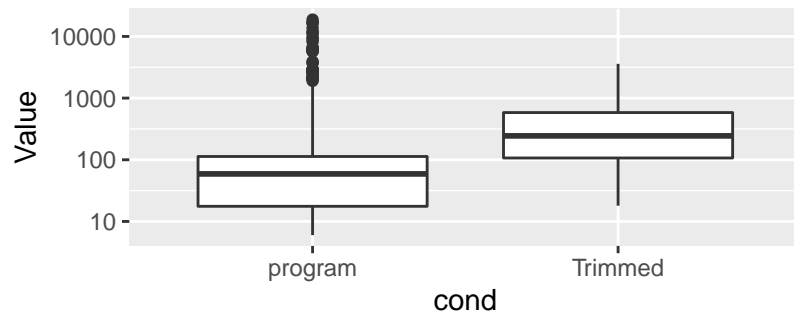
WY\_USGS



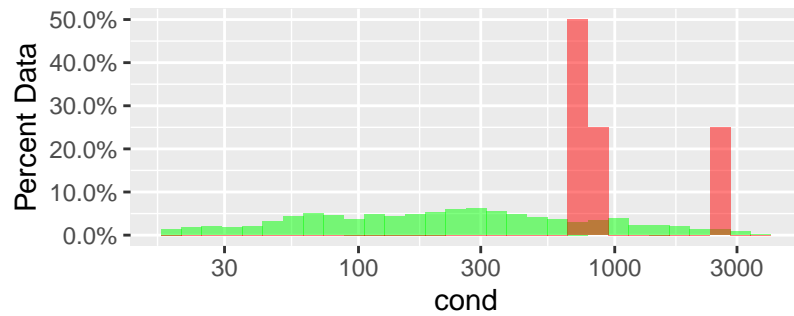
CO\_USGS



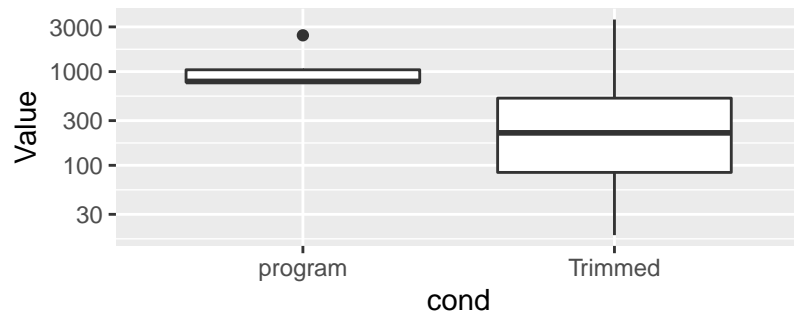
CO\_USGS



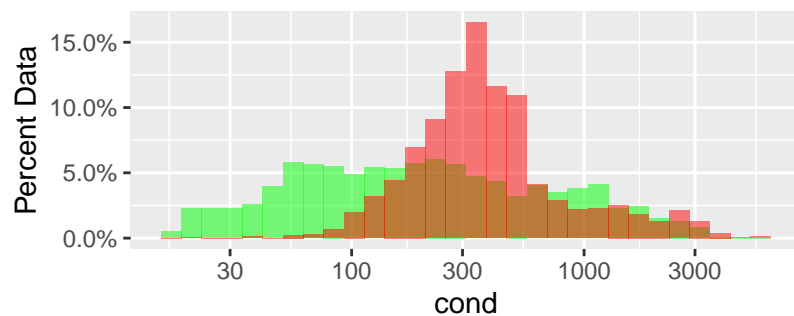
NE\_USGS



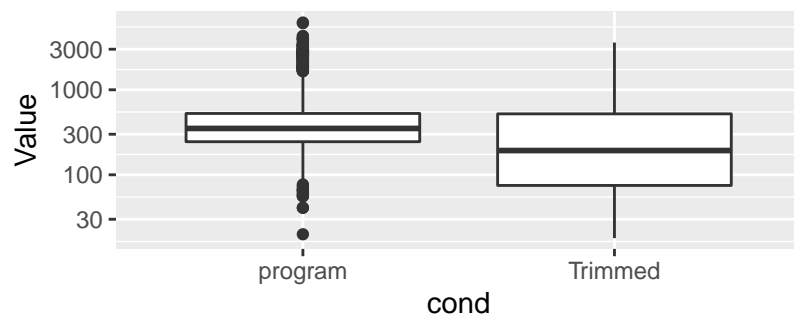
NE\_USGS



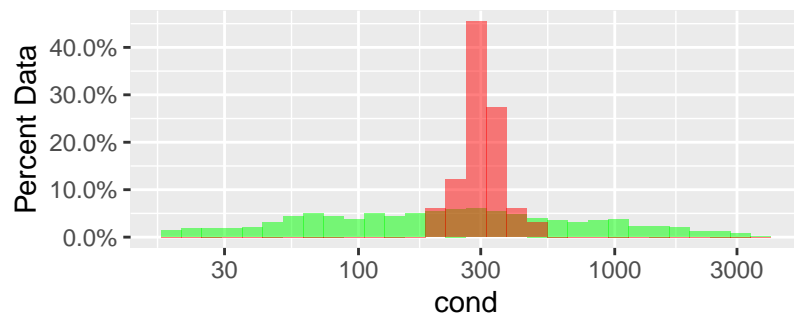
TX\_USGS



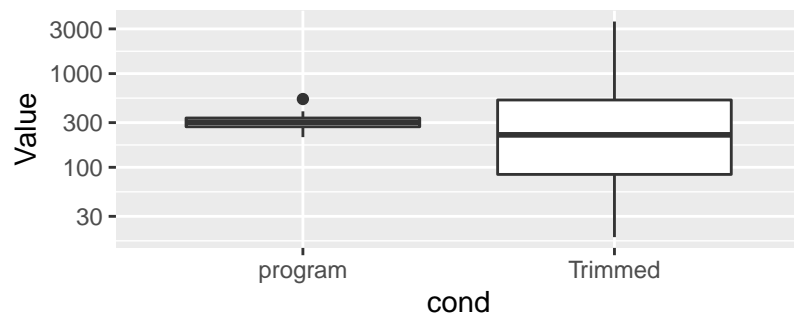
TX\_USGS



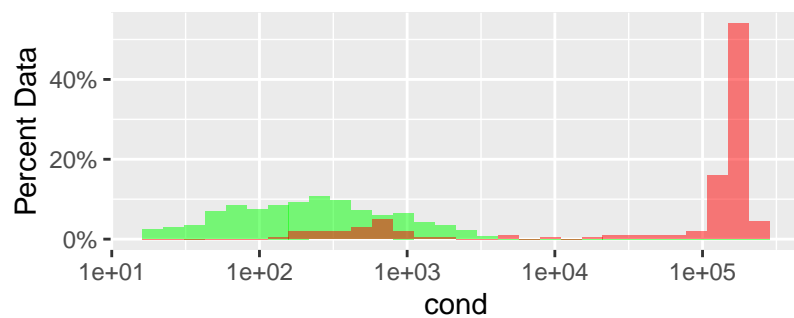
NM\_USGS



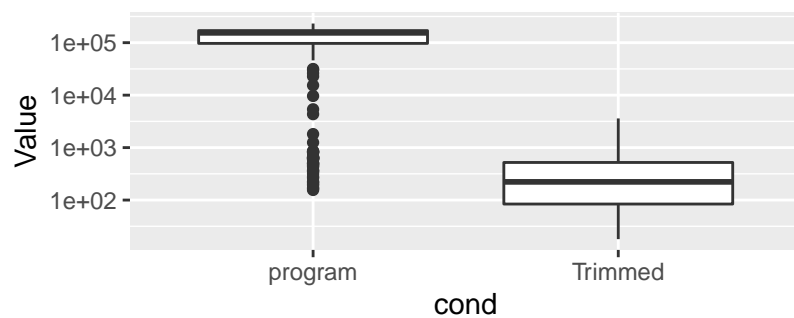
NM\_USGS



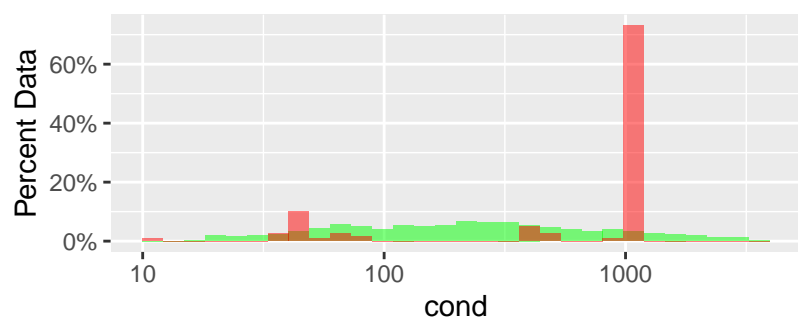
UT\_USGS



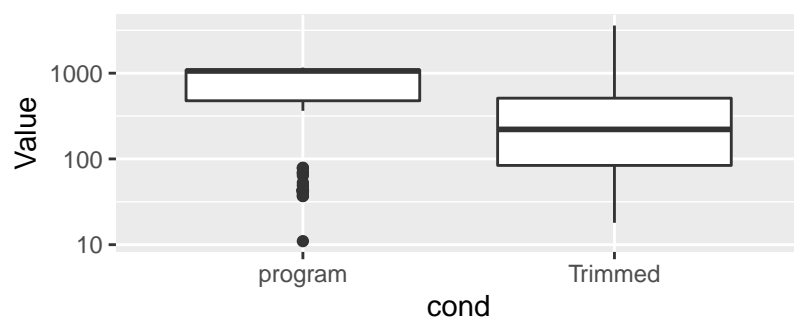
UT\_USGS



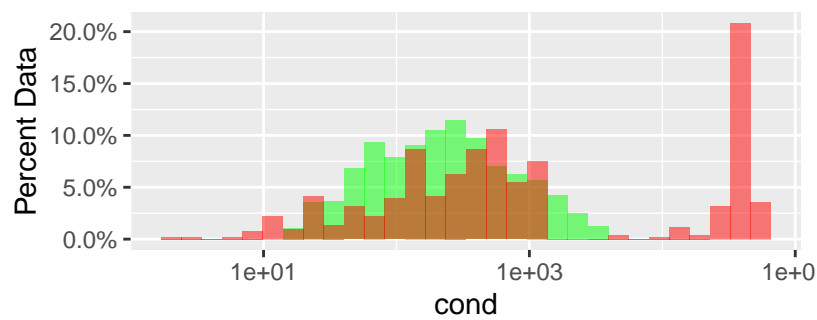
NV\_USGS



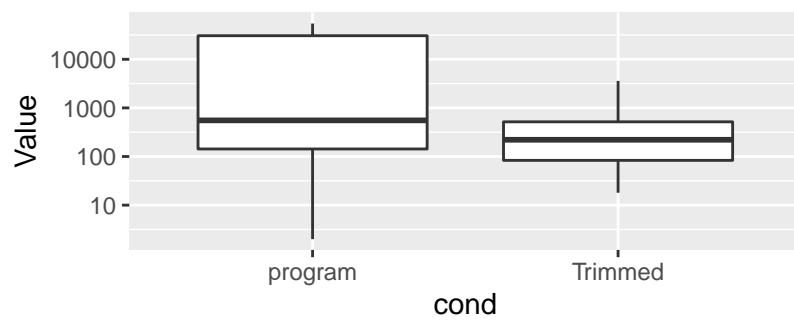
NV\_USGS



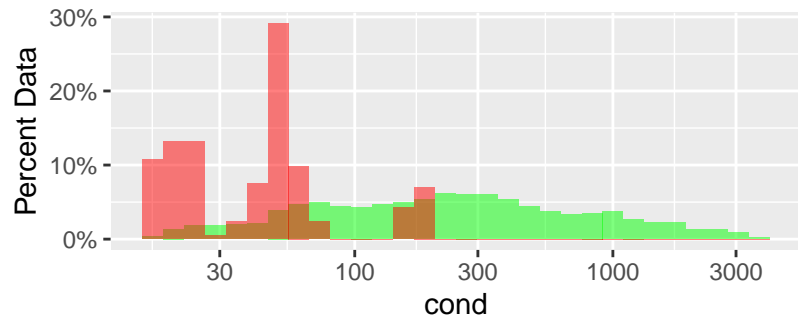
CA\_USGS



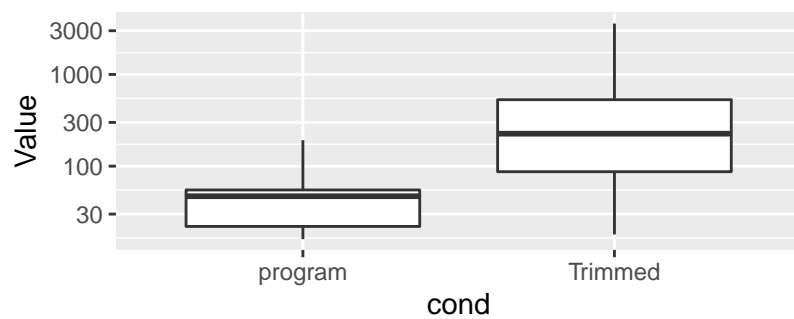
CA\_USGS



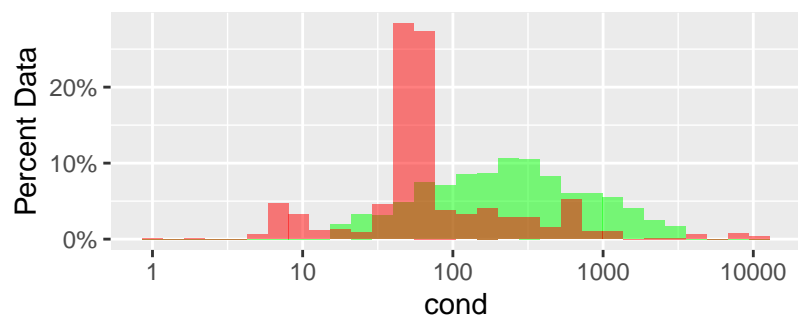
ID\_USGS



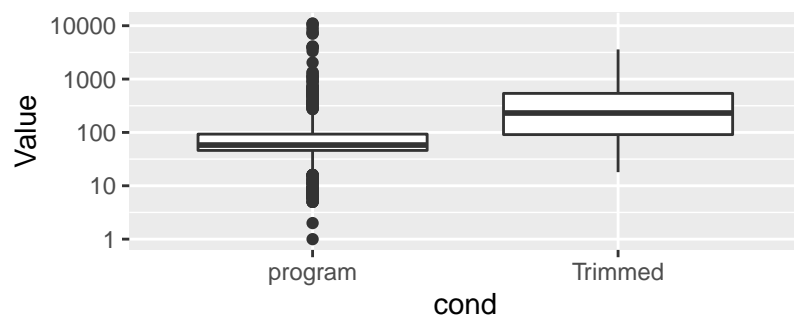
ID\_USGS



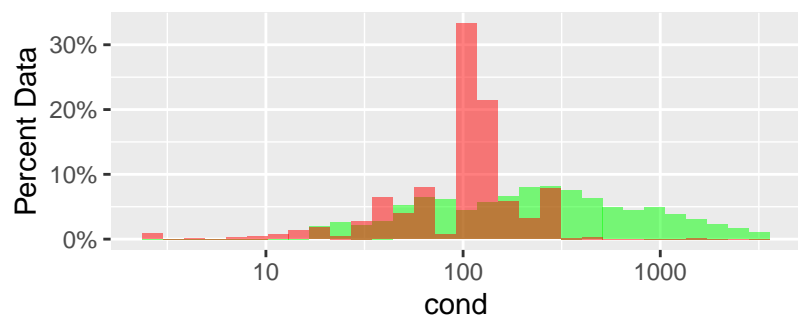
WA\_USGS



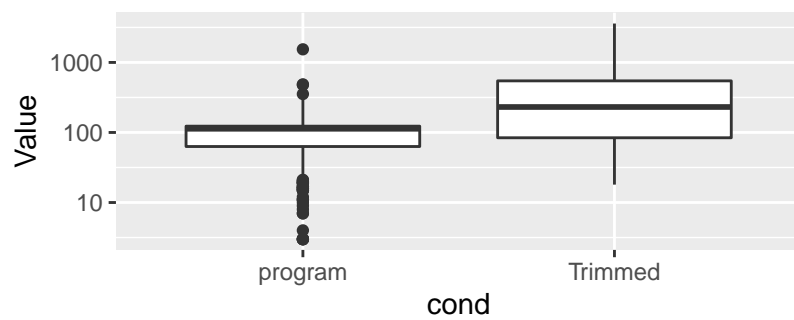
WA\_USGS



OR\_USGS

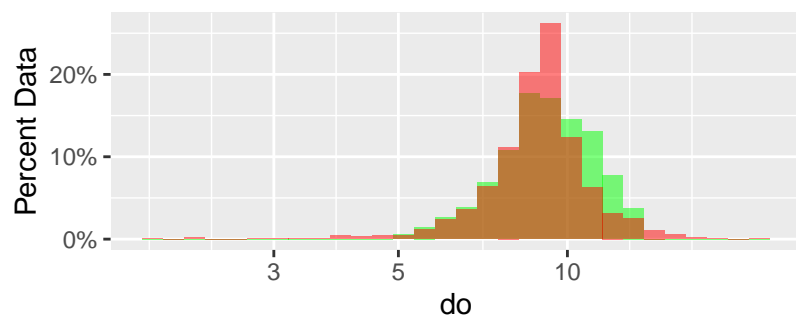


OR\_USGS

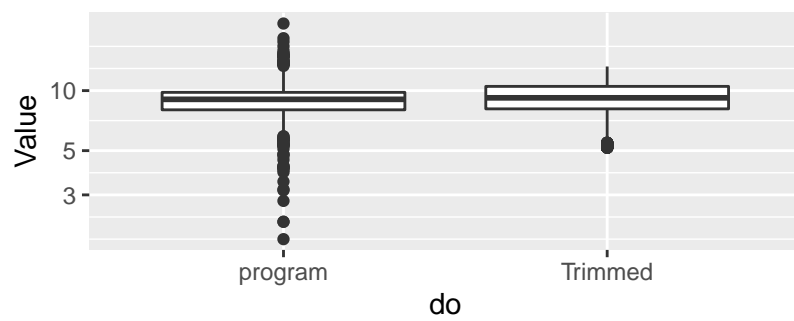




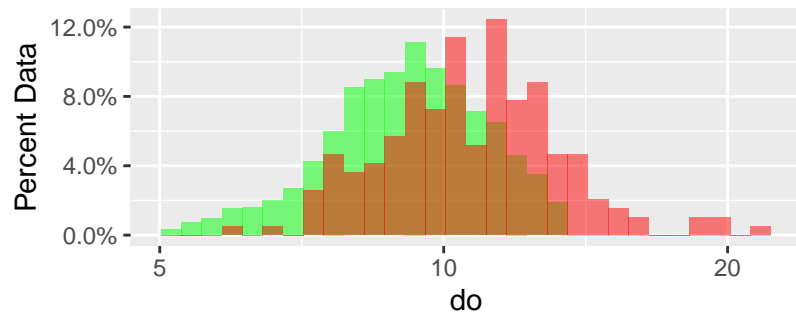
EPA\_NLA2007



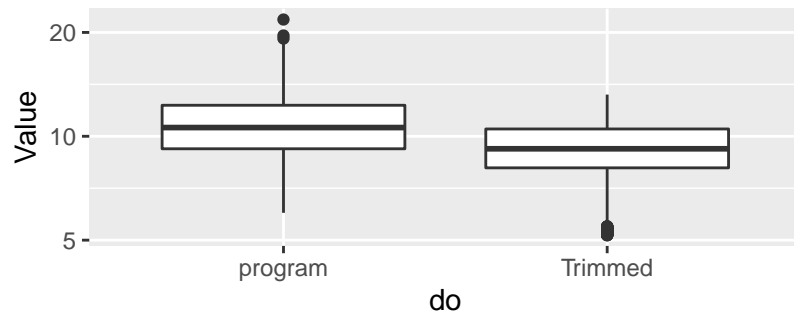
EPA\_NLA2007



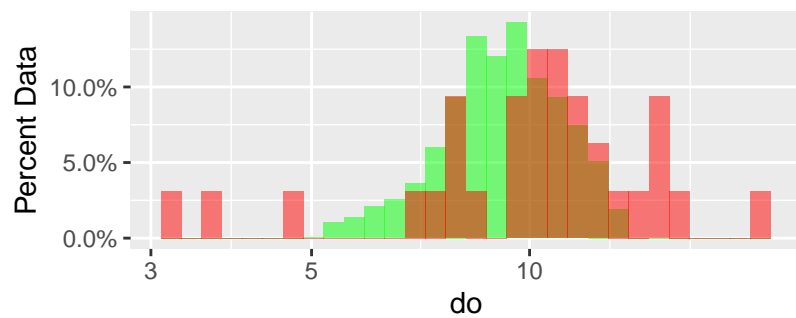
OH\_USGS



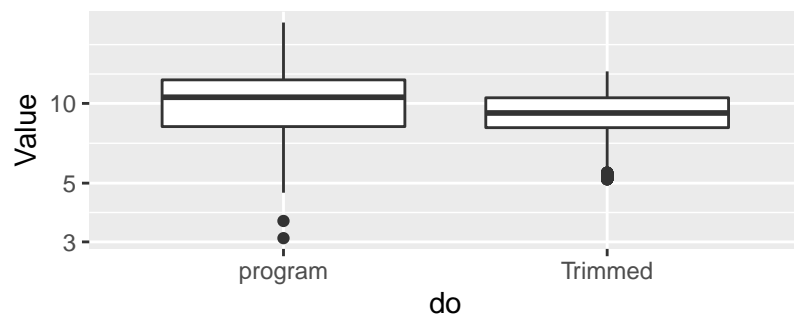
OH\_USGS



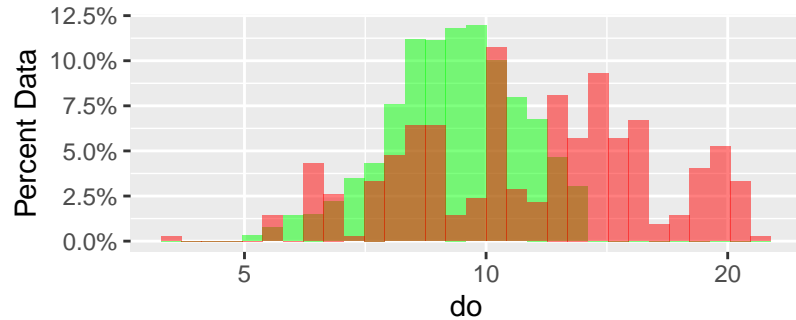
SD\_USGS



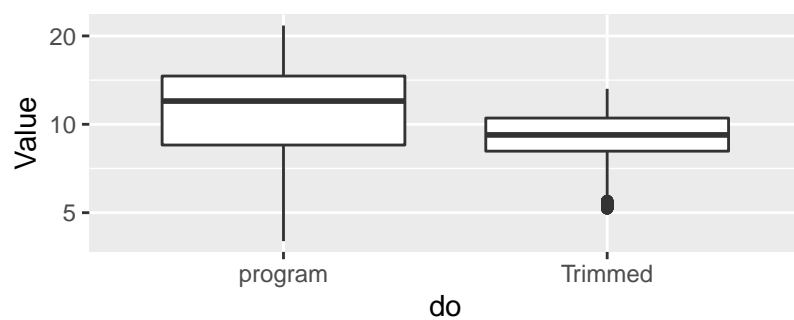
SD\_USGS



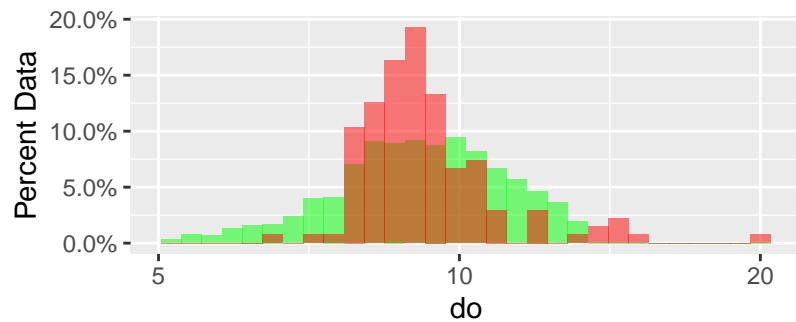
IA\_USGS



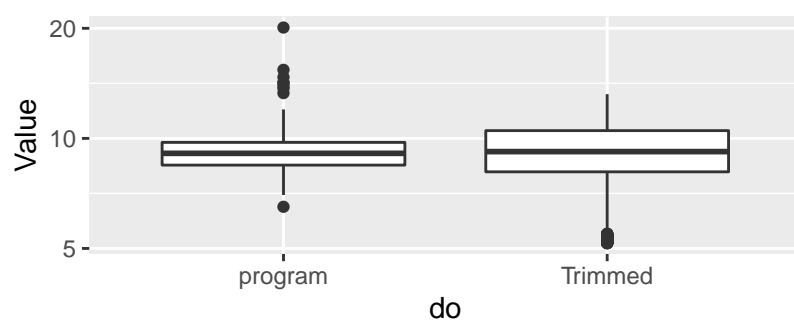
IA\_USGS



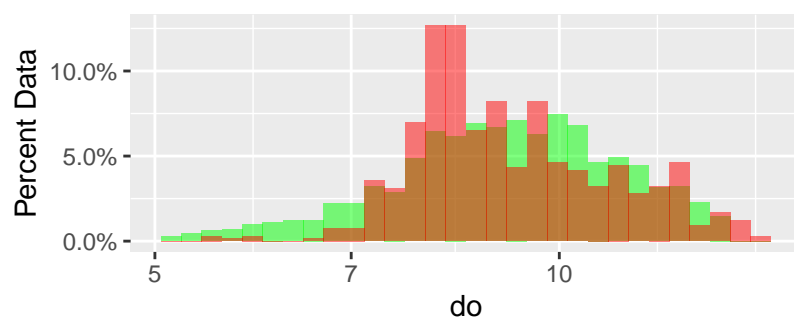
IL\_USGS



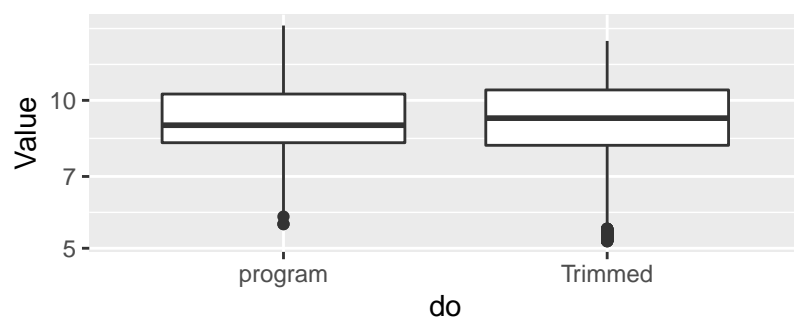
IL\_USGS



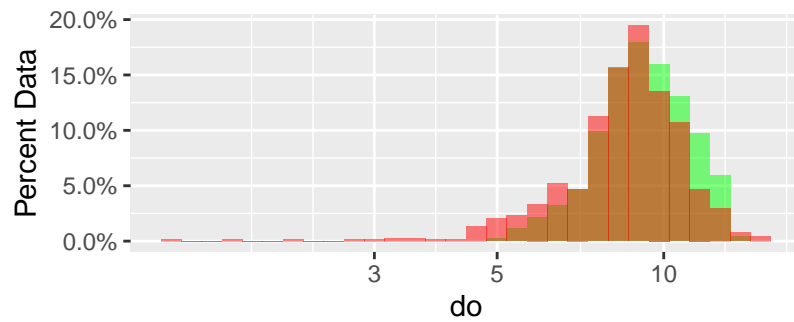
OK\_USGS



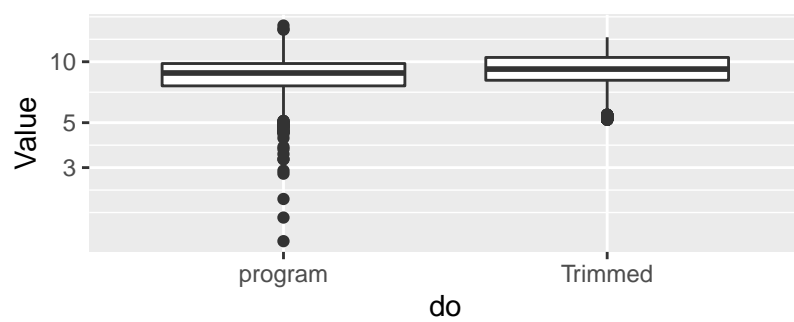
OK\_USGS



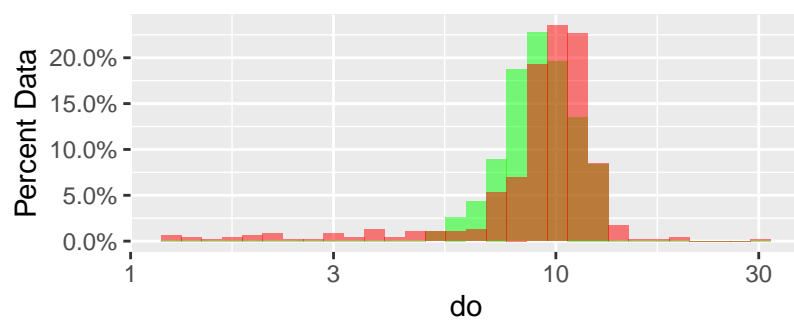
NC\_USGS



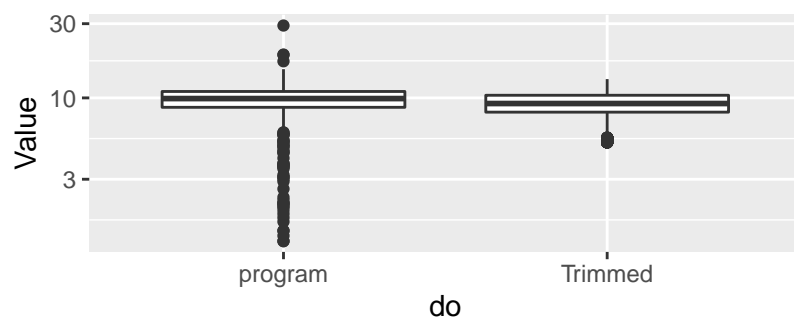
NC\_USGS



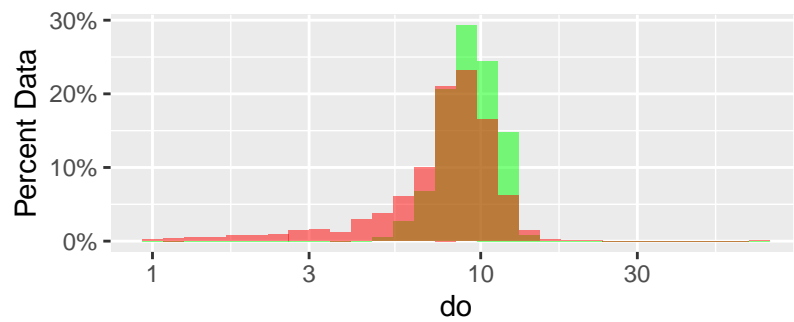
GA\_USGS



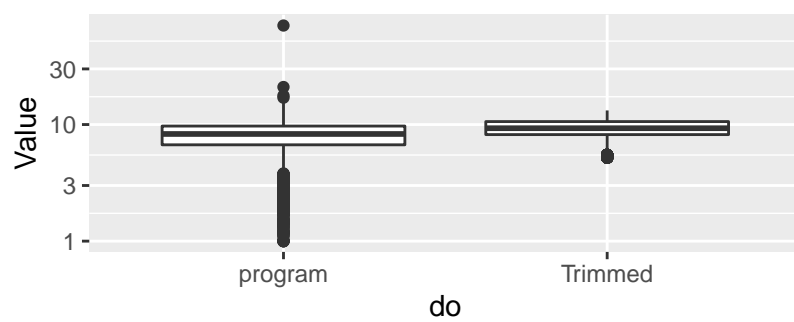
GA\_USGS



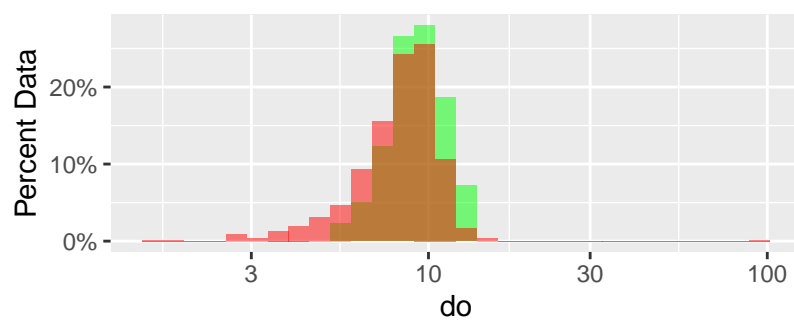
FL\_DEP\_FWMP



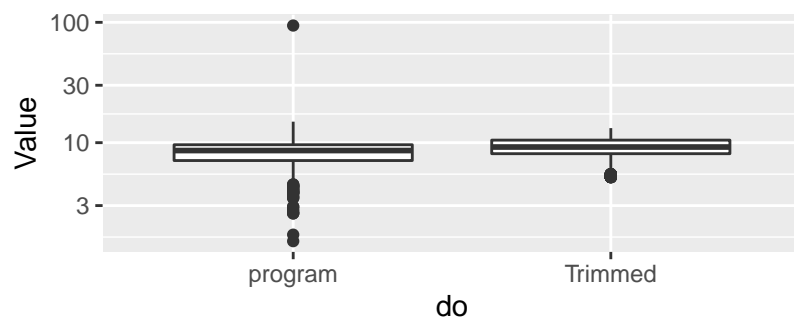
FL\_DEP\_FWMP



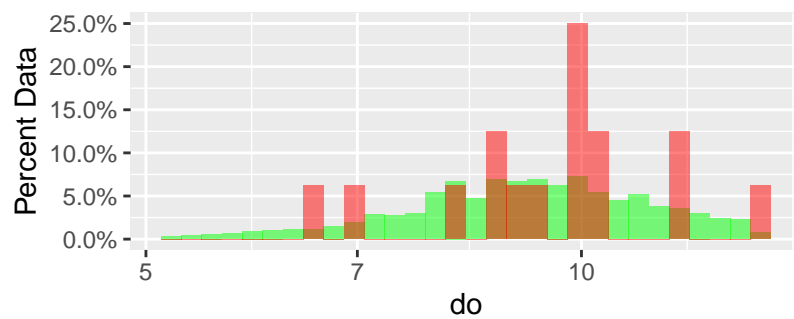
FL\_Seminole



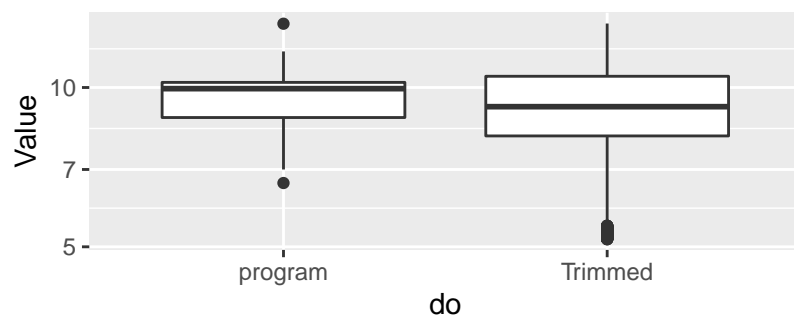
FL\_Seminole



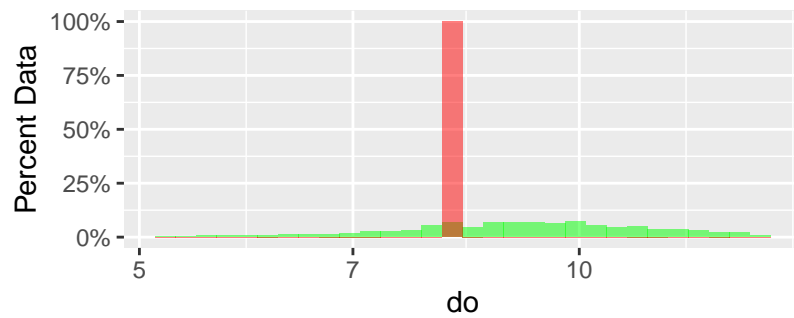
KY\_USGS



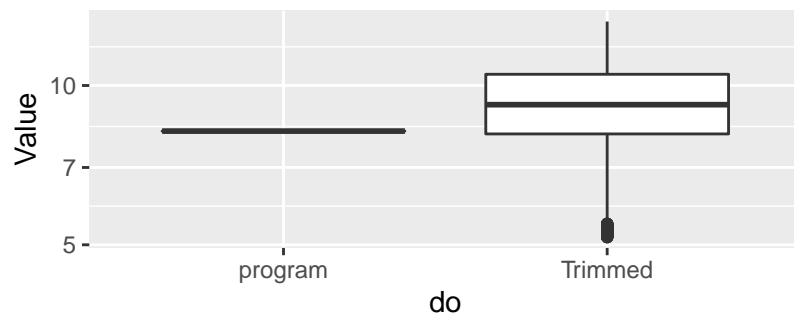
KY\_USGS



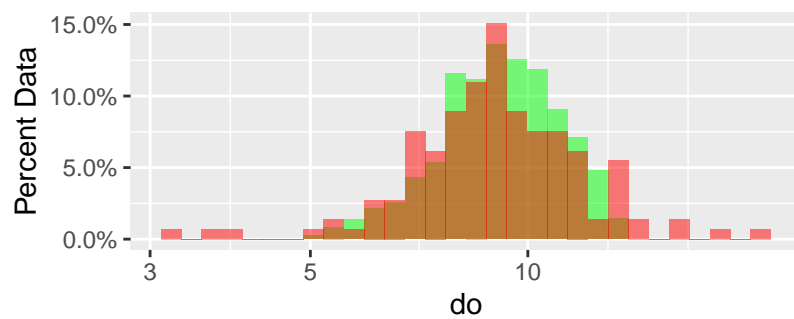
TN\_USGS



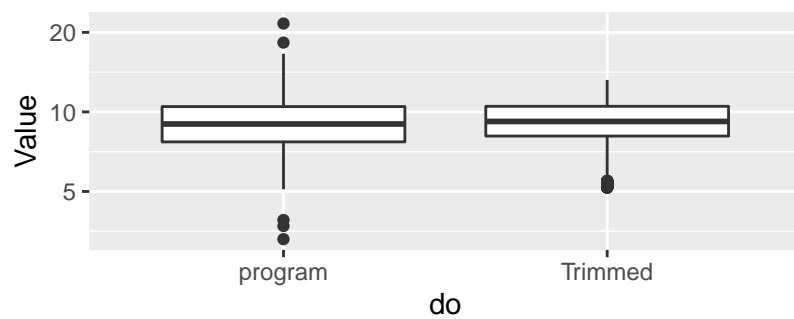
TN\_USGS



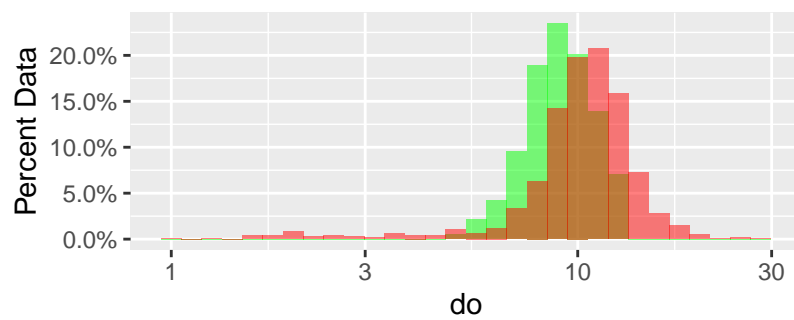
LA\_USGS



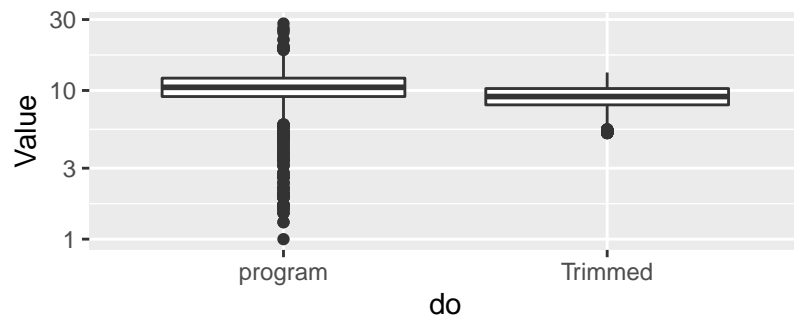
LA\_USGS



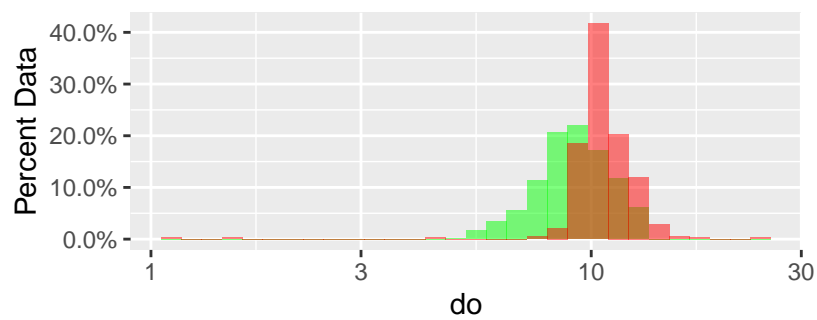
ND\_USGS



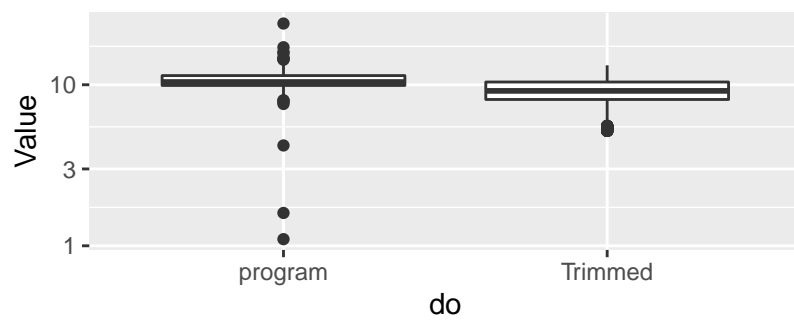
ND\_USGS



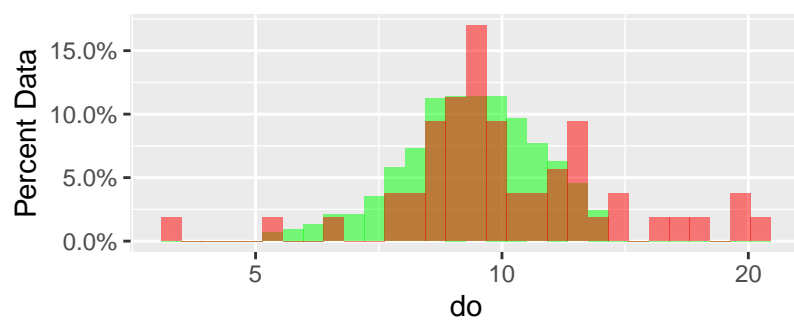
MT\_USGS



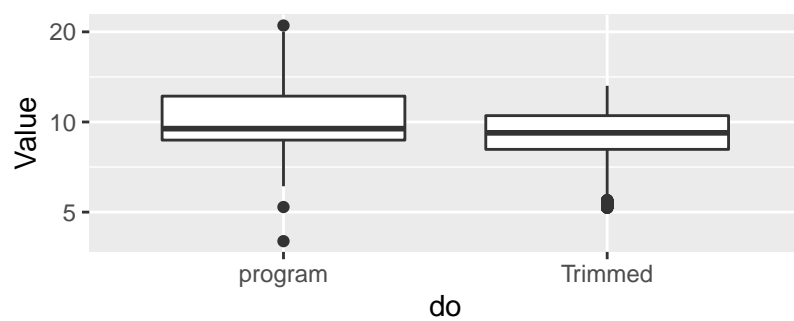
MT\_USGS



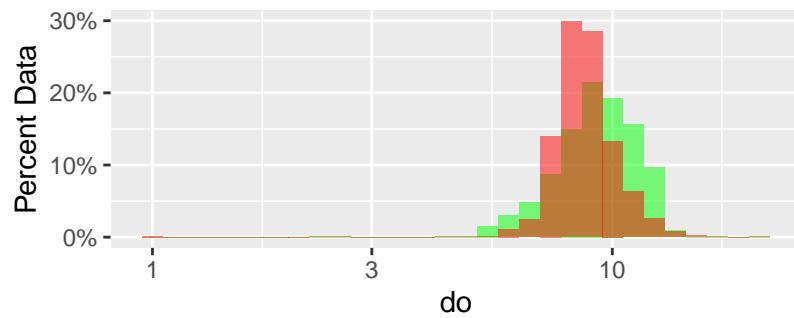
WY\_USGS



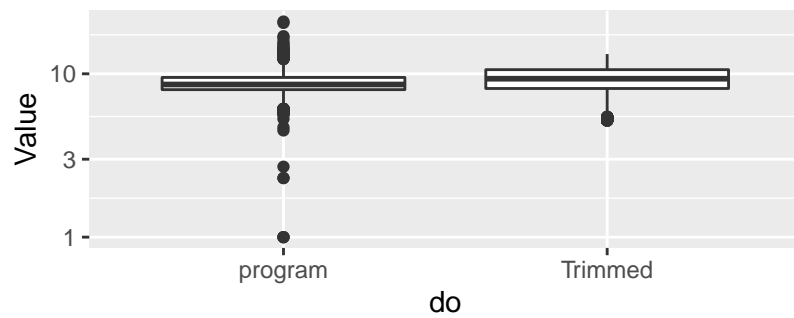
WY\_USGS



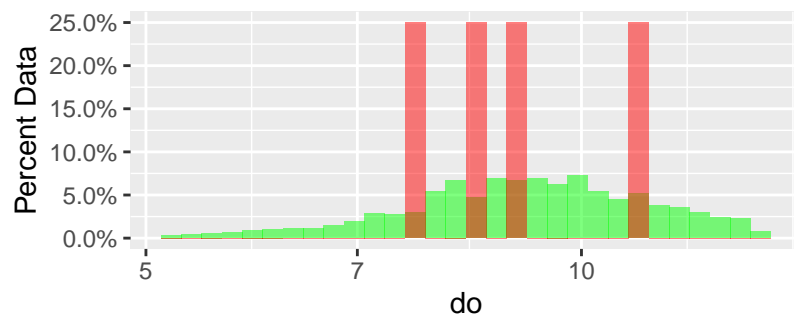
CO\_USGS



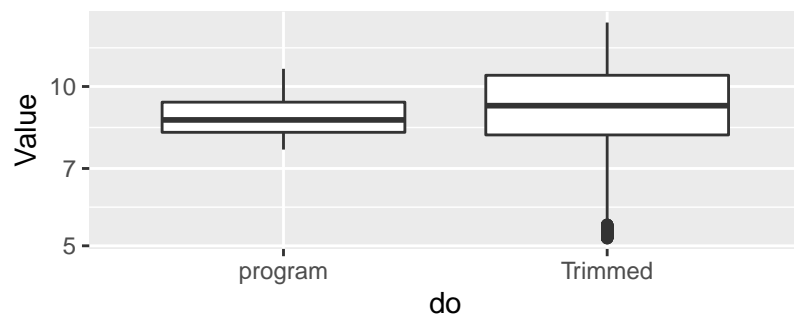
CO\_USGS



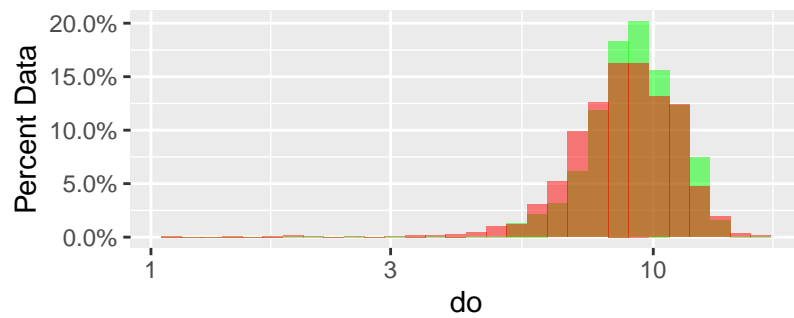
NE\_USGS



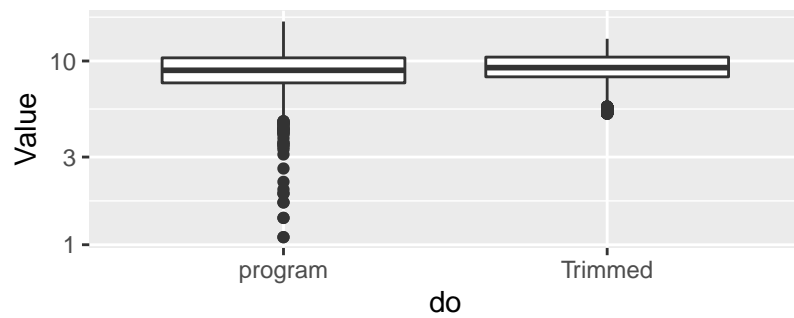
NE\_USGS



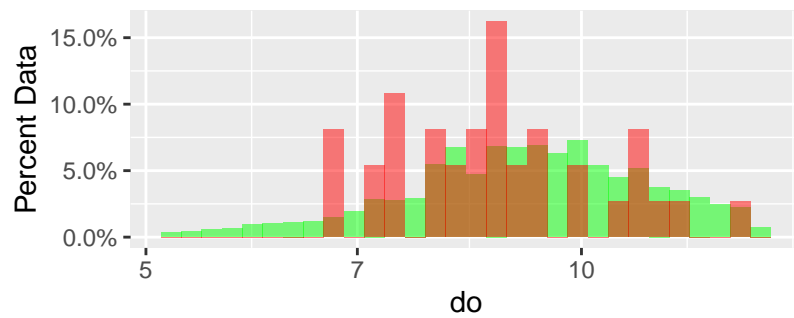
TX\_USGS



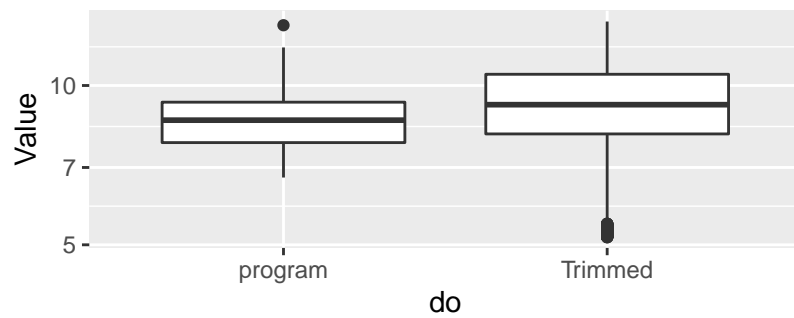
TX\_USGS



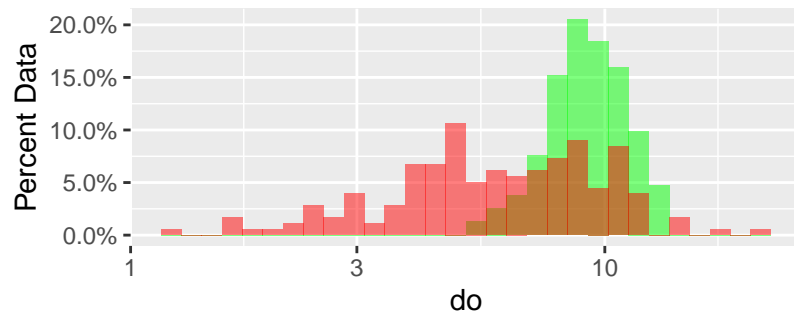
NM\_USGS



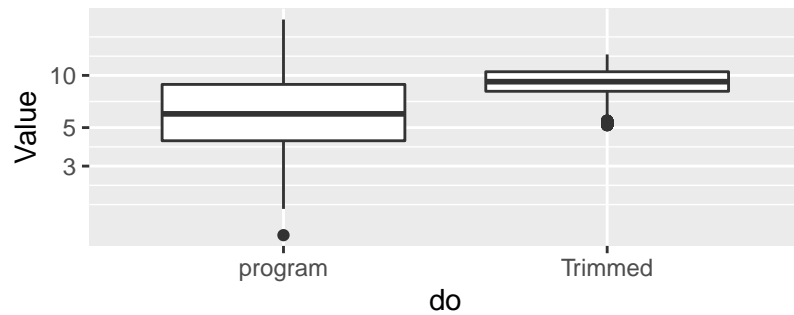
NM\_USGS



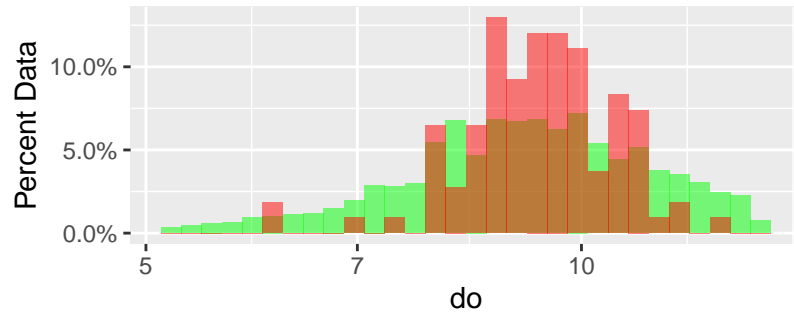
UT\_USGS



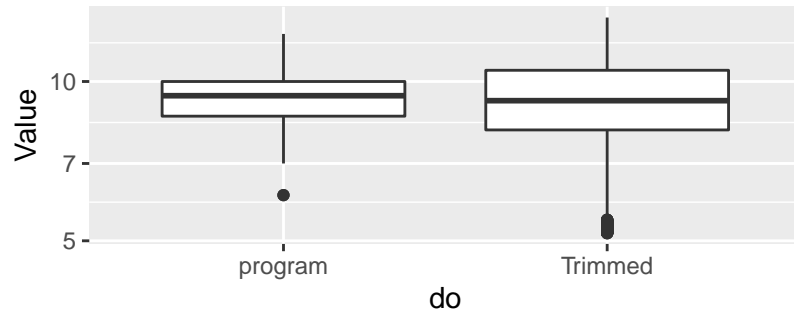
UT\_USGS



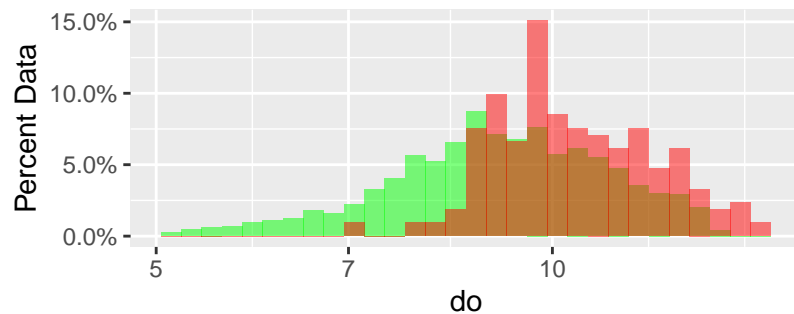
NV\_USGS



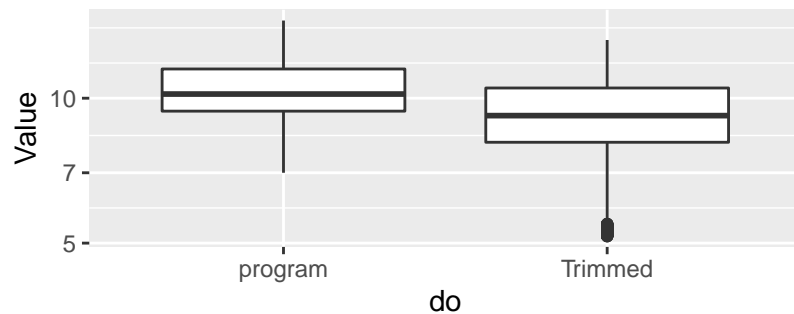
NV\_USGS



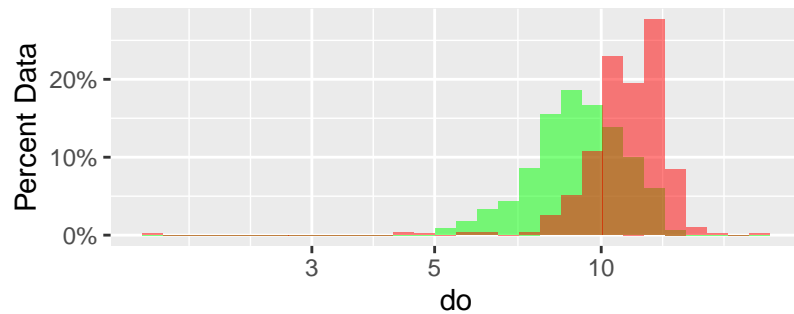
ID\_USGS



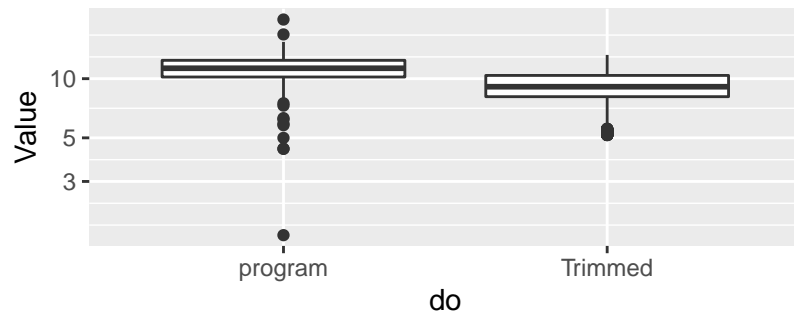
ID\_USGS



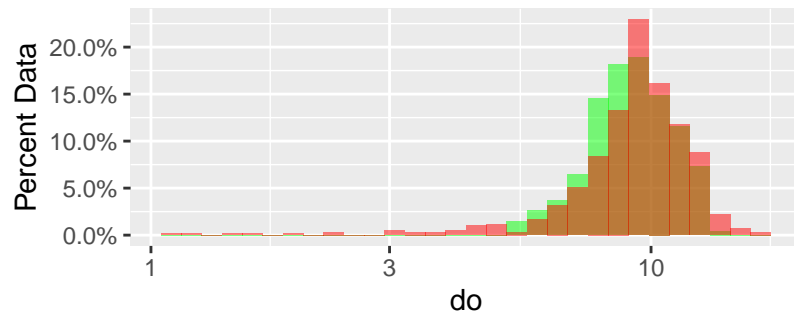
WA\_USGS



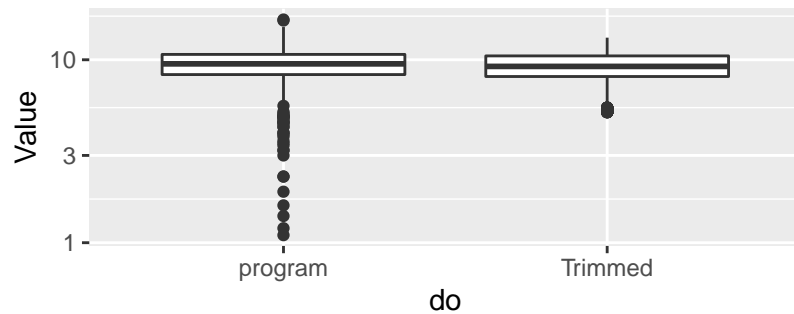
WA\_USGS



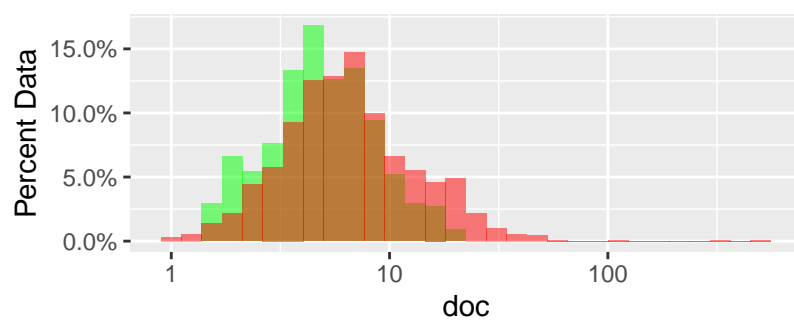
OR\_USGS



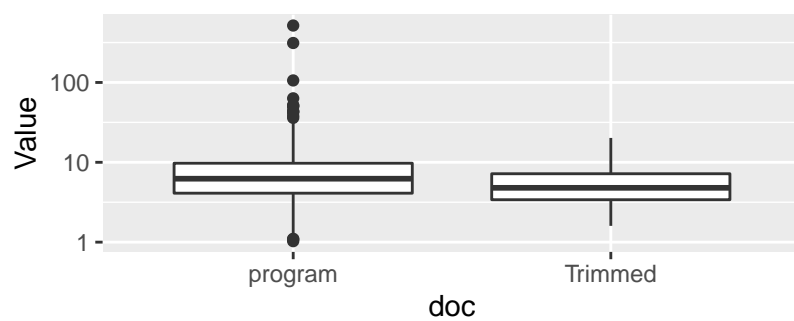
OR\_USGS



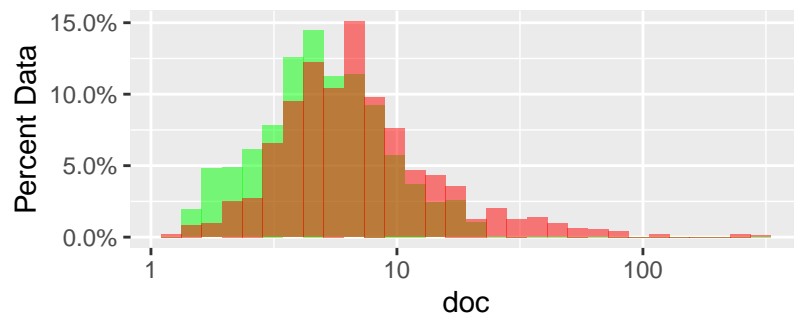
EPA\_NLA2012



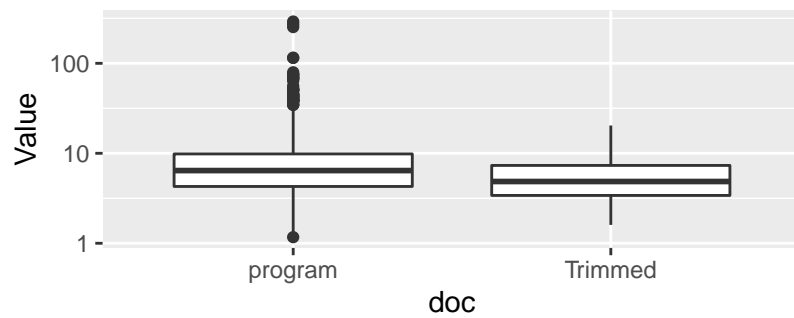
EPA\_NLA2012



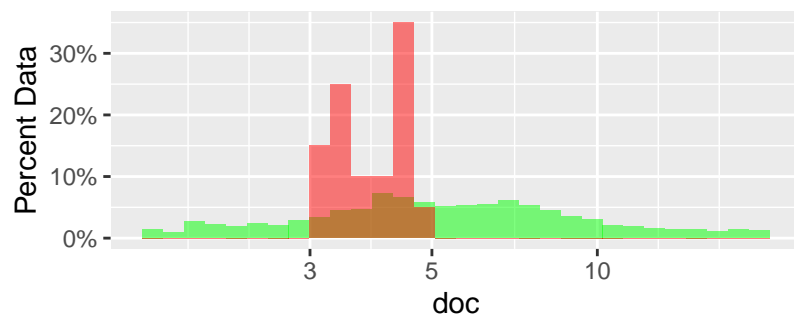
EPA\_NLA2007



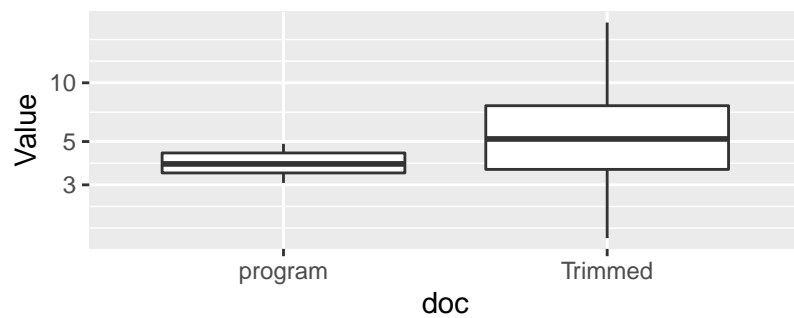
EPA\_NLA2007



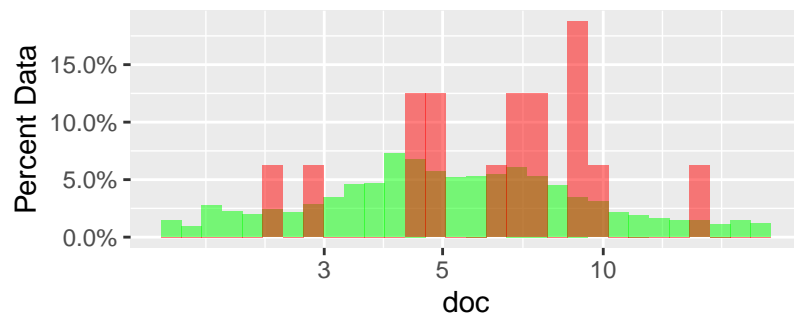
OH\_USGS



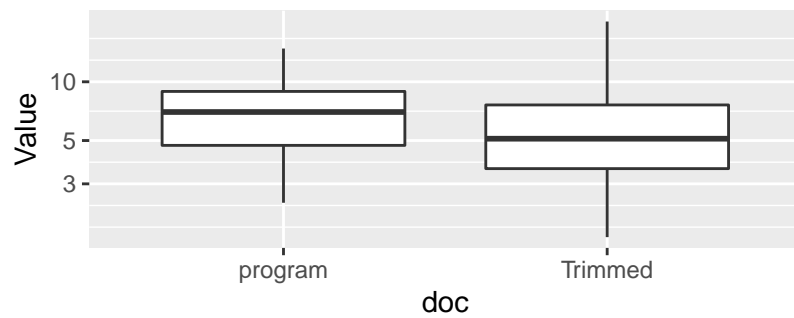
OH\_USGS



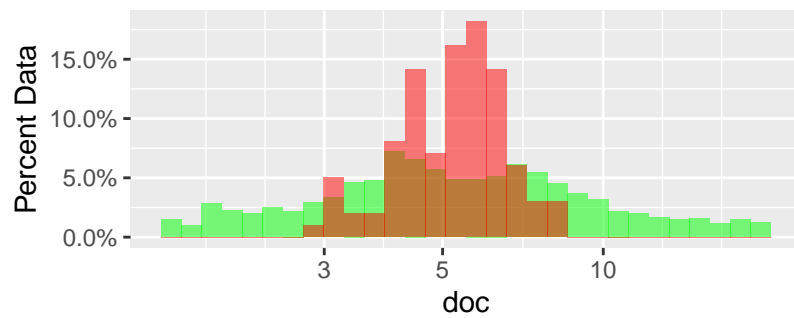
IL\_USGS



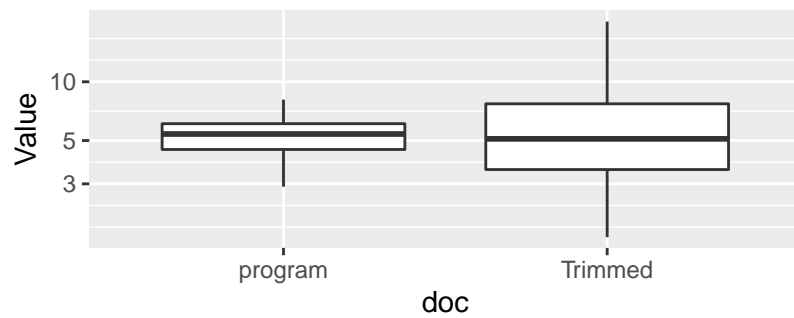
IL\_USGS



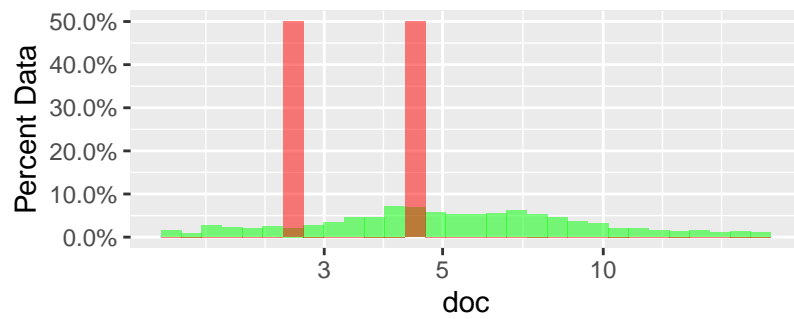
KS\_USGS



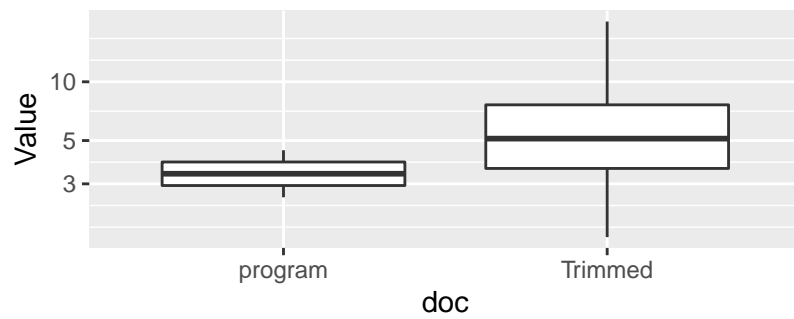
KS\_USGS



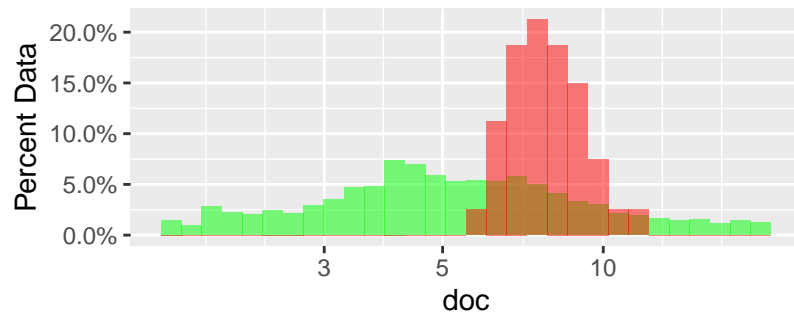
IA\_USGS



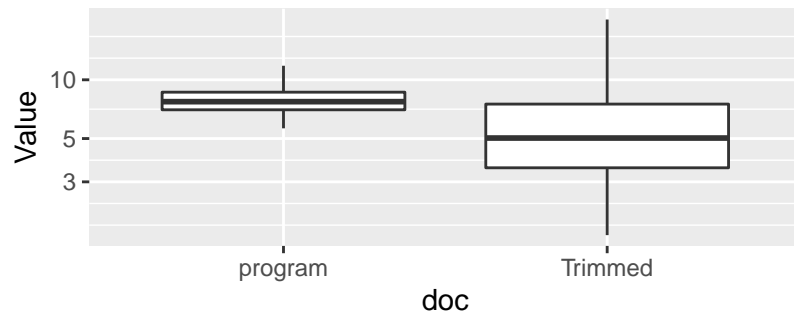
IA\_USGS



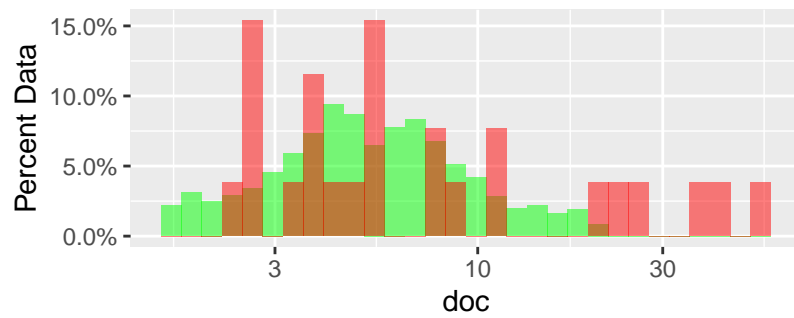
NC\_USGS



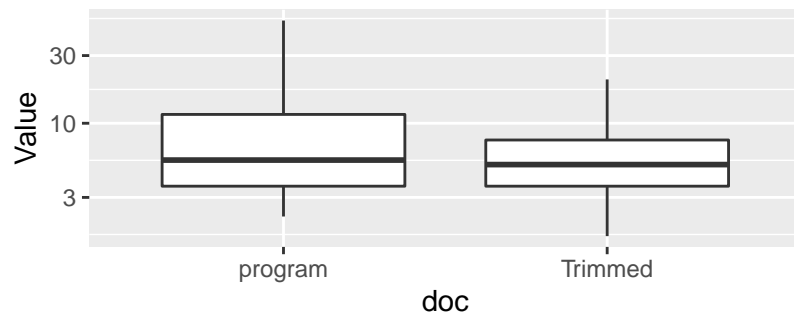
NC\_USGS



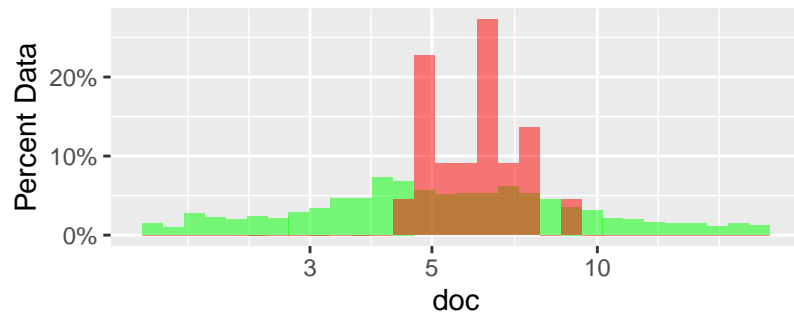
GA\_USGS



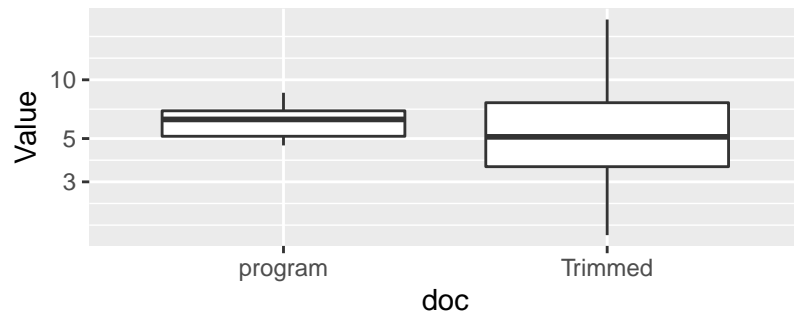
GA\_USGS



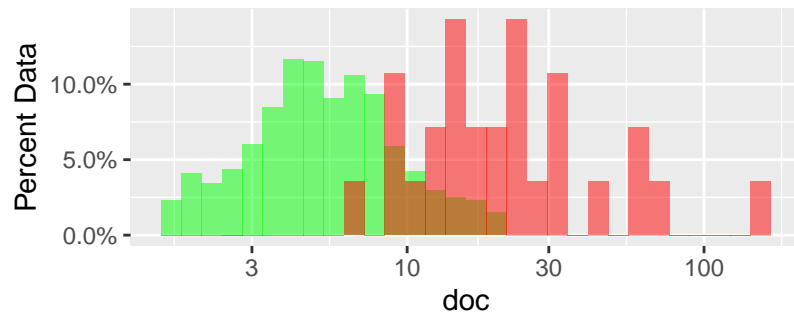
LA\_USGS



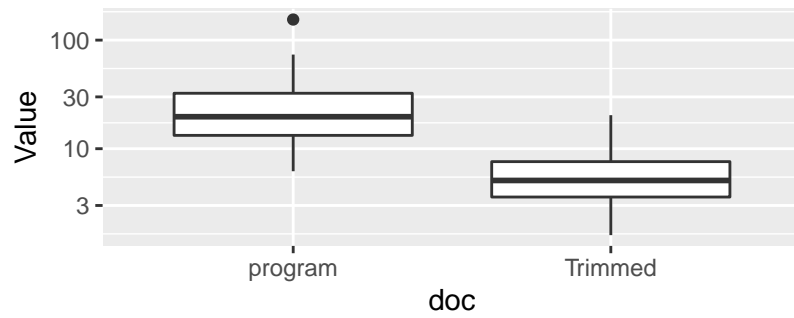
LA\_USGS



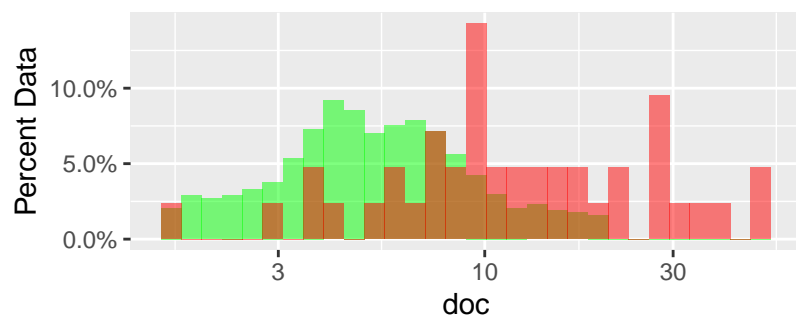
ND\_USGS



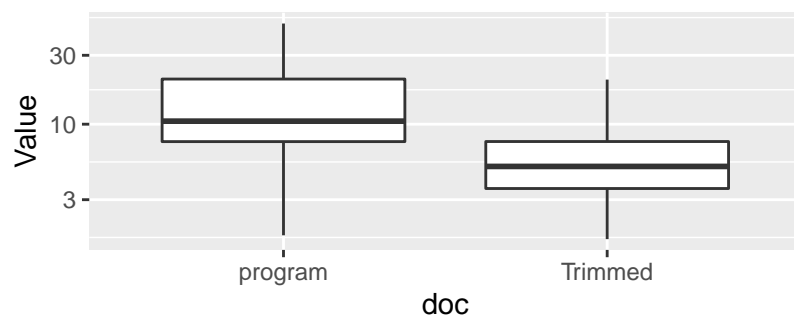
ND\_USGS



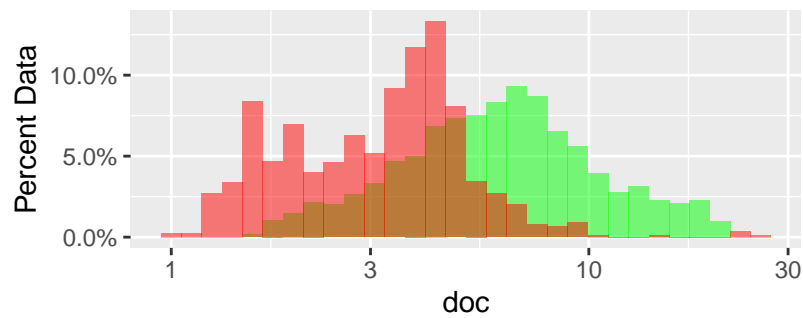
MT\_USGS



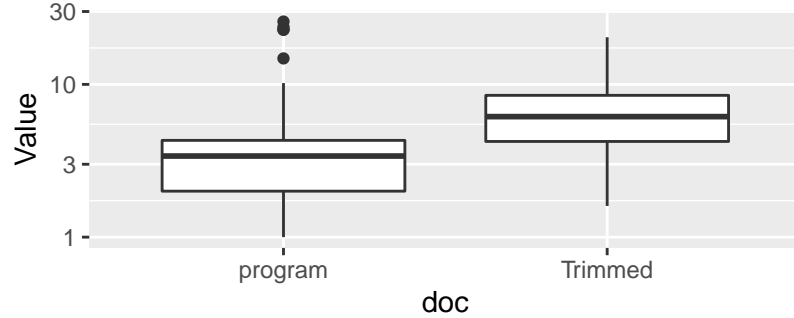
MT\_USGS



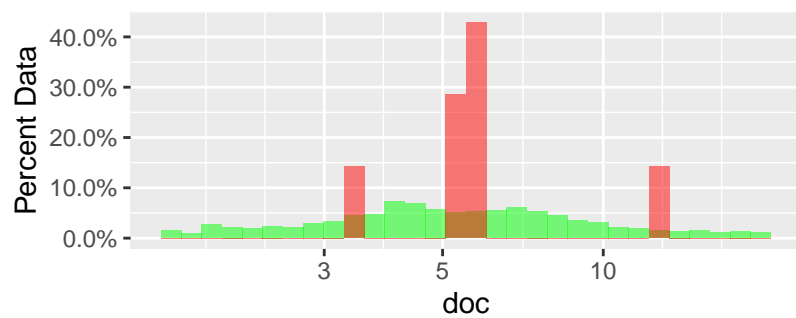
CO\_USGS



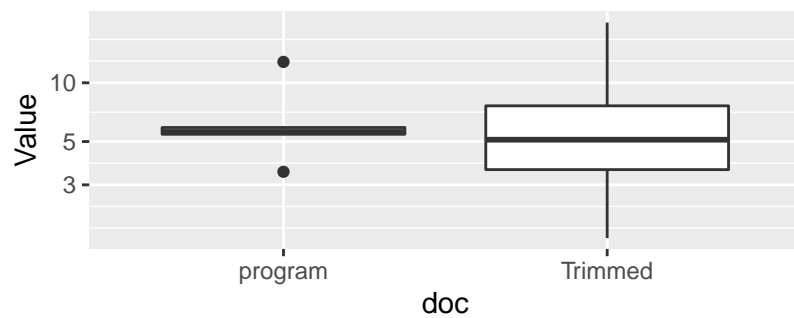
CO\_USGS



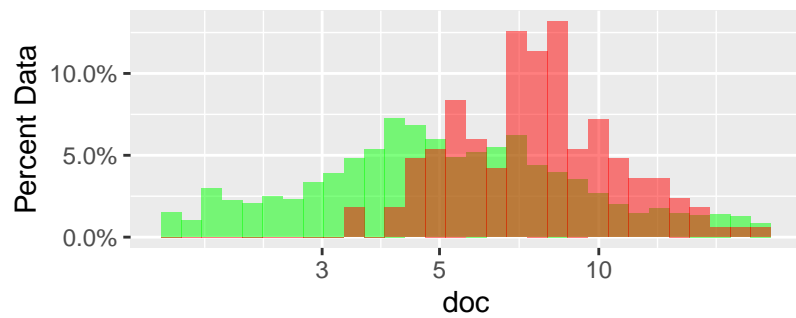
OK\_USGS



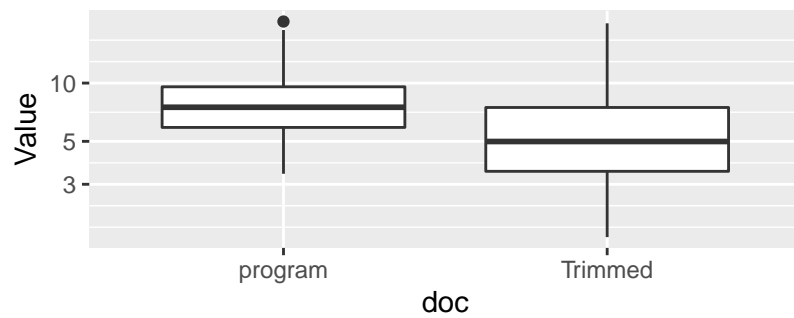
OK\_USGS



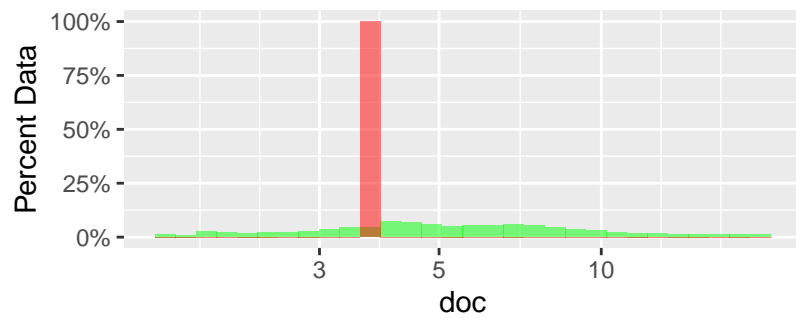
TX\_USGS



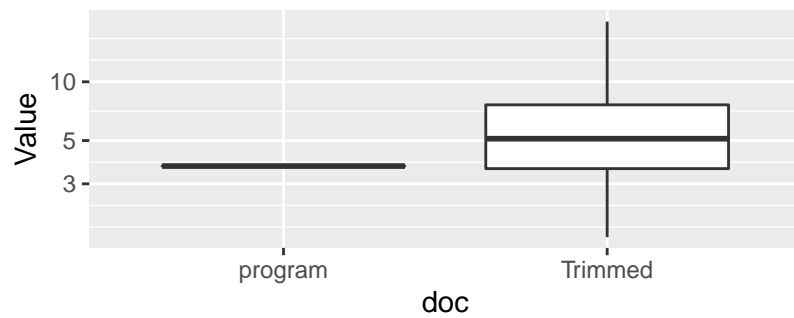
TX\_USGS



NM\_USGS

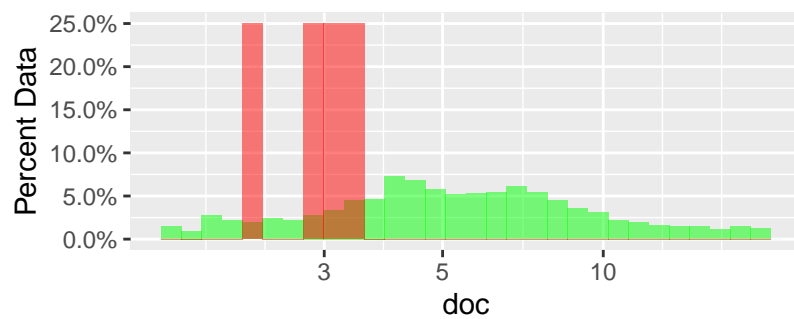


NM\_USGS

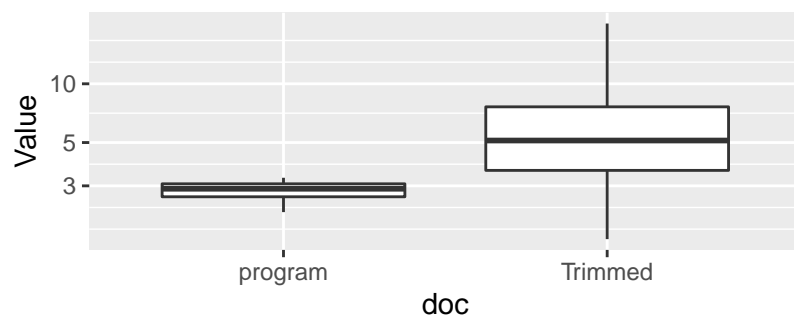




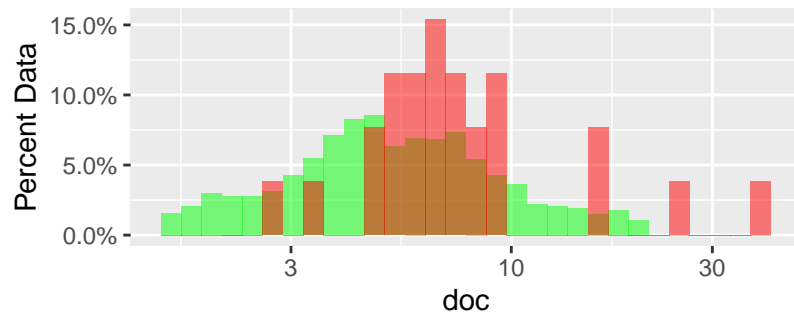
WY\_USGS



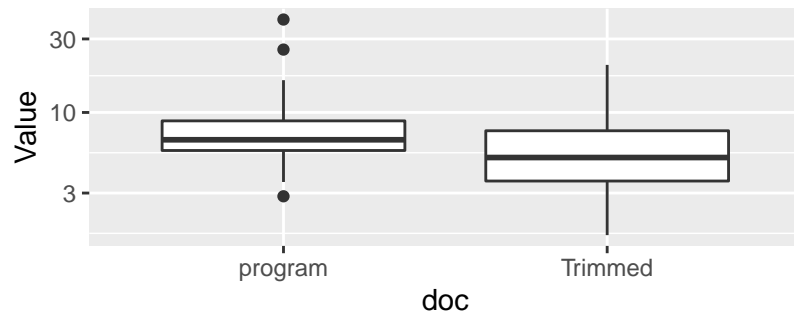
WY\_USGS



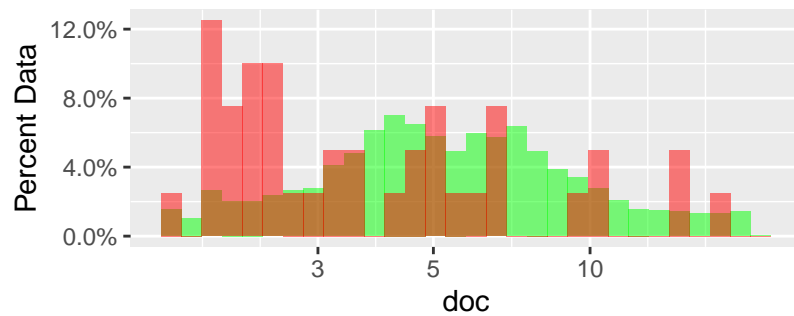
UT\_USGS



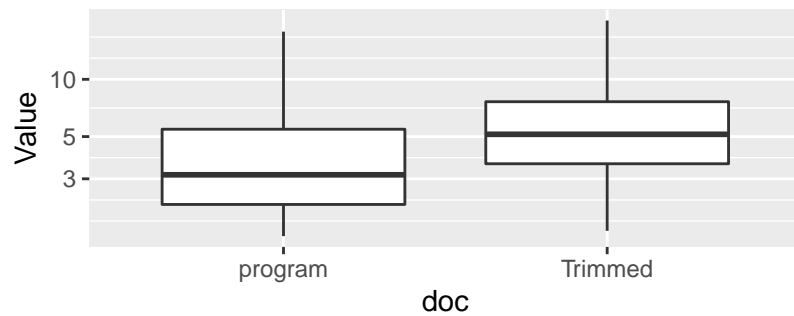
UT\_USGS



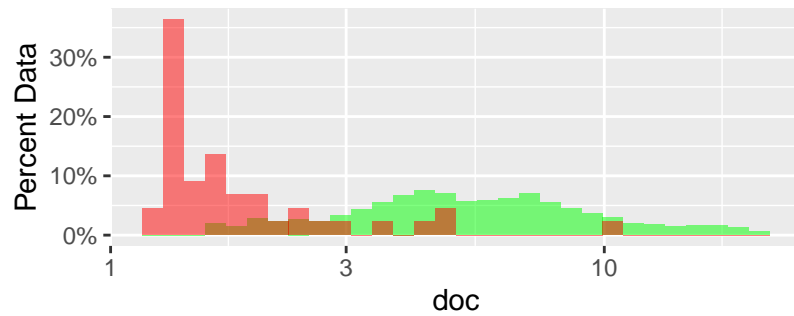
CA\_USGS



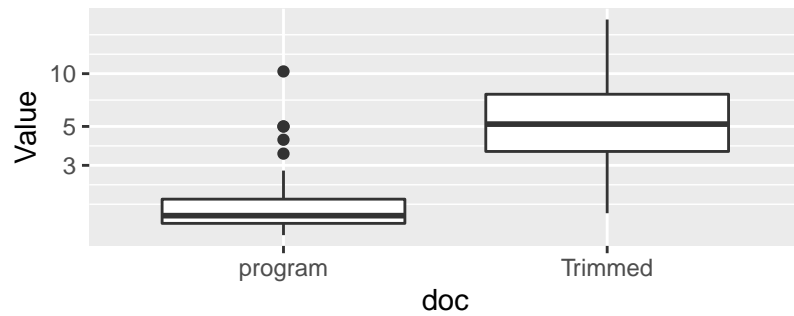
CA\_USGS



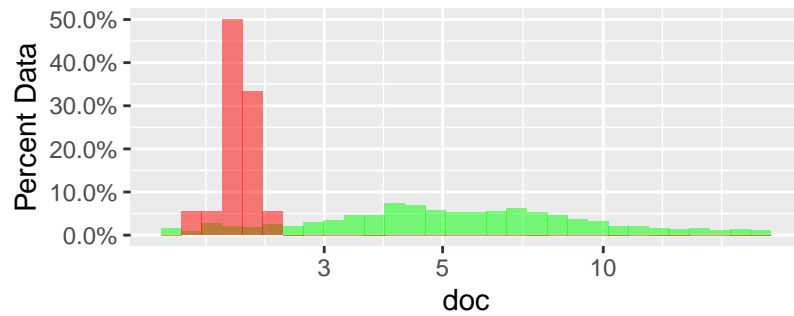
WA\_USGS



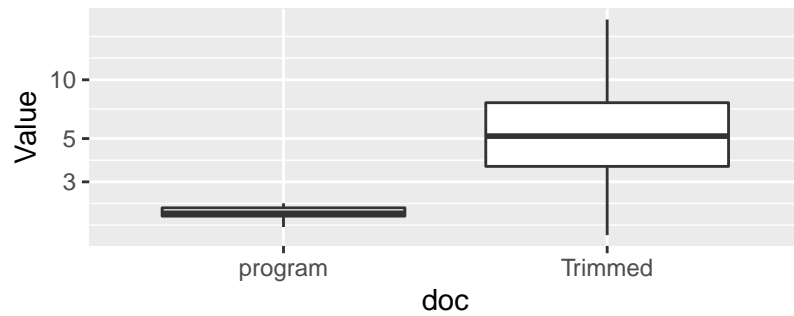
WA\_USGS



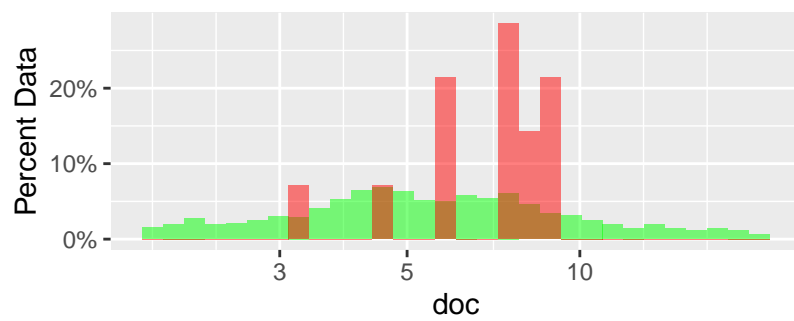
ID\_USGS



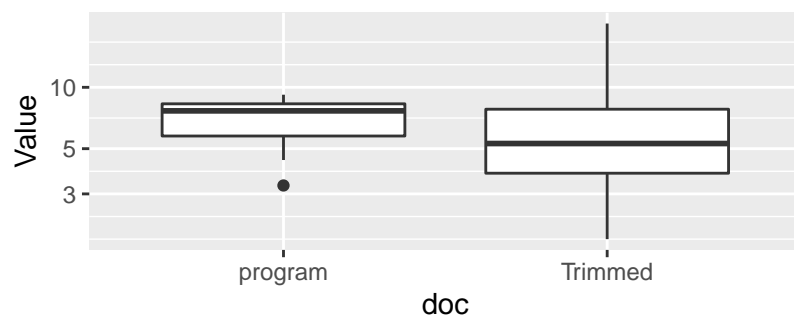
ID\_USGS



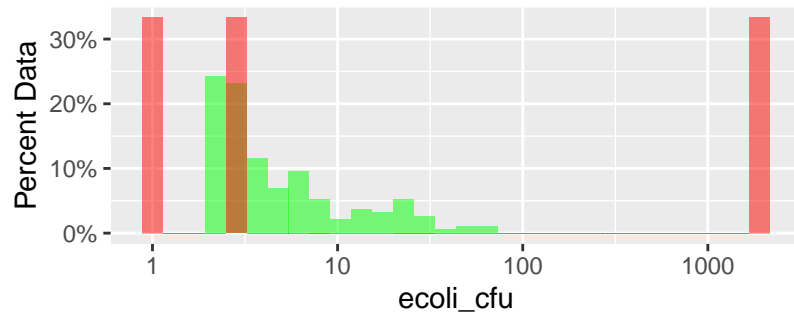
OR\_USGS



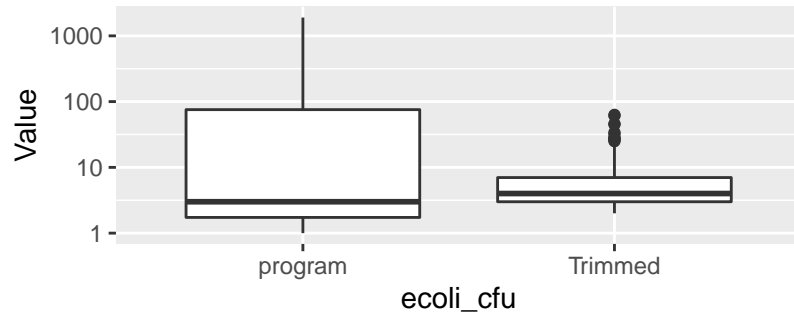
OR\_USGS



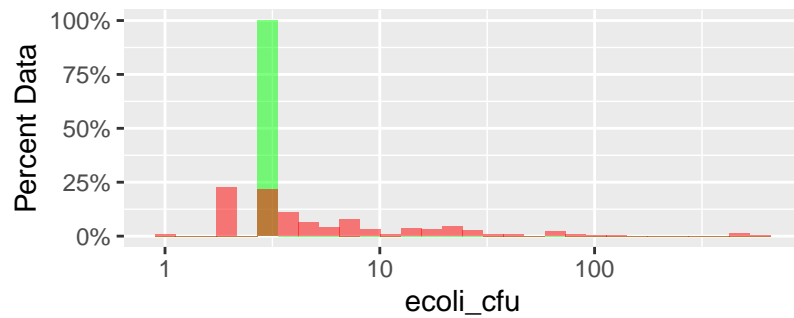
IA\_USGS



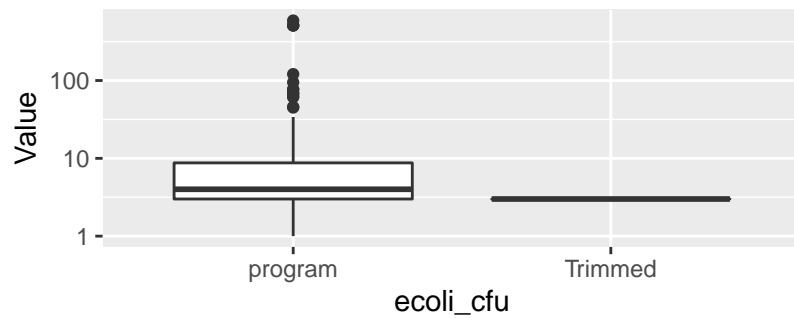
IA\_USGS



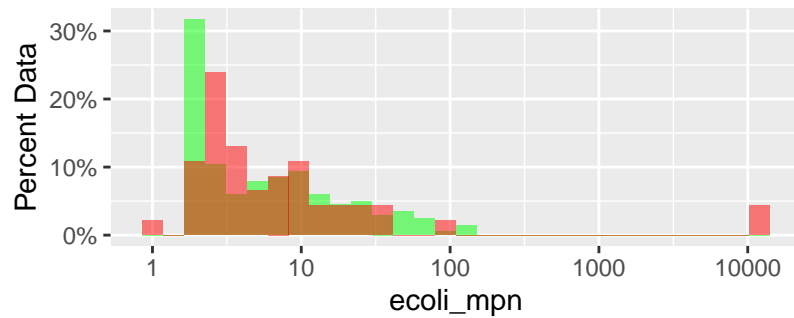
KS\_USGS



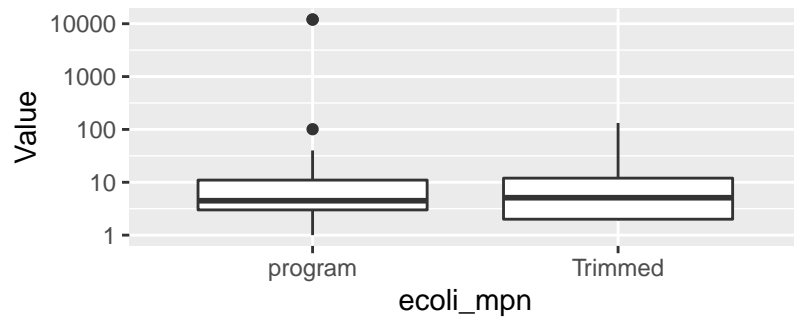
KS\_USGS



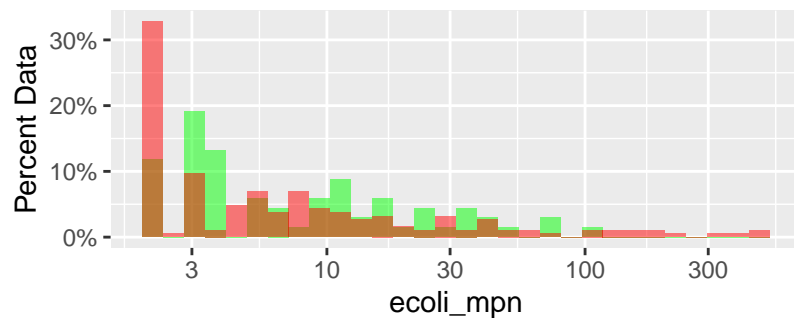
GA\_USGS



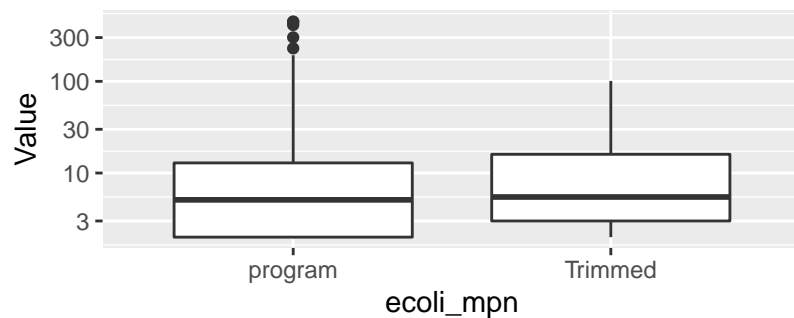
GA\_USGS



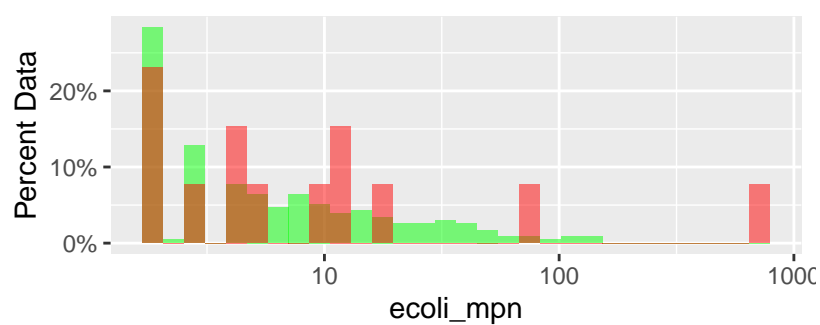
FL\_DEP\_FWMP



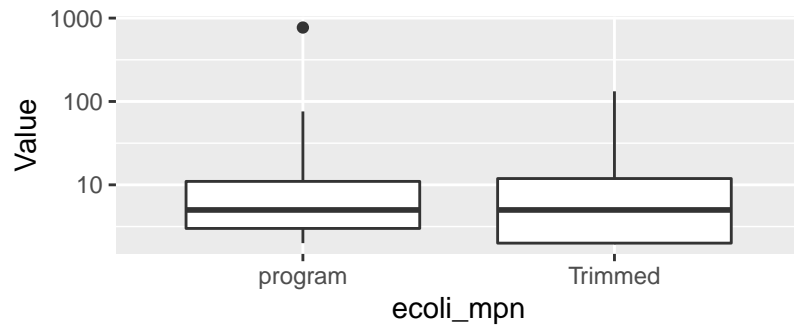
FL\_DEP\_FWMP



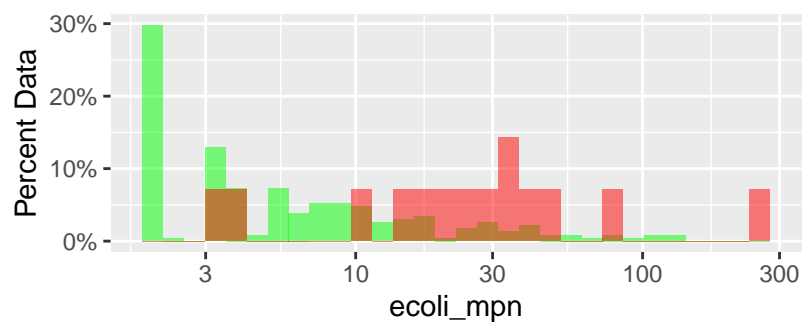
LA\_USGS



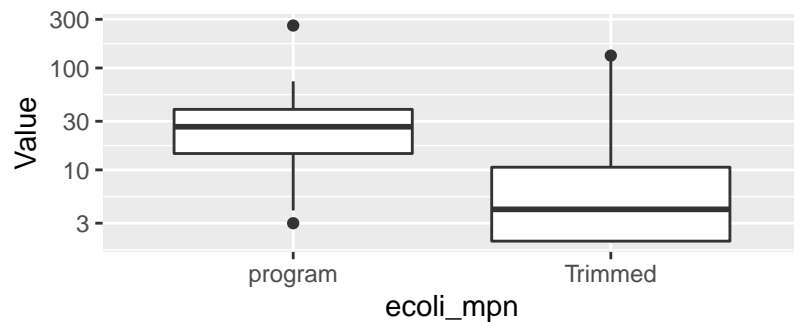
LA\_USGS



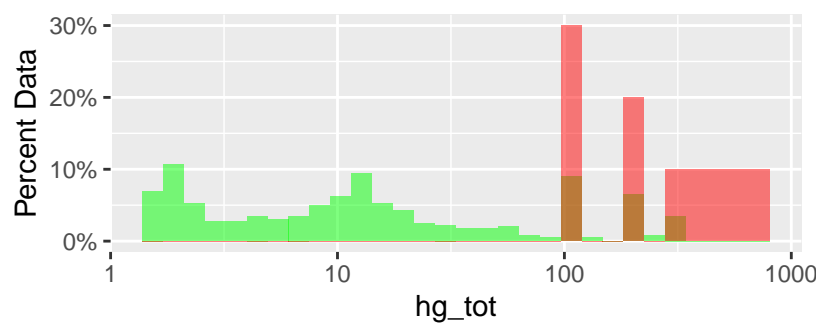
KS\_USGS



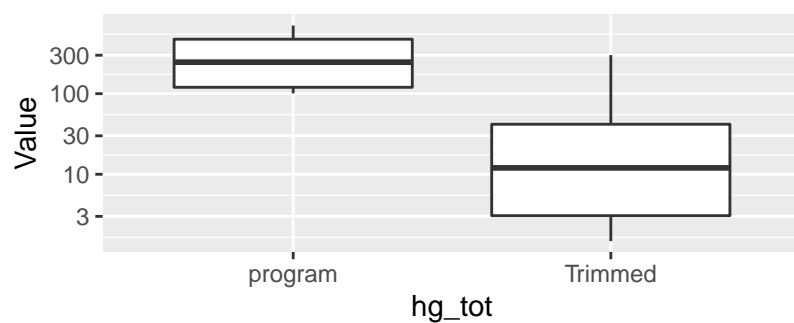
KS\_USGS



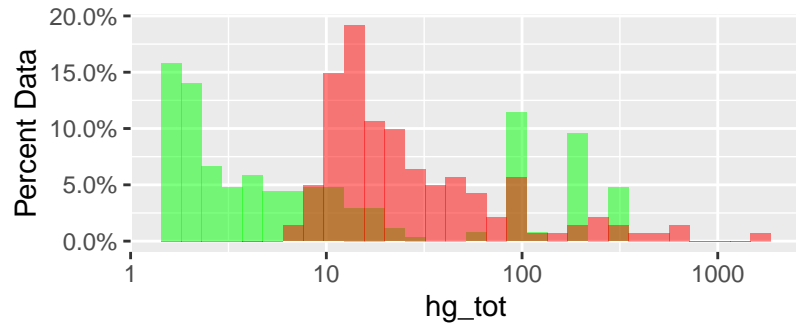
IL\_USGS



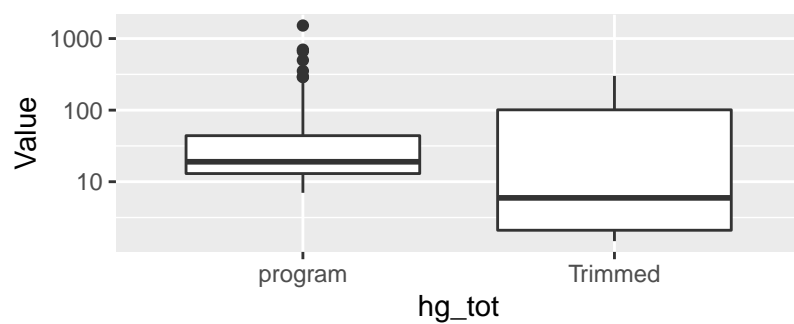
IL\_USGS



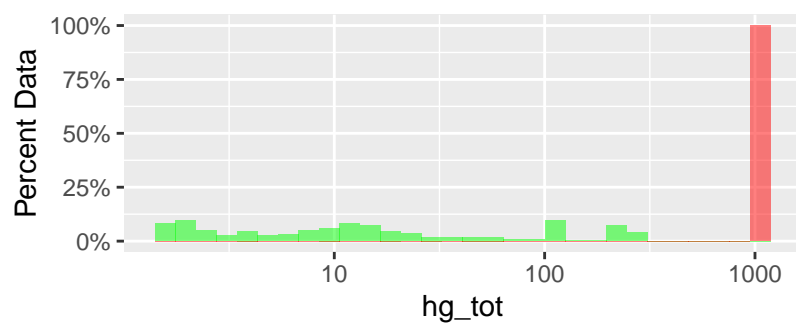
NC\_USGS



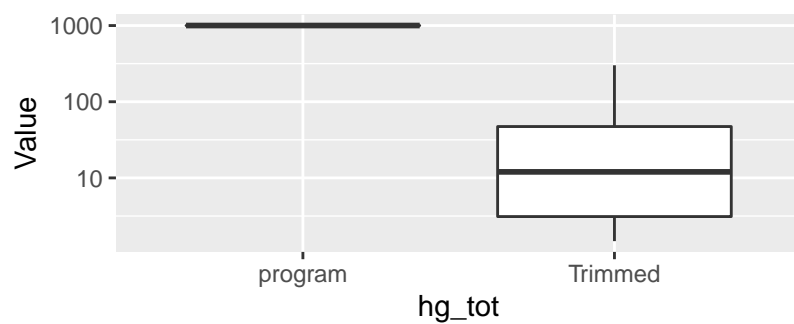
NC\_USGS



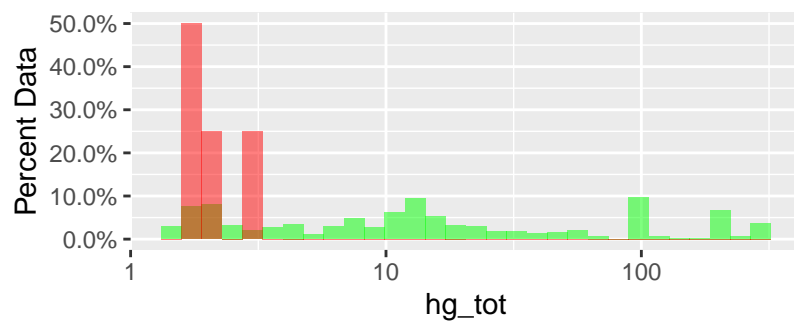
TN\_USGS



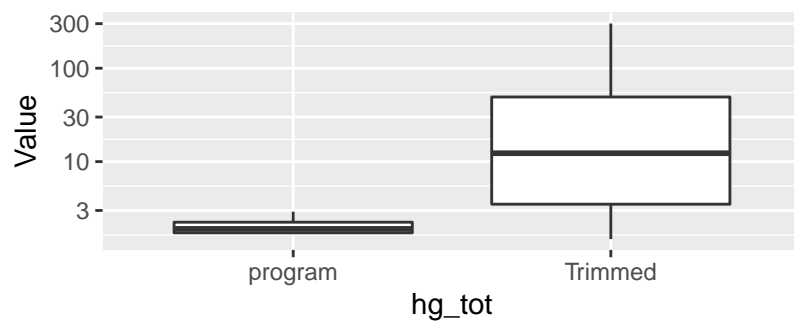
TN\_USGS



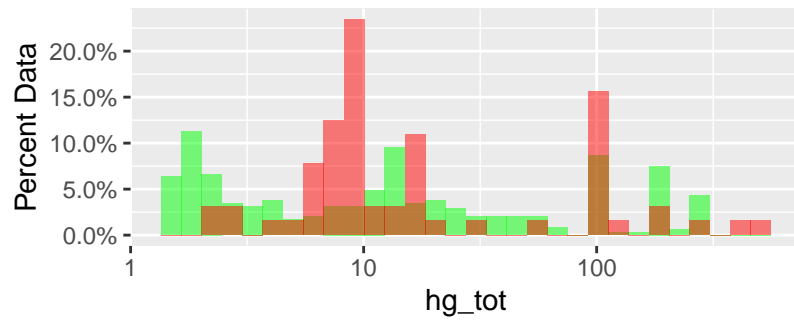
LA\_USGS



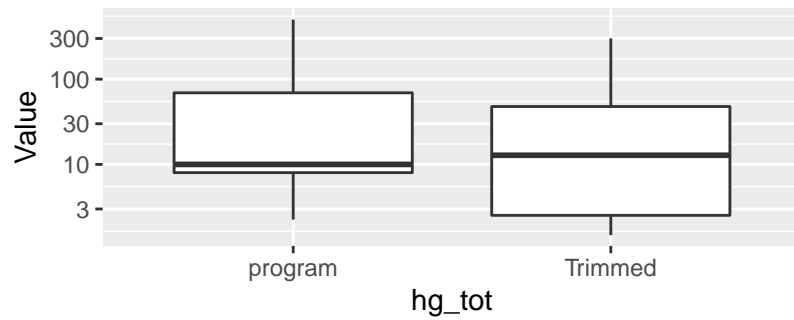
LA\_USGS



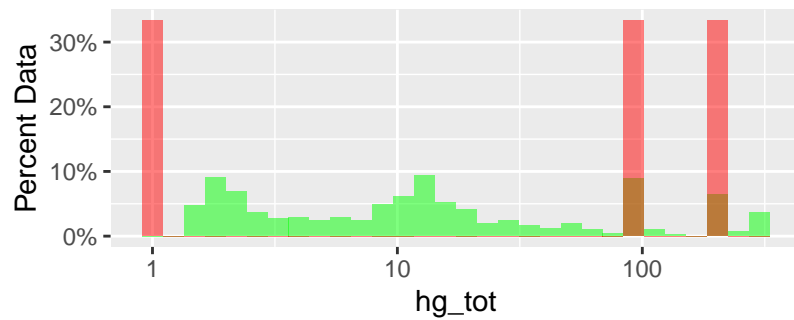
ND\_USGS



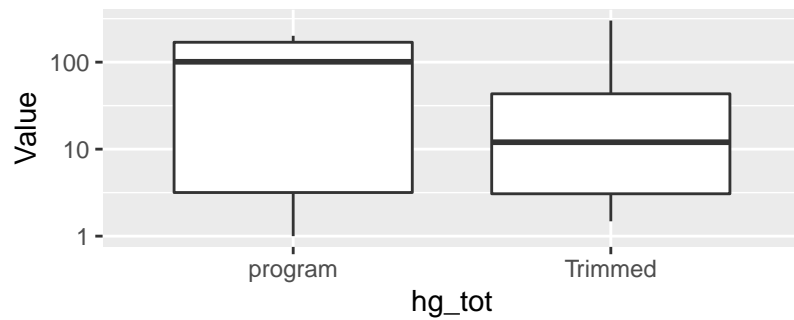
ND\_USGS



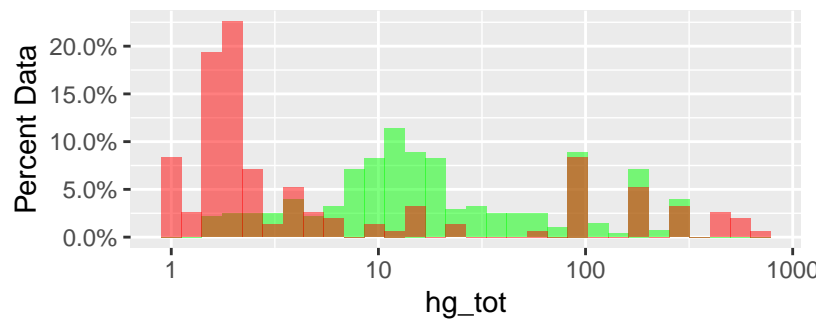
MT\_USGS



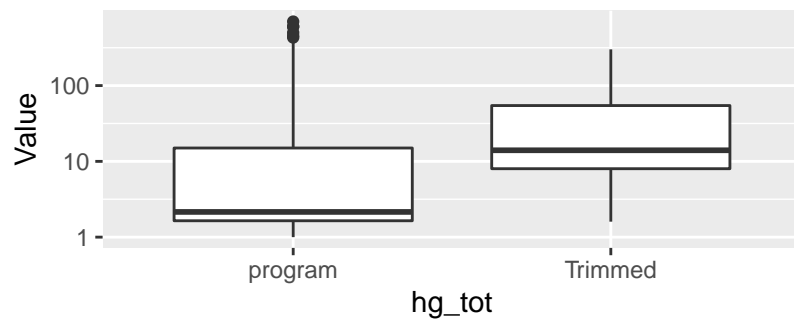
MT\_USGS



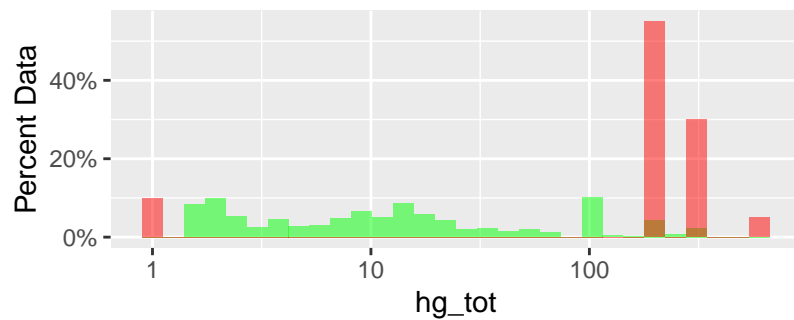
CO\_USGS



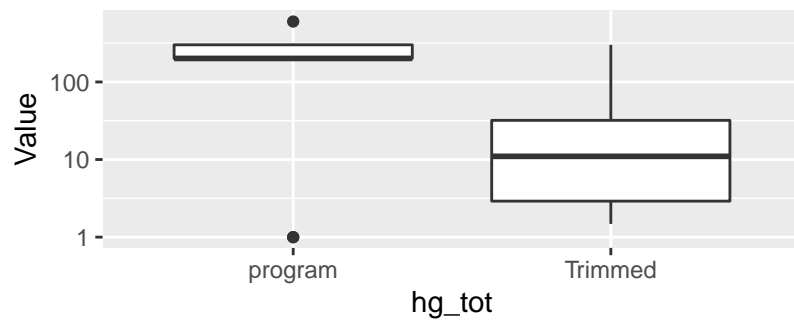
CO\_USGS



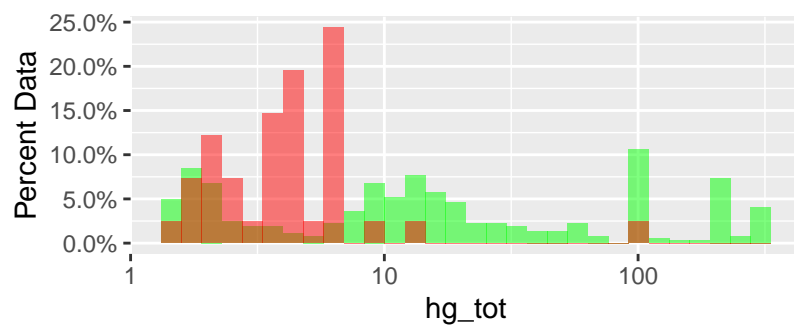
OK\_USGS



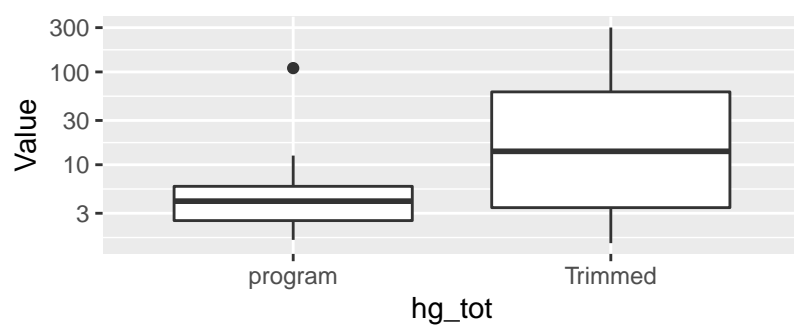
OK\_USGS



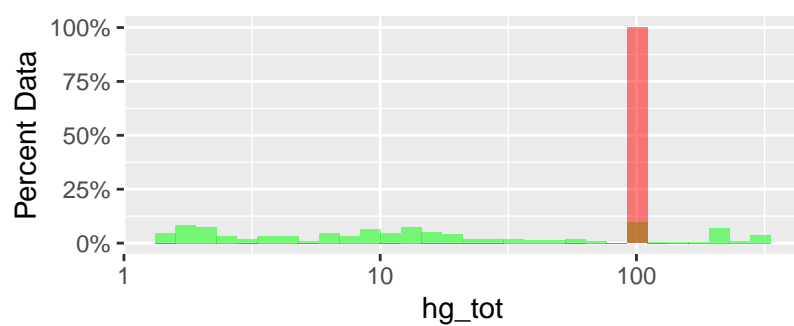
UT\_USGS



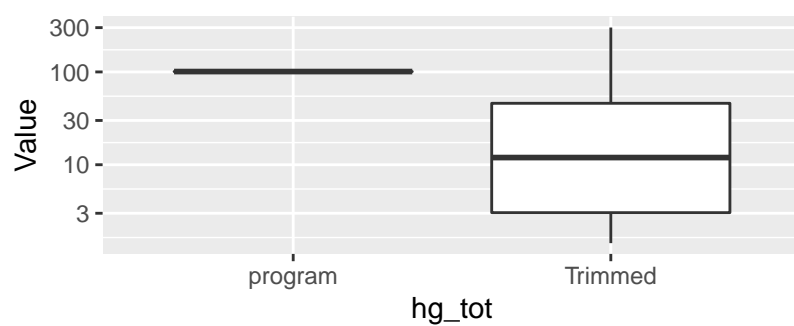
UT\_USGS



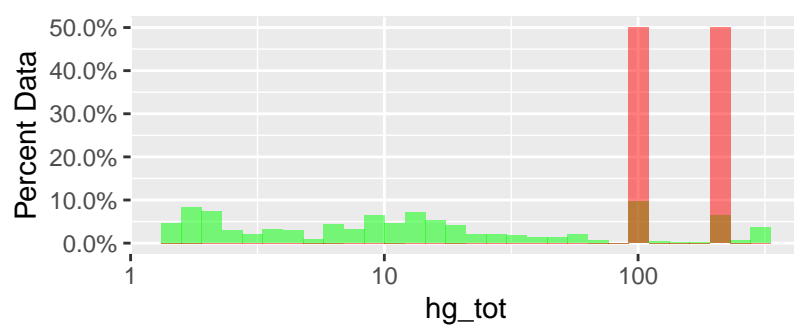
WA\_USGS



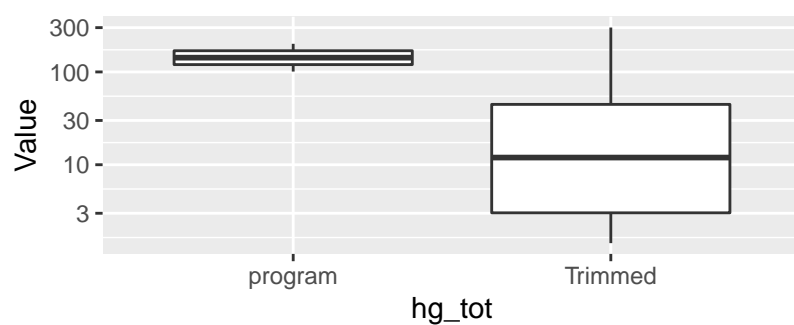
WA\_USGS



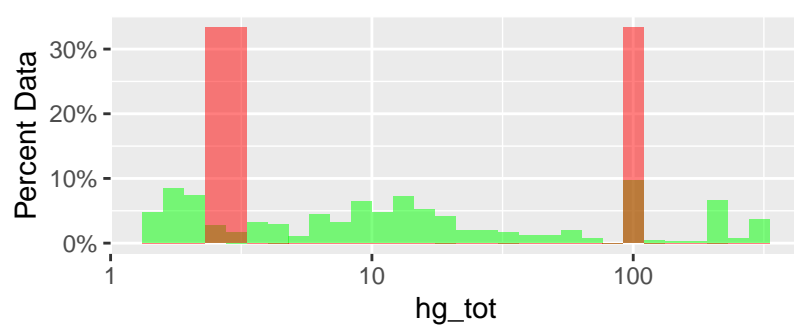
ID\_USGS



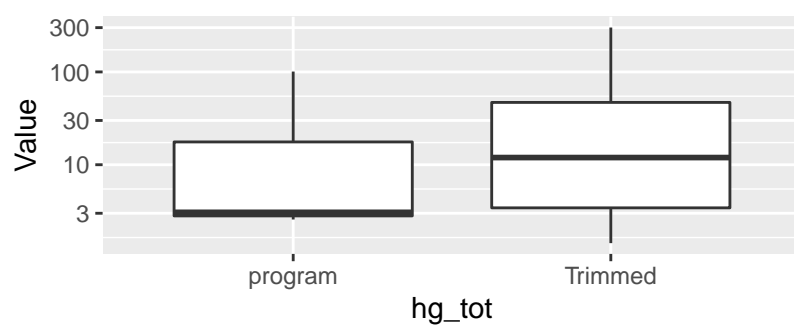
ID\_USGS



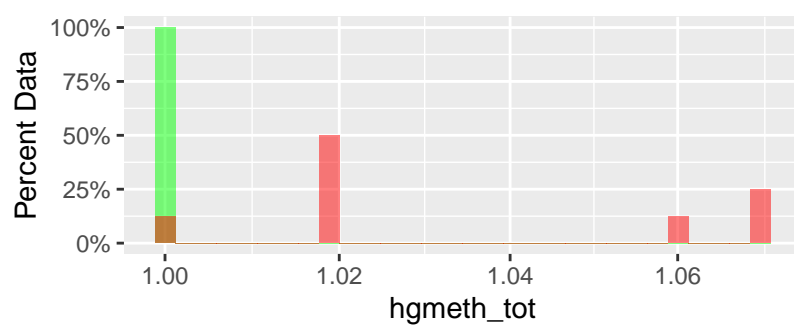
CA\_USGS



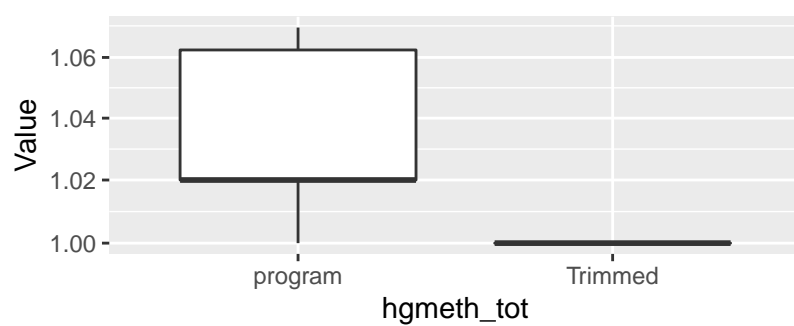
CA\_USGS



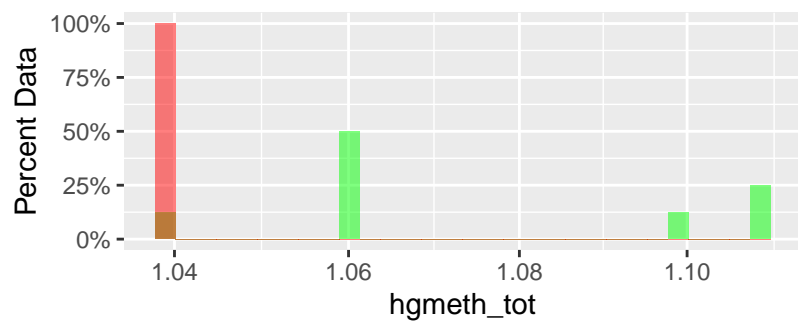
LA\_USGS



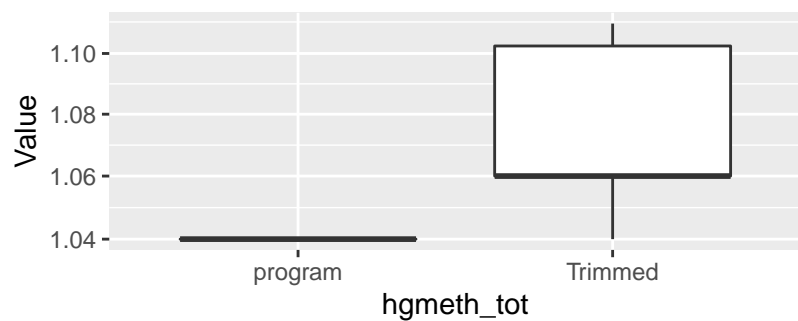
LA\_USGS



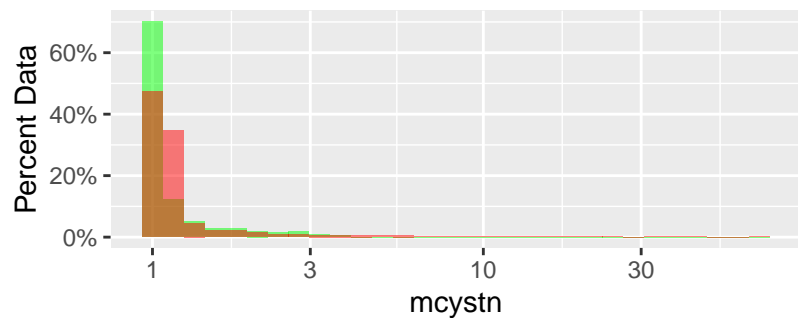
CA\_USGS



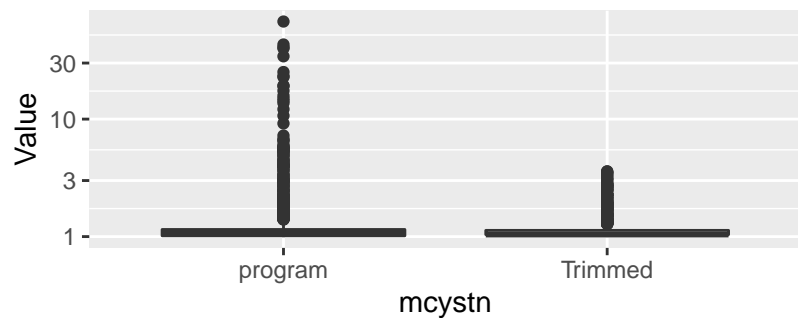
CA\_USGS



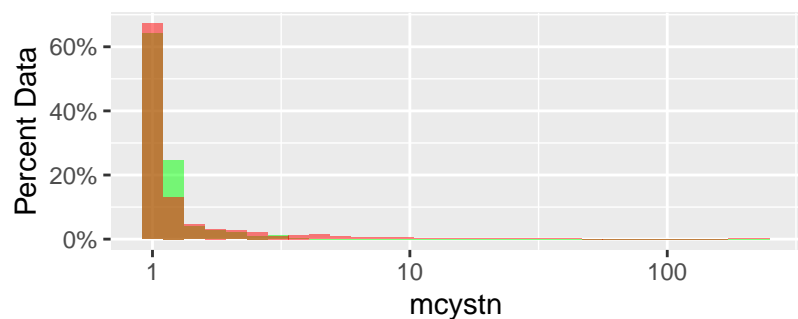
EPA\_NLA2012



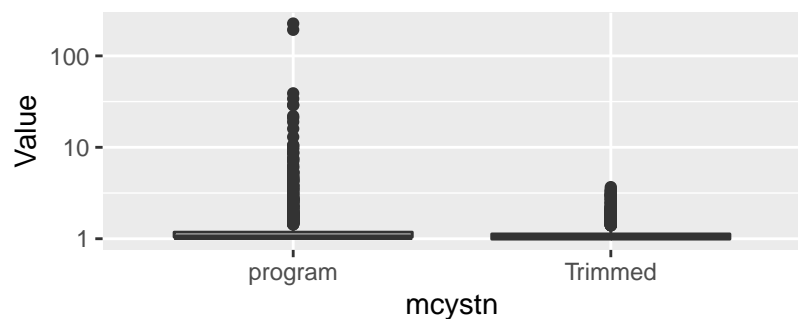
EPA\_NLA2012



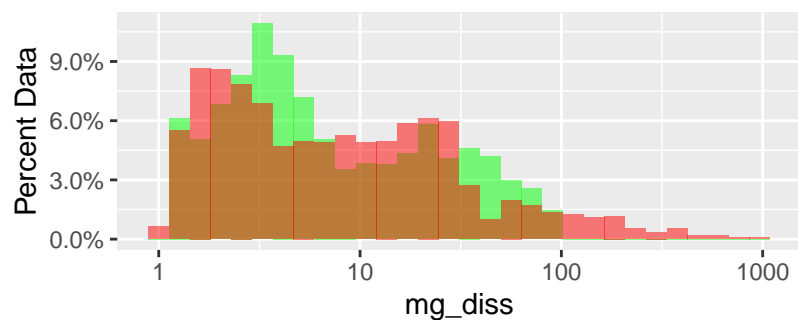
EPA\_NLA2007



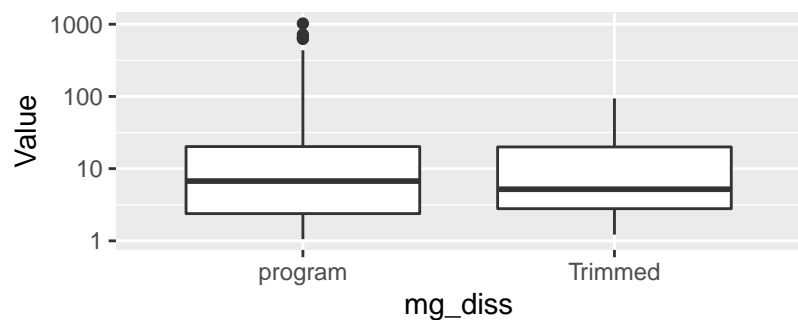
EPA\_NLA2007



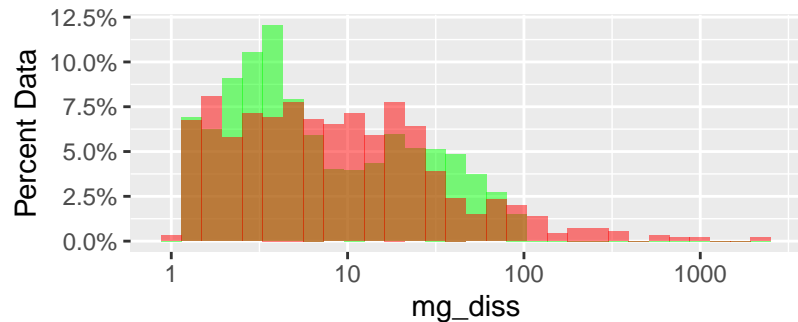
EPA\_NLA2012



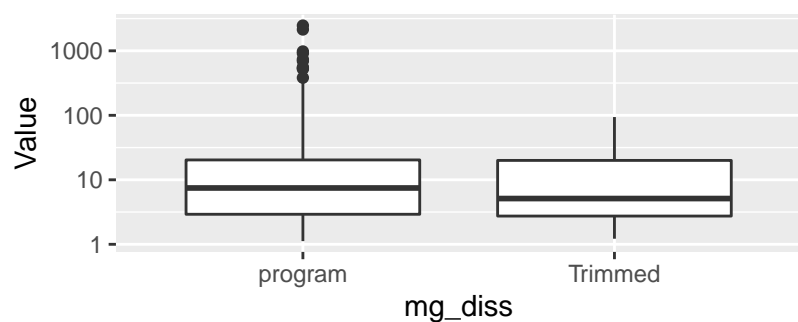
EPA\_NLA2012



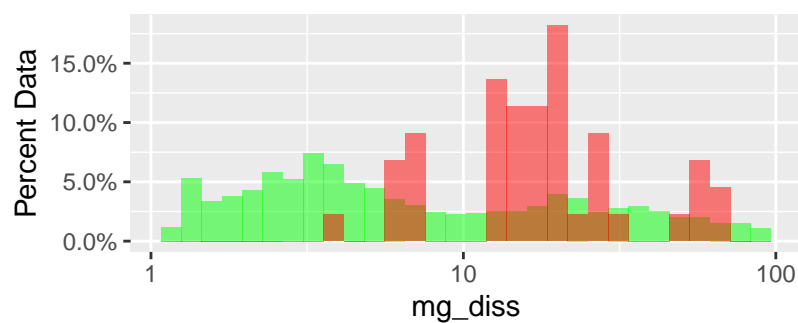
EPA\_NLA2007



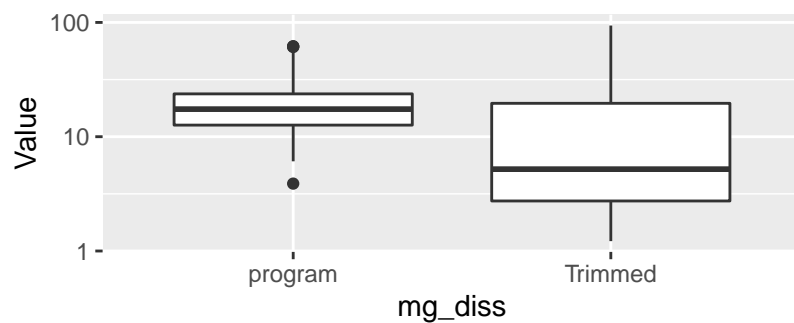
EPA\_NLA2007



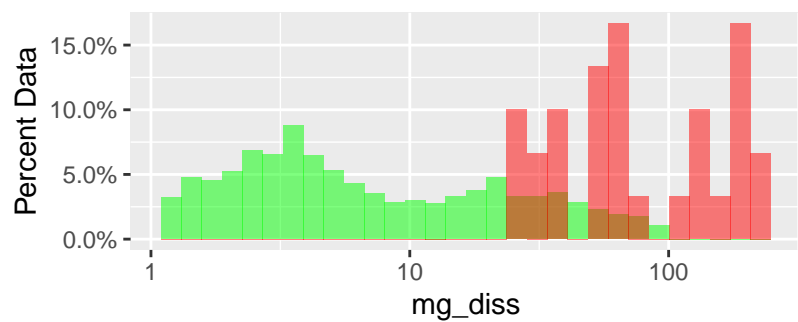
OH\_USGS



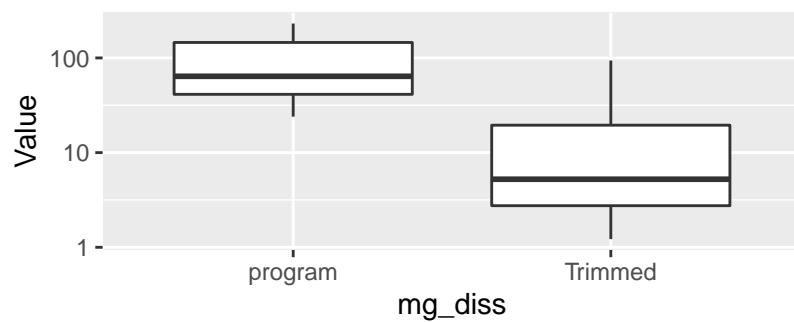
OH\_USGS



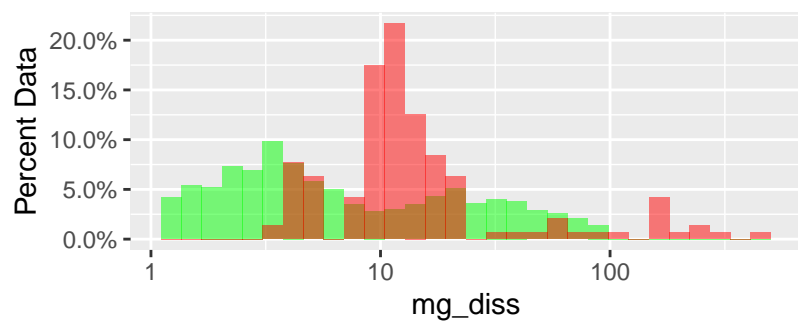
IL\_USGS



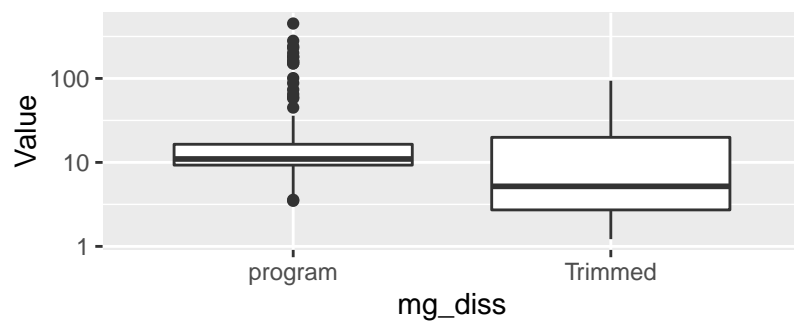
IL\_USGS



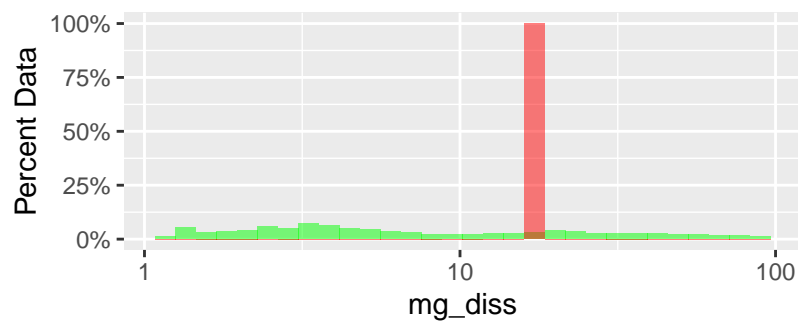
KS\_USGS



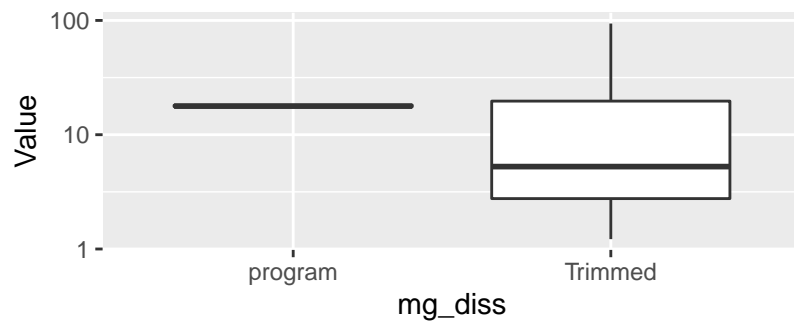
KS\_USGS



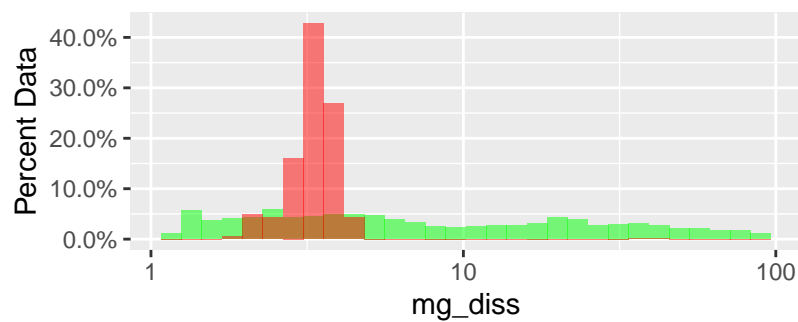
IA\_USGS



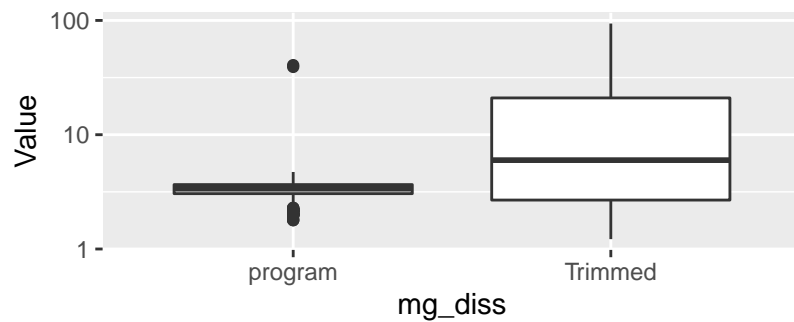
IA\_USGS



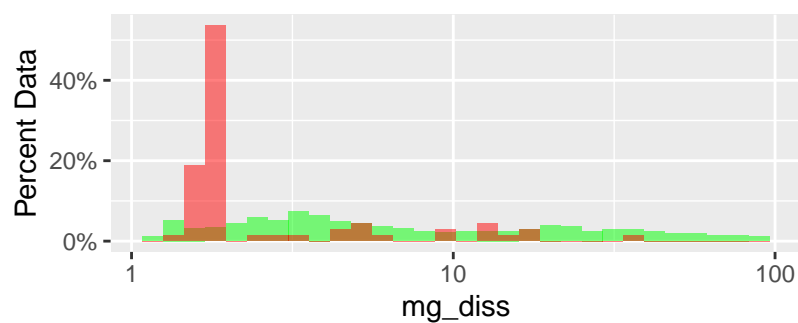
NC\_USGS



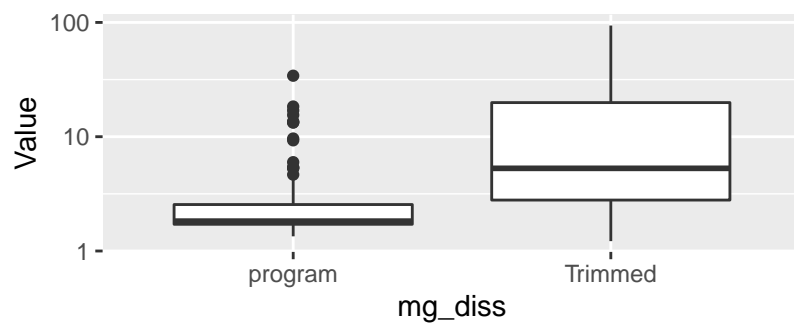
NC\_USGS



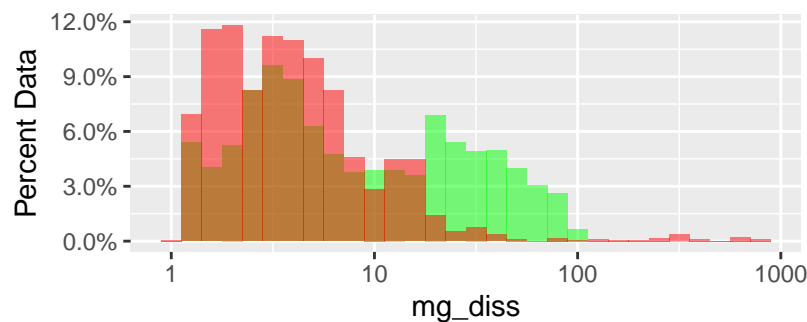
GA\_USGS



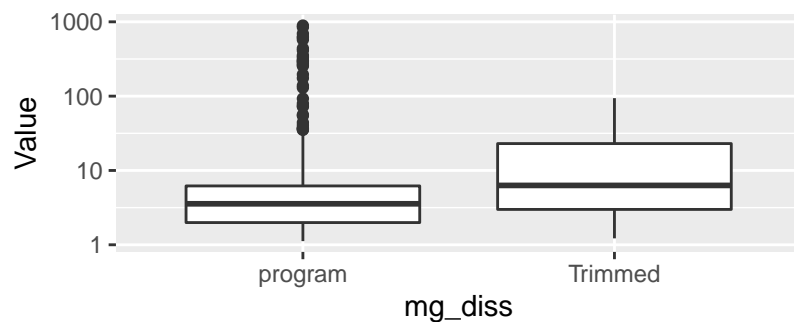
GA\_USGS



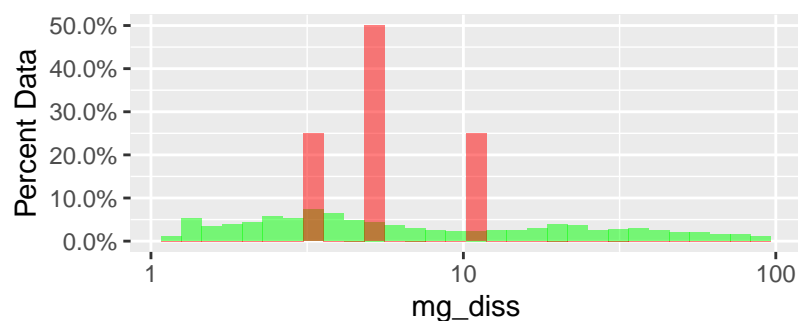
FL\_DEP\_FWMP



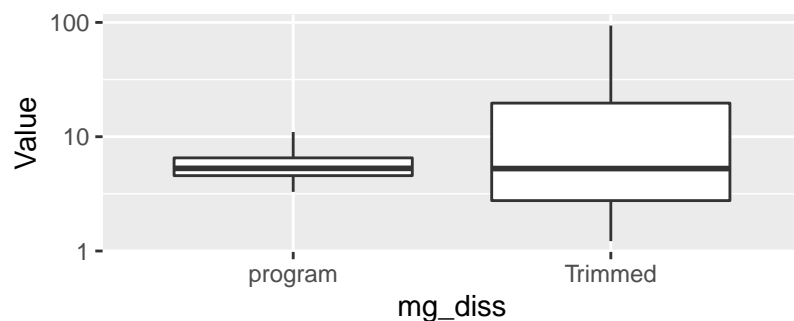
FL\_DEP\_FWMP



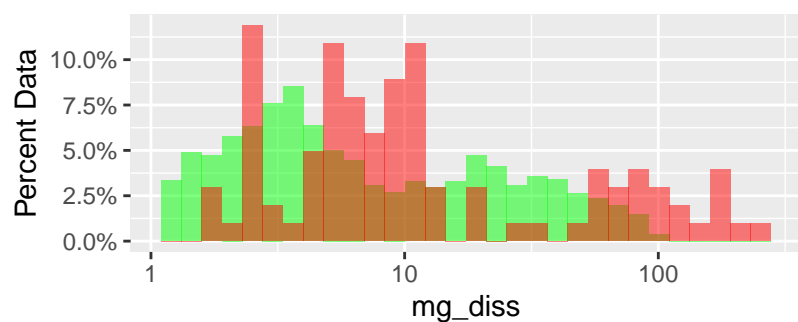
TN\_USGS



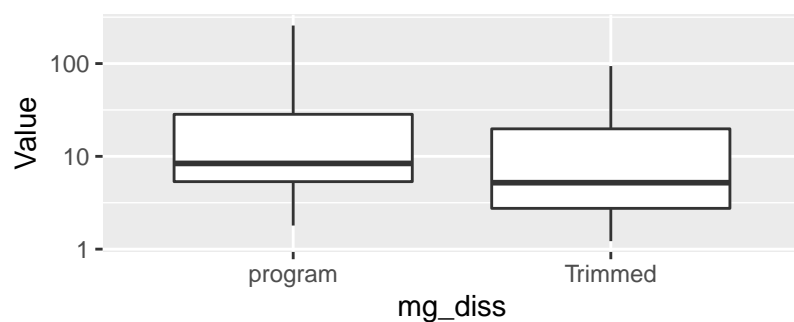
TN\_USGS



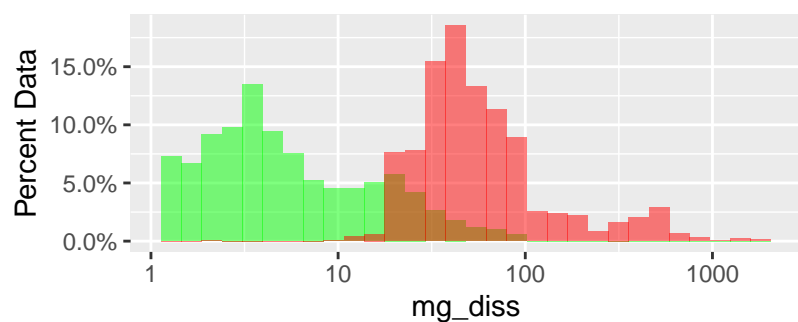
LA\_USGS



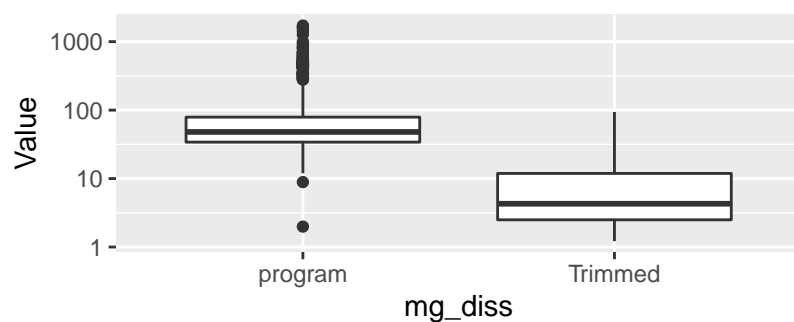
LA\_USGS



ND\_USGS

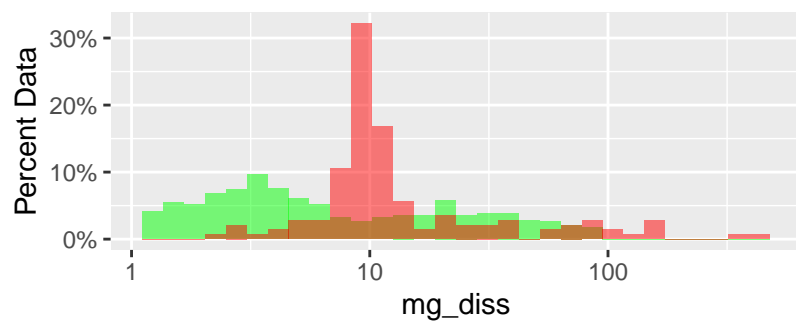


ND\_USGS

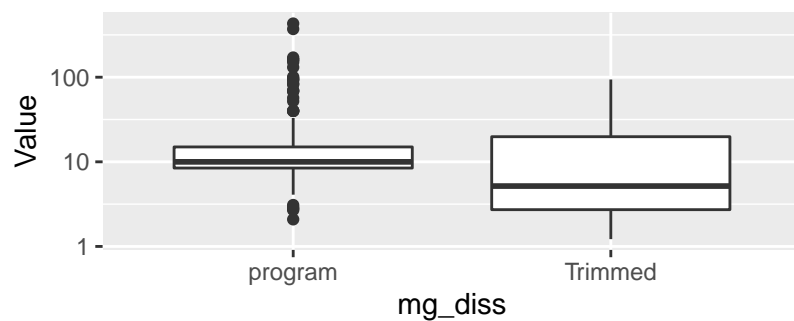




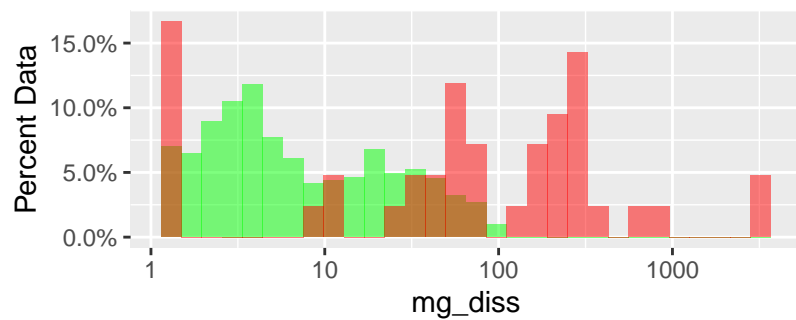
MT\_USGS



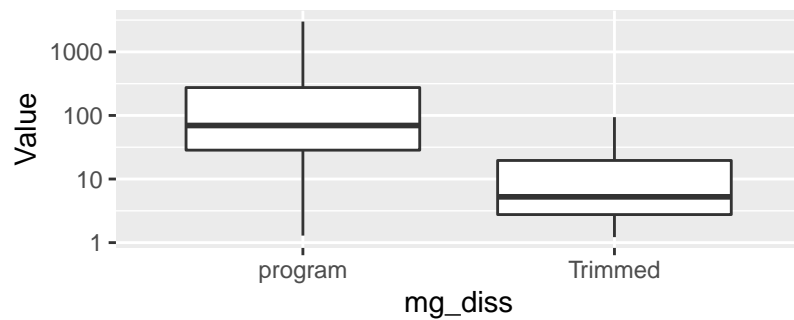
MT\_USGS



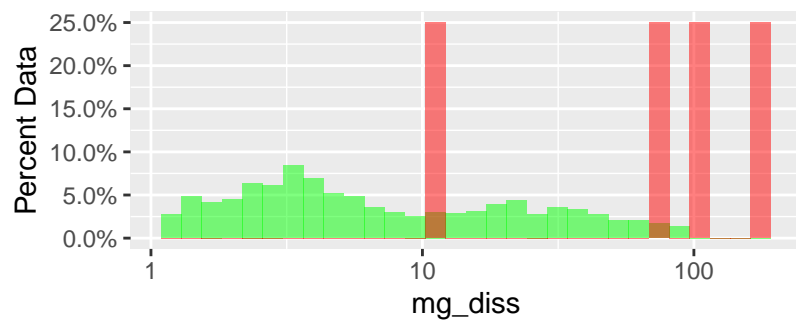
WY\_USGS



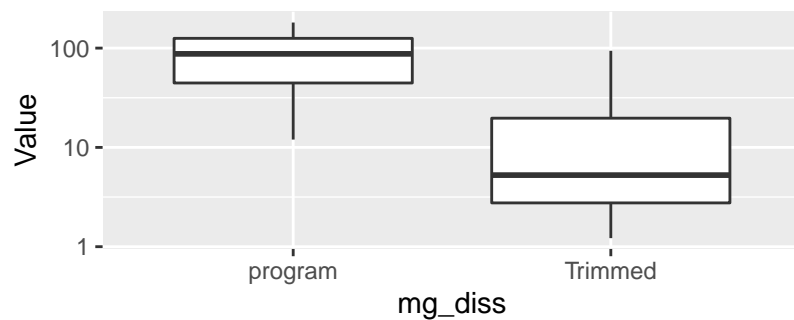
WY\_USGS



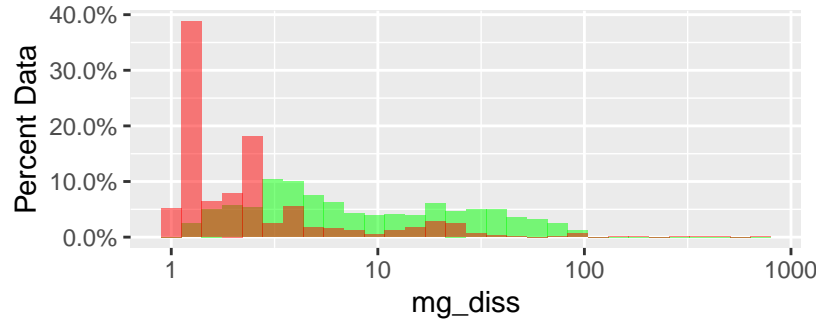
SD\_USGS



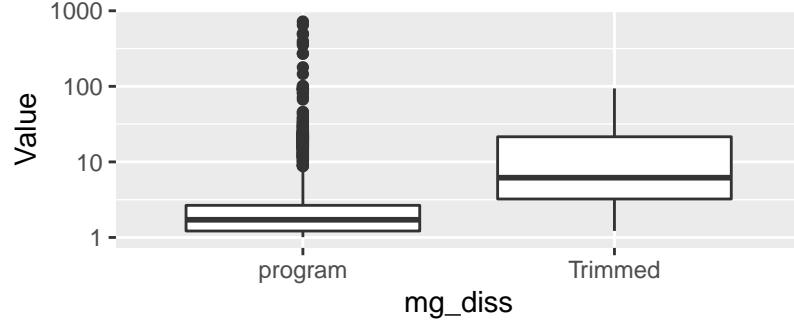
SD\_USGS



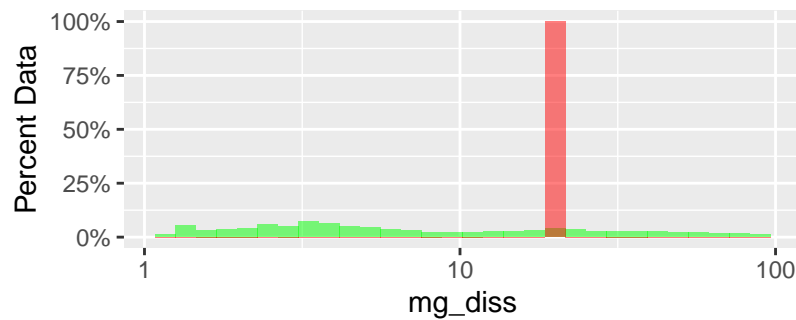
CO\_USGS



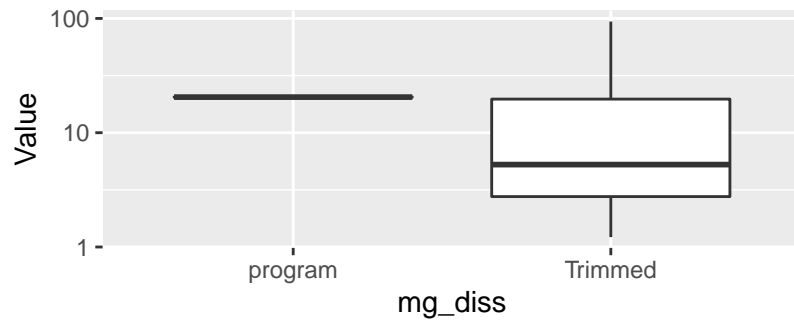
CO\_USGS



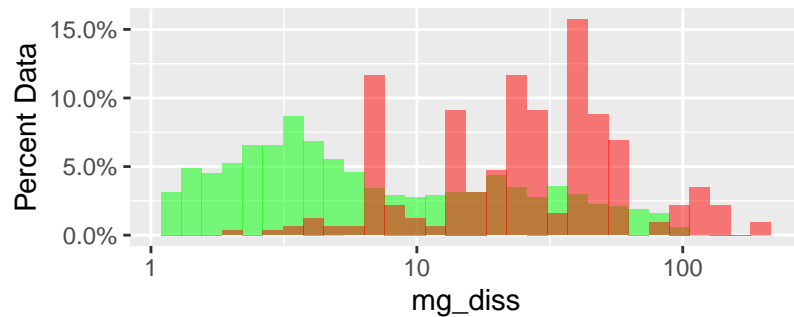
NE\_USGS



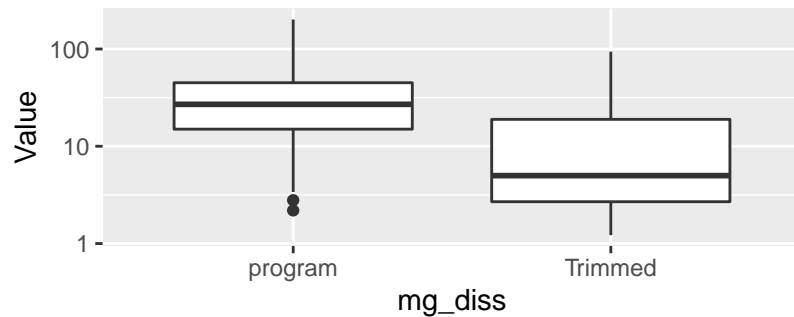
NE\_USGS



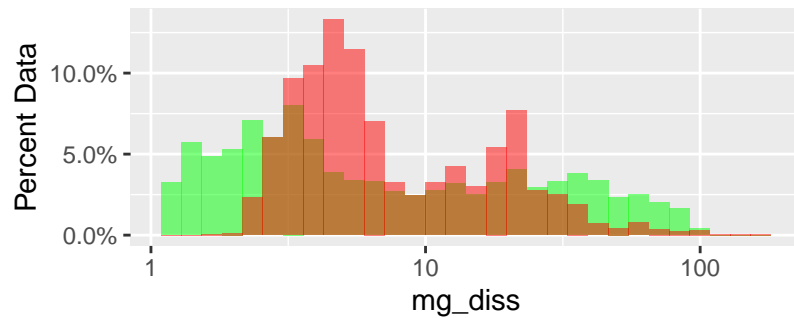
OK\_USGS



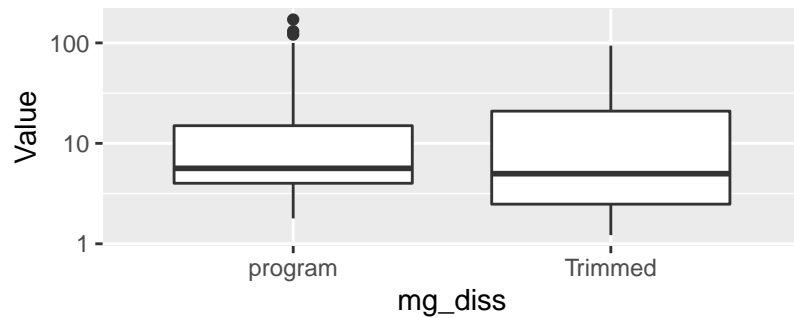
OK\_USGS



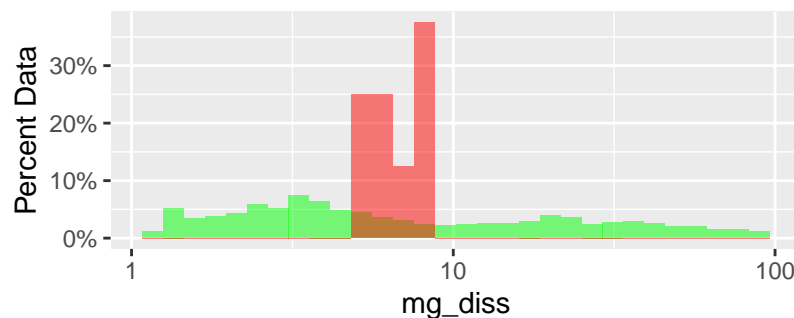
TX\_USGS



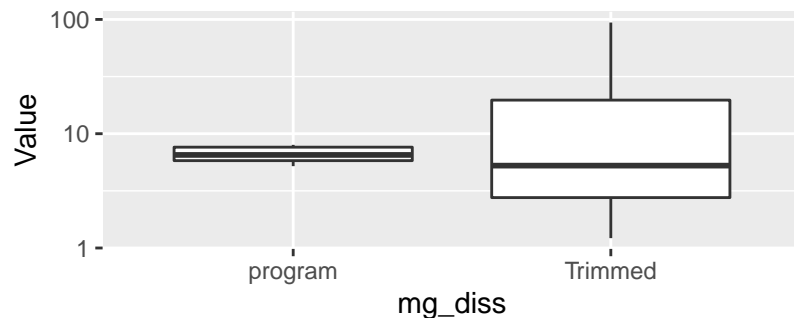
TX\_USGS



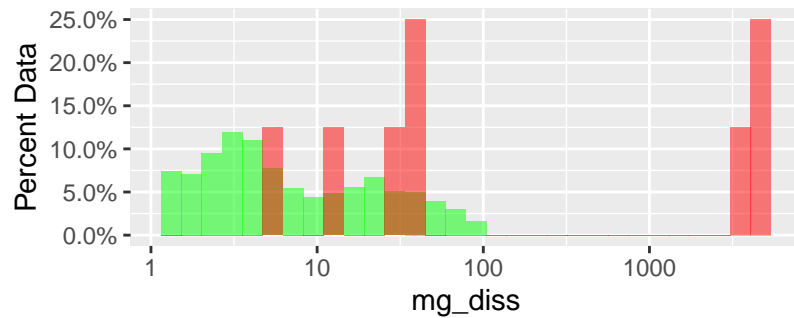
NM\_USGS



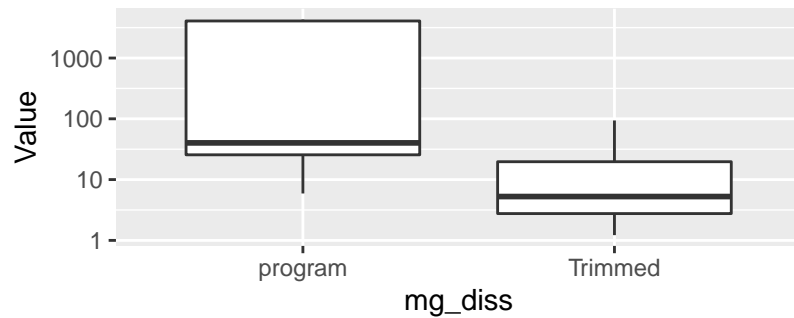
NM\_USGS



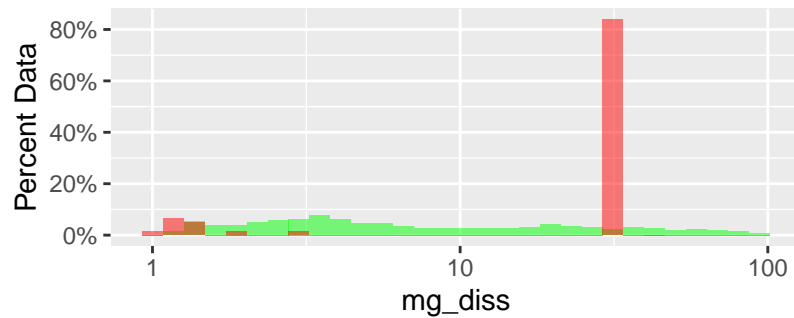
UT\_USGS



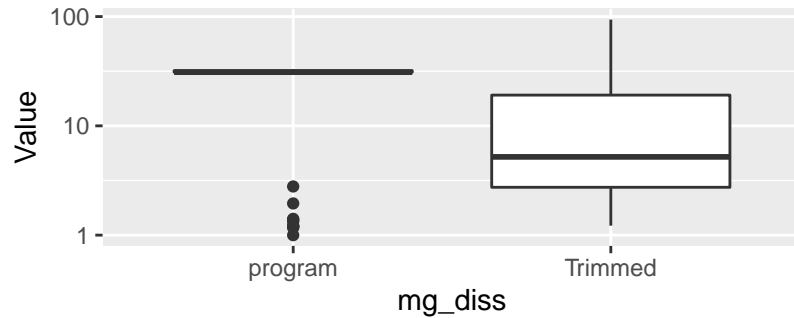
UT\_USGS



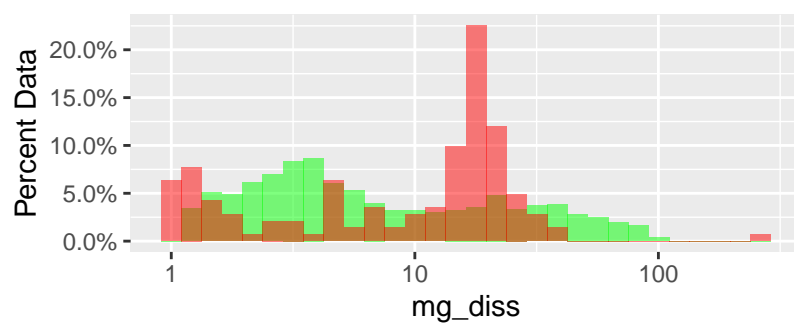
NV\_USGS



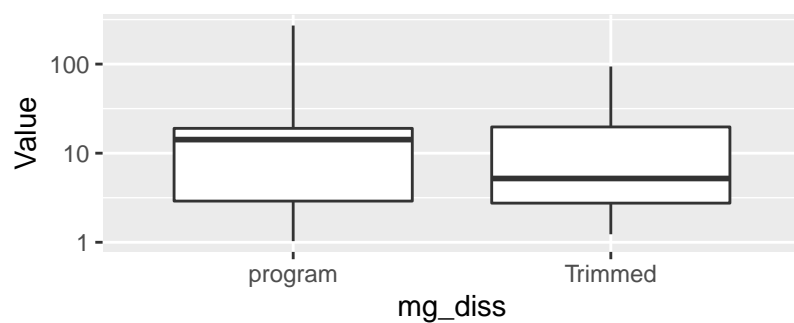
NV\_USGS



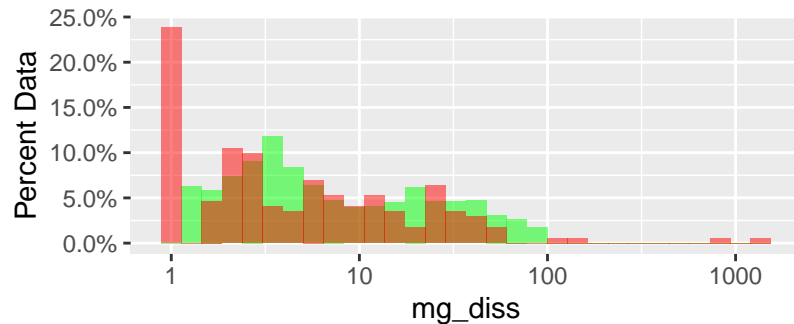
CA\_USGS



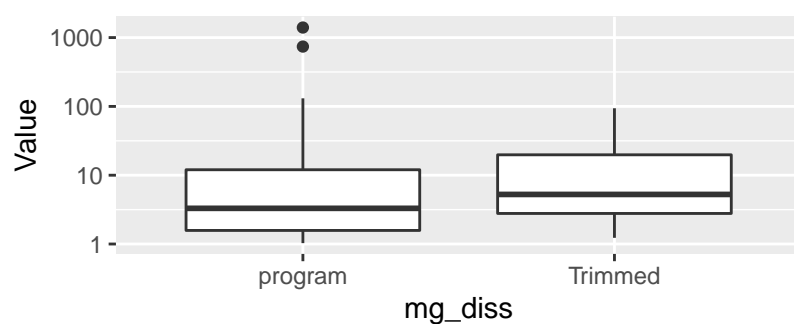
CA\_USGS



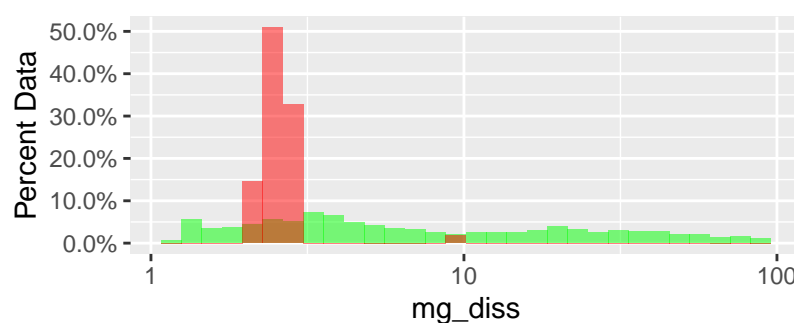
WA\_USGS



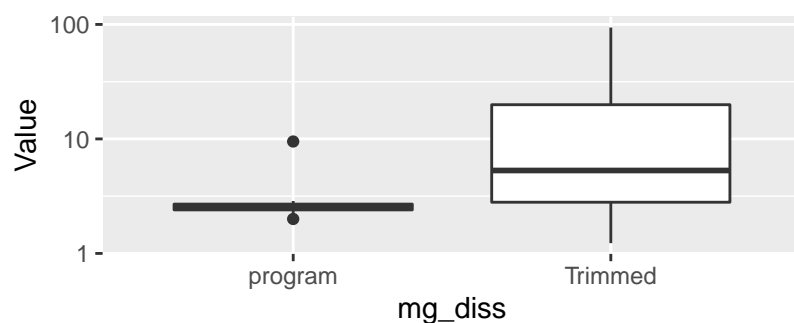
WA\_USGS



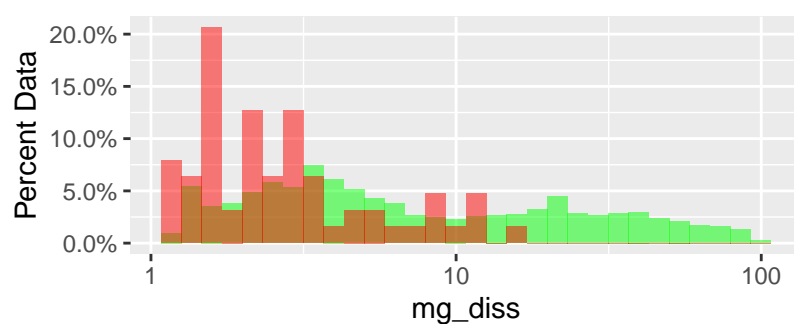
ID\_USGS



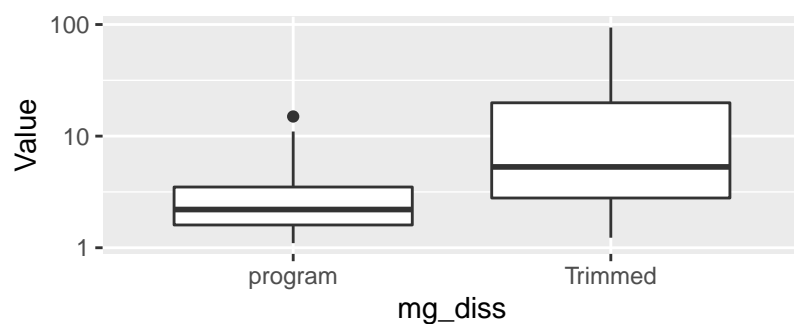
ID\_USGS



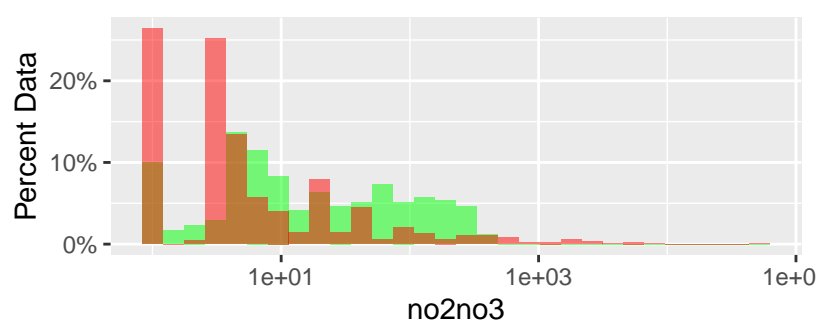
OR\_USGS



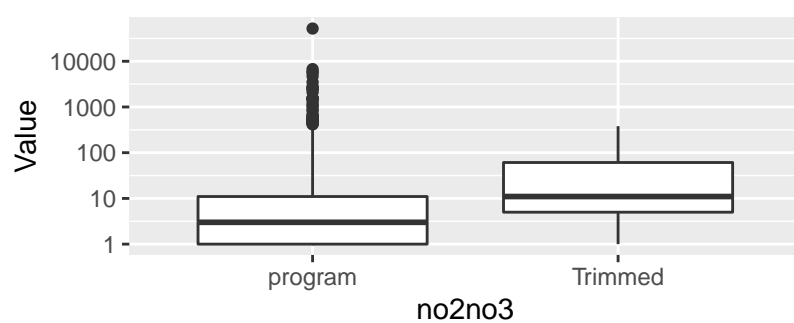
OR\_USGS



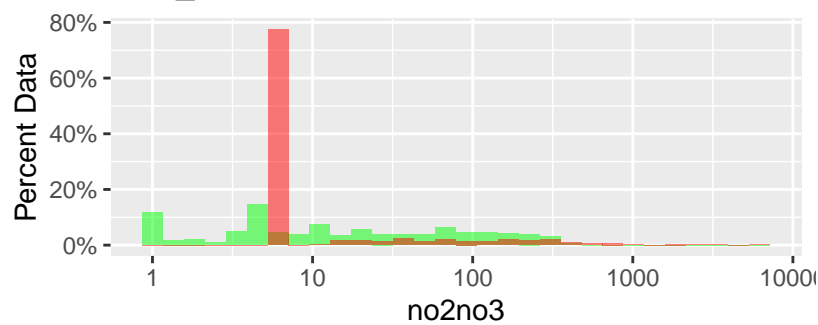
EPA\_NLA2012



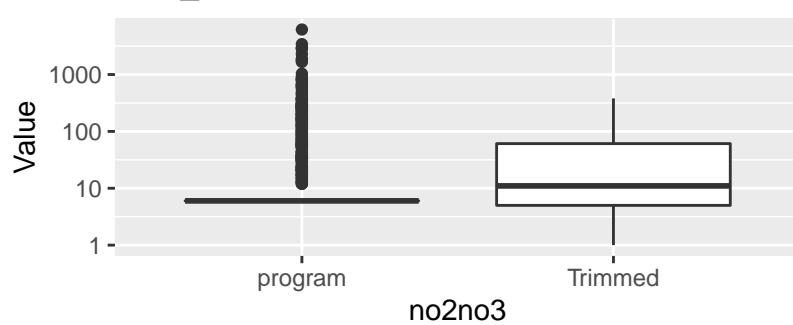
EPA\_NLA2012



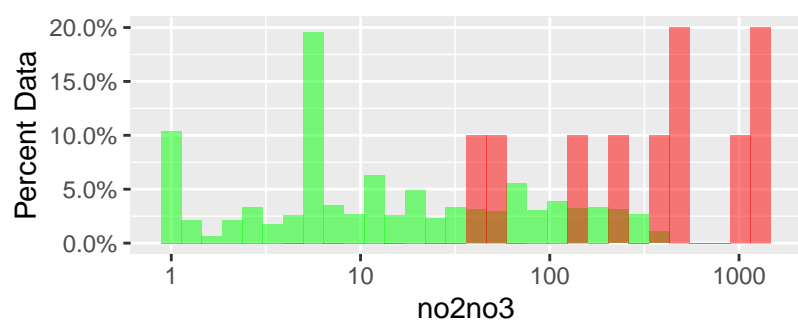
EPA\_NLA2007



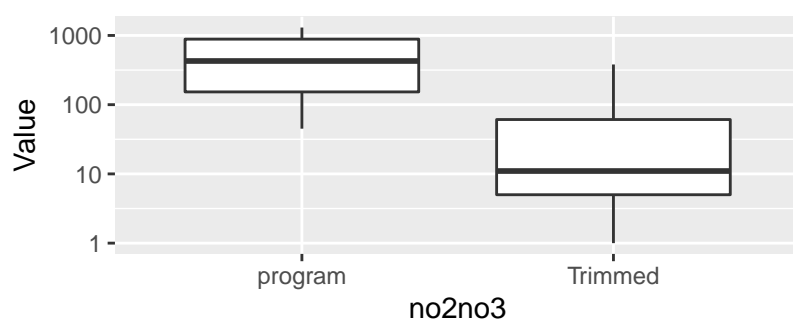
EPA\_NLA2007



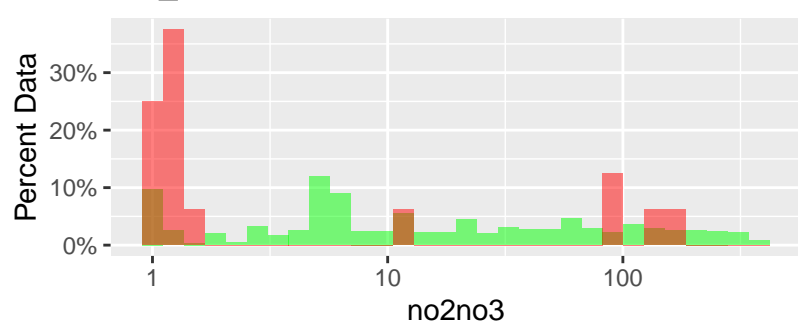
OH\_USGS



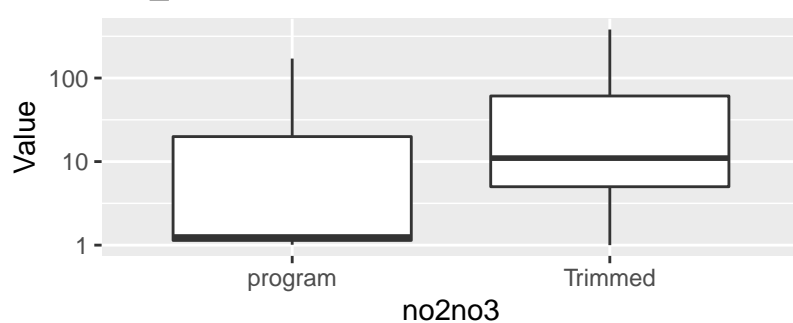
OH\_USGS



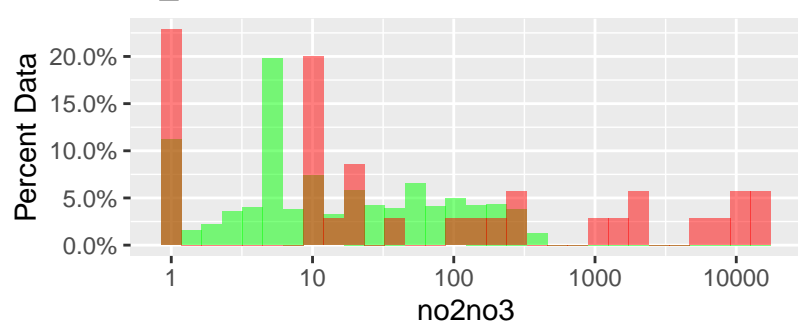
SD\_USGS



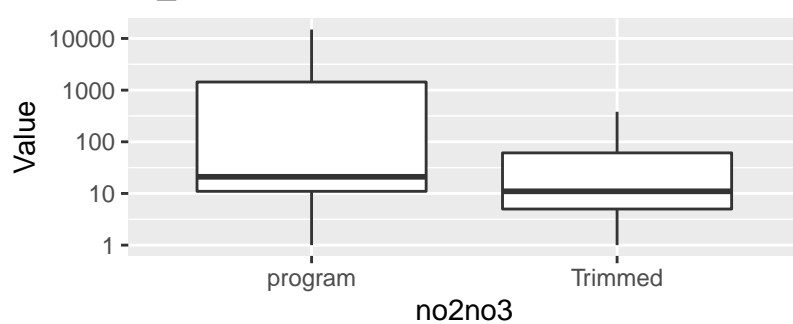
SD\_USGS



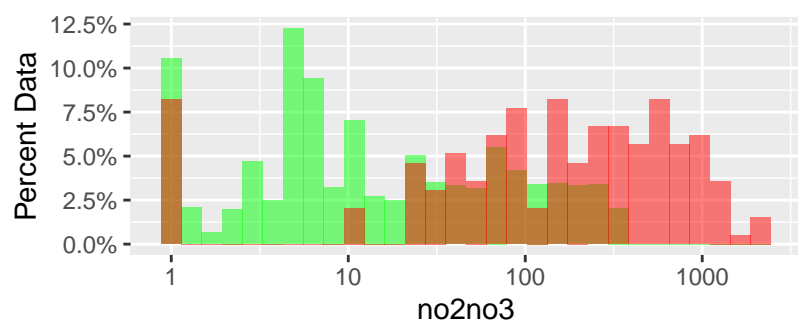
IL\_USGS



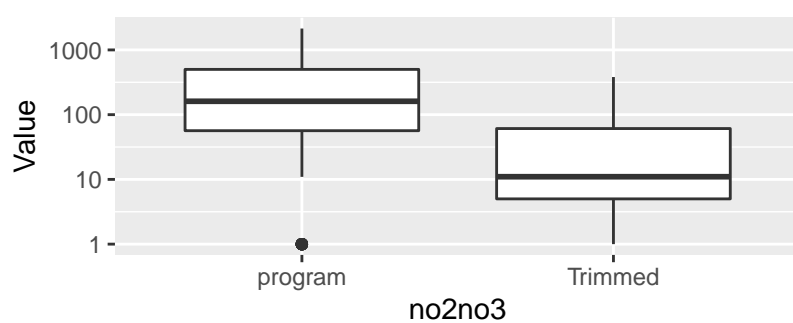
IL\_USGS



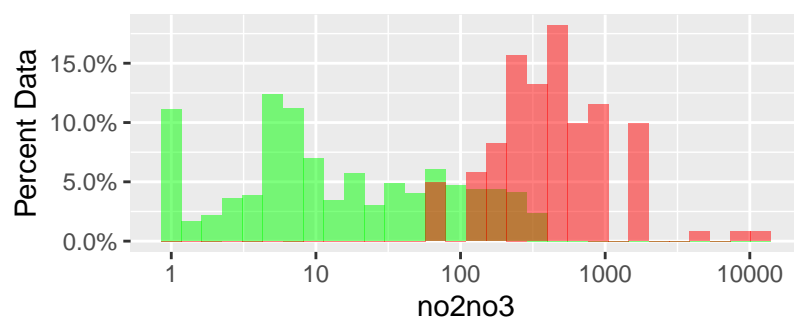
KS\_USGS



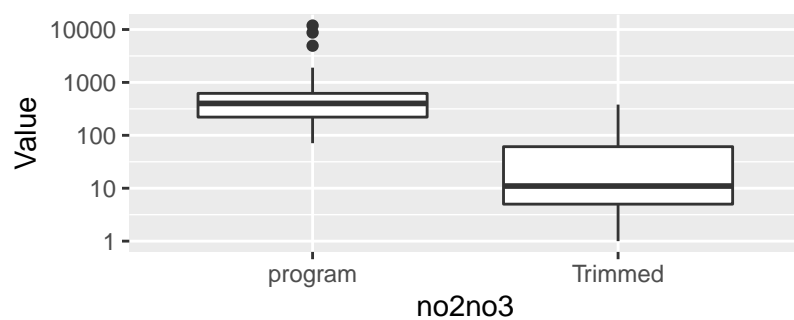
KS\_USGS



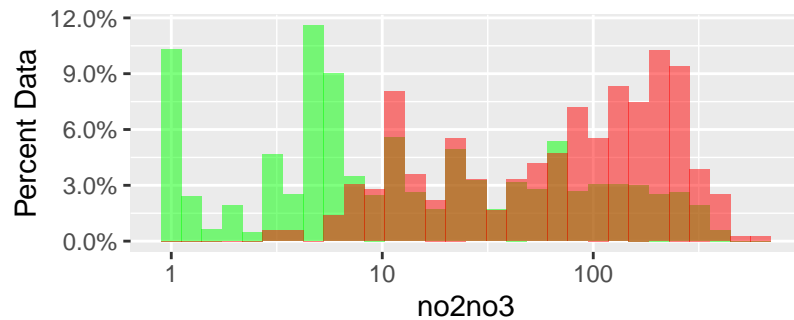
IA\_USGS



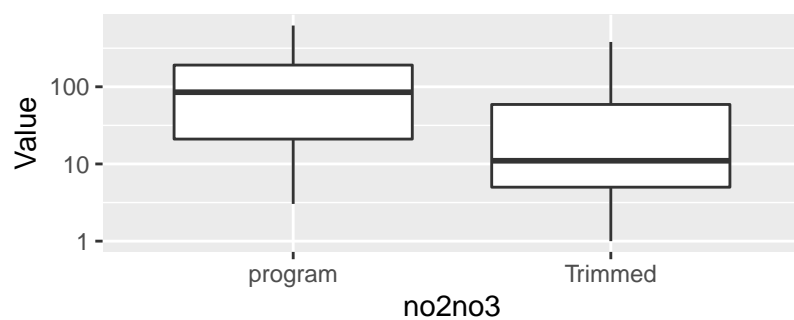
IA\_USGS



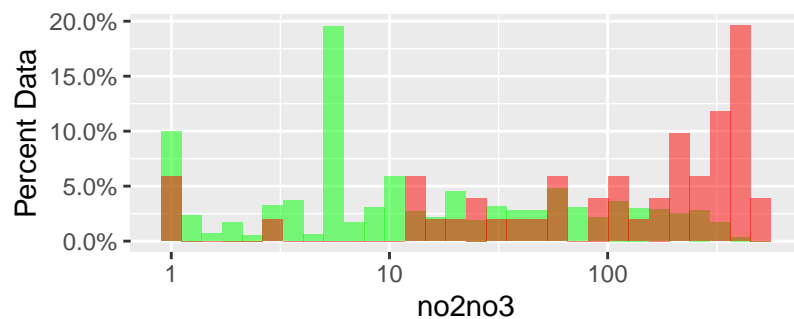
NC\_USGS



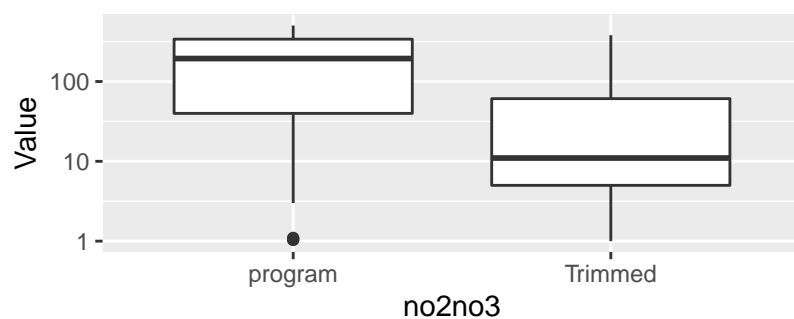
NC\_USGS



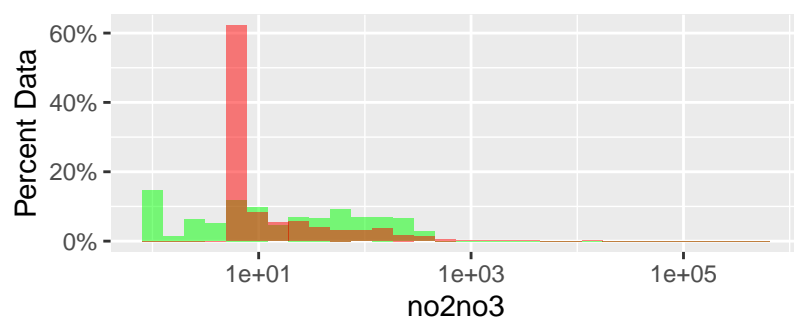
GA\_USGS



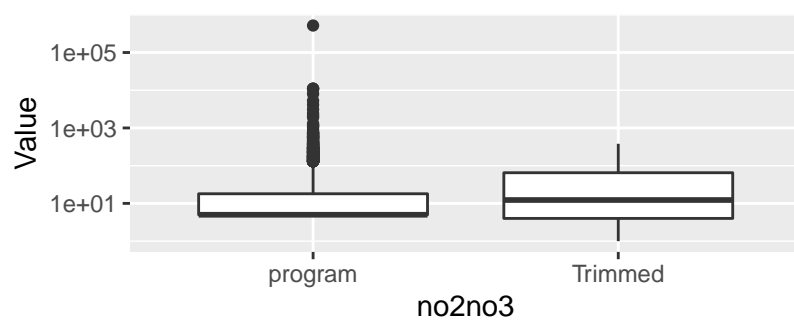
GA\_USGS



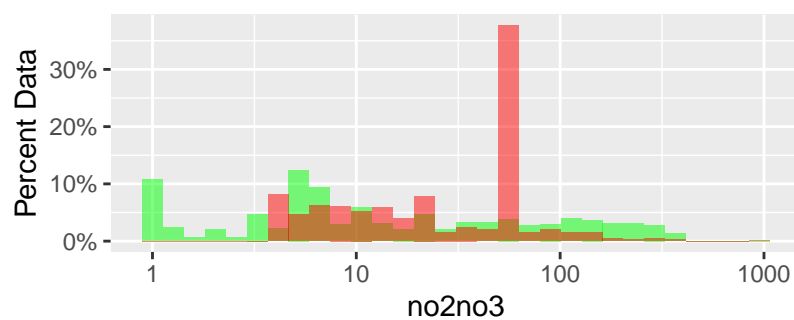
FL\_DEP\_FWMP



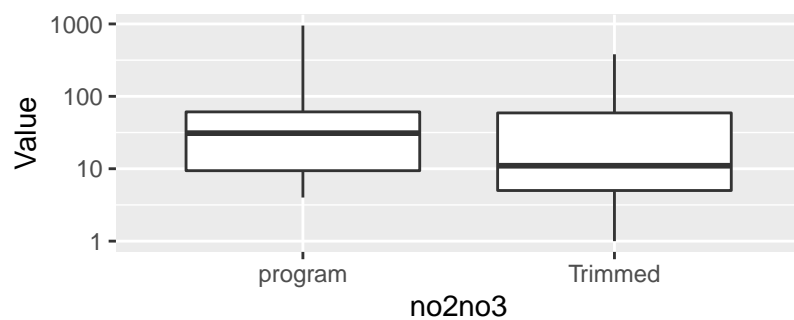
FL\_DEP\_FWMP



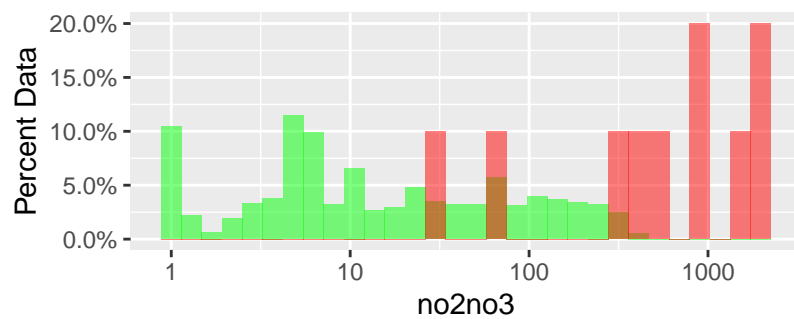
FL\_Seminole



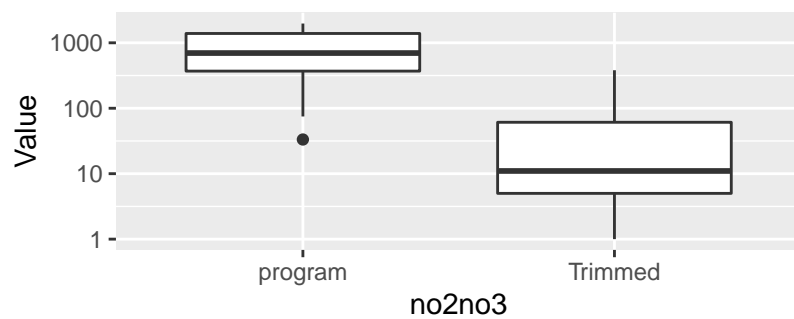
FL\_Seminole



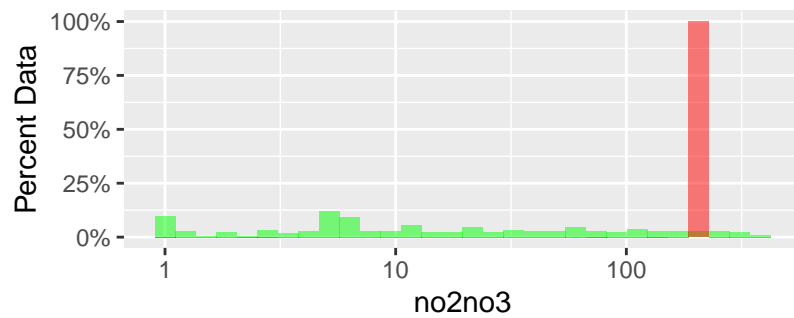
KY\_USGS



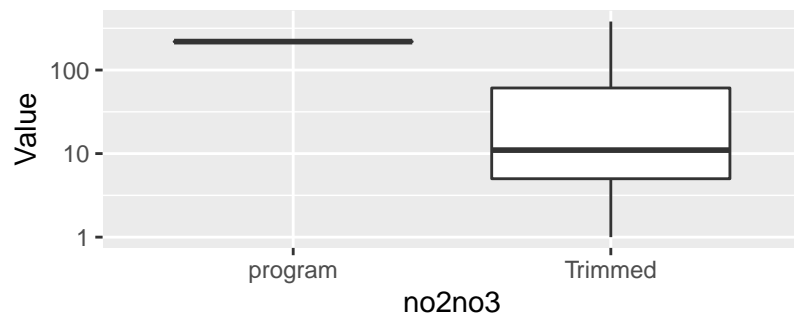
KY\_USGS



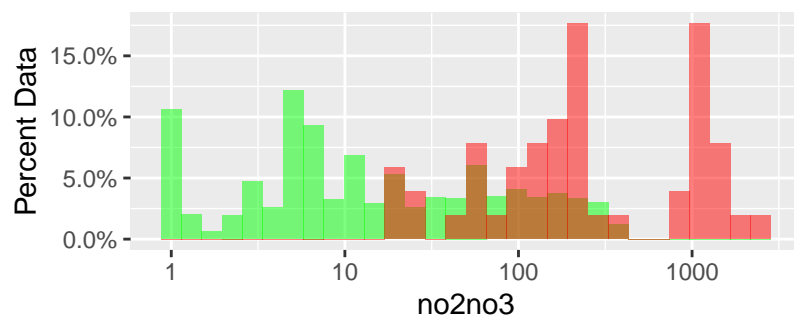
TN\_USGS



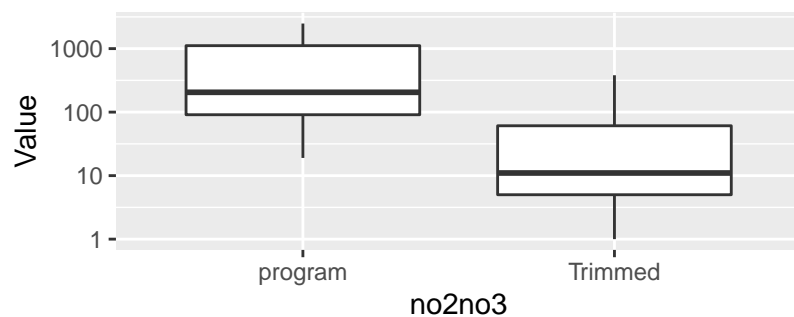
TN\_USGS



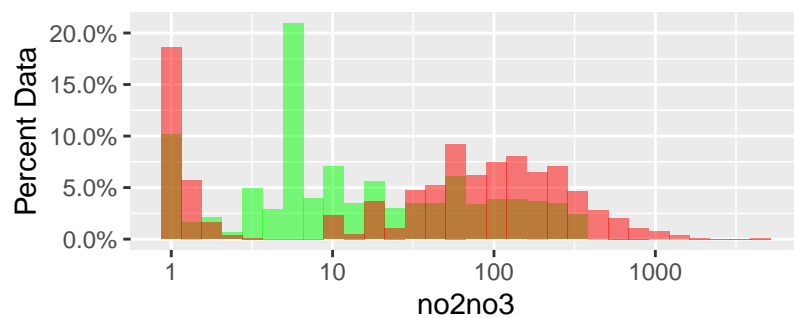
LA\_USGS



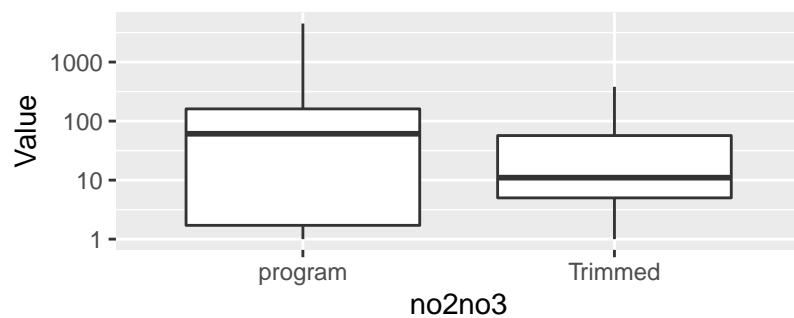
LA\_USGS



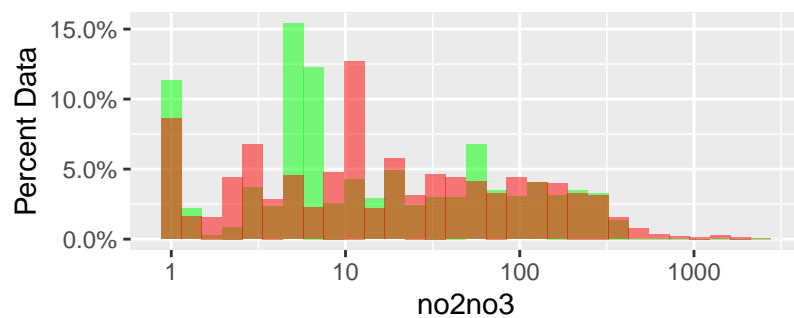
ND\_USGS



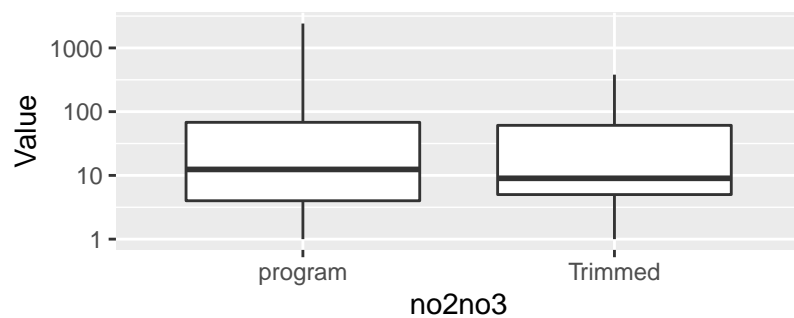
ND\_USGS



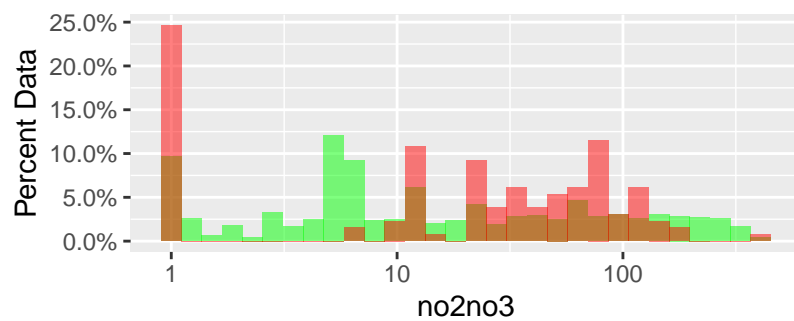
Western\_GLNC



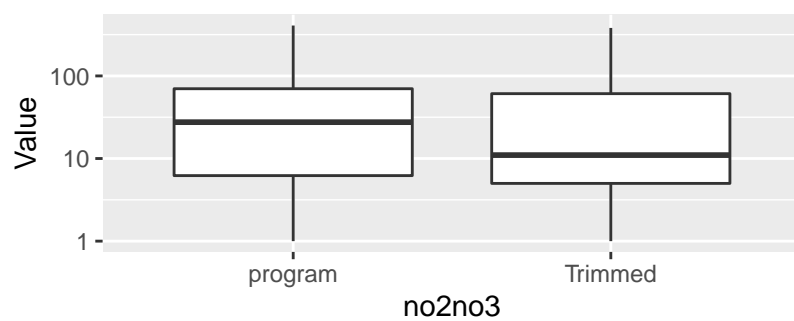
Western\_GLNC



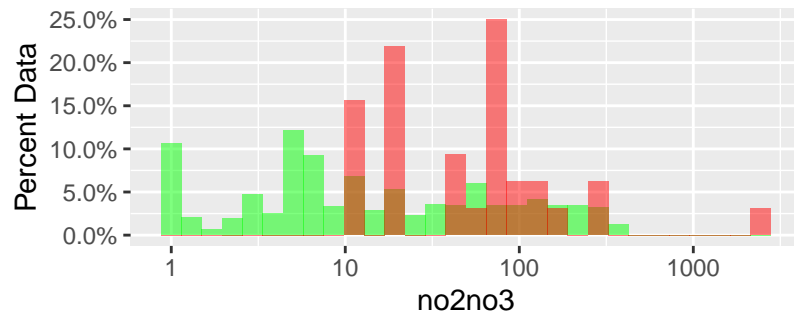
MT\_USGS



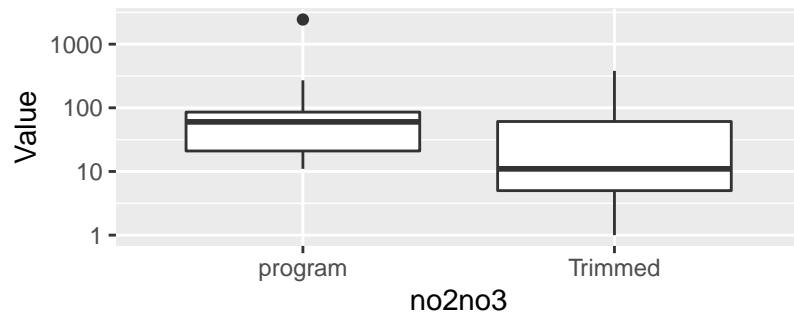
MT\_USGS



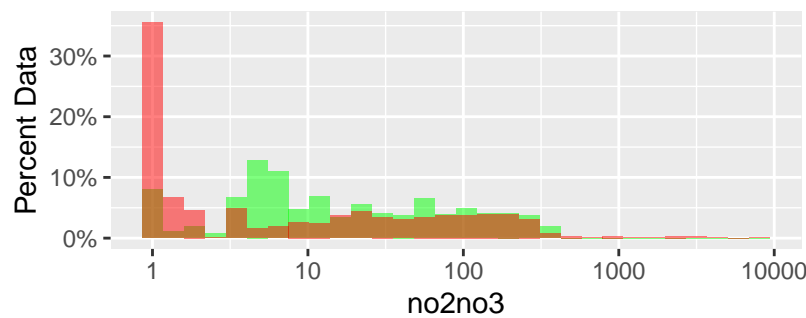
WY\_USGS



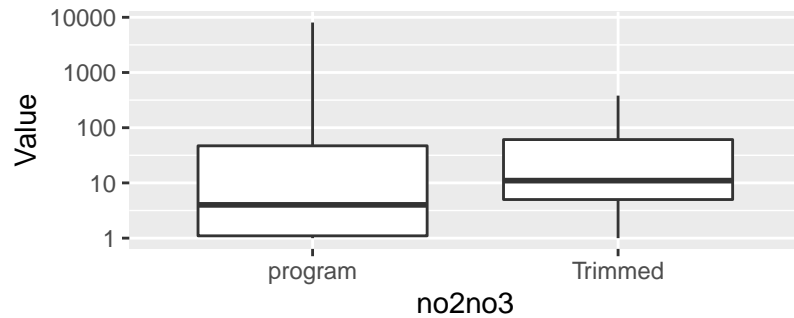
WY\_USGS



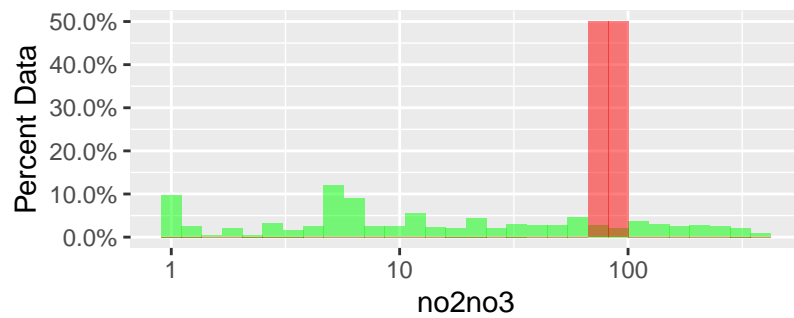
CO\_USGS



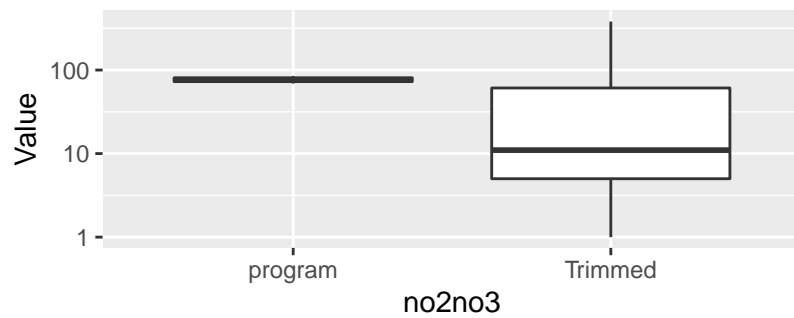
CO\_USGS



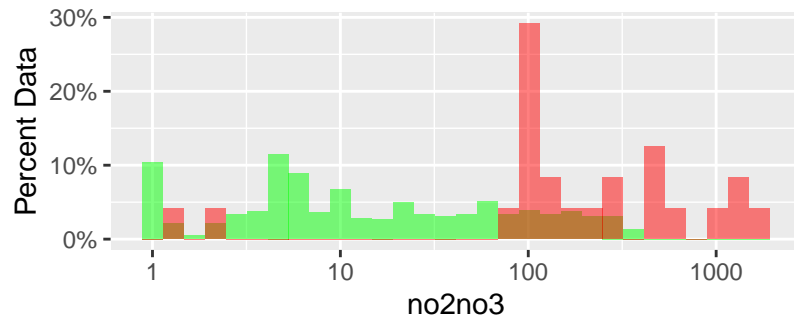
NE\_USGS



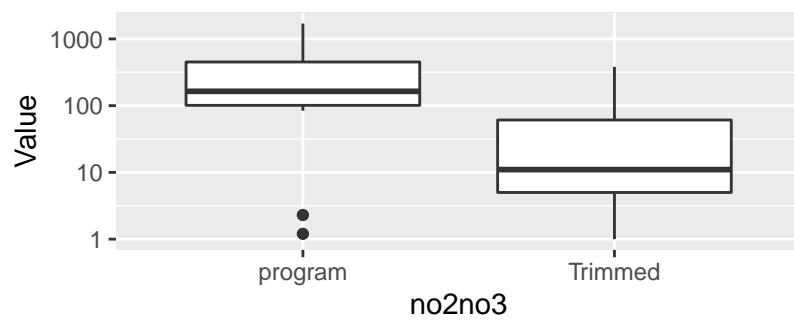
NE\_USGS



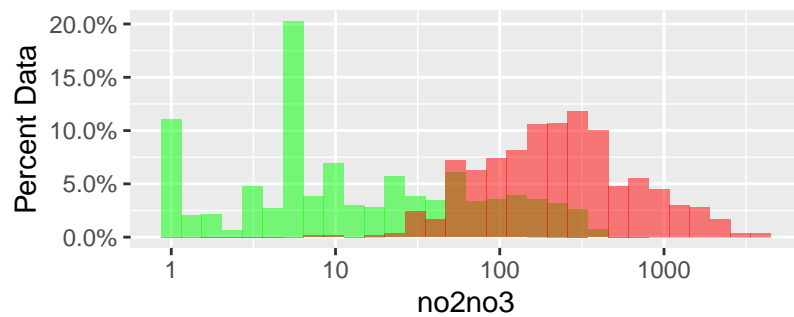
OK\_USGS



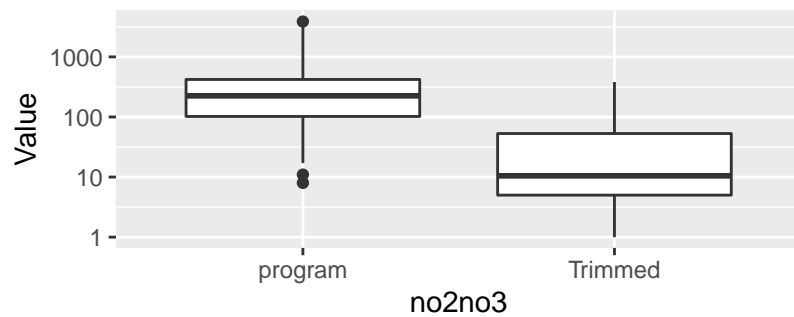
OK\_USGS



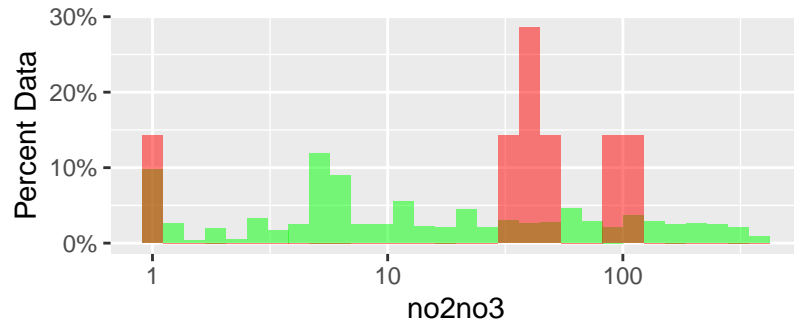
TX\_USGS



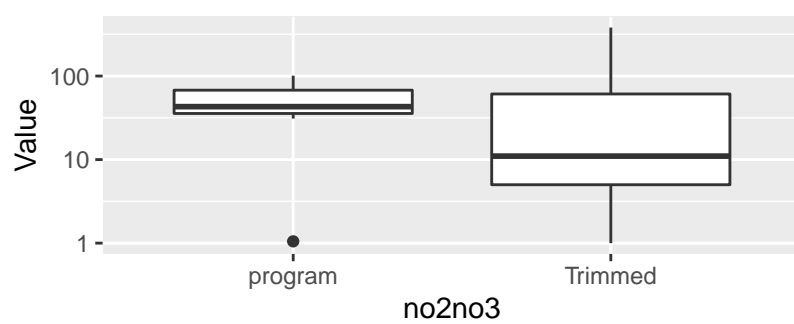
TX\_USGS



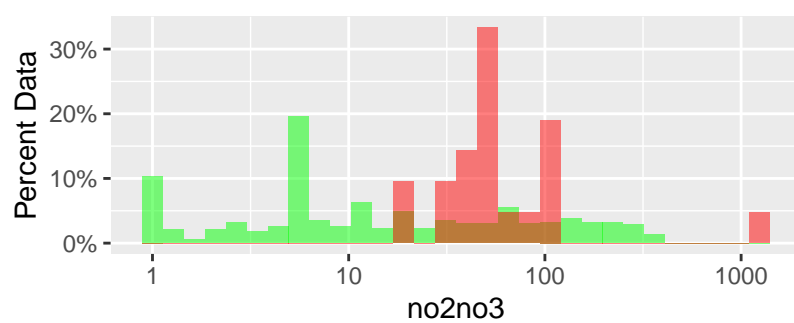
NM\_USGS



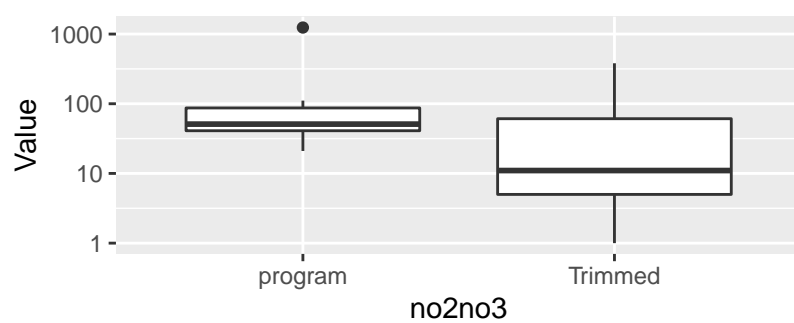
NM\_USGS



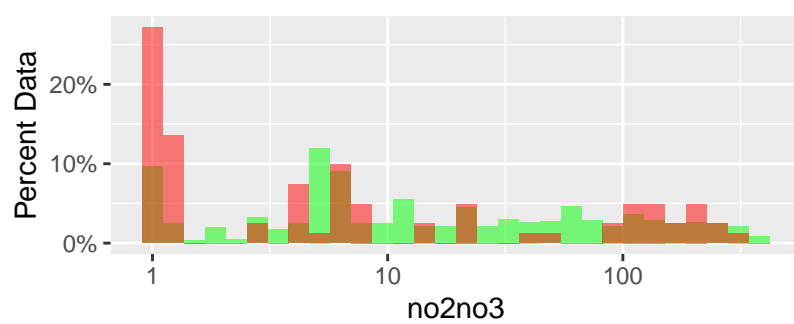
UT\_USGS



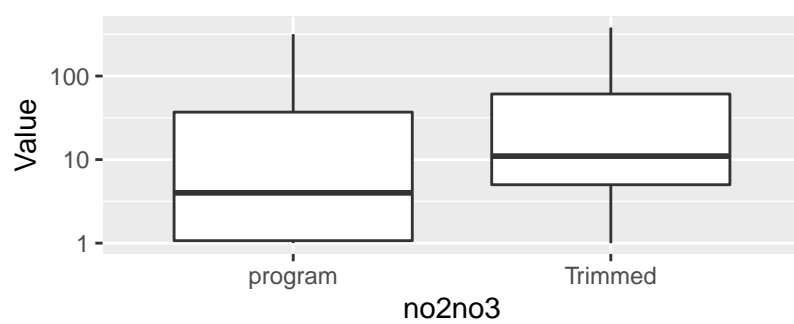
UT\_USGS



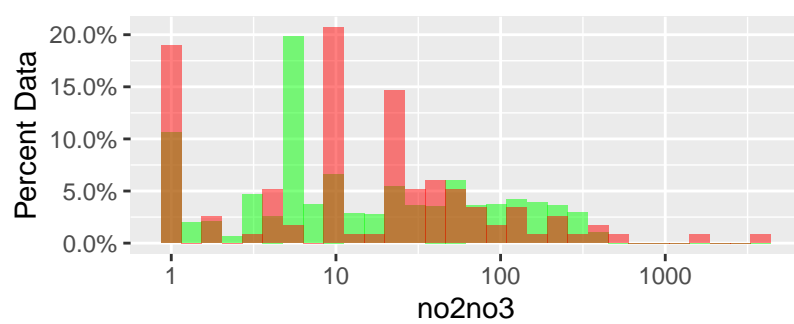
NV\_USGS



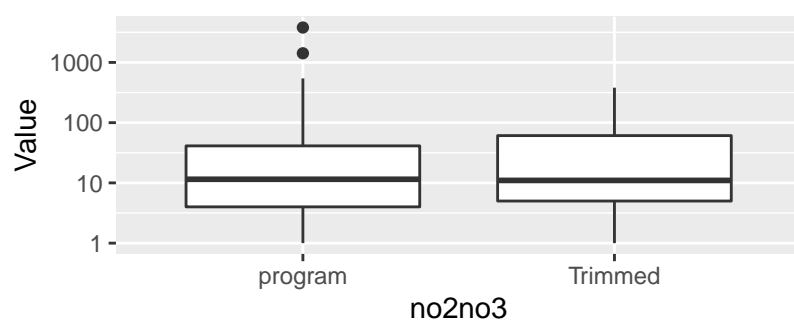
NV\_USGS



CA\_USGS

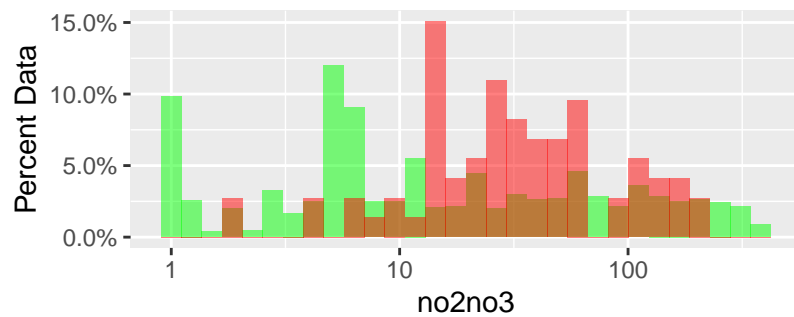


CA\_USGS

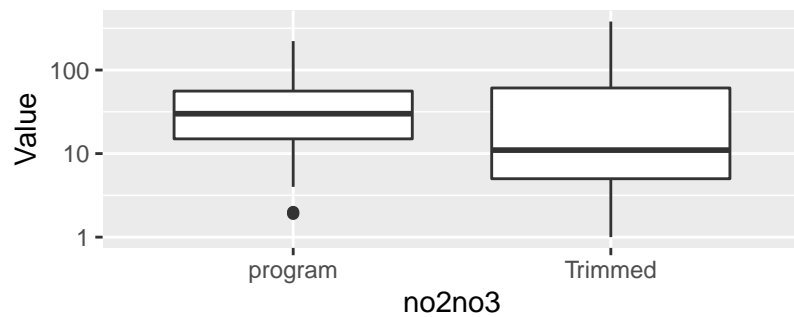




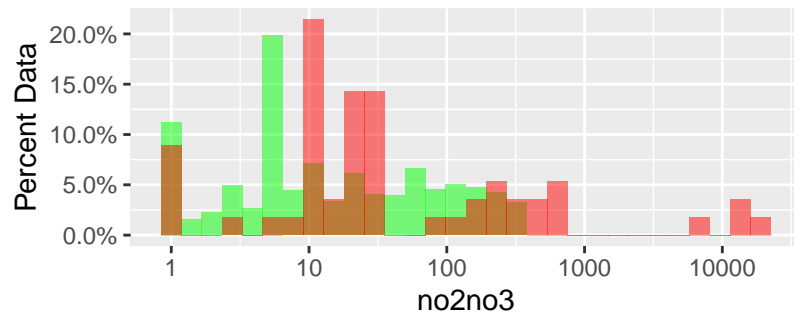
ID\_USGS



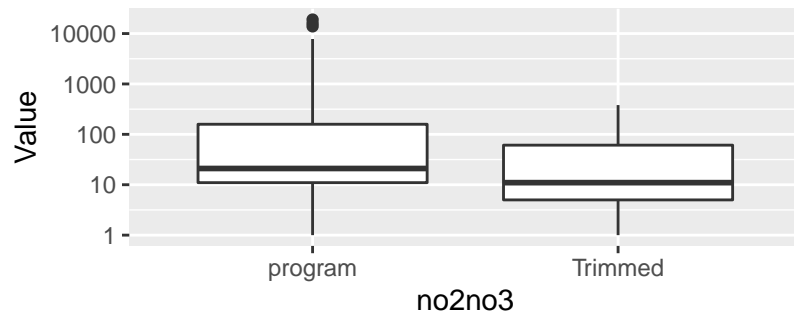
ID\_USGS



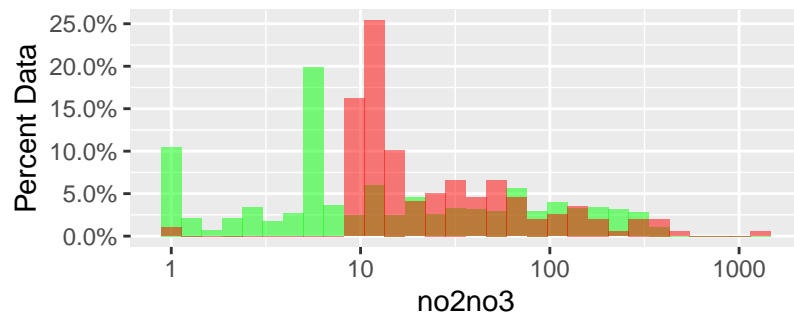
WA\_USGS



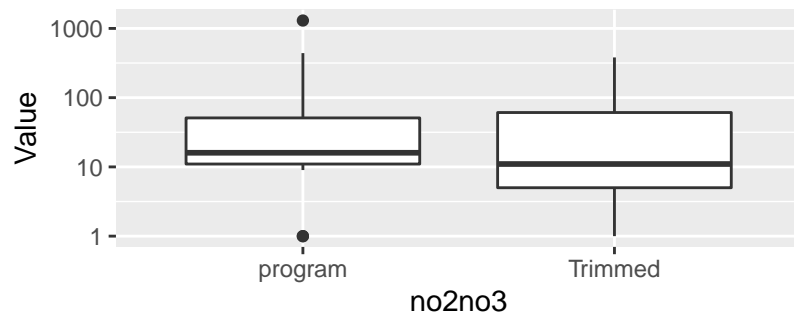
WA\_USGS



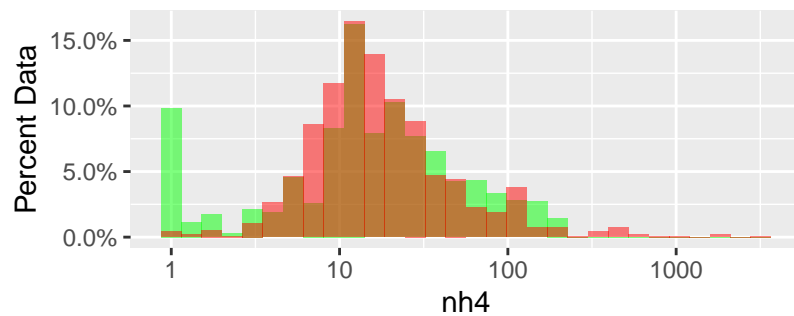
OR\_USGS



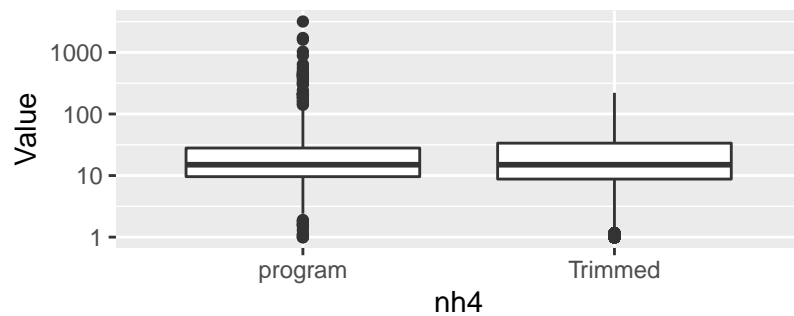
OR\_USGS



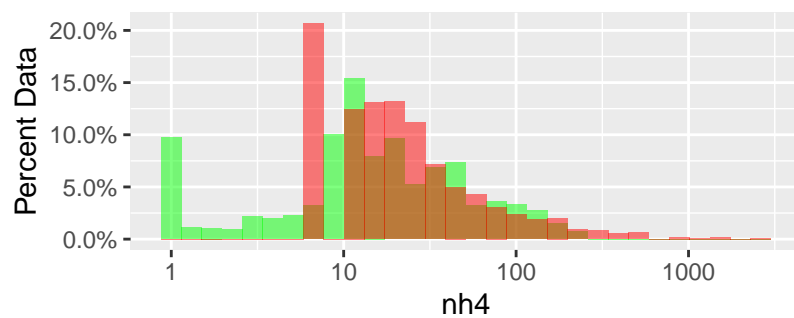
EPA\_NLA2012



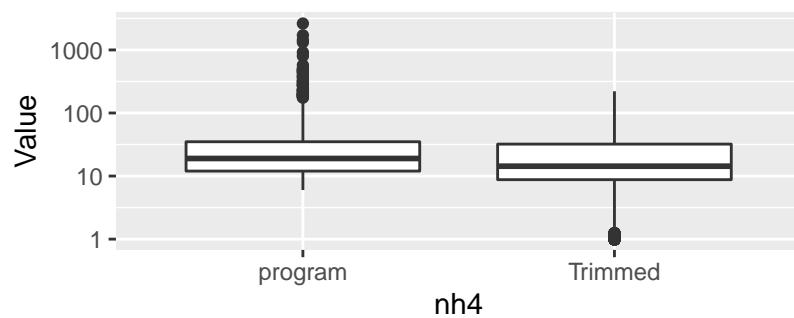
EPA\_NLA2012



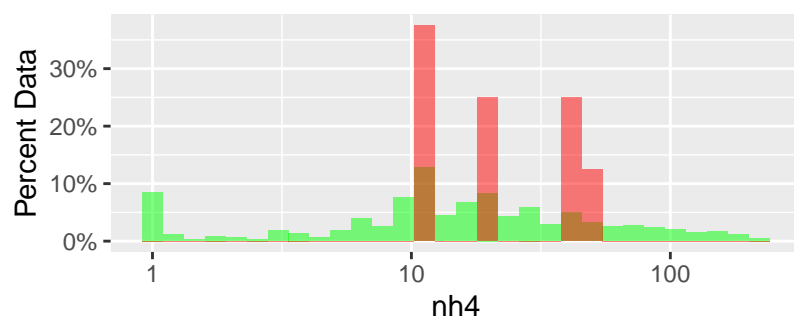
EPA\_NLA2007



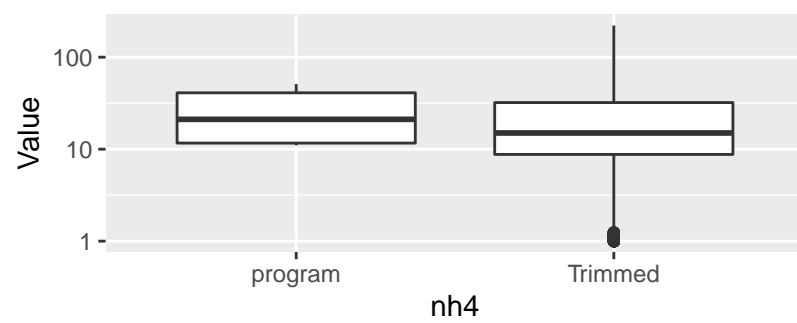
EPA\_NLA2007



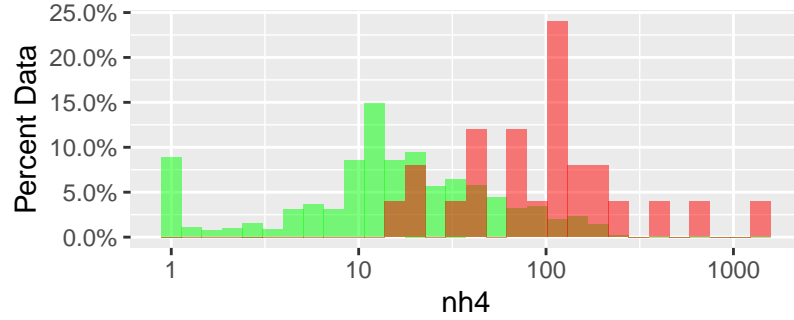
OH\_USGS



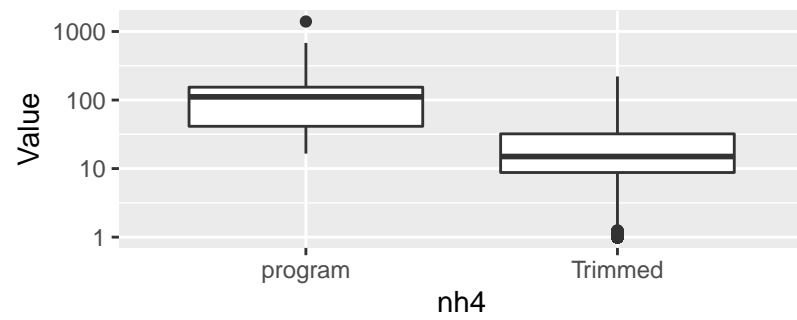
OH\_USGS



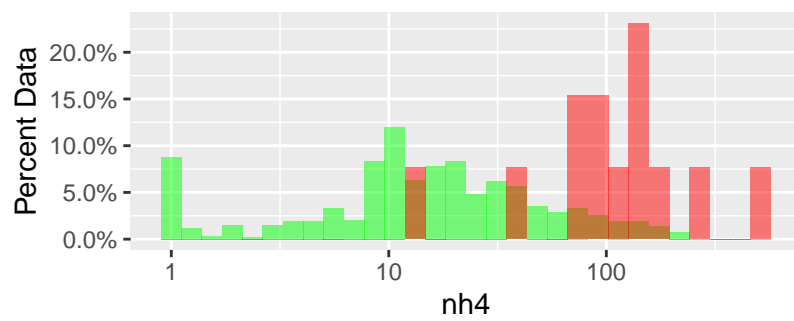
SD\_USGS



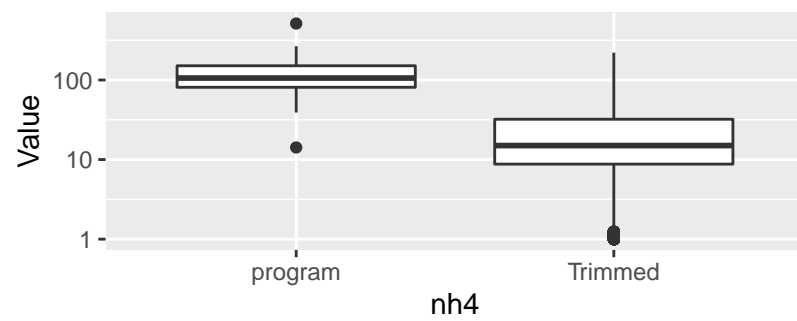
SD\_USGS



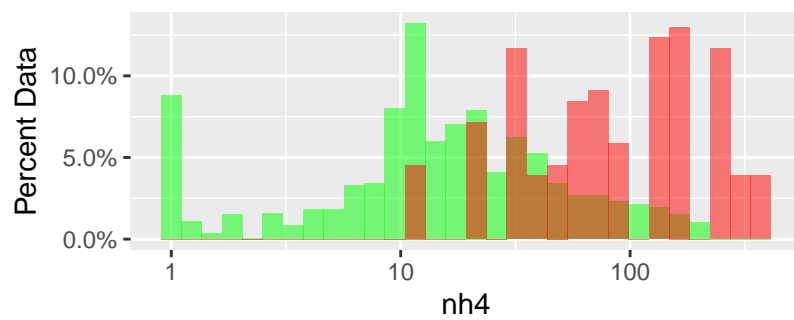
IL\_USGS



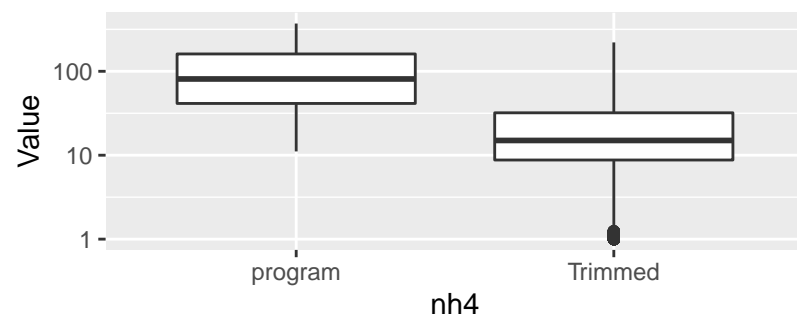
IL\_USGS



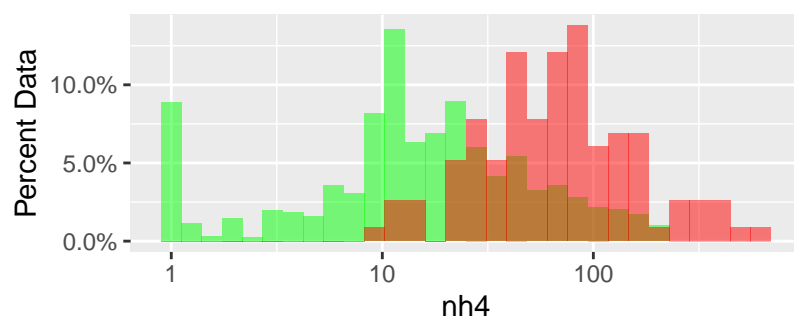
IA\_USGS



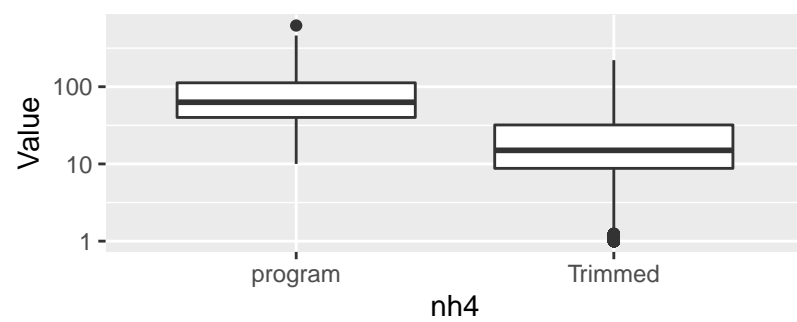
IA\_USGS



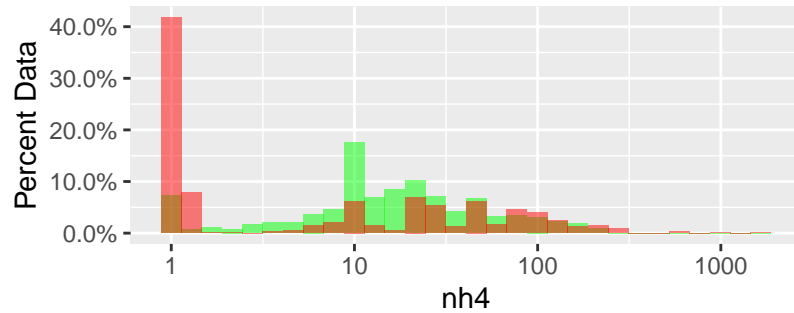
KS\_USGS



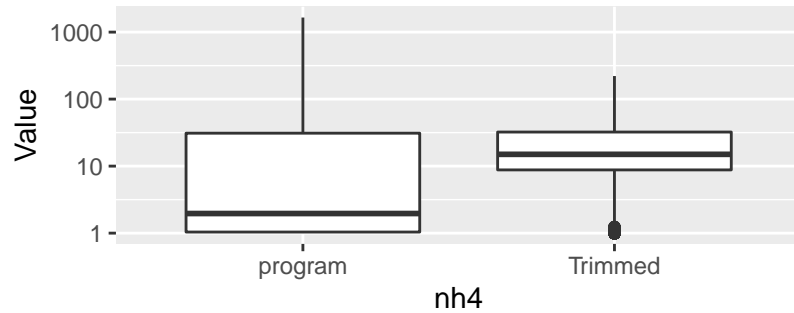
KS\_USGS



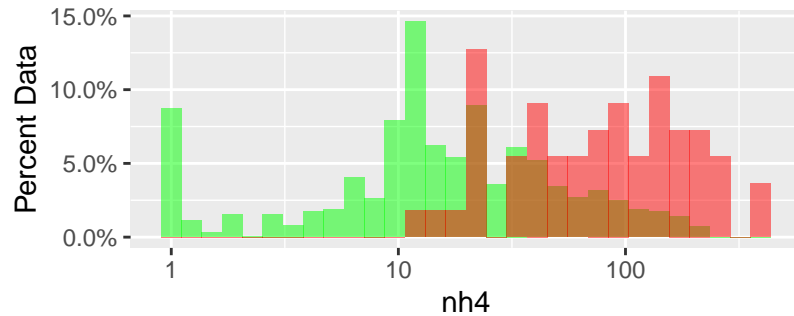
NC\_USGS



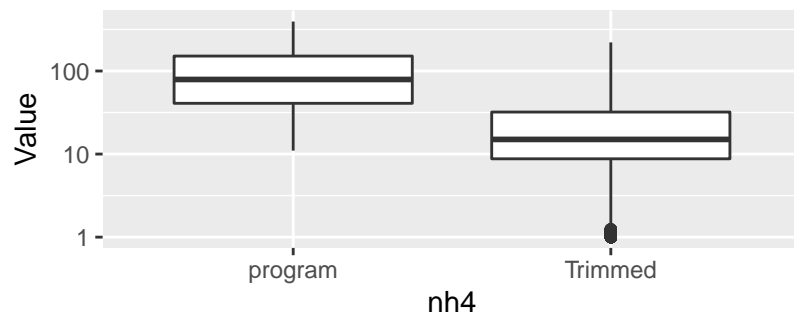
NC\_USGS



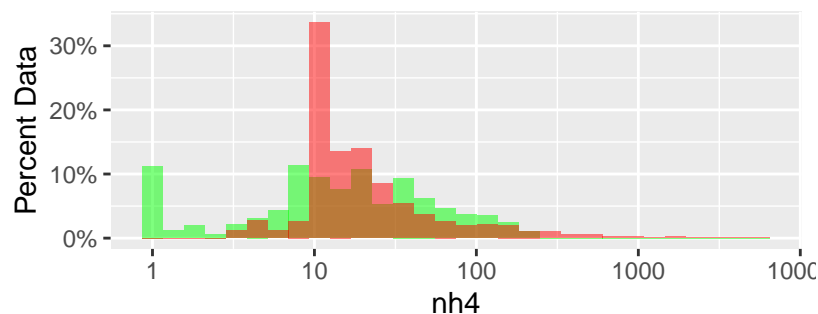
GA\_USGS



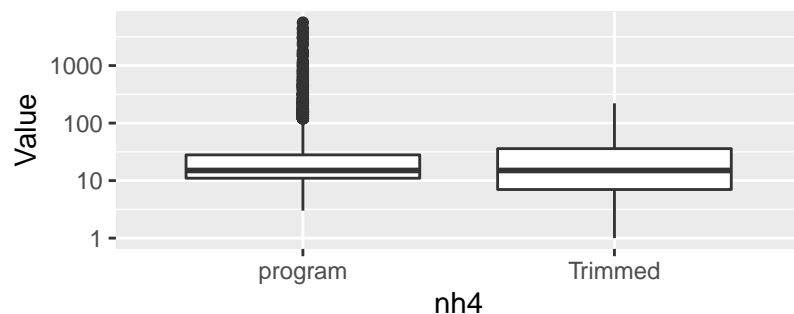
GA\_USGS



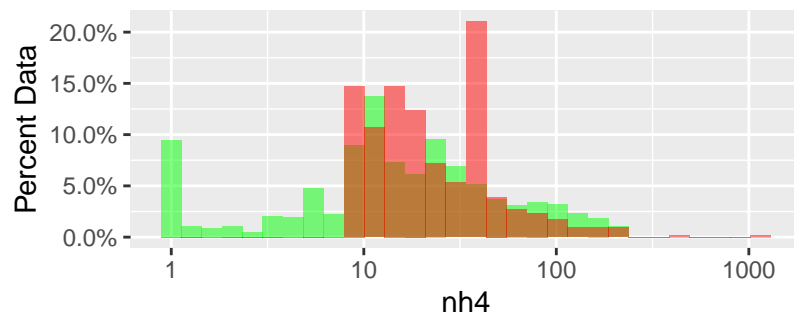
FL\_DEP\_FWMP



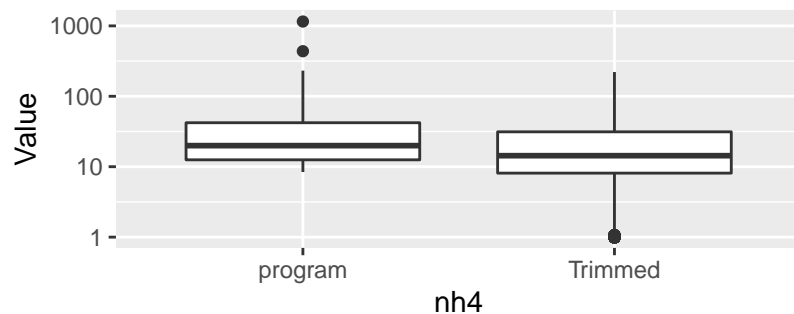
FL\_DEP\_FWMP



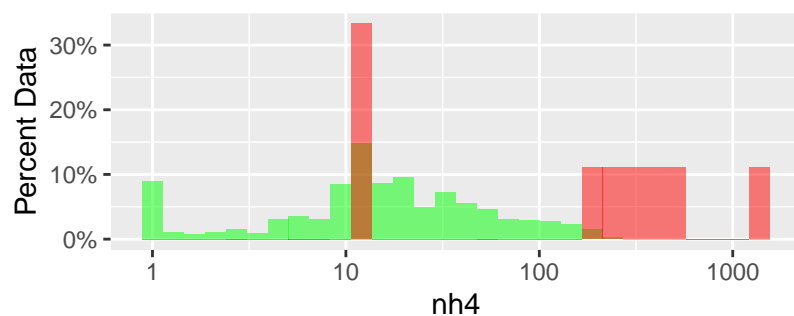
FL\_Seminole



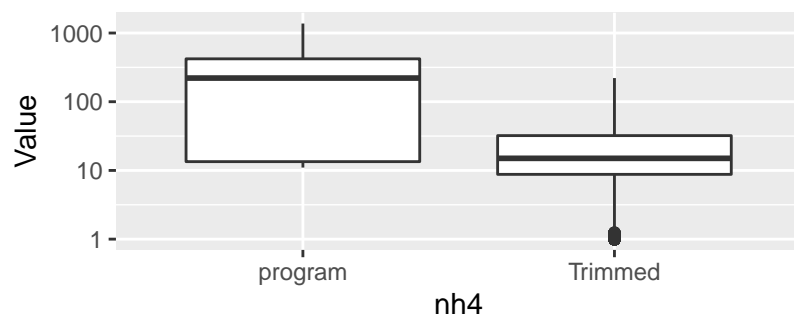
FL\_Seminole



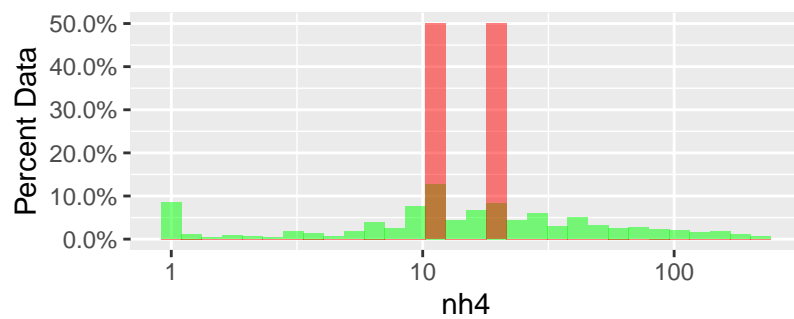
KY\_USGS



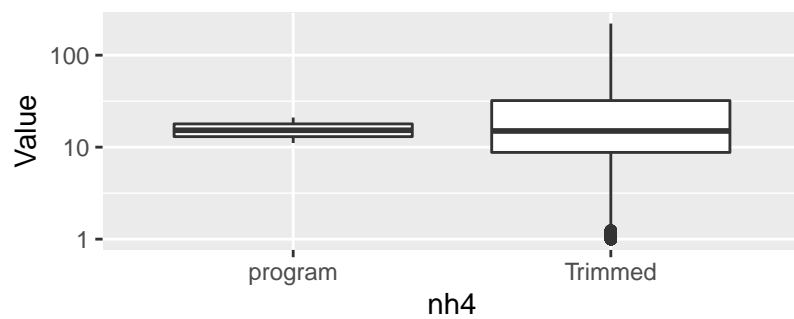
KY\_USGS



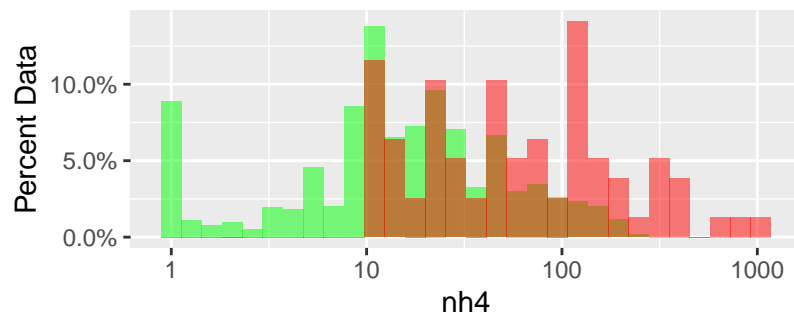
TN\_USGS



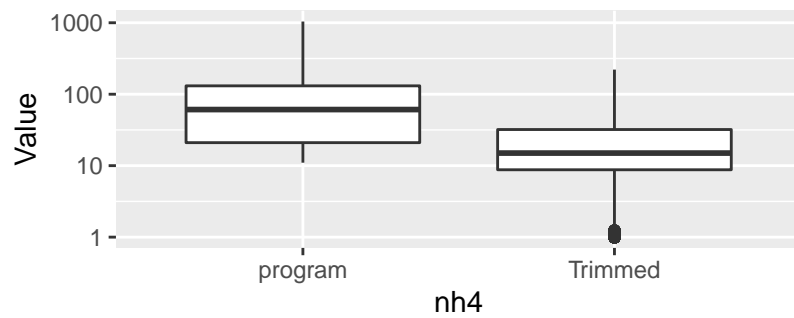
TN\_USGS



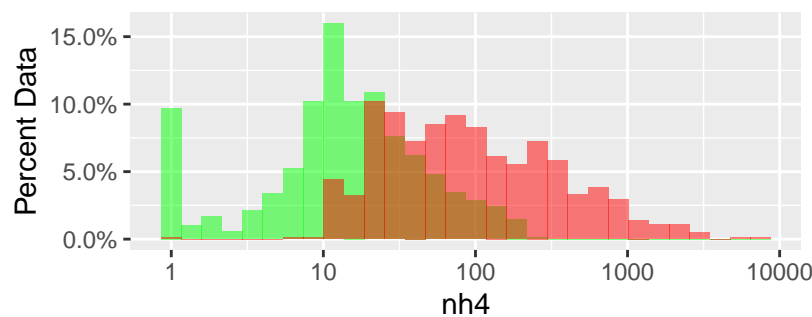
LA\_USGS



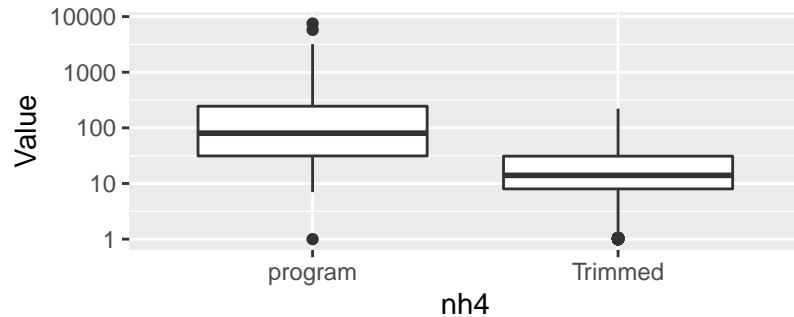
LA\_USGS



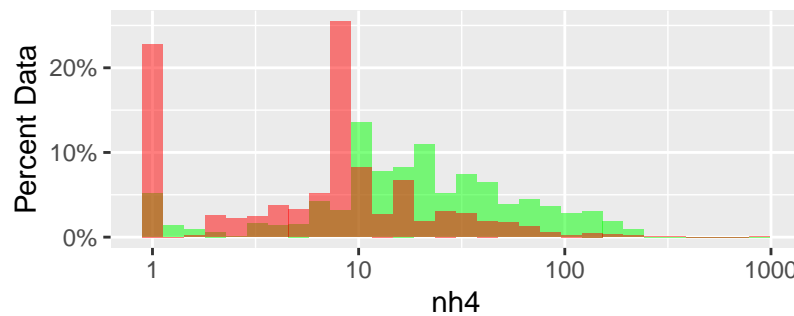
ND\_USGS



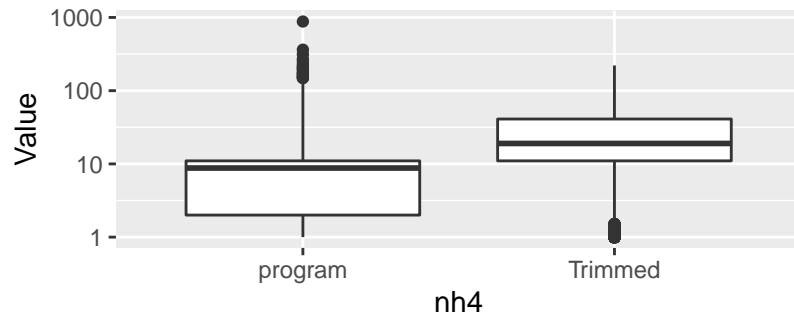
ND\_USGS



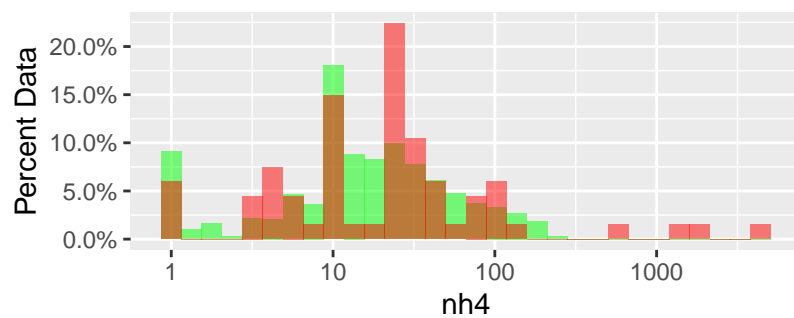
Western\_GLNC



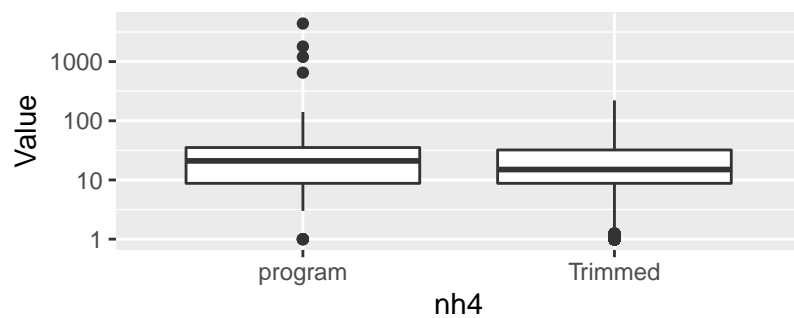
Western\_GLNC

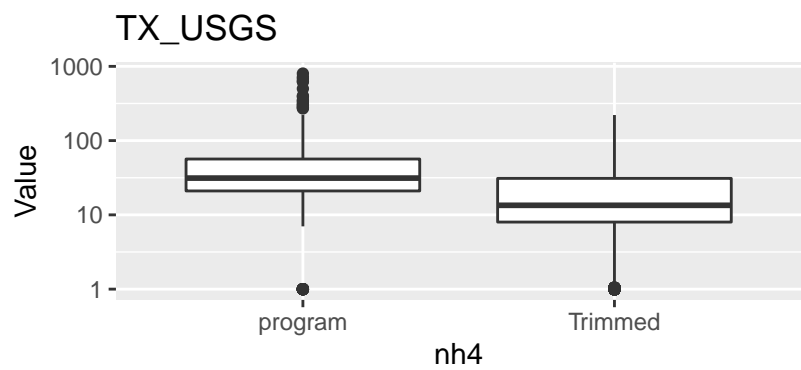
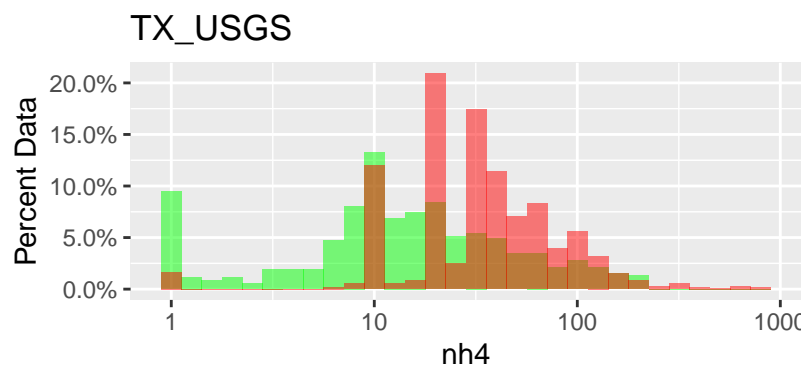
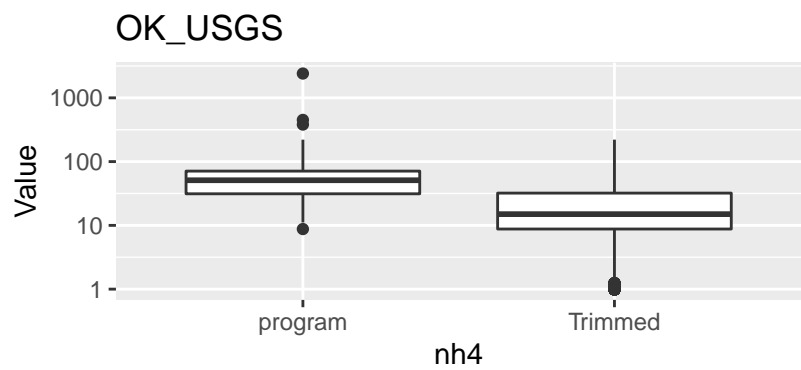
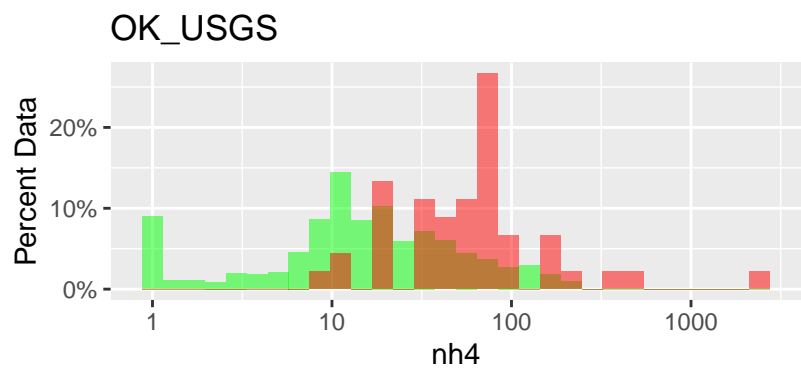
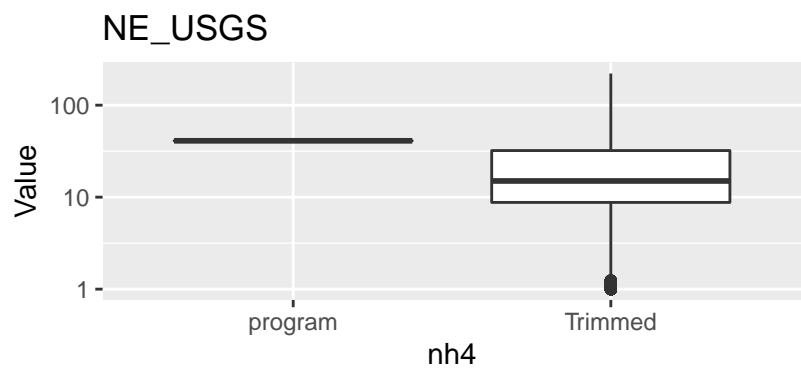
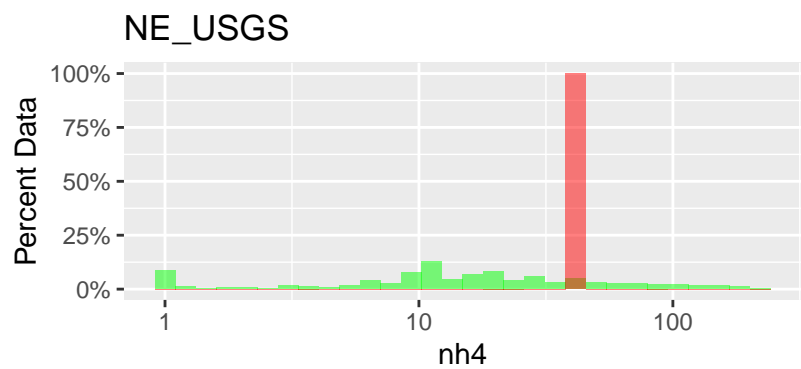
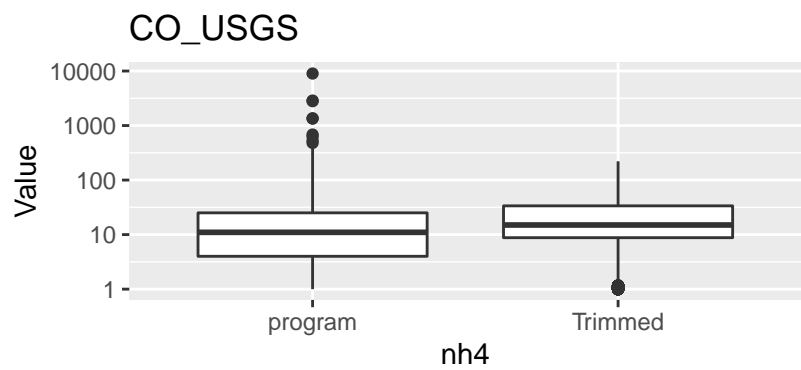
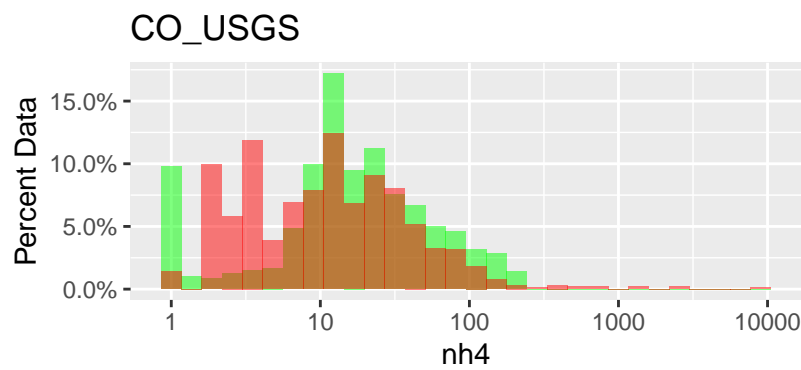
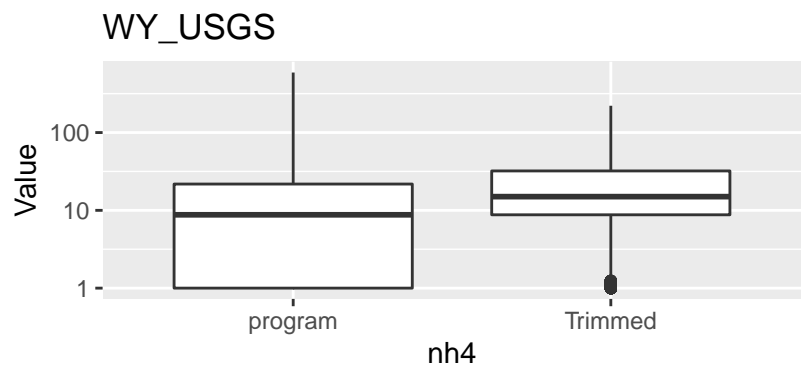
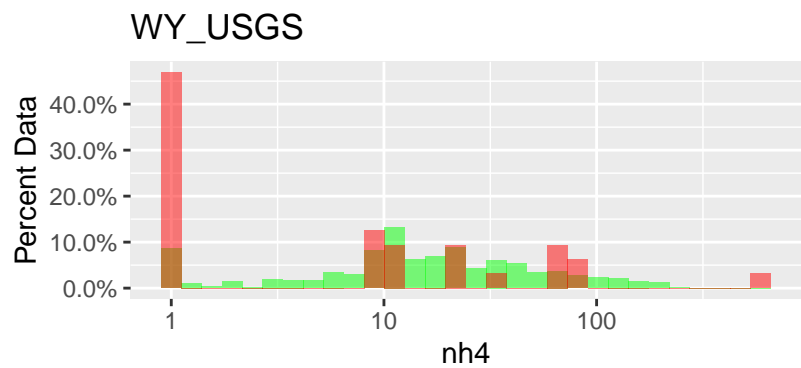


MT\_USGS

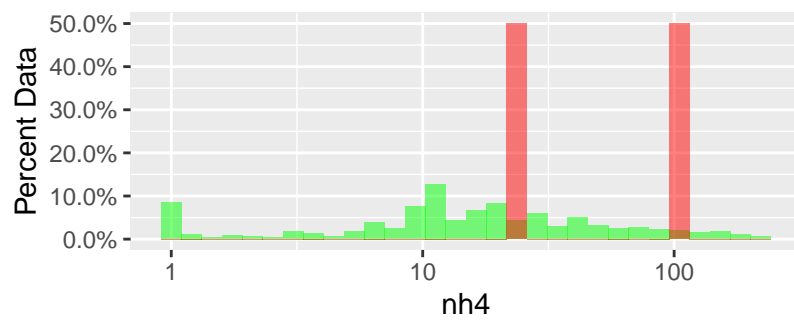


MT\_USGS

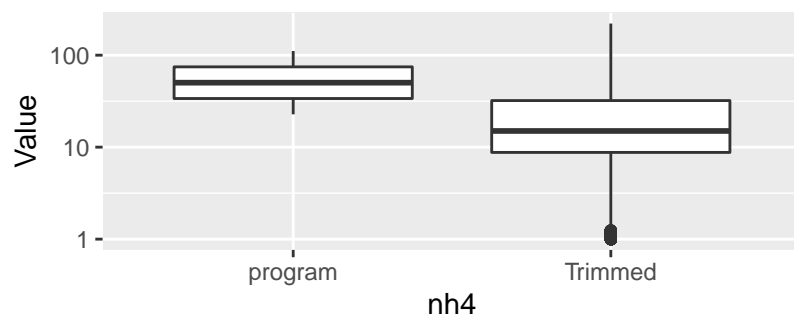




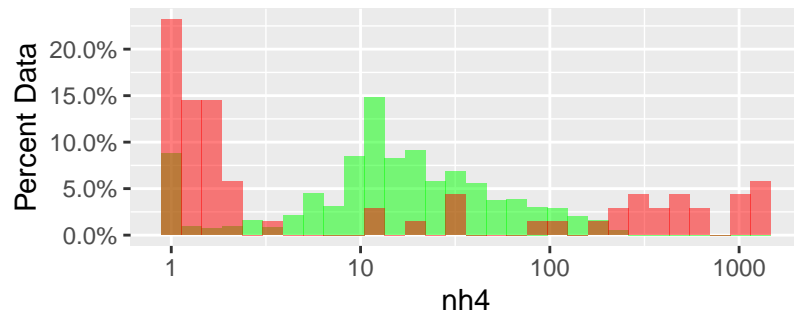
NM\_USGS



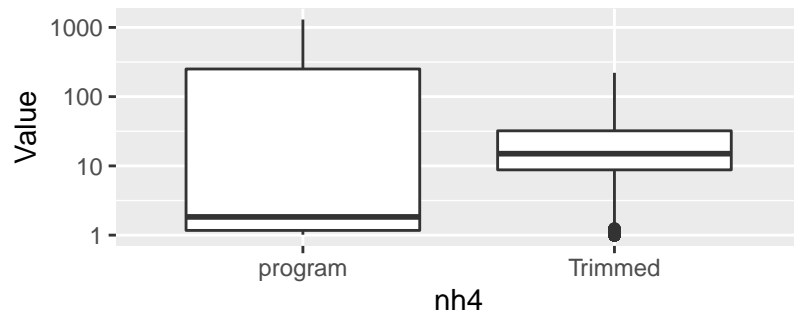
NM\_USGS



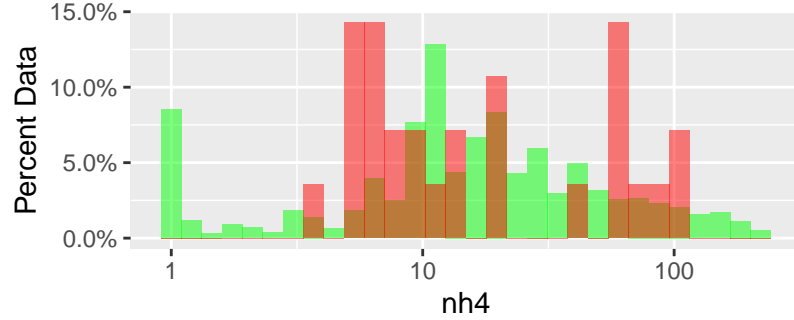
UT\_USGS



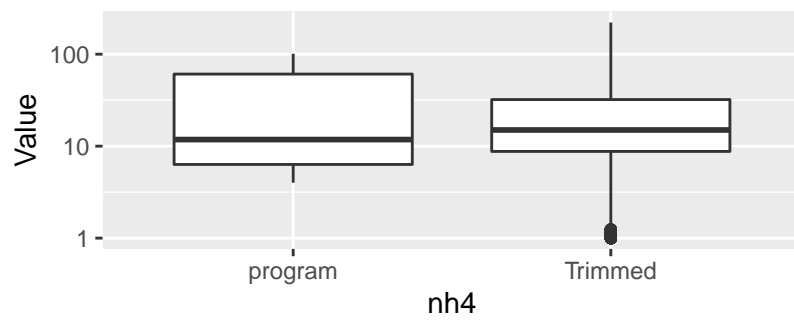
UT\_USGS



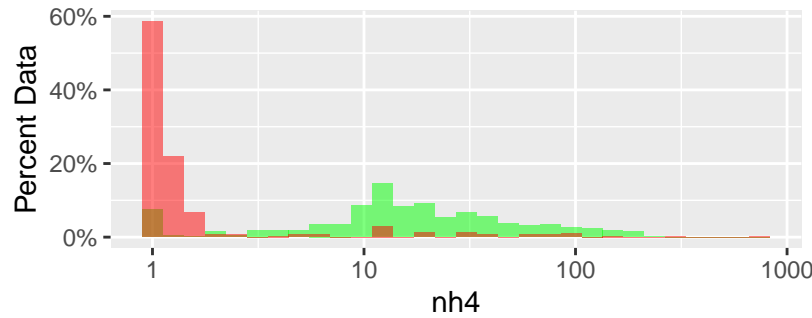
NV\_USGS



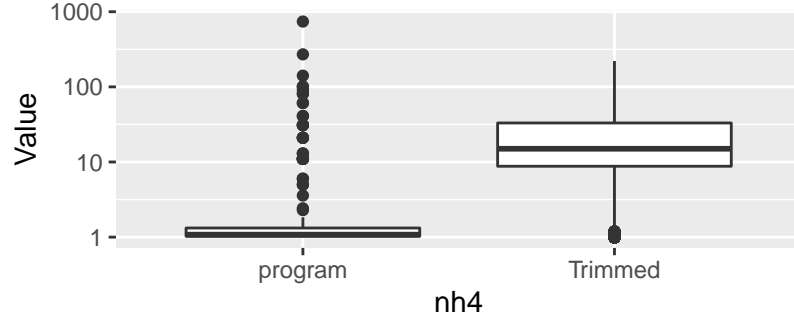
NV\_USGS



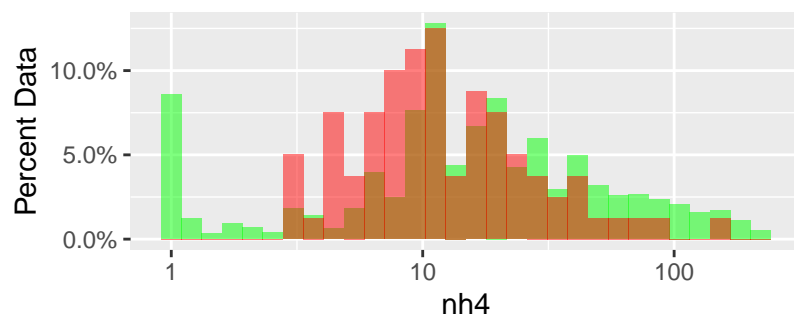
CA\_USGS



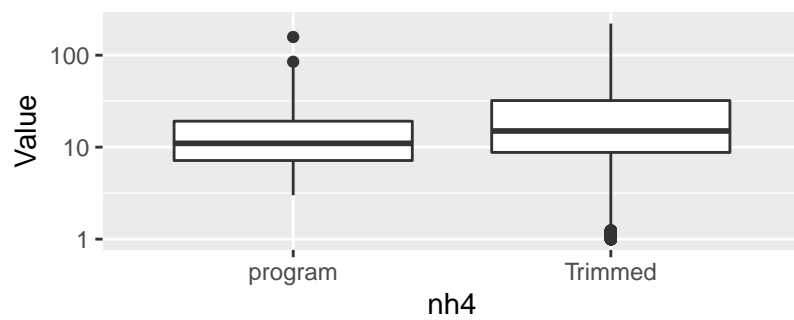
CA\_USGS



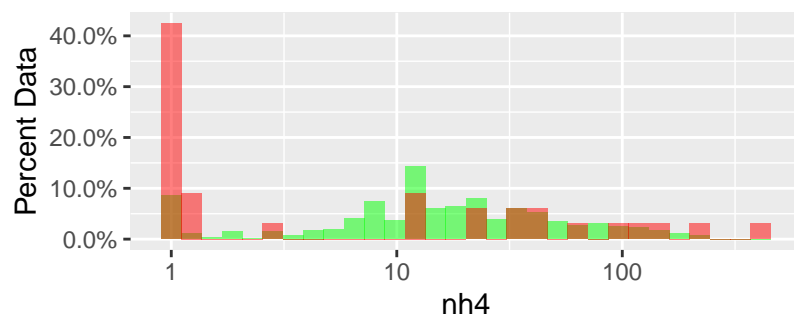
ID\_USGS



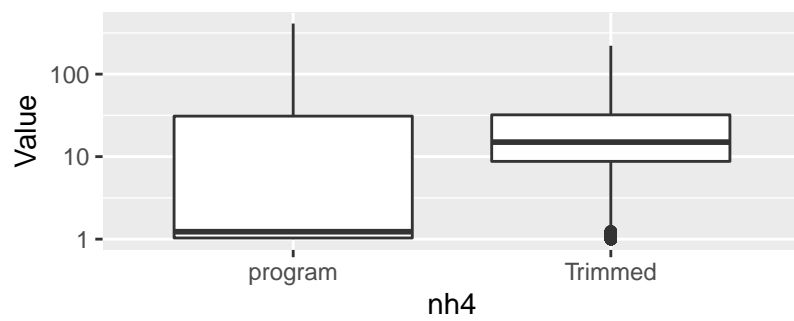
ID\_USGS



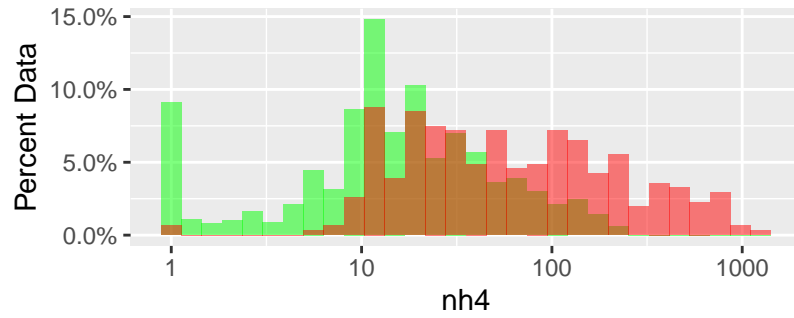
WA\_USGS



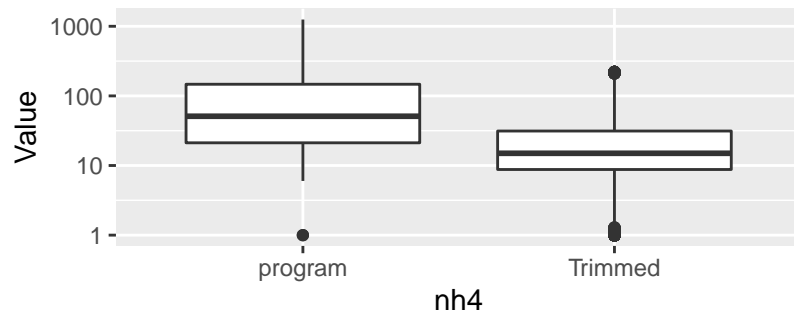
WA\_USGS



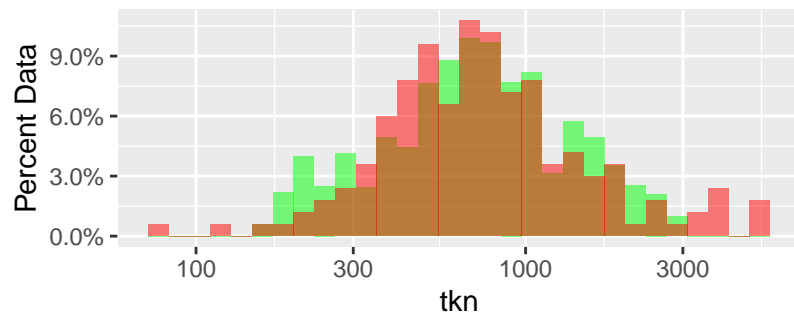
OR\_USGS



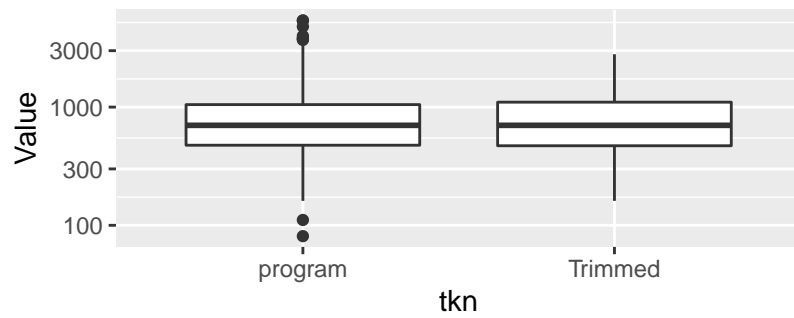
OR\_USGS



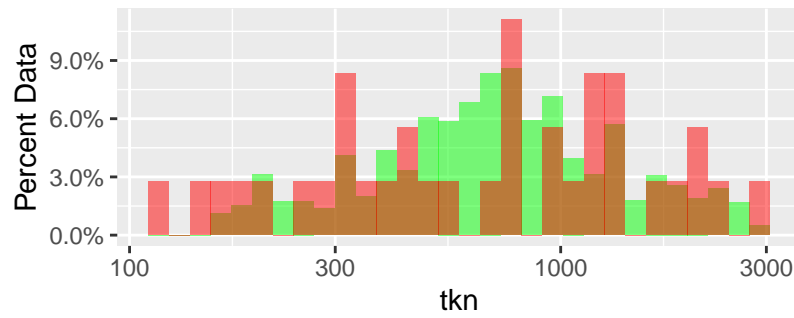
OH\_USGS



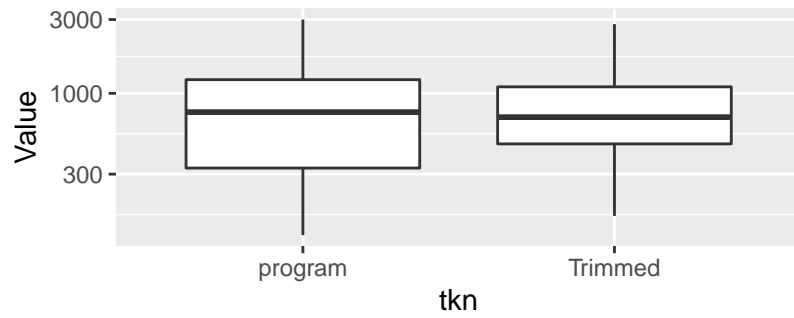
OH\_USGS



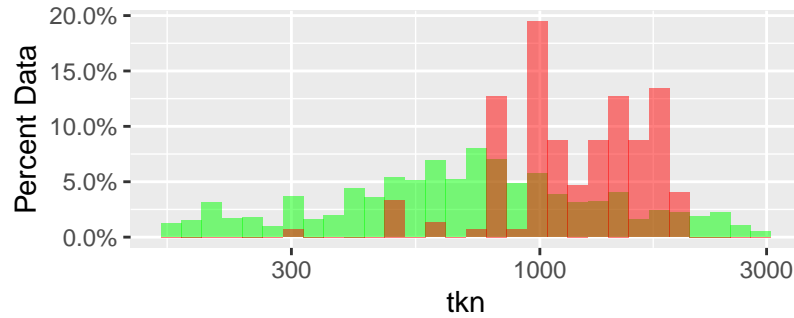
IL\_USGS



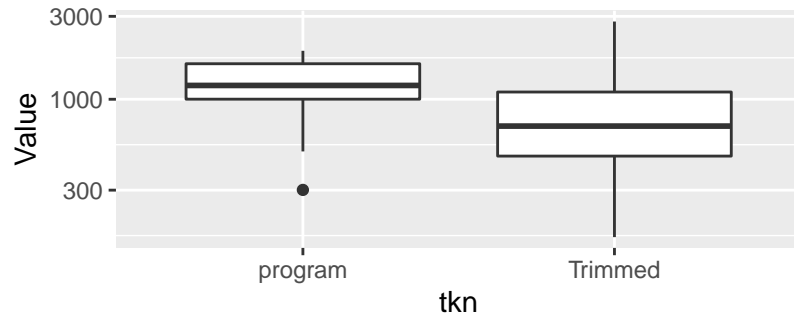
IL\_USGS



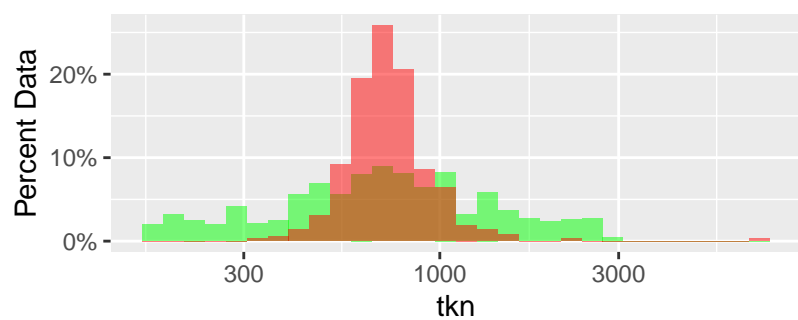
IA\_USGS



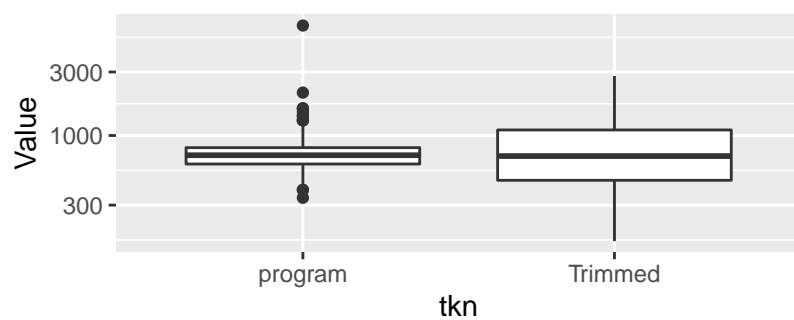
IA\_USGS



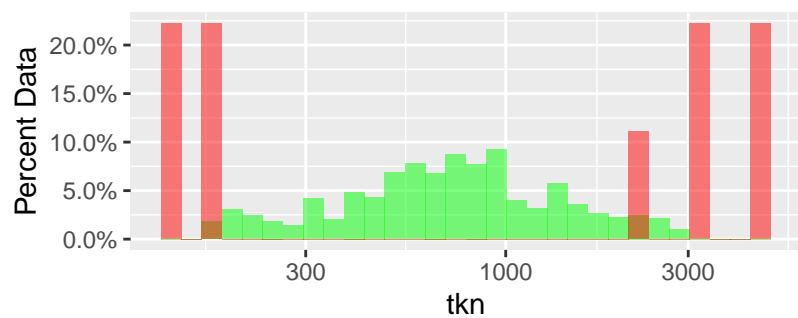
KS\_USGS



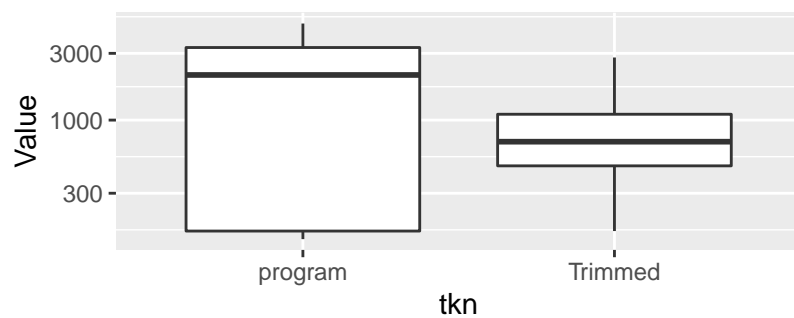
KS\_USGS



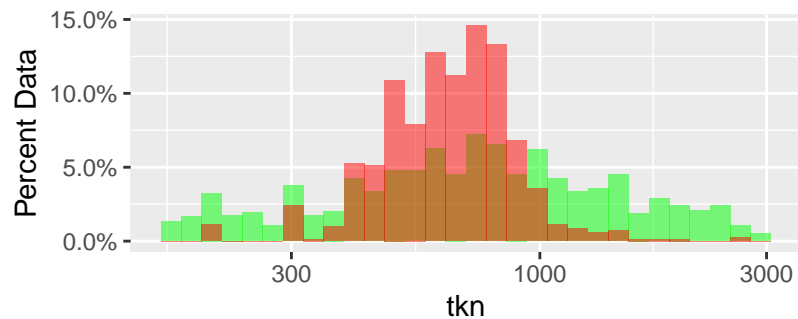
SD\_USGS



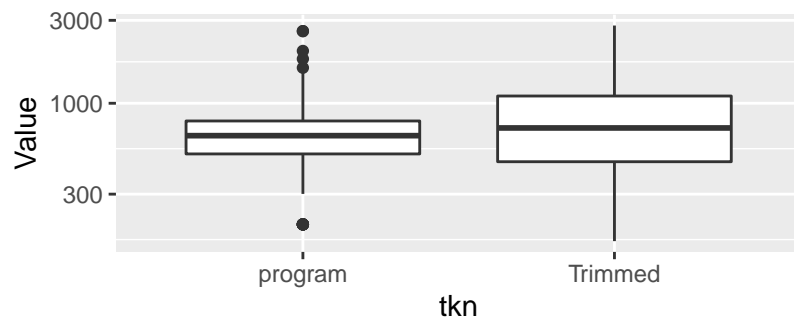
SD\_USGS



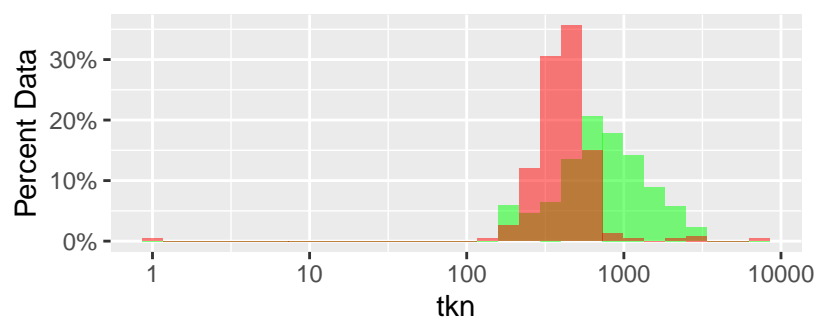
NC\_USGS



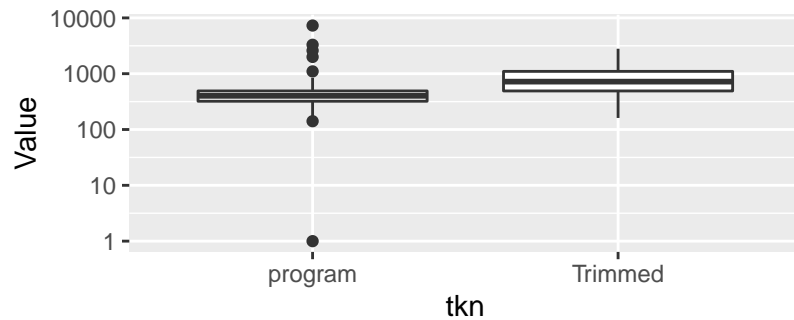
NC\_USGS



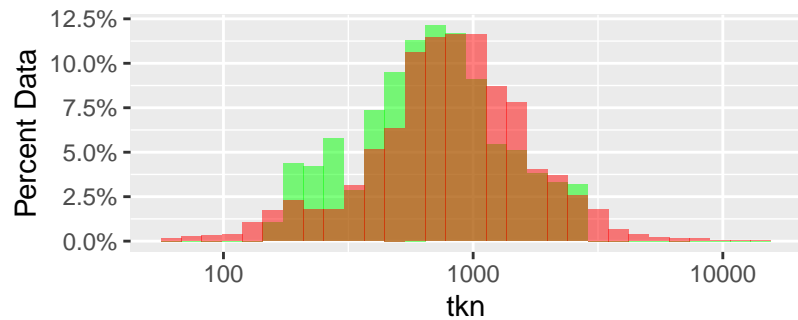
GA\_USGS



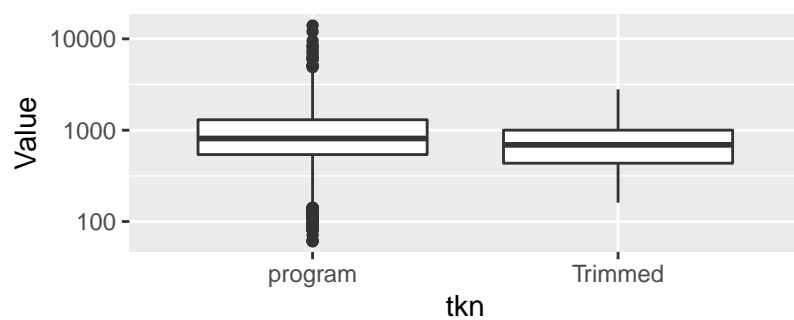
GA\_USGS



FL\_DEP\_FWMP

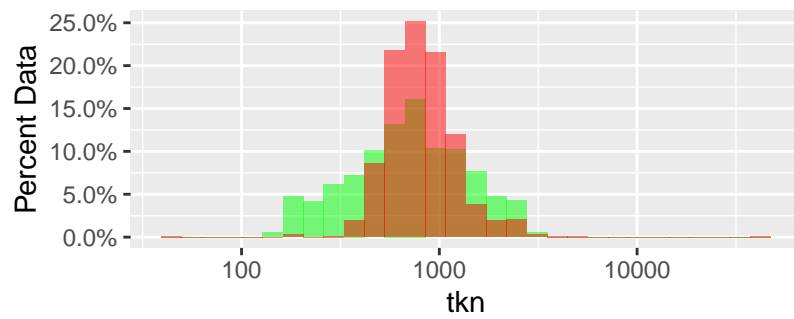


FL\_DEP\_FWMP

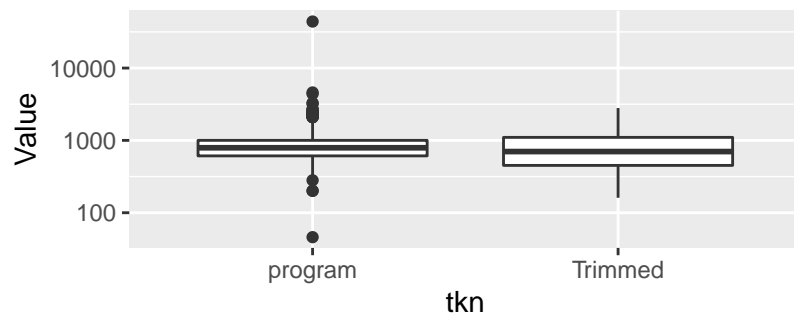




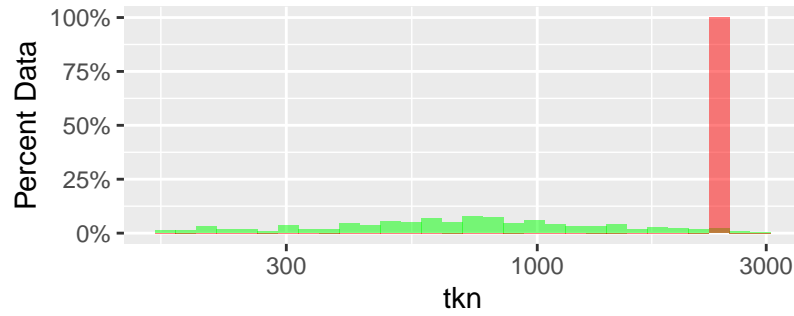
FL\_Seminole



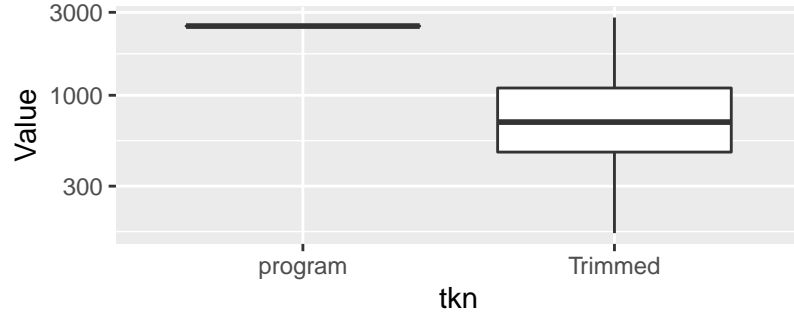
FL\_Seminole



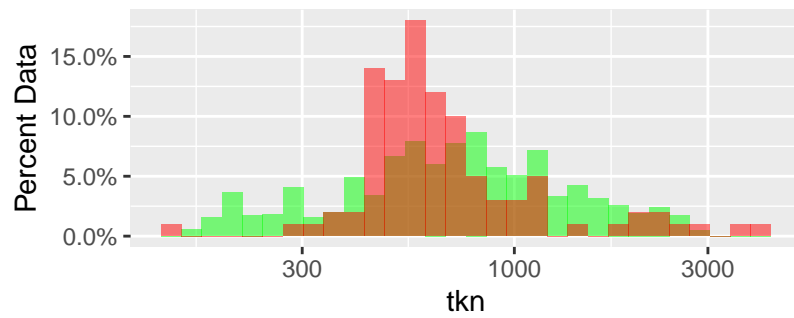
TN\_USGS



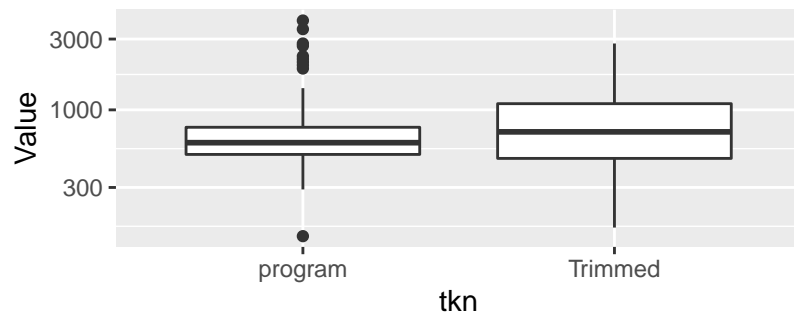
TN\_USGS



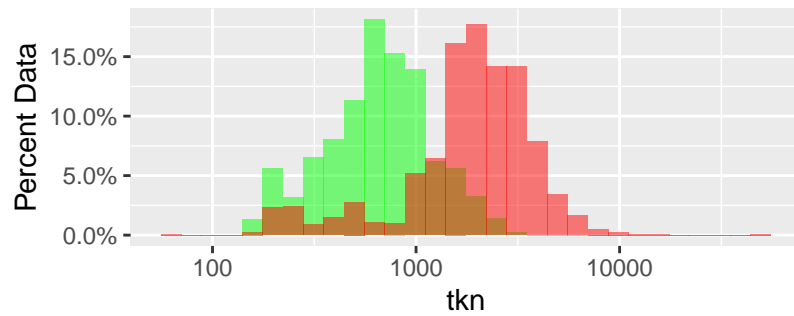
LA\_USGS



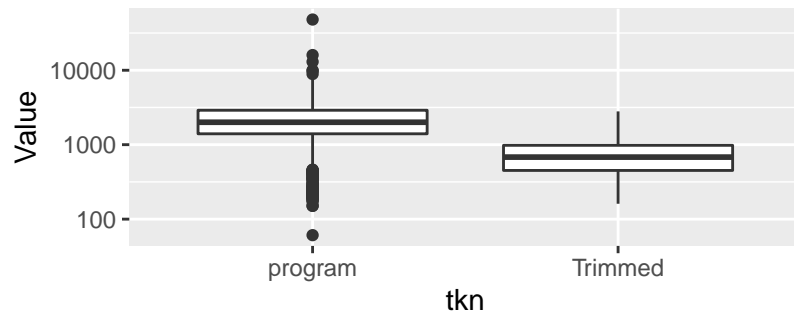
LA\_USGS



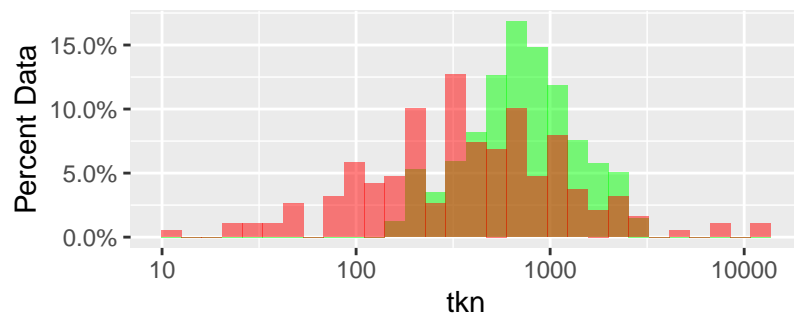
ND\_USGS



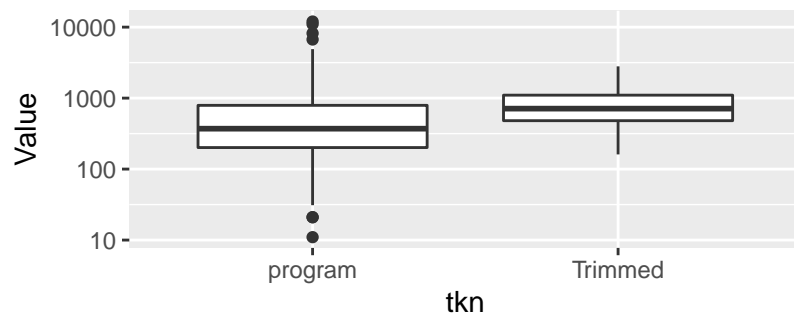
ND\_USGS



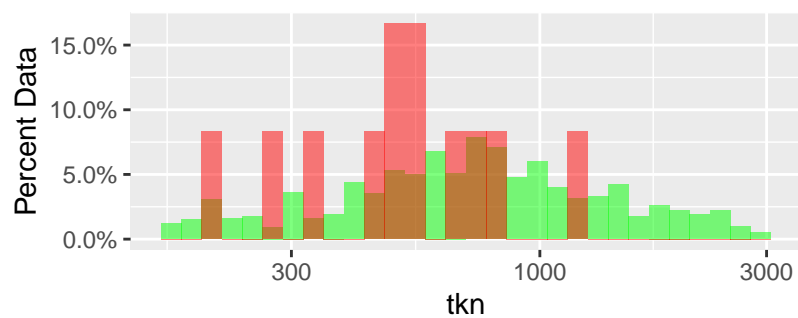
MT\_USGS



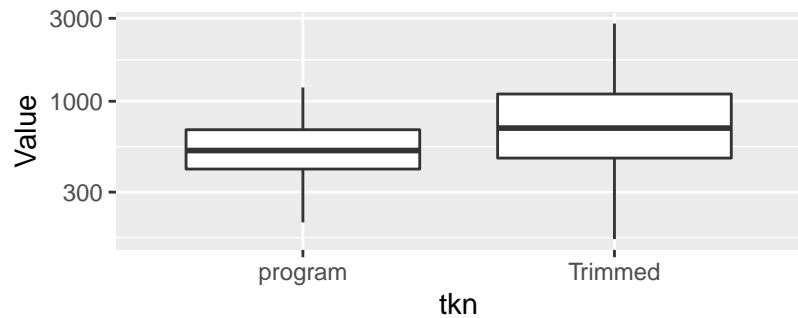
MT\_USGS



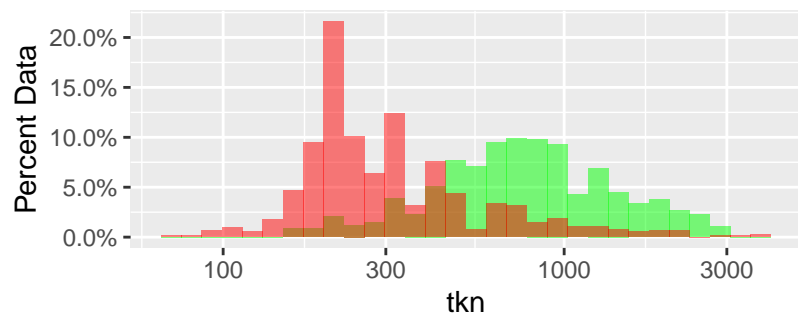
WY\_USGS



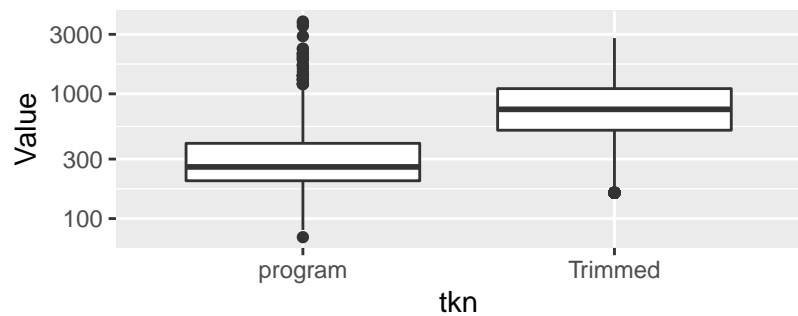
WY\_USGS



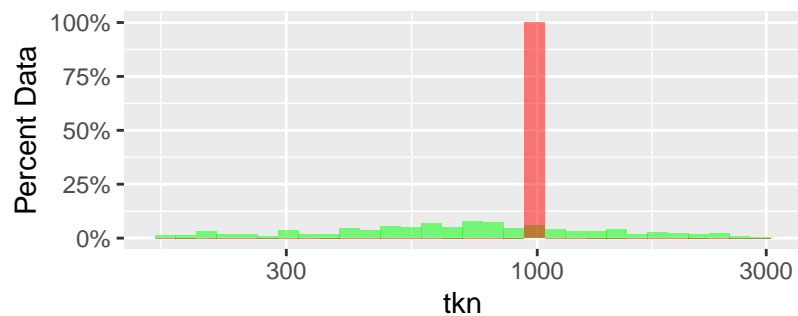
CO\_USGS



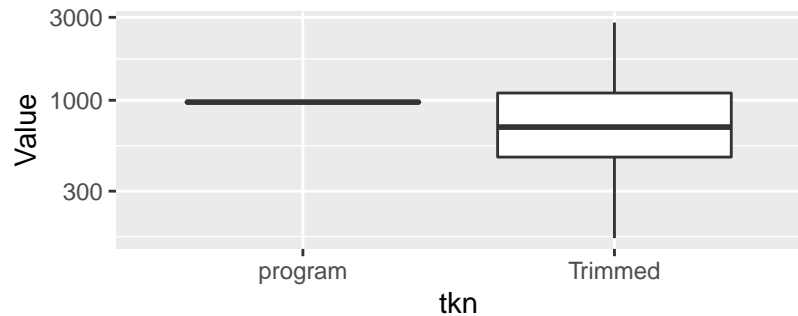
CO\_USGS



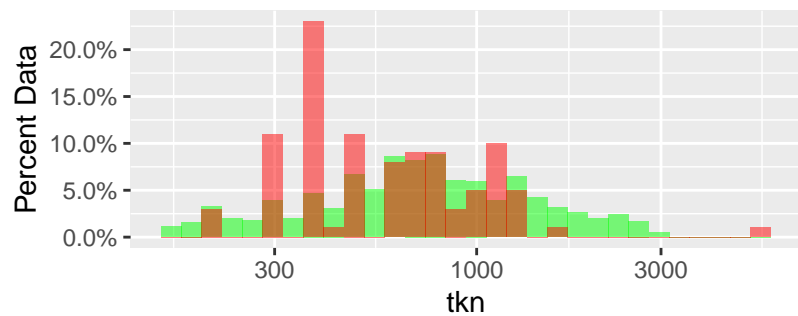
NE\_USGS



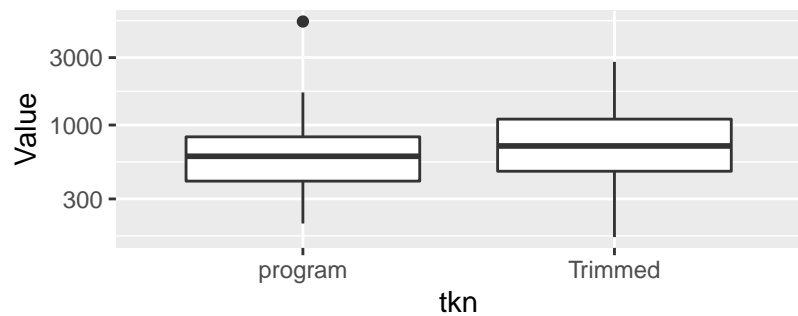
NE\_USGS



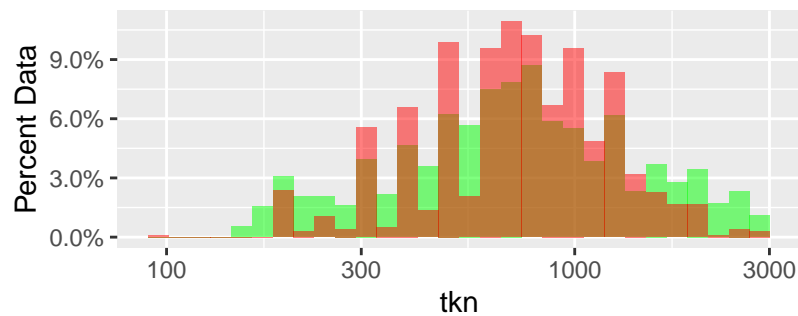
OK\_USGS



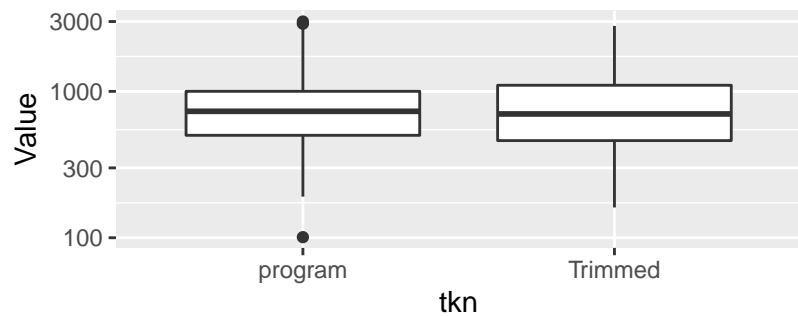
OK\_USGS



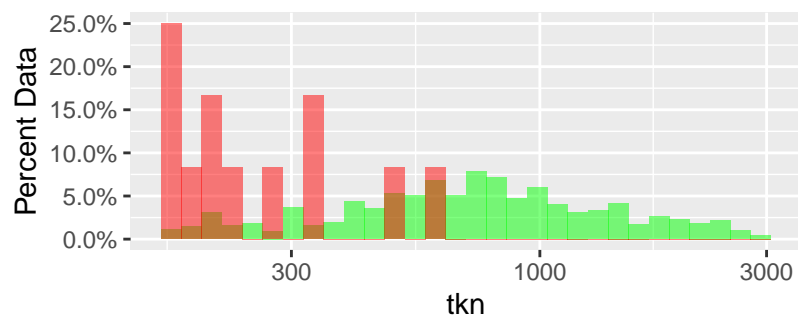
TX\_USGS



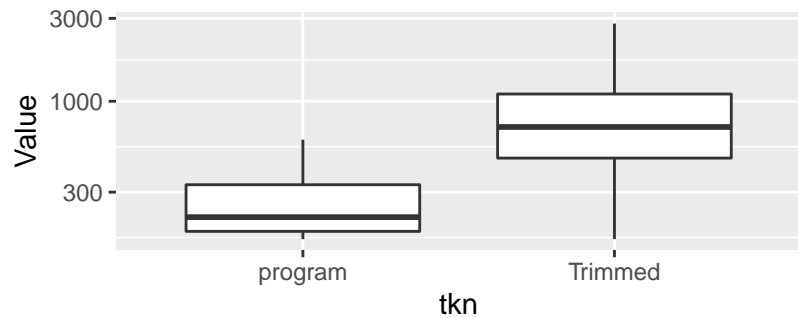
TX\_USGS



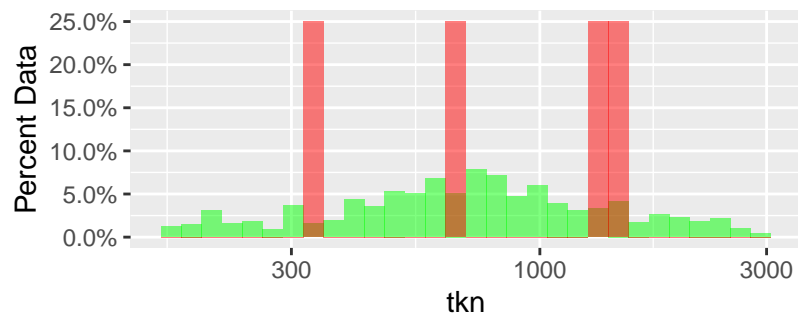
NM\_USGS



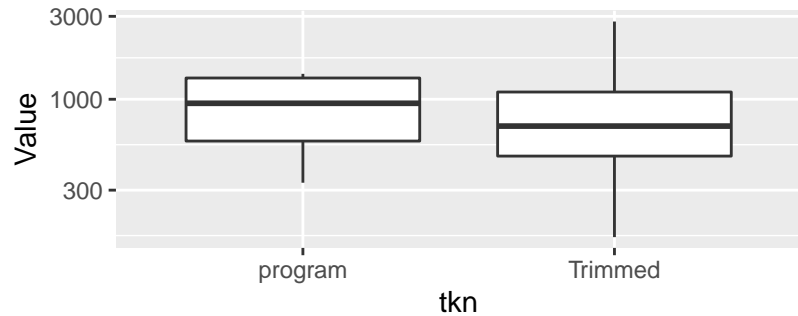
NM\_USGS



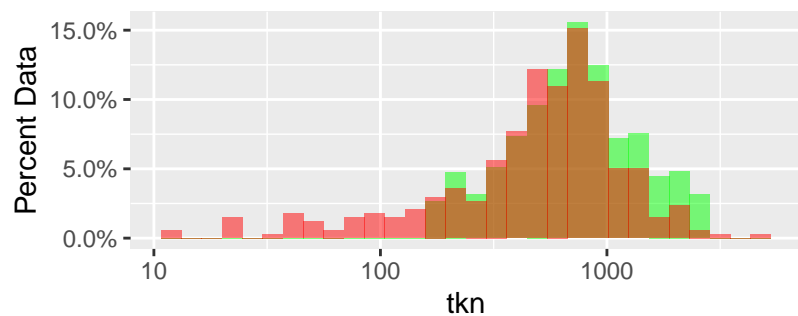
UT\_USGS



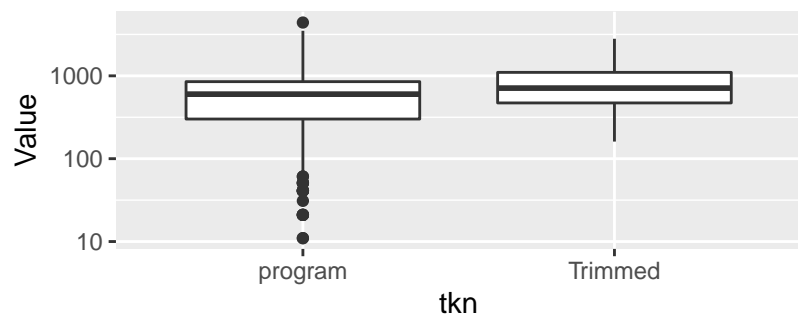
UT\_USGS



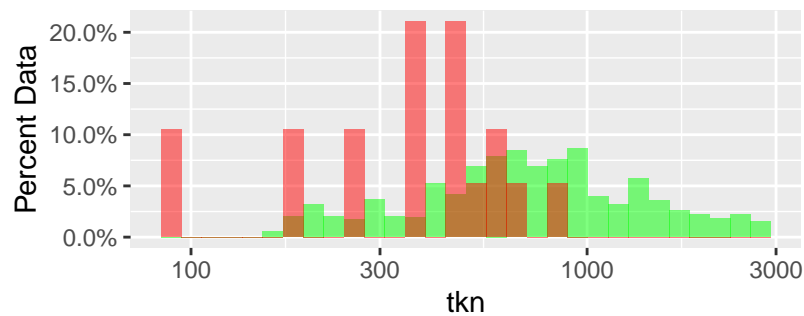
CA\_USGS



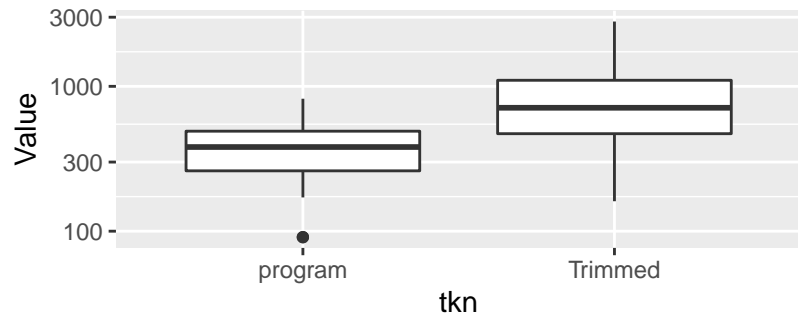
CA\_USGS



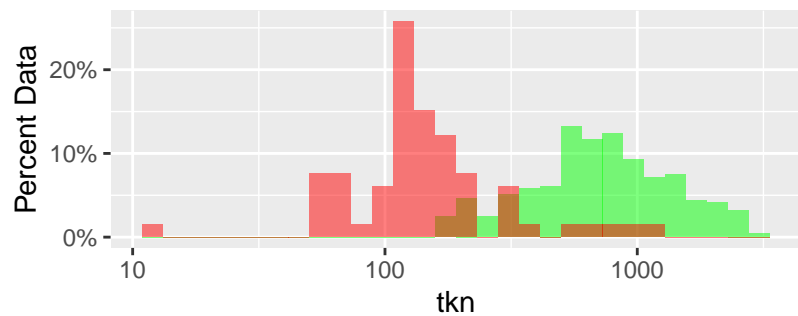
NV\_USGS



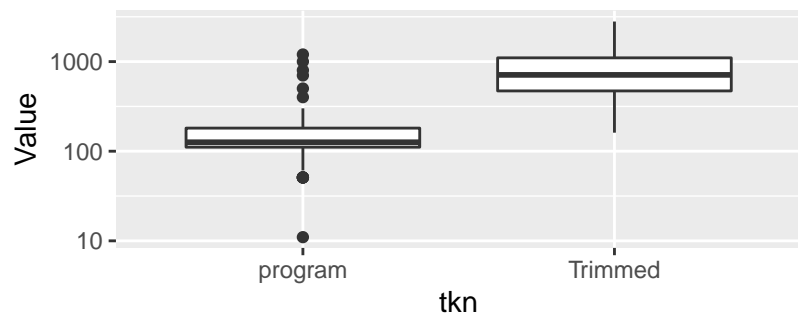
NV\_USGS



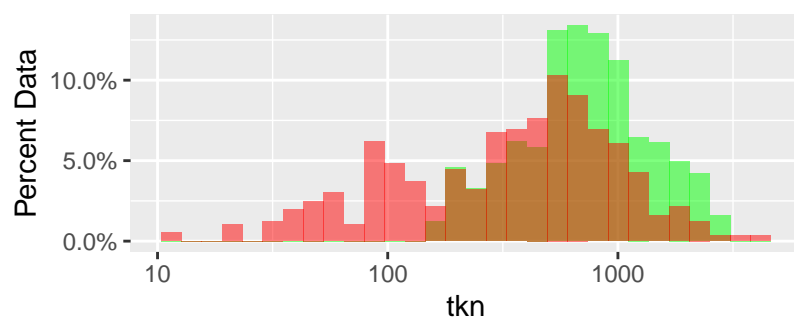
ID\_USGS



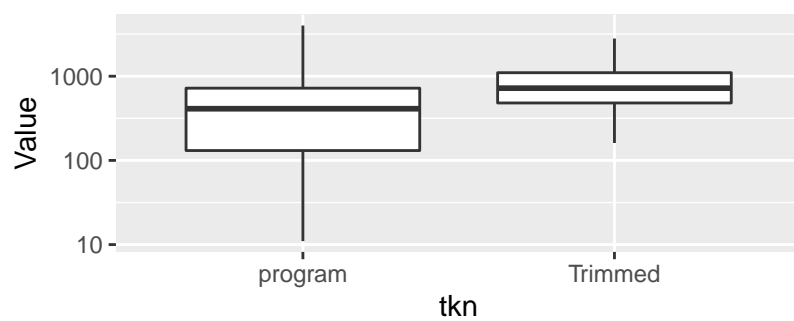
ID\_USGS



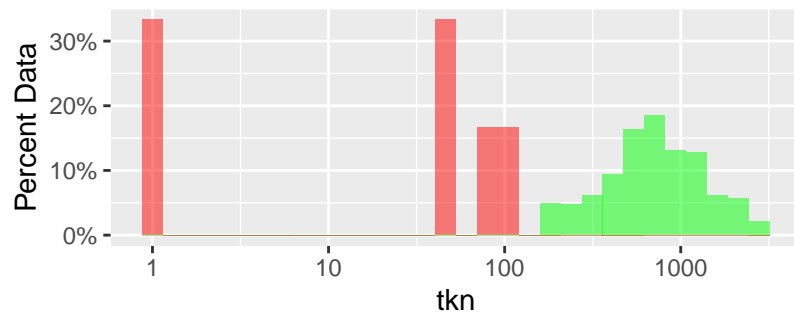
WA\_USGS



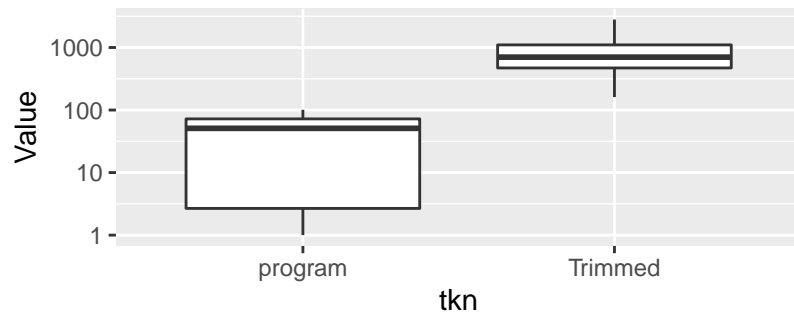
WA\_USGS



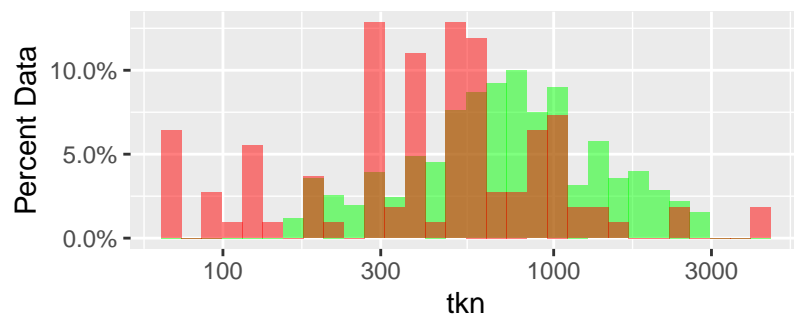
Western\_GLNC



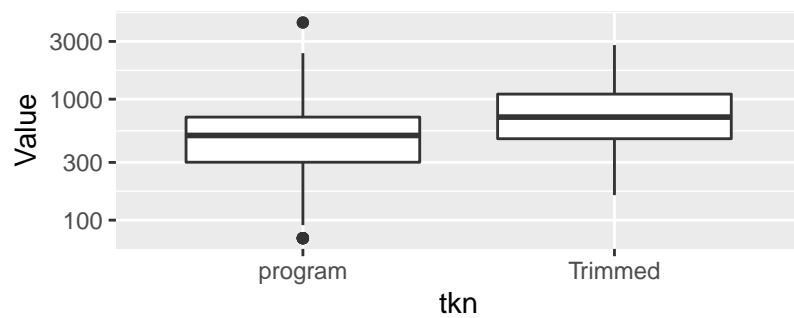
Western\_GLNC



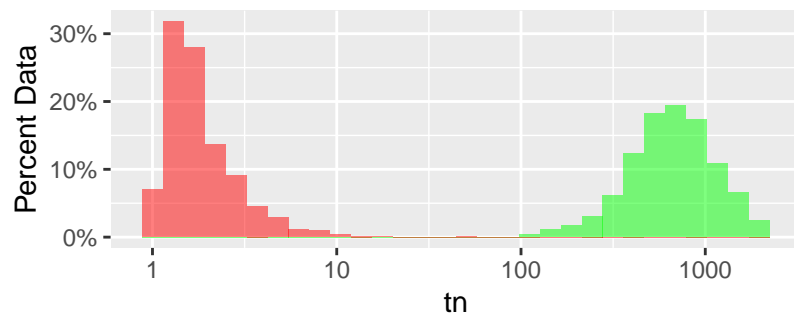
OR\_USGS



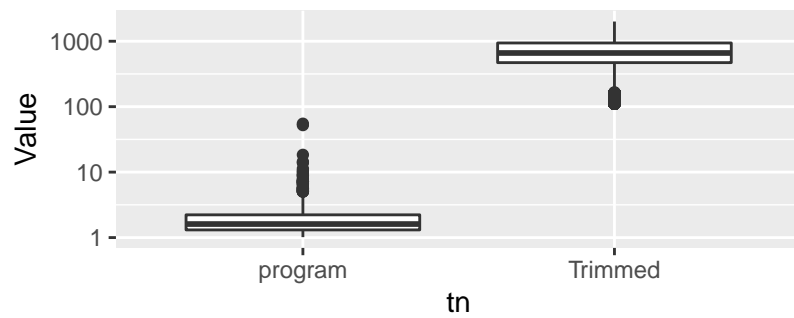
OR\_USGS



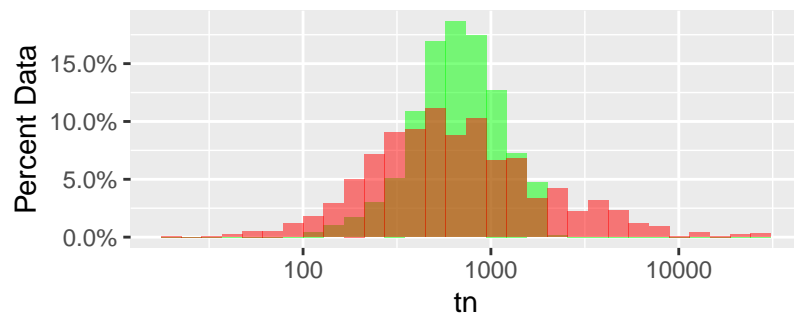
EPA\_NLA2012



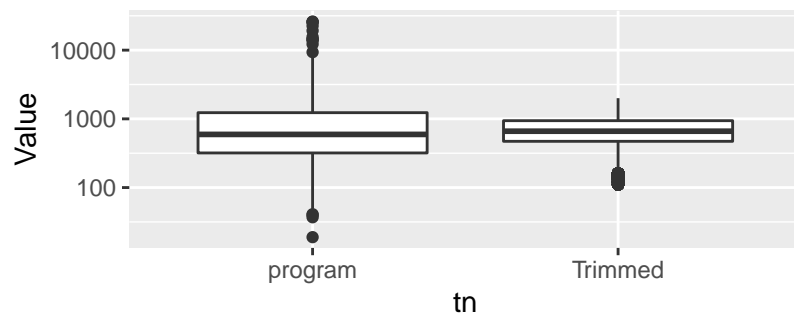
EPA\_NLA2012



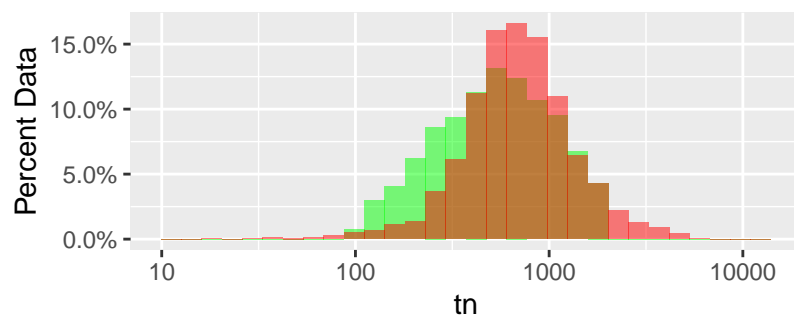
EPA\_NLA2007



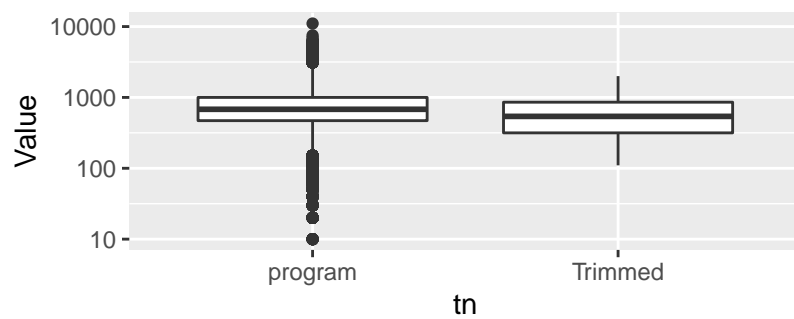
EPA\_NLA2007



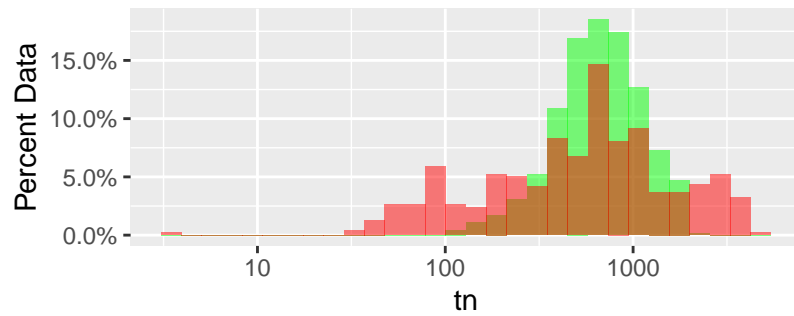
FL\_LAKEWATCH



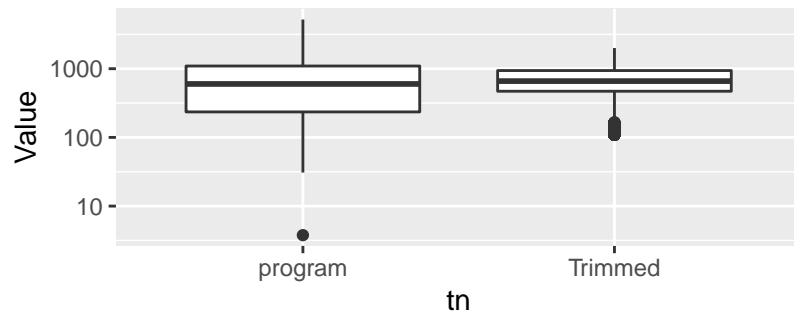
FL\_LAKEWATCH



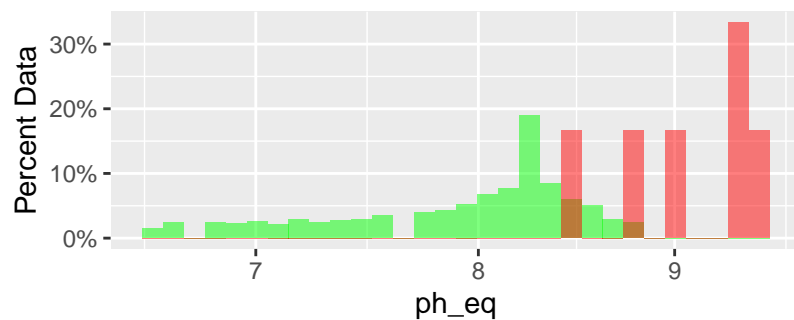
Western\_GLNC



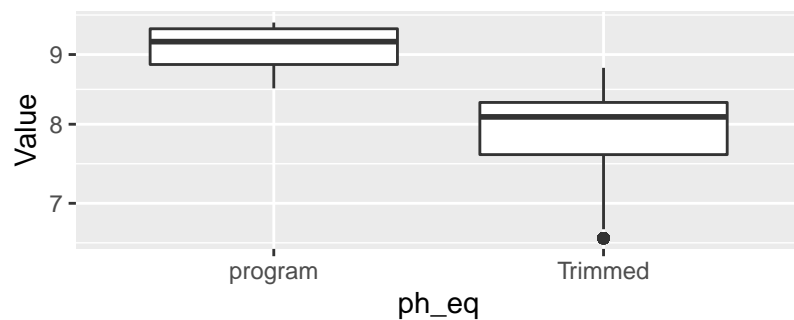
Western\_GLNC



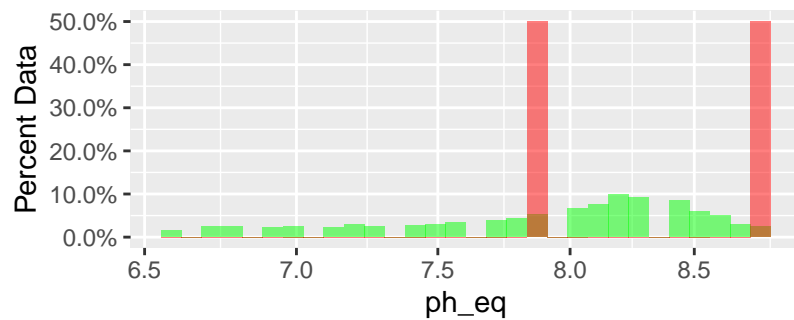
OH\_USGS



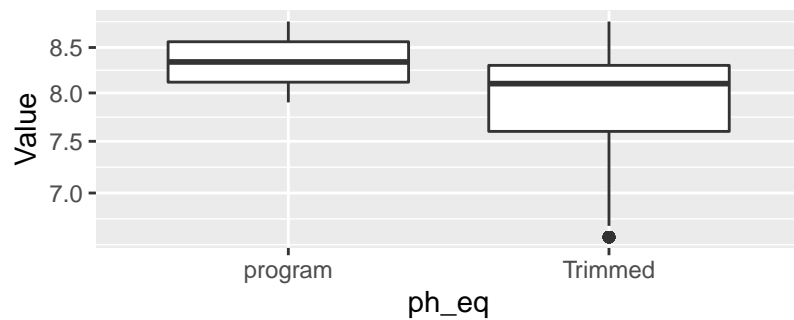
OH\_USGS



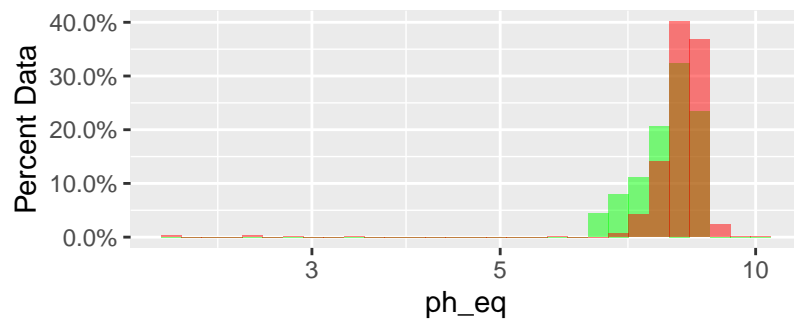
IL\_USGS



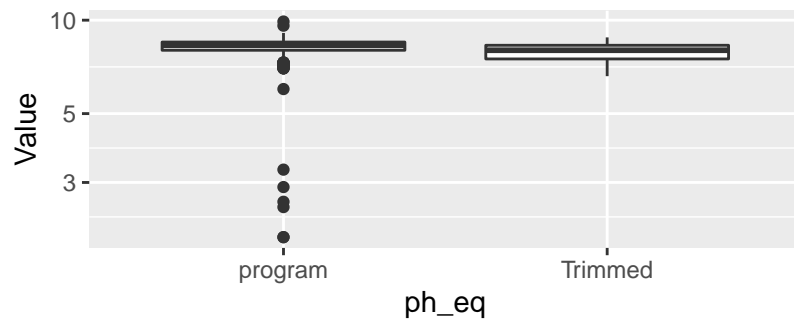
IL\_USGS



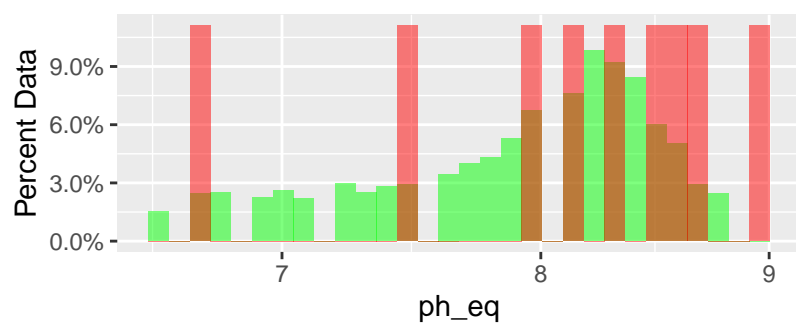
KS\_USGS



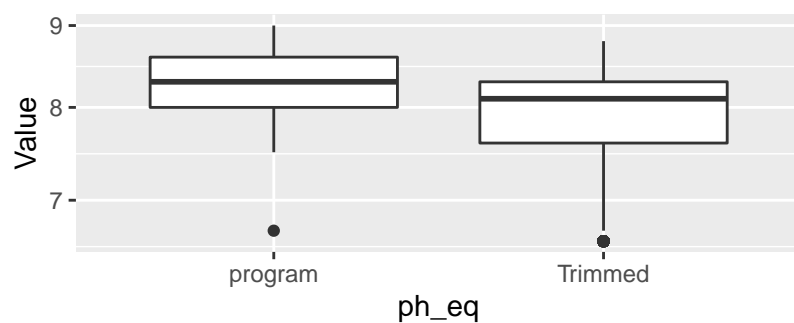
KS\_USGS



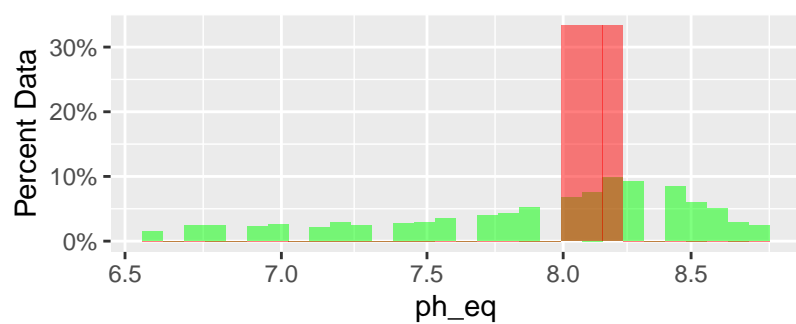
SD\_USGS



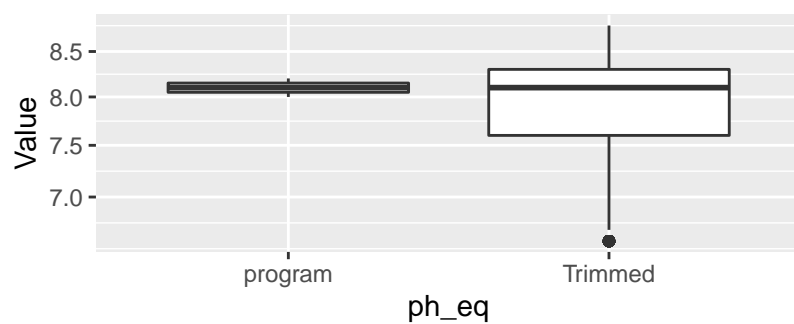
SD\_USGS



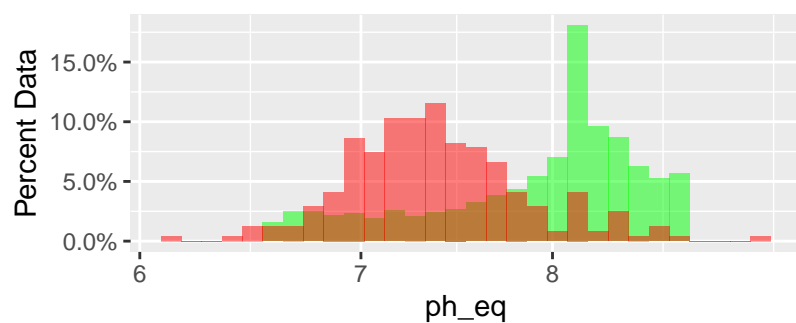
IA\_USGS



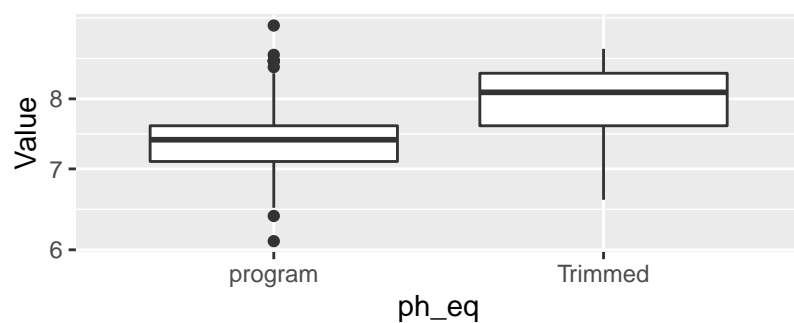
IA\_USGS



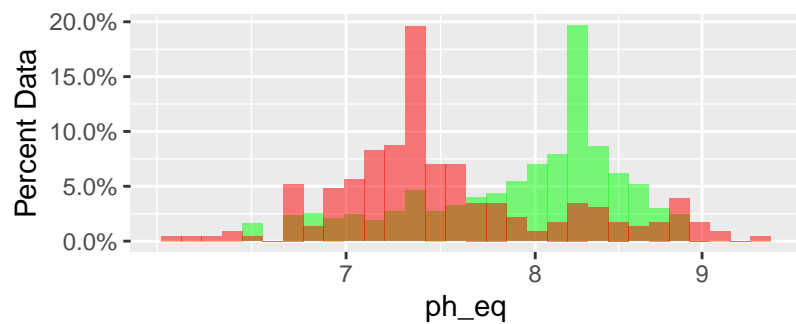
NC\_USGS



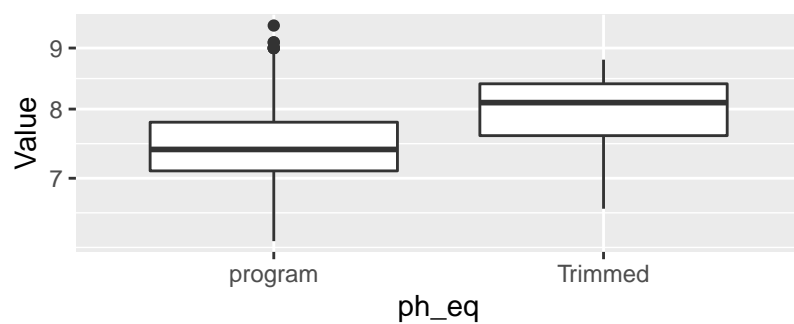
NC\_USGS



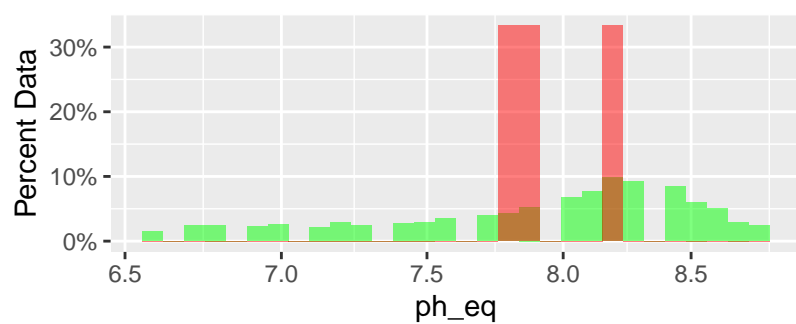
GA\_USGS



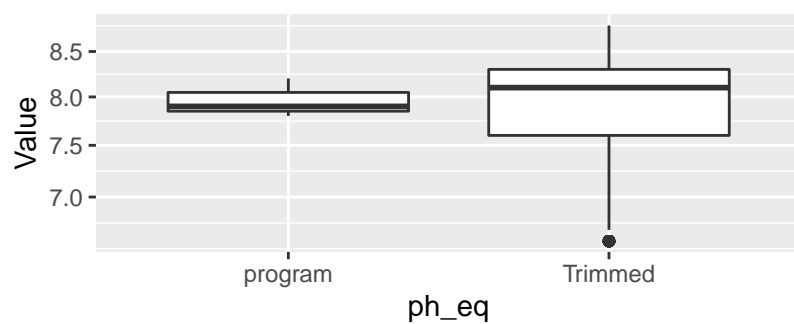
GA\_USGS



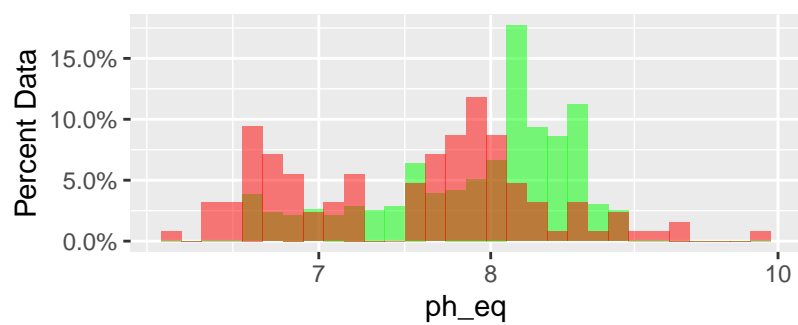
TN\_USGS



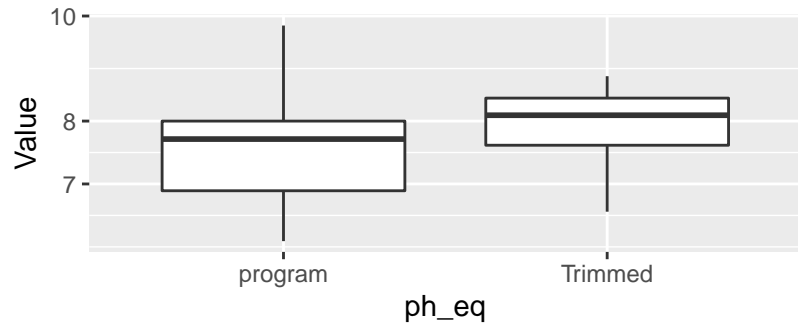
TN\_USGS



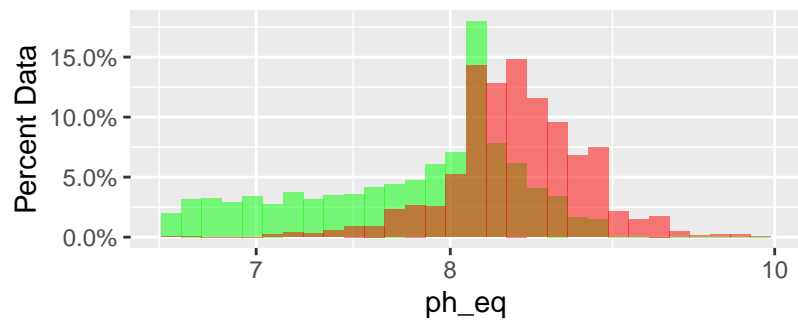
LA\_USGS



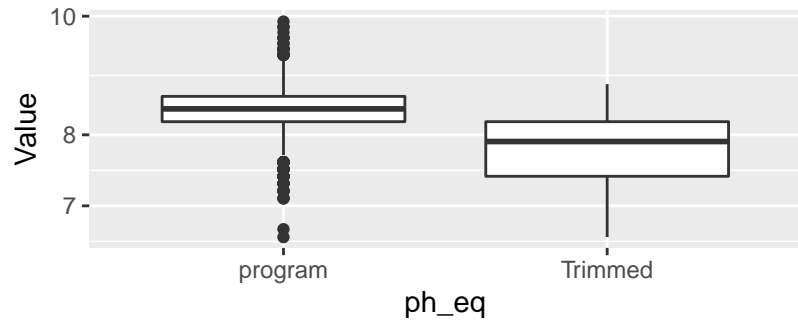
LA\_USGS



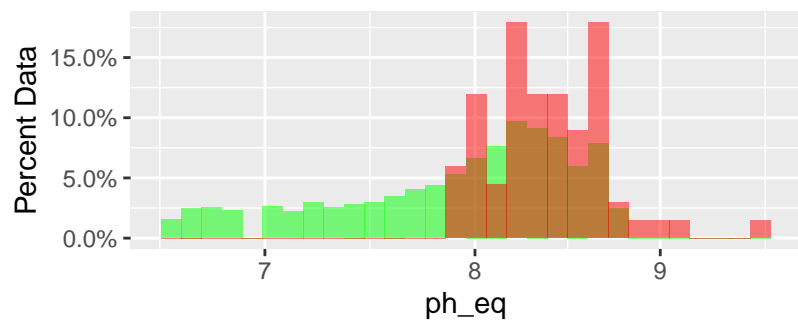
ND\_USGS



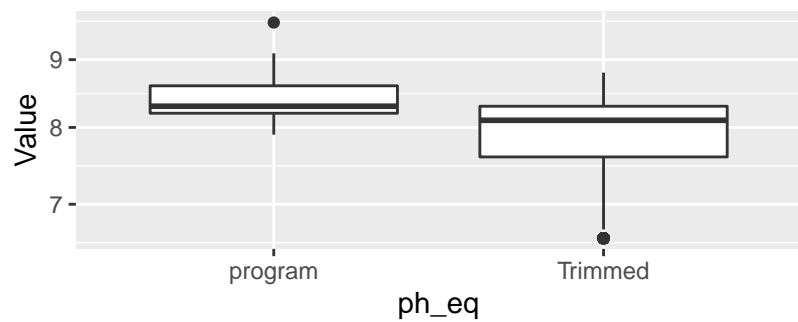
ND\_USGS



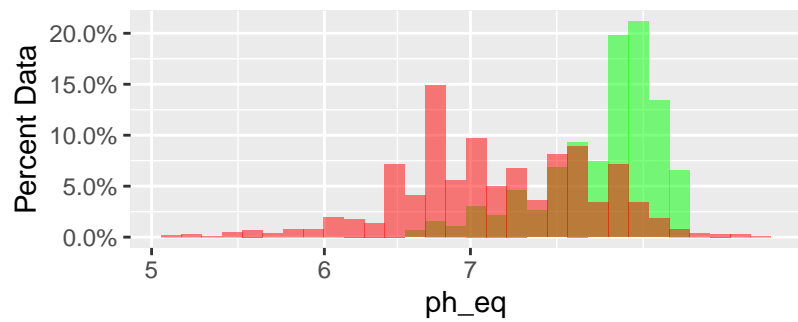
MT\_USGS



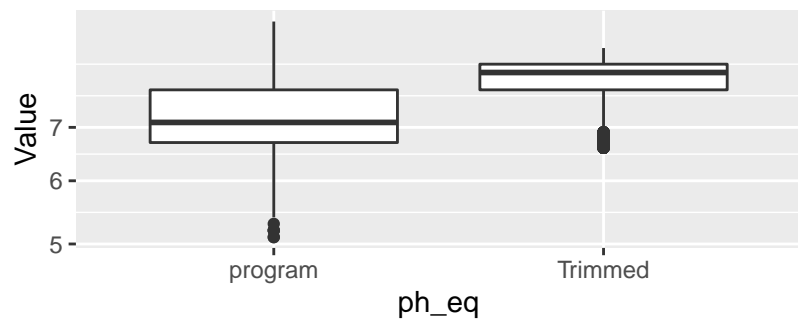
MT\_USGS



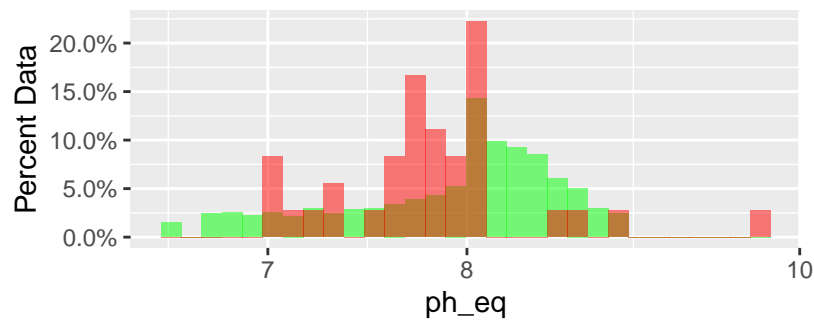
CO\_USGS



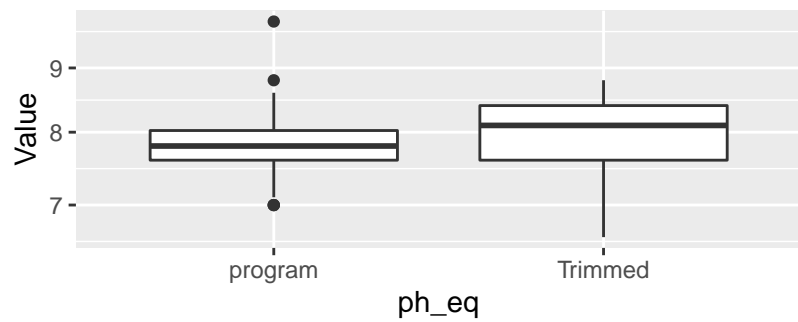
CO\_USGS



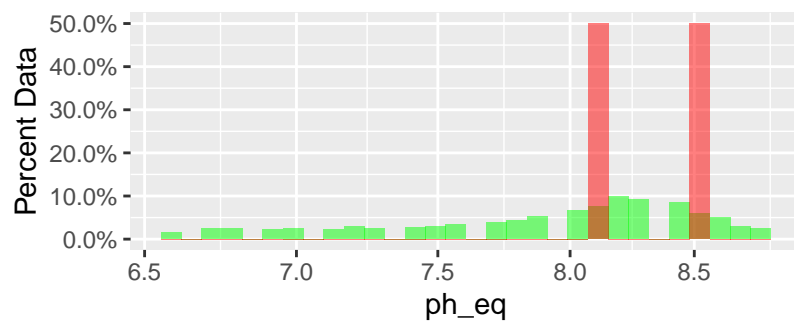
WY\_USGS



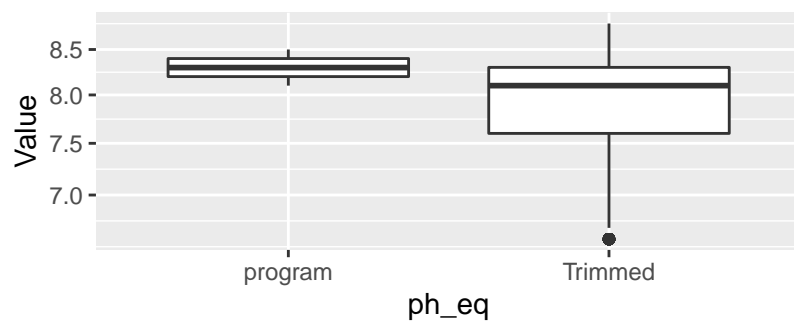
WY\_USGS



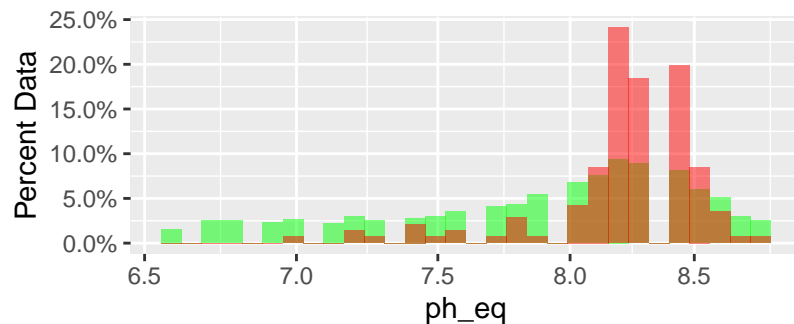
NE\_USGS



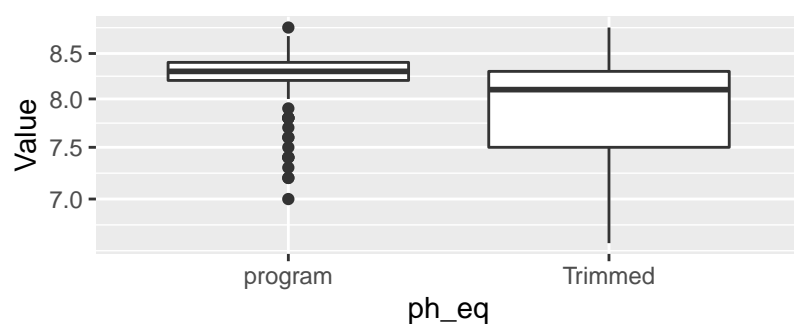
NE\_USGS



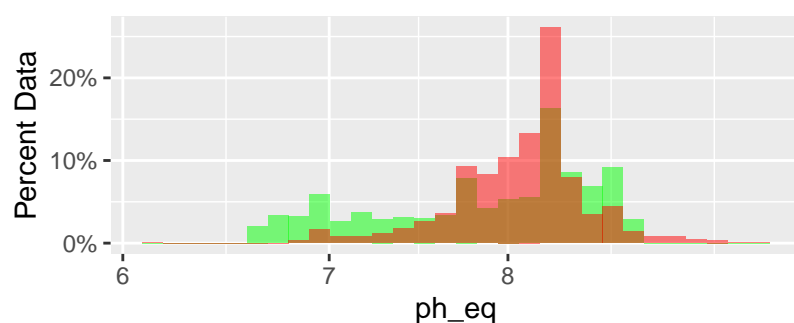
OK\_USGS



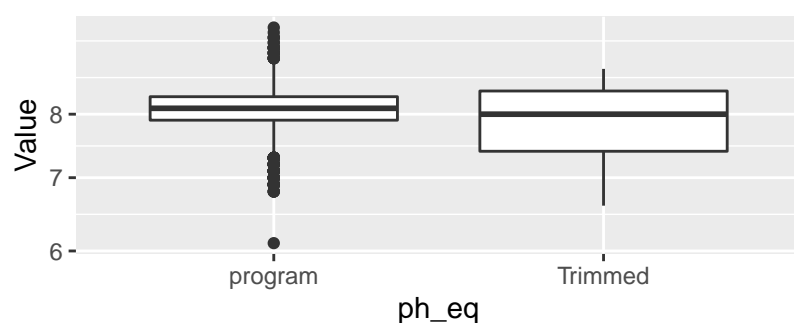
OK\_USGS



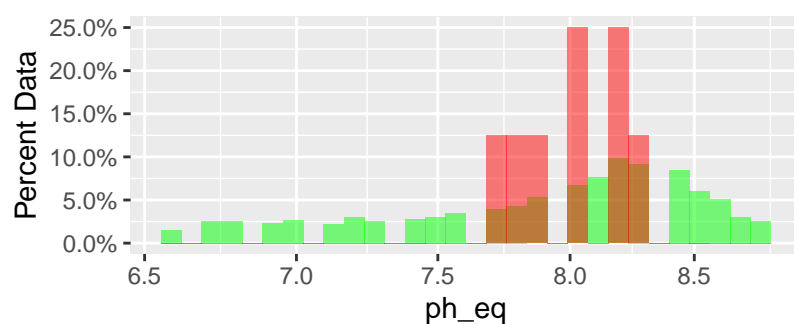
TX\_USGS



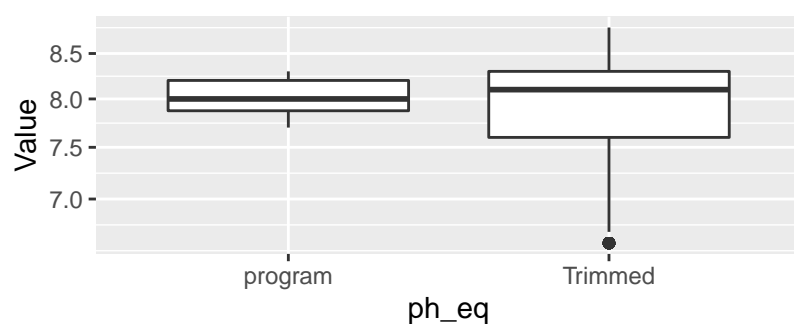
TX\_USGS



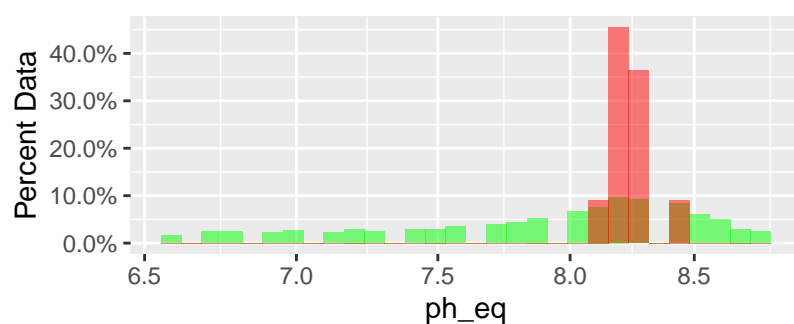
NM\_USGS



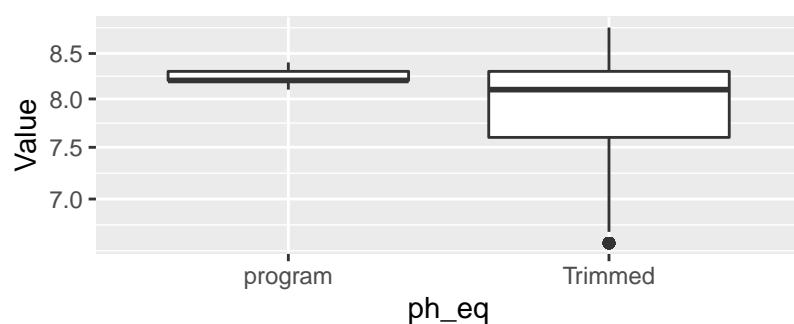
NM\_USGS



UT\_USGS

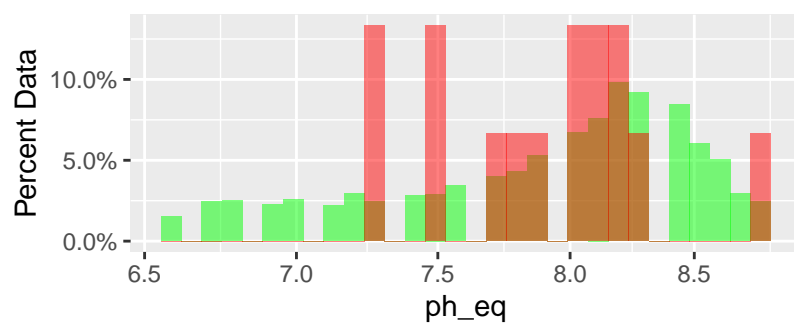


UT\_USGS

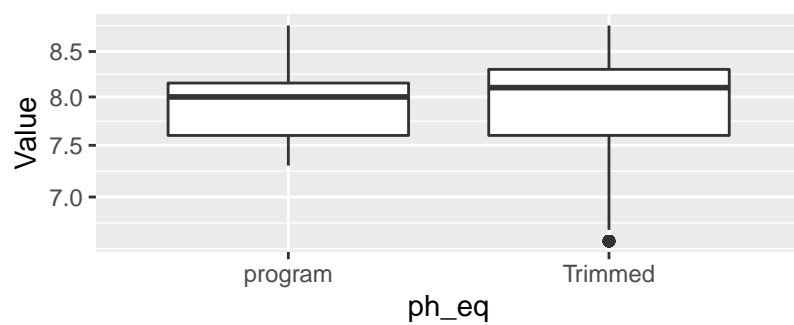




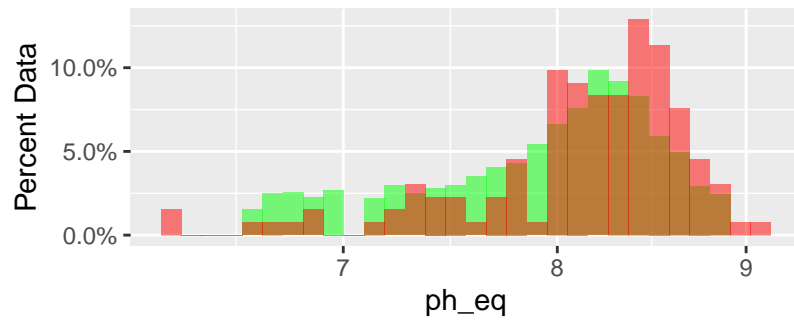
NV\_USGS



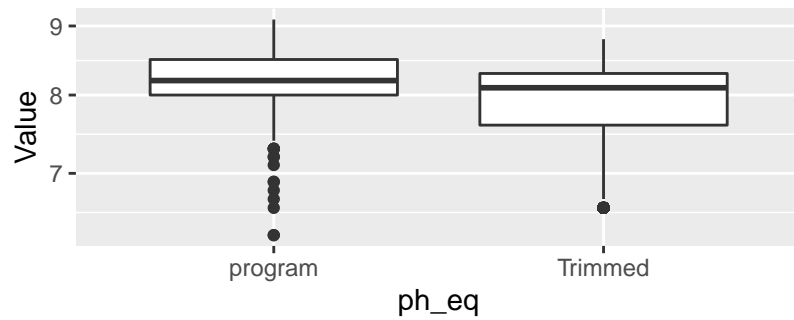
NV\_USGS



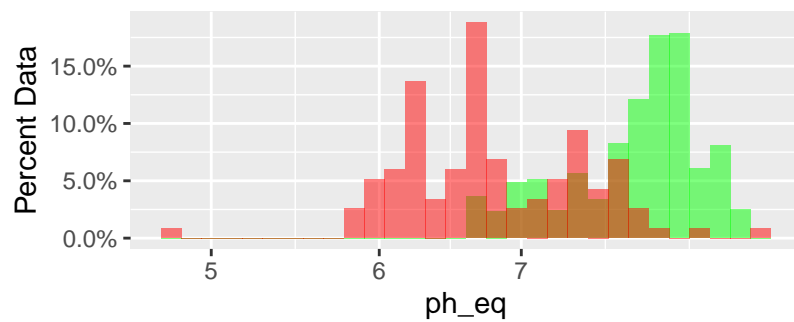
CA\_USGS



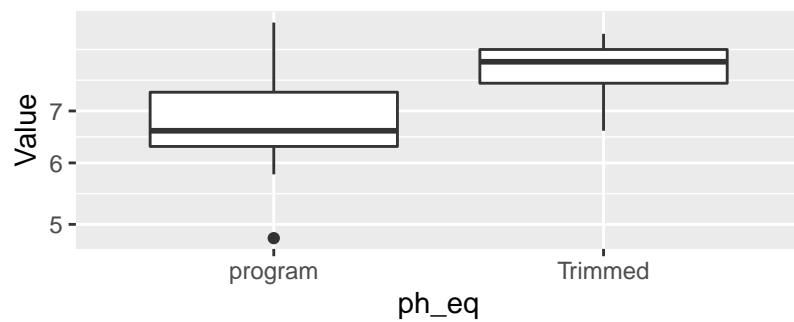
CA\_USGS



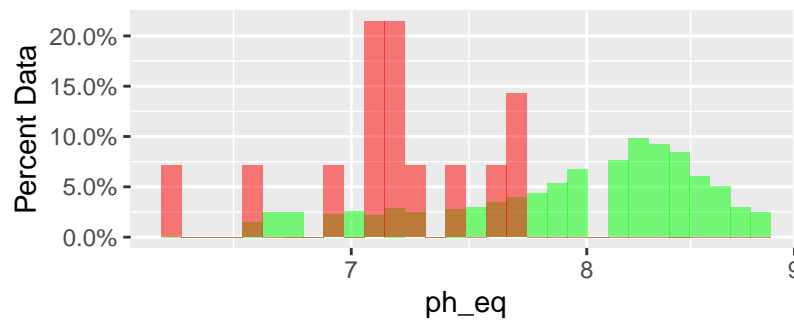
WA\_USGS



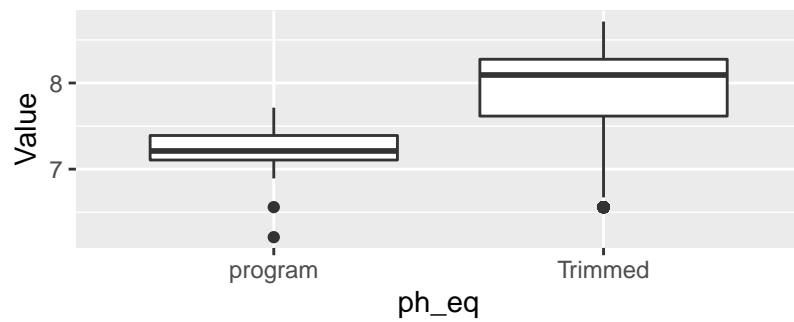
WA\_USGS



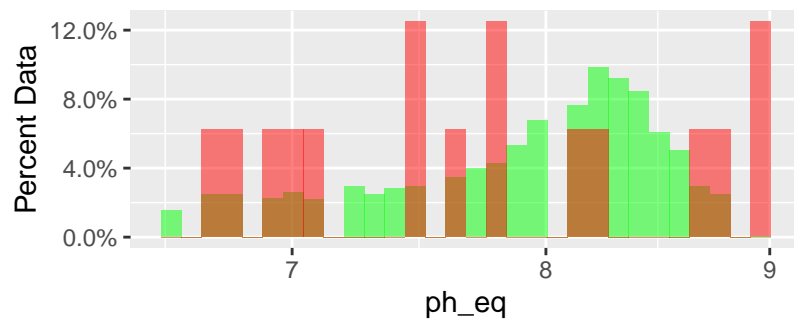
ID\_USGS



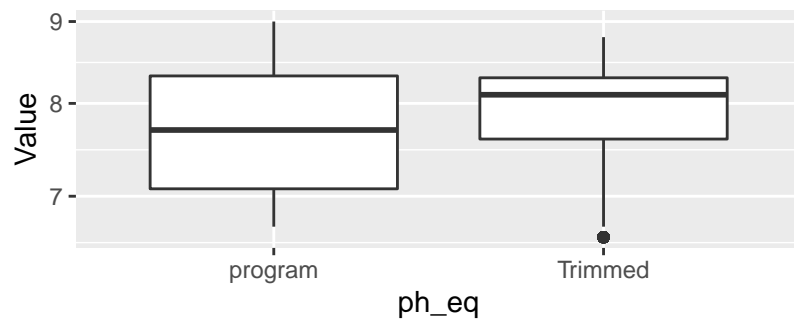
ID\_USGS



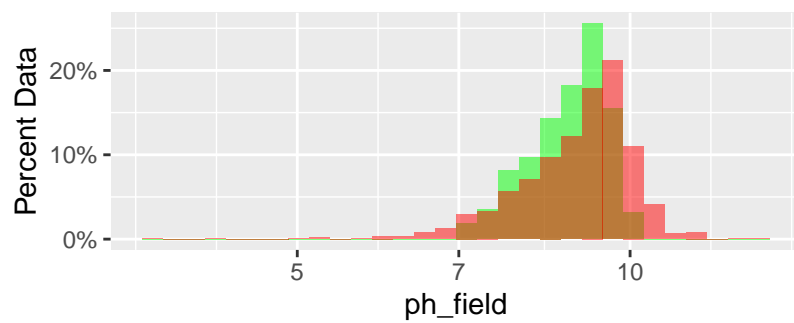
OR\_USGS



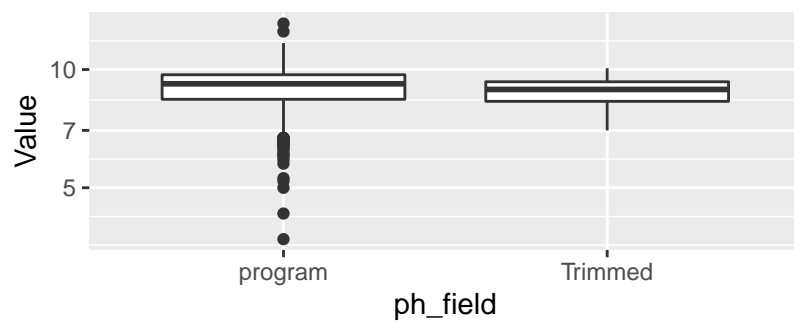
OR\_USGS



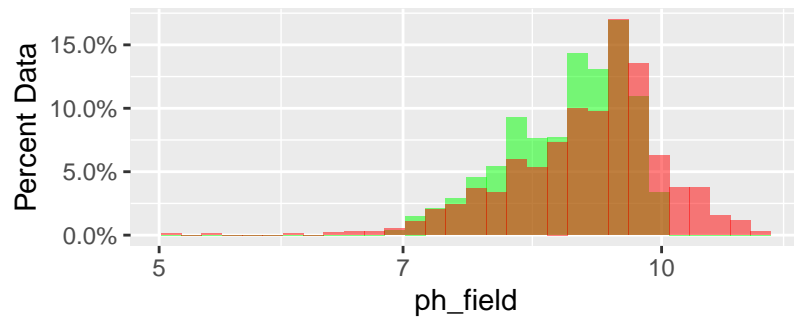
EPA\_NLA2012



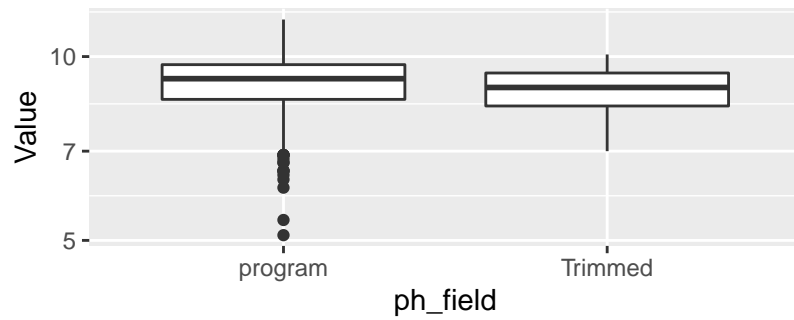
EPA\_NLA2012



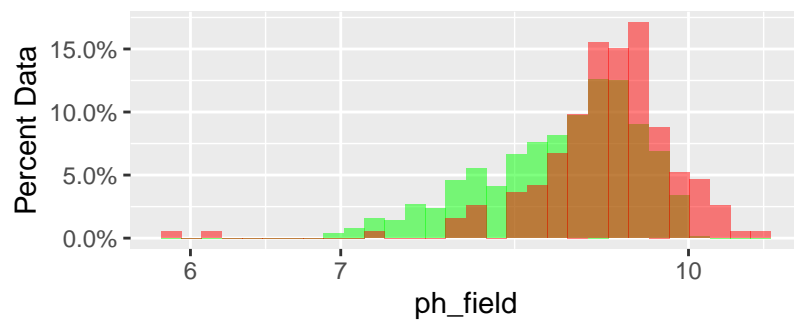
EPA\_NLA2007



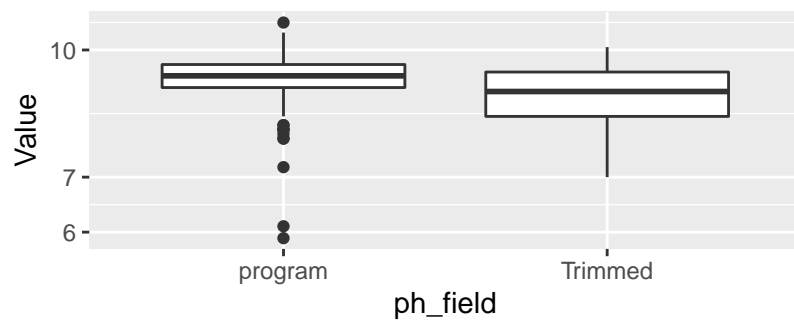
EPA\_NLA2007



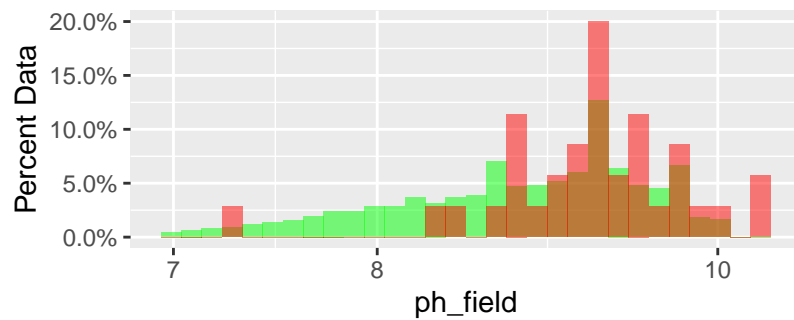
OH\_USGS



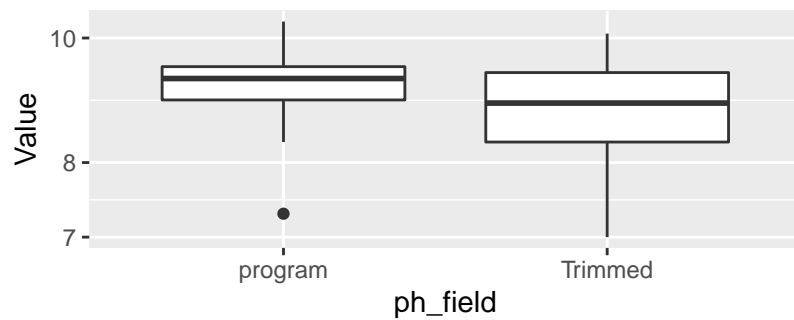
OH\_USGS



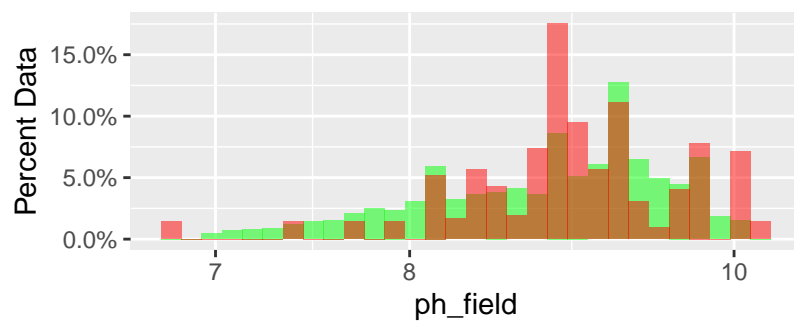
SD\_USGS



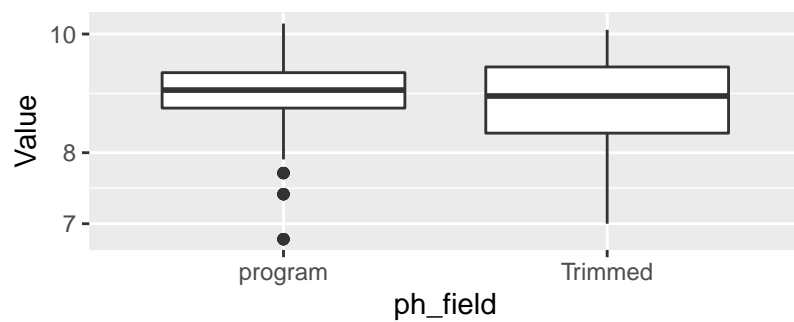
SD\_USGS



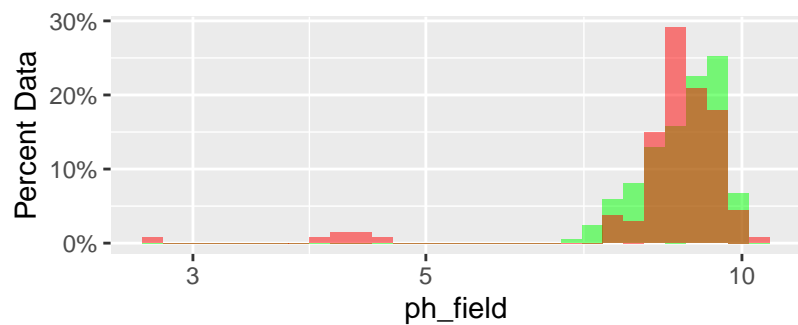
IA\_USGS



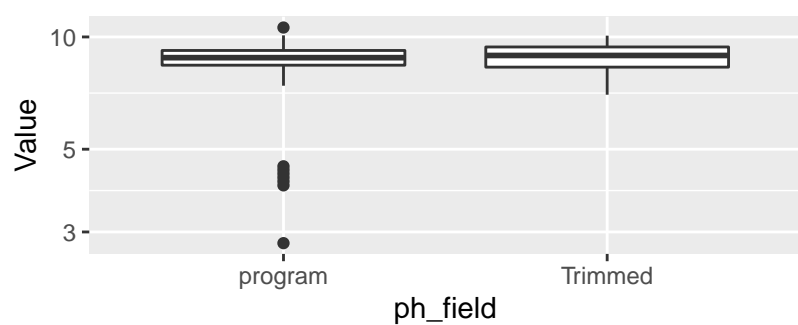
IA\_USGS



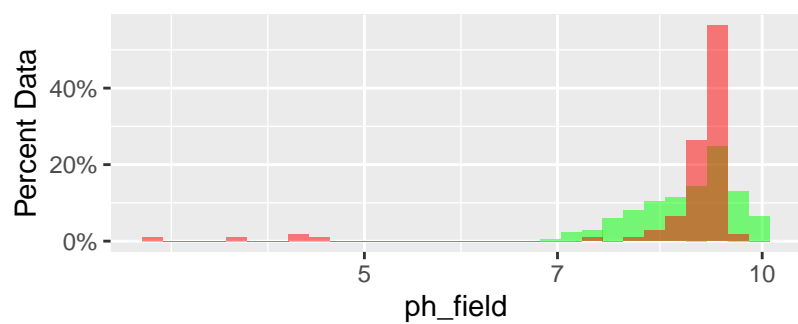
IL\_USGS



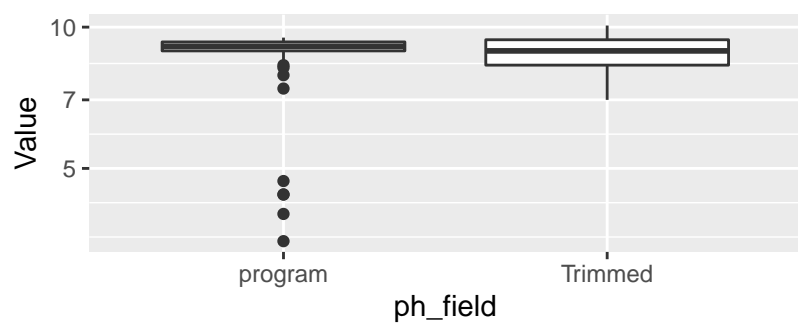
IL\_USGS



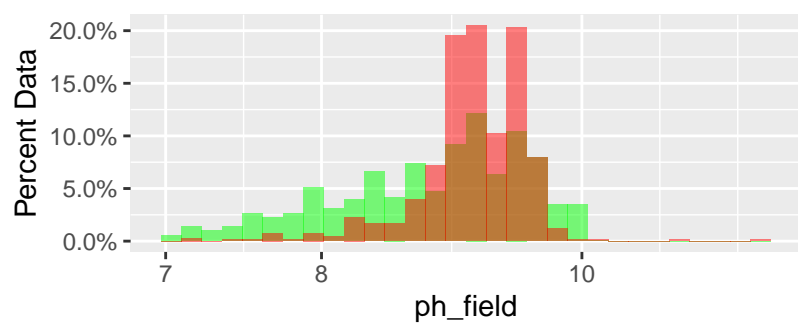
KS\_USGS



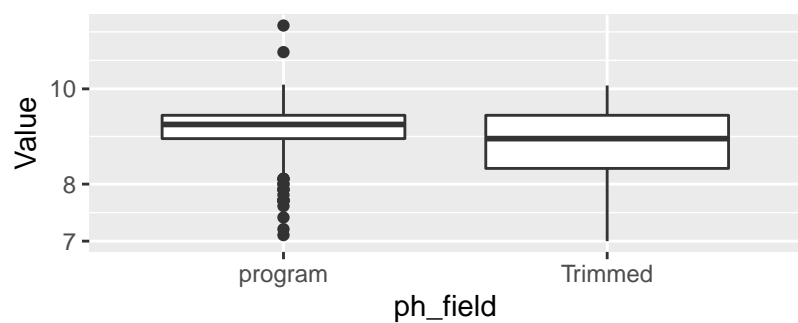
KS\_USGS



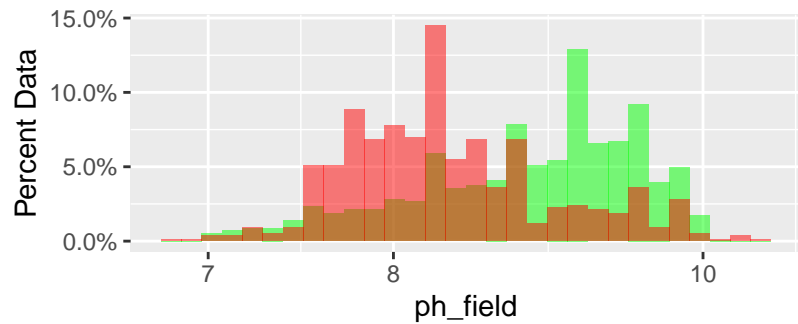
OK\_USGS



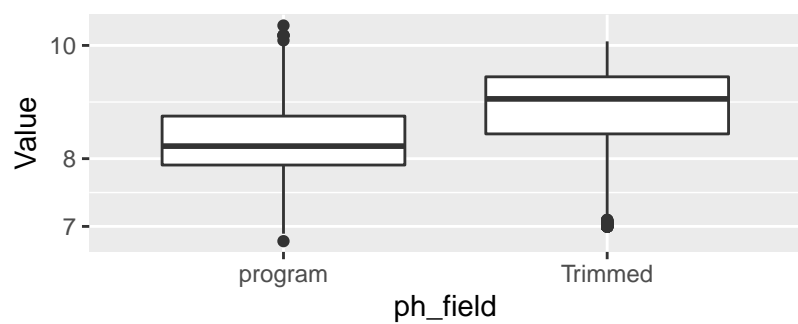
OK\_USGS



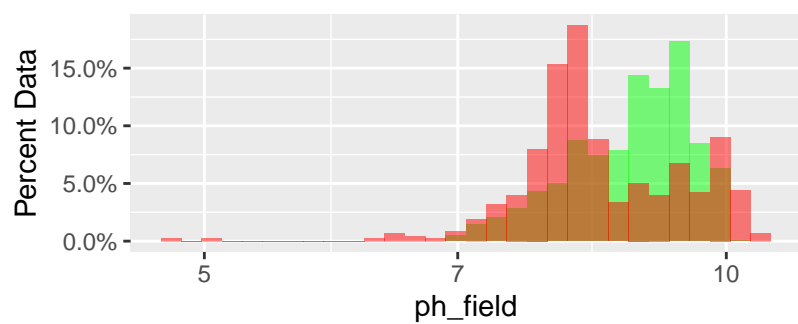
NC\_USGS



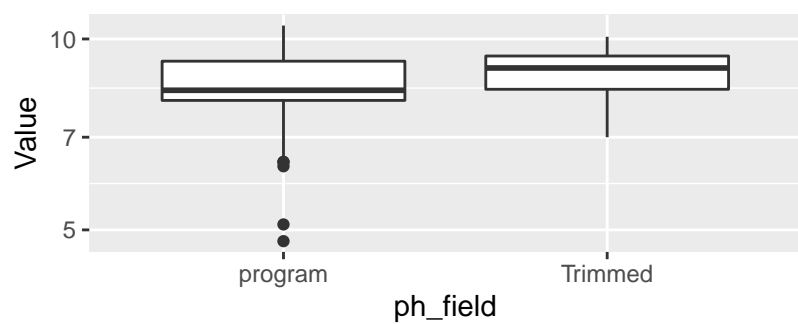
NC\_USGS



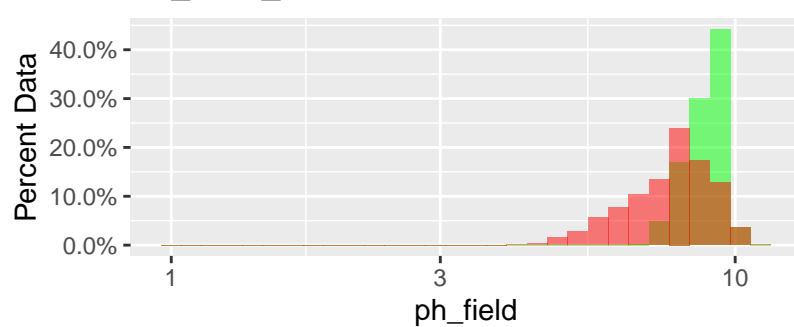
GA\_USGS



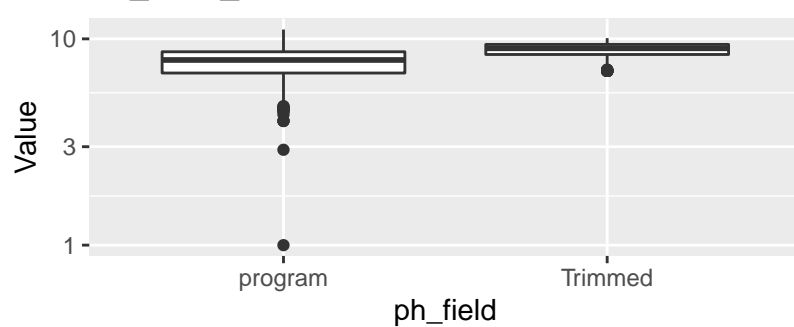
GA\_USGS



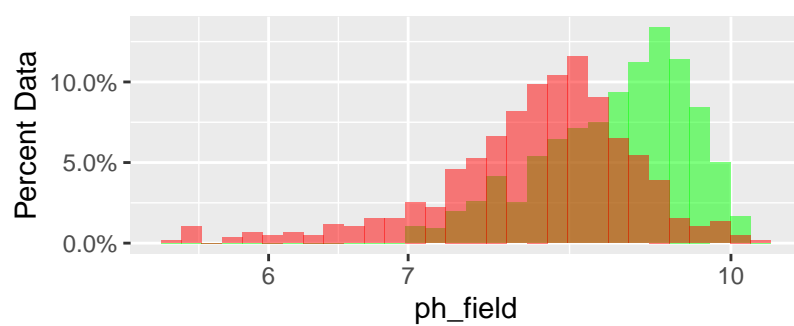
FL\_DEP\_FWMP



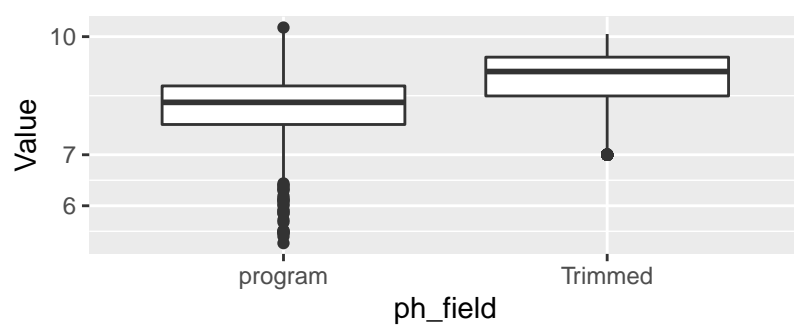
FL\_DEP\_FWMP



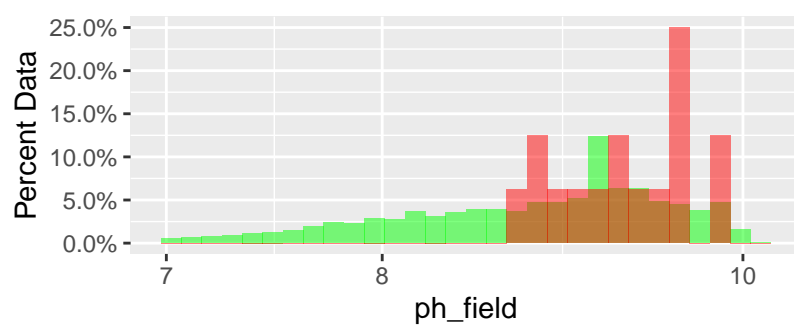
FL\_Seminole



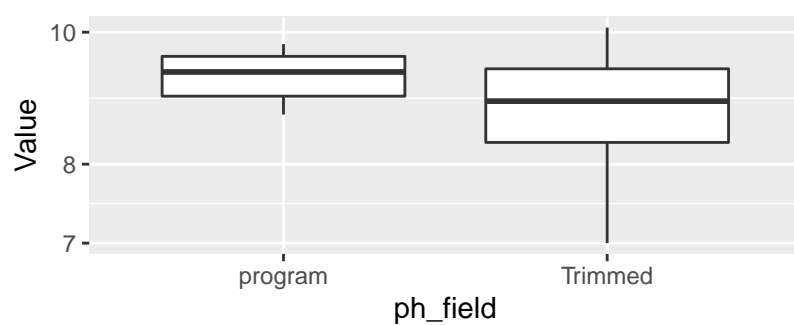
FL\_Seminole



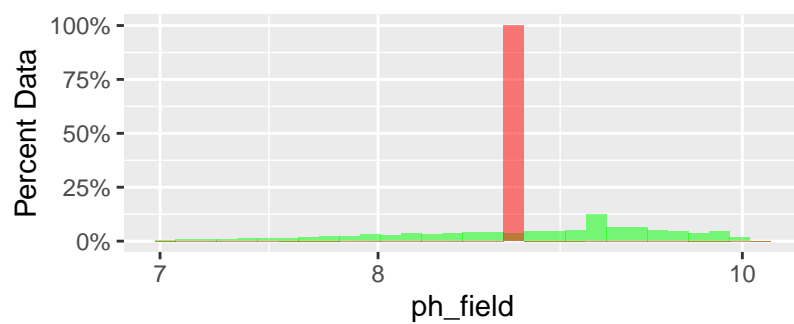
KY\_USGS



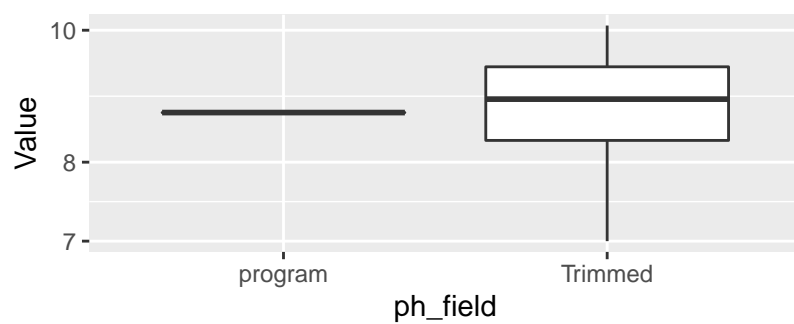
KY\_USGS



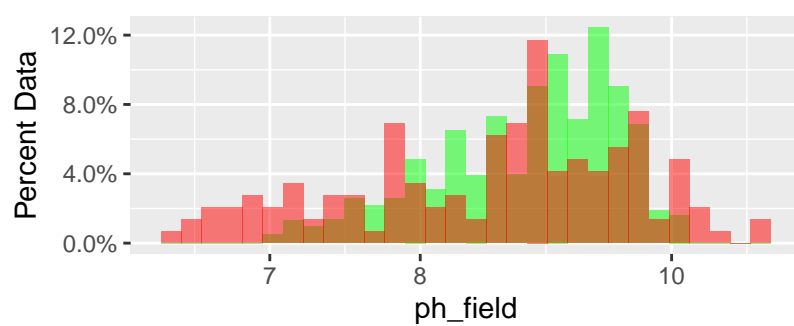
TN\_USGS



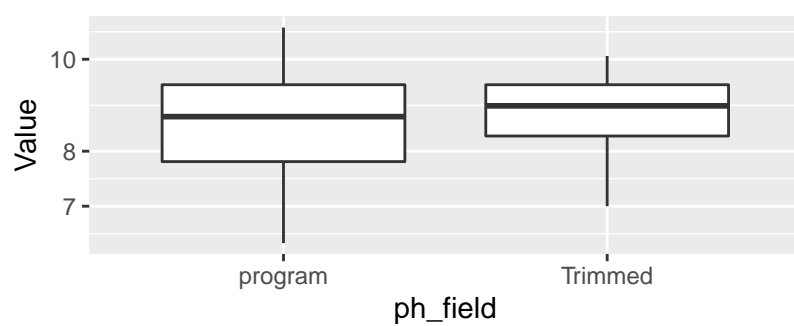
TN\_USGS



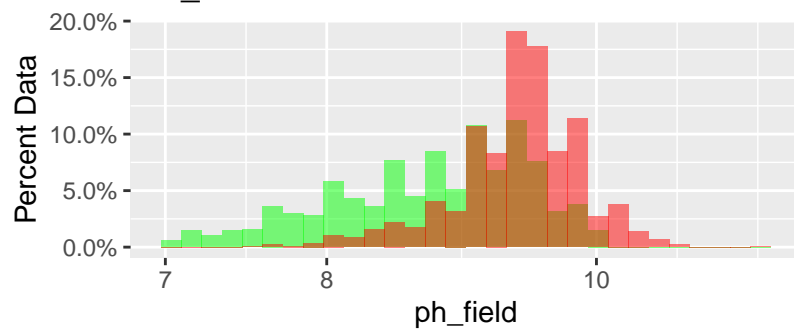
LA\_USGS



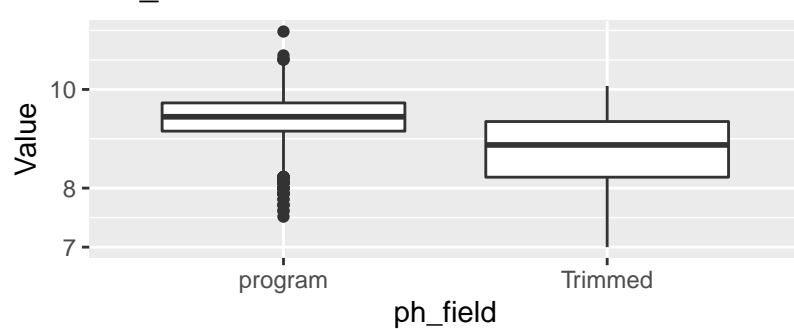
LA\_USGS



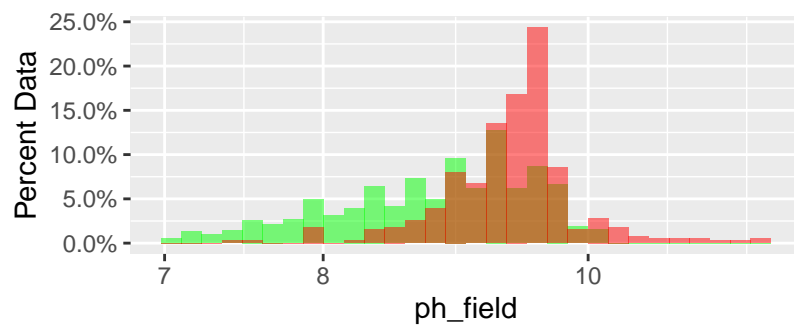
ND\_USGS



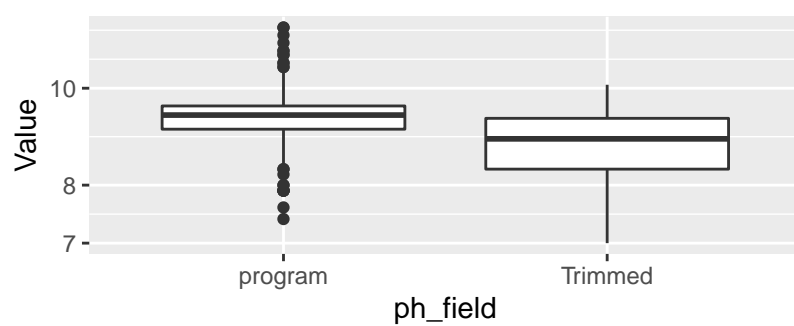
ND\_USGS



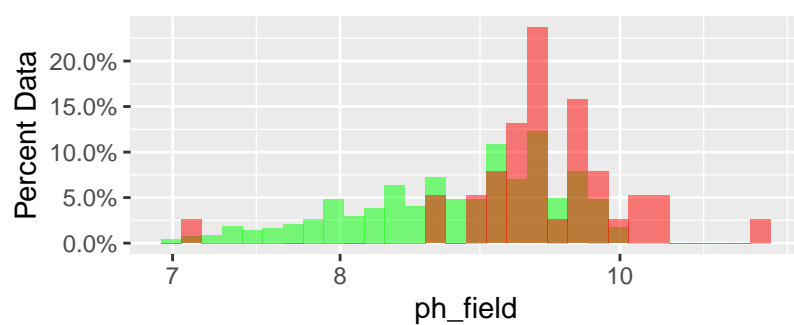
MT\_USGS



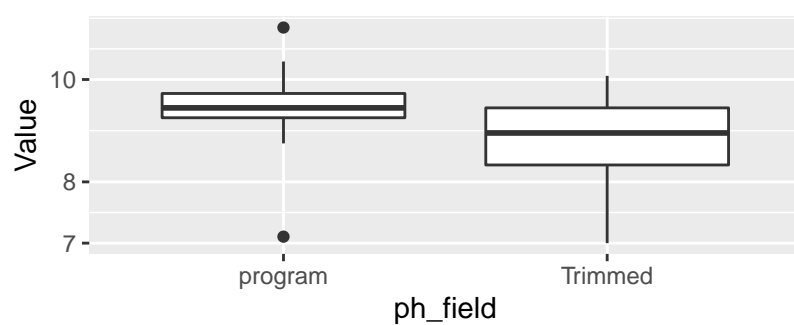
MT\_USGS



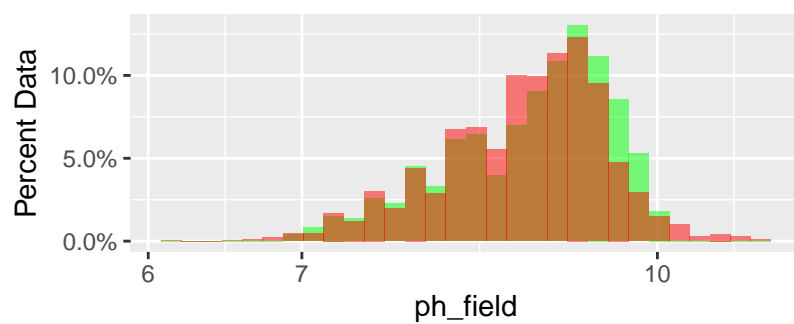
WY\_USGS



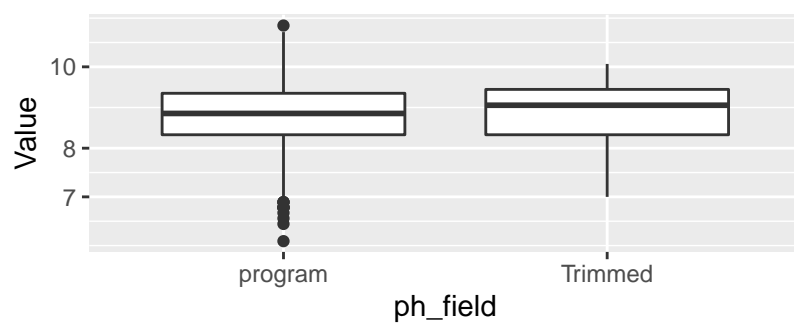
WY\_USGS



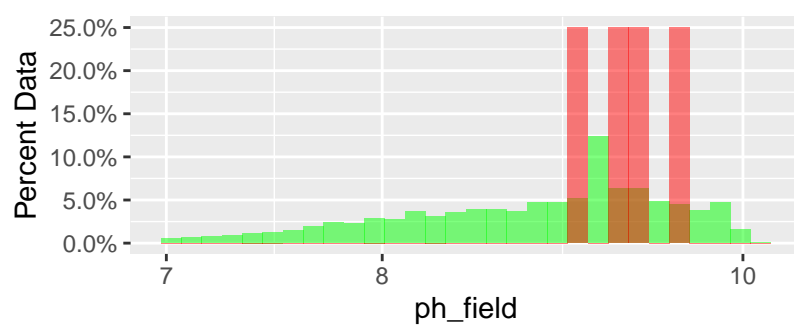
CO\_USGS



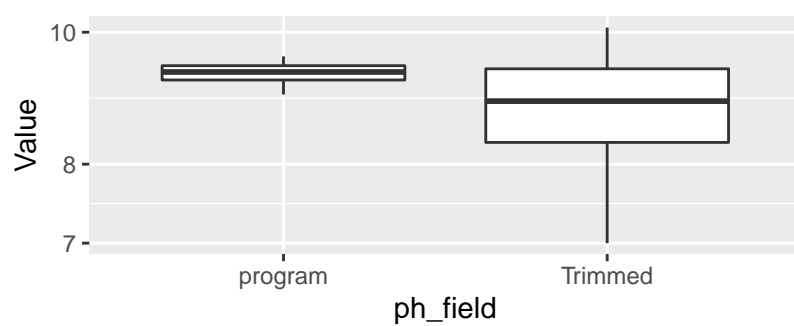
CO\_USGS



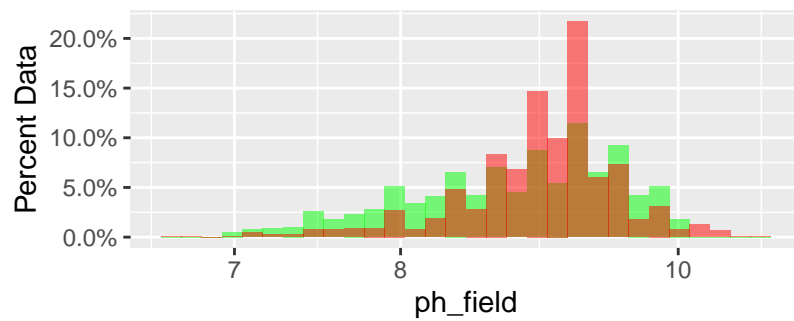
NE\_USGS



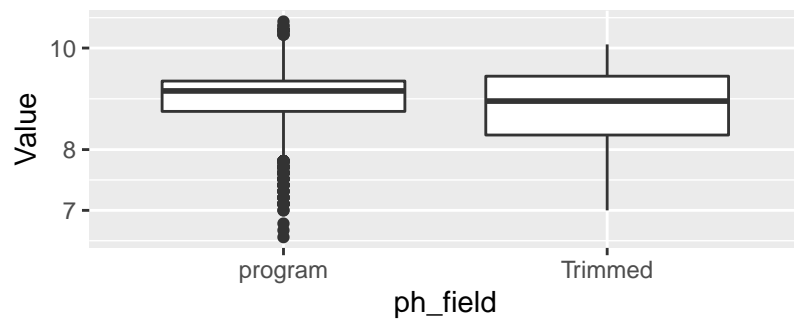
NE\_USGS



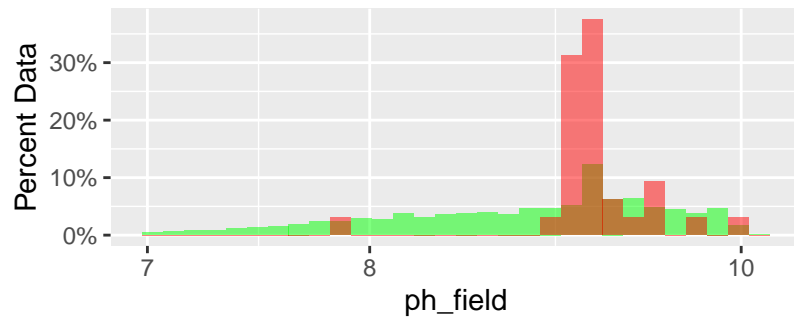
TX\_USGS



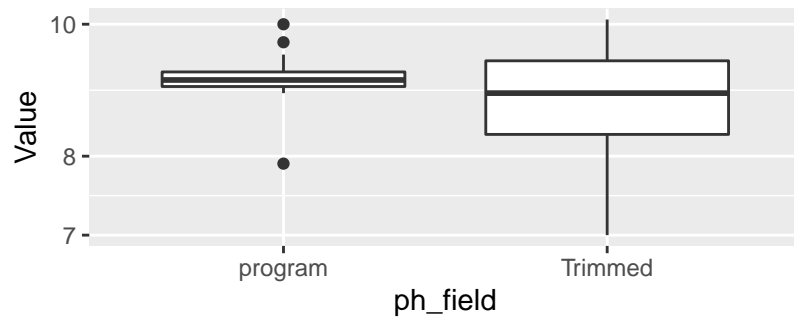
TX\_USGS



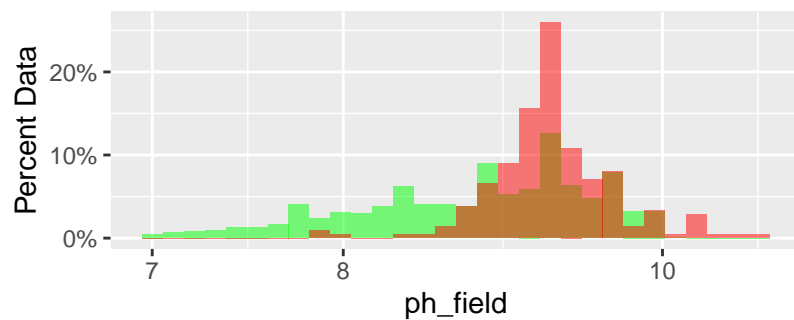
NM\_USGS



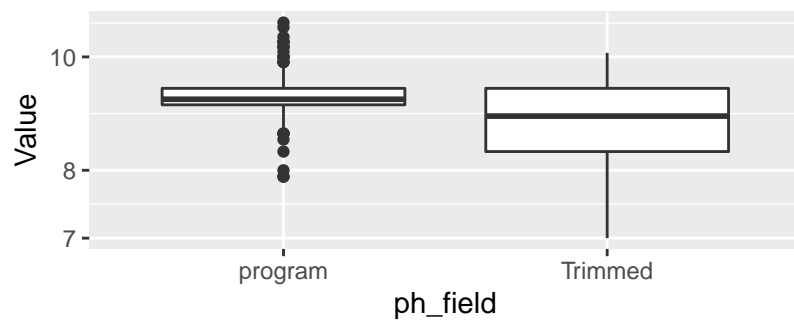
NM\_USGS



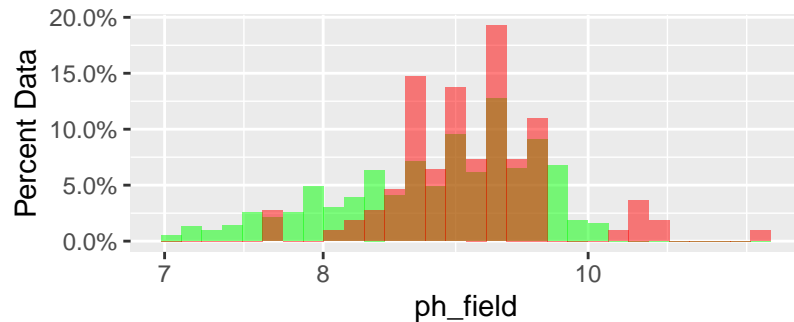
UT\_USGS



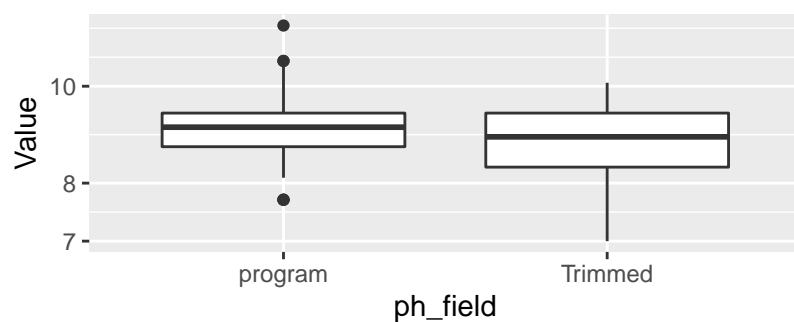
UT\_USGS



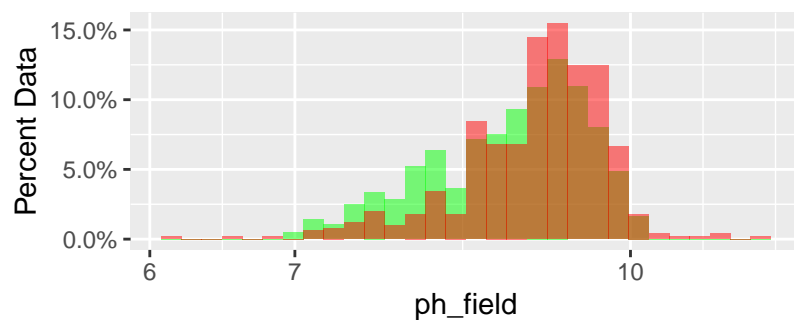
NV\_USGS



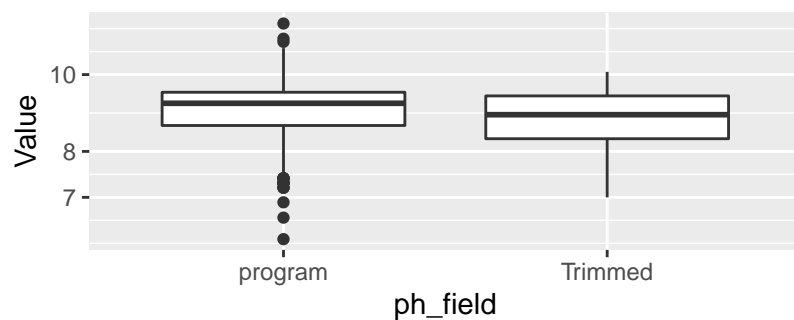
NV\_USGS



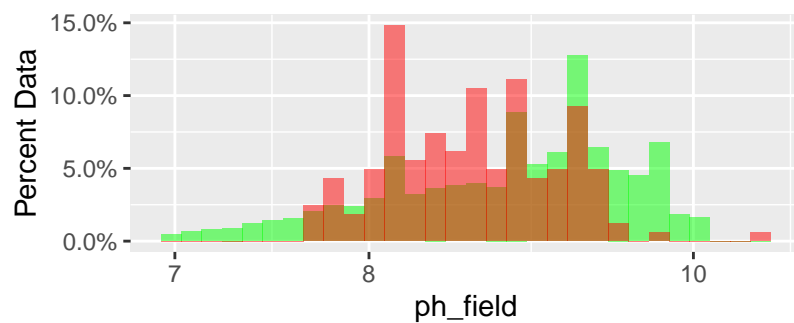
CA\_USGS



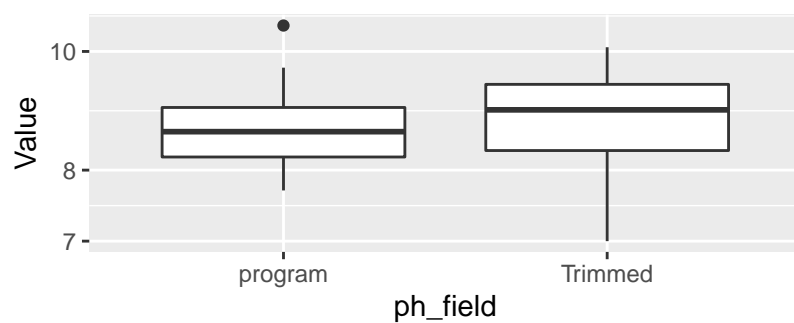
CA\_USGS



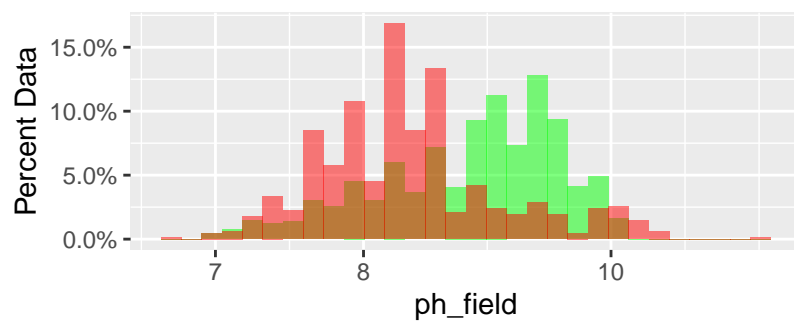
ID\_USGS



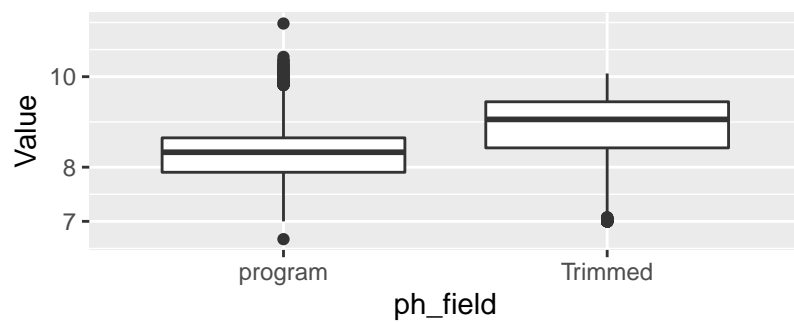
ID\_USGS



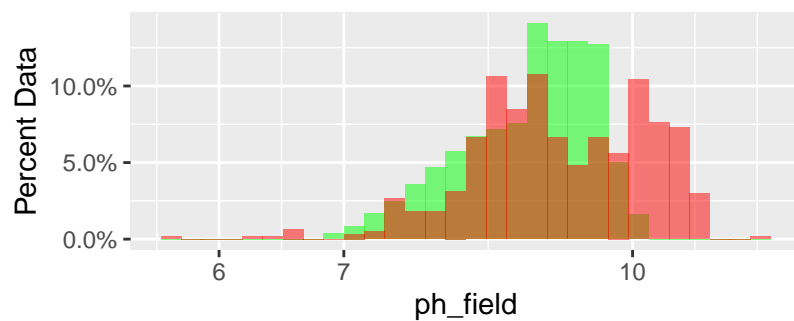
WA\_USGS



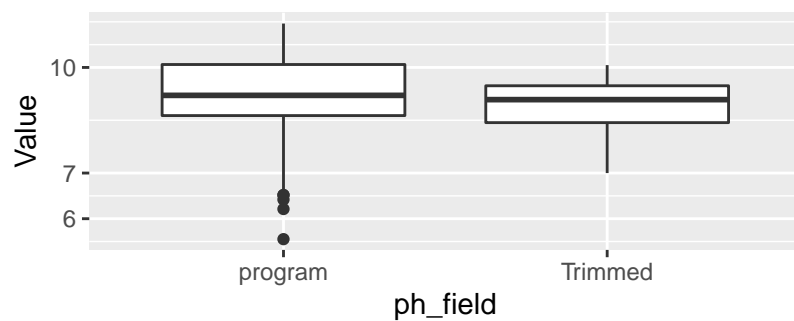
WA\_USGS



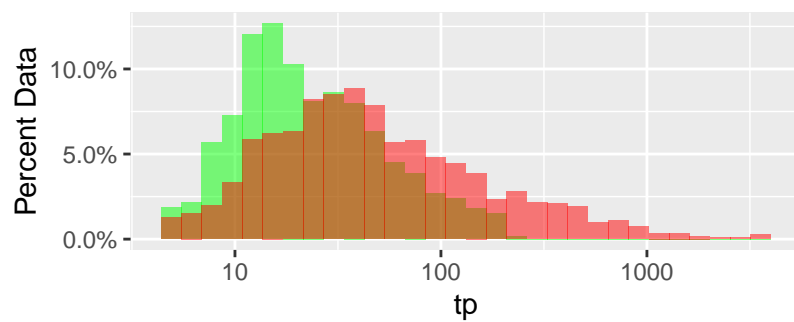
OR\_USGS



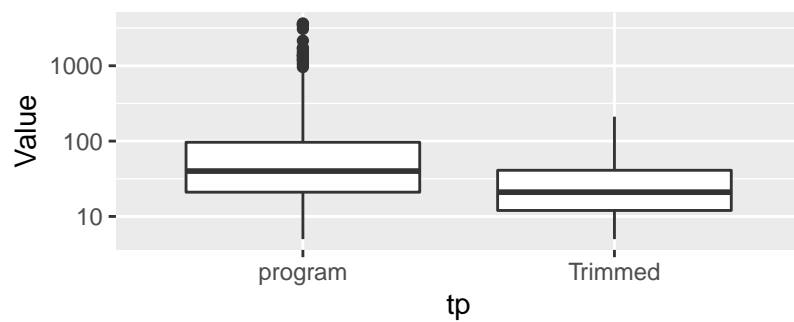
OR\_USGS



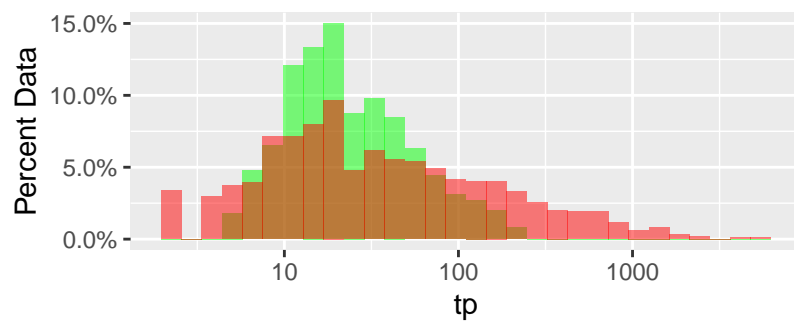
EPA\_NLA2012



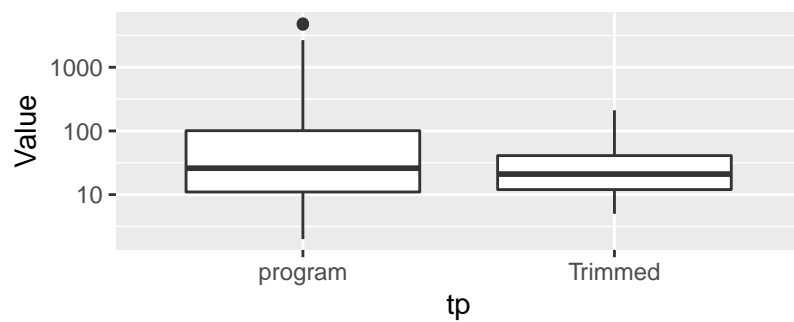
EPA\_NLA2012



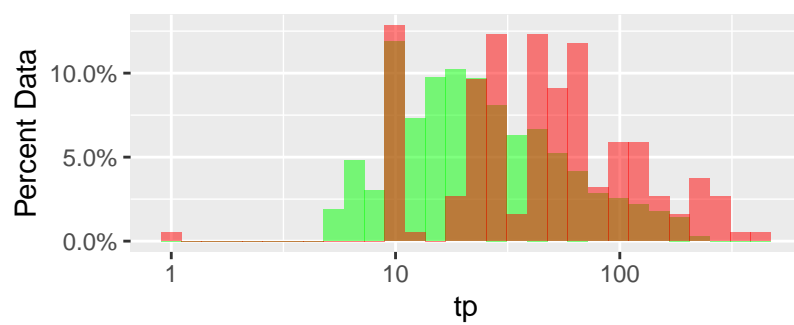
EPA\_NLA2007



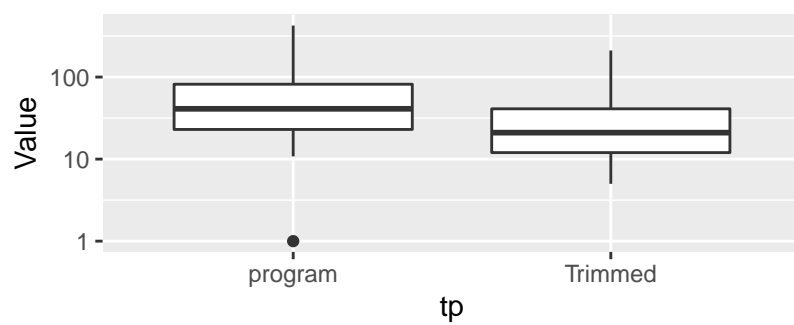
EPA\_NLA2007



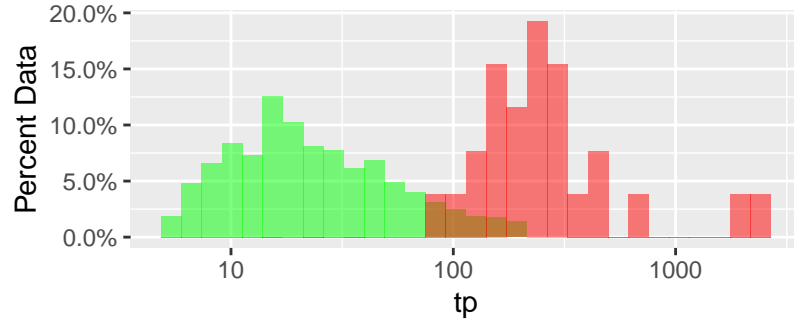
OH\_USGS



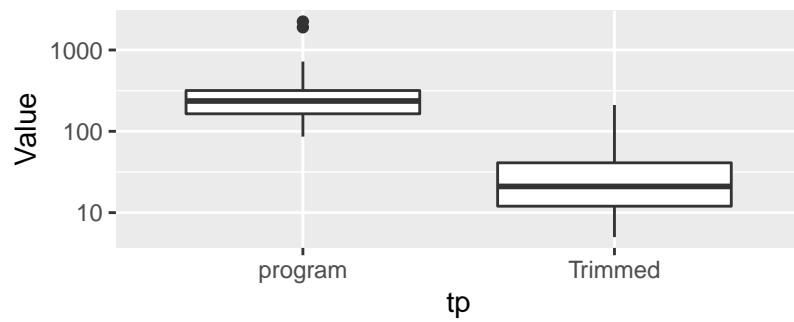
OH\_USGS



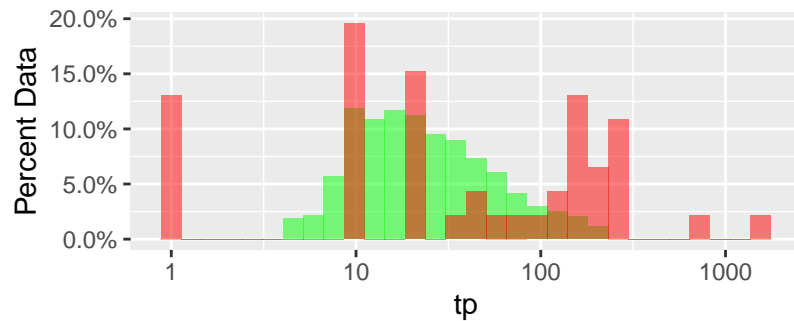
SD\_USGS



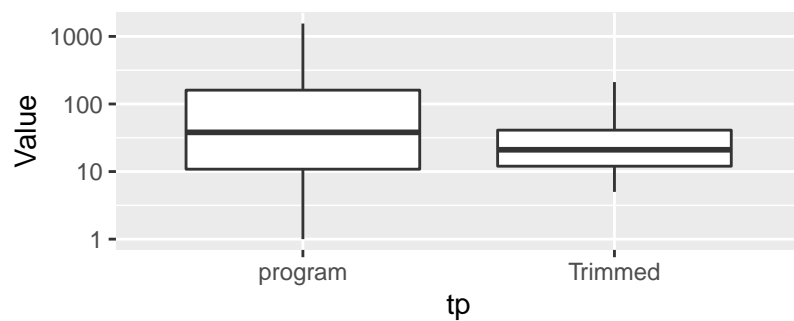
SD\_USGS



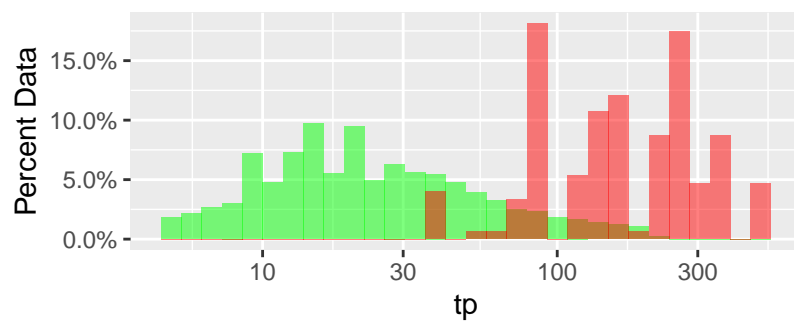
IL\_USGS



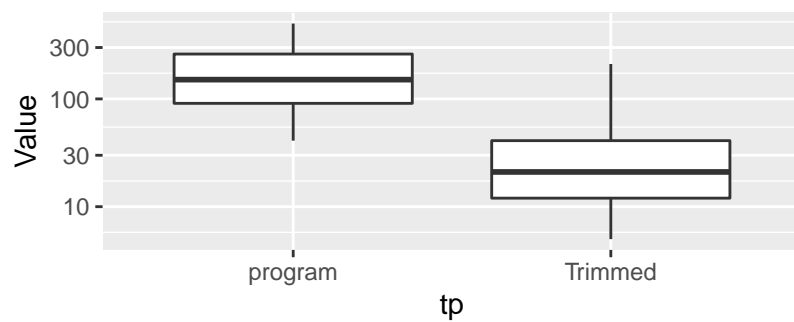
IL\_USGS



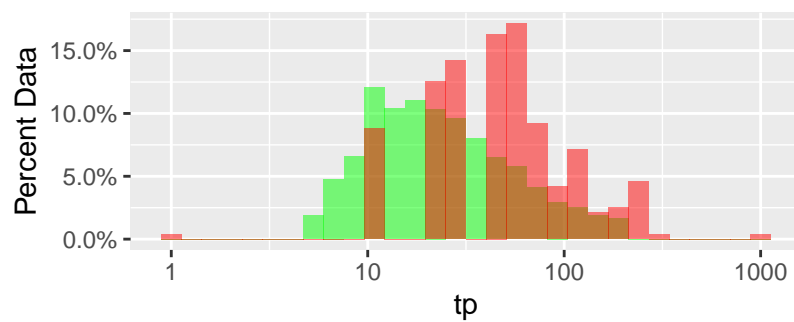
IA\_USGS



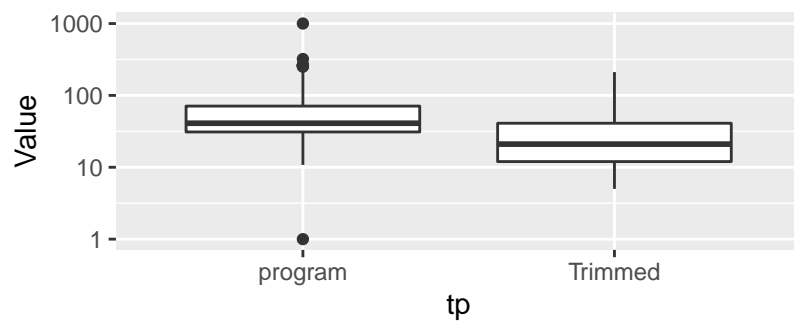
IA\_USGS



KS\_USGS

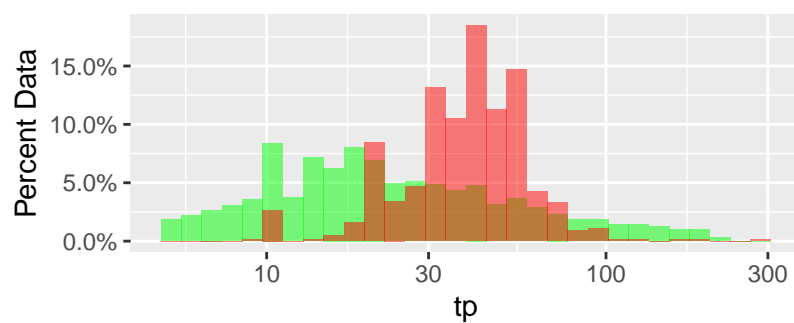


KS\_USGS

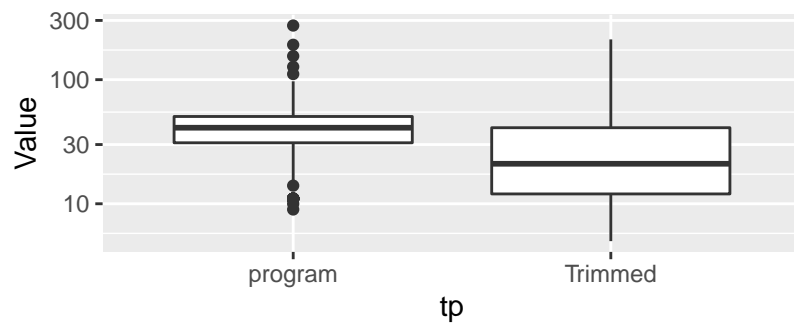




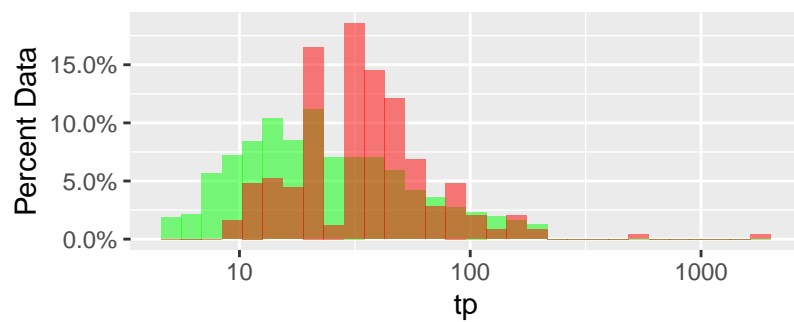
NC\_USGS



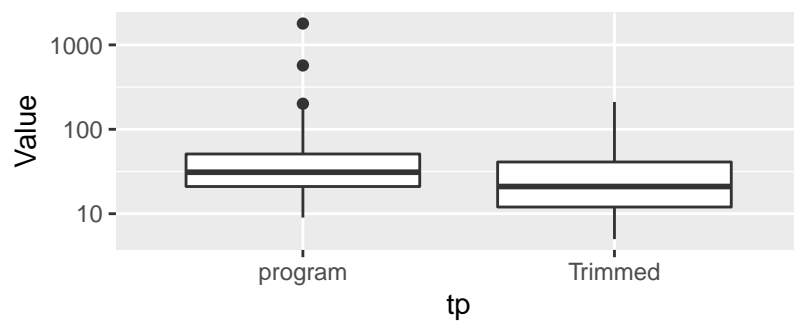
NC\_USGS



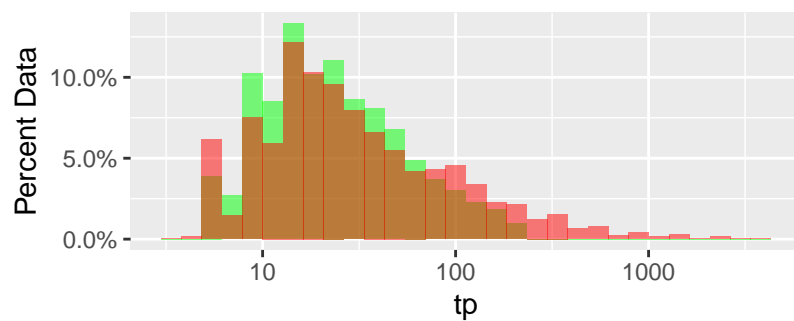
GA\_USGS



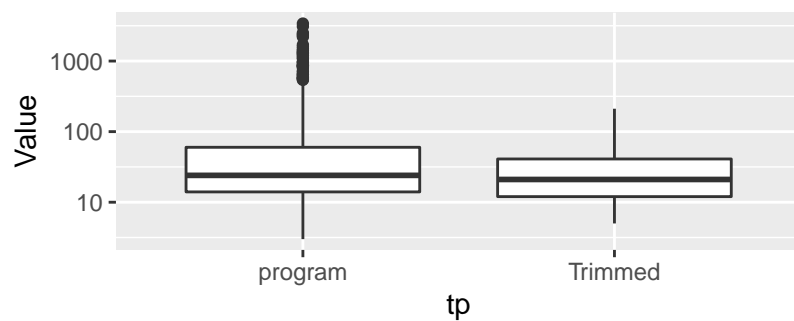
GA\_USGS



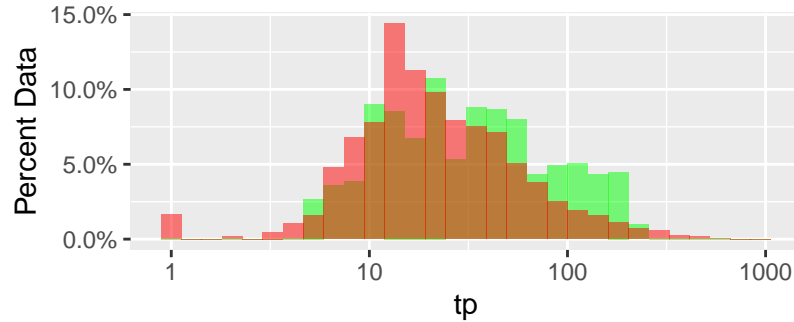
FL\_DEP\_FWMP



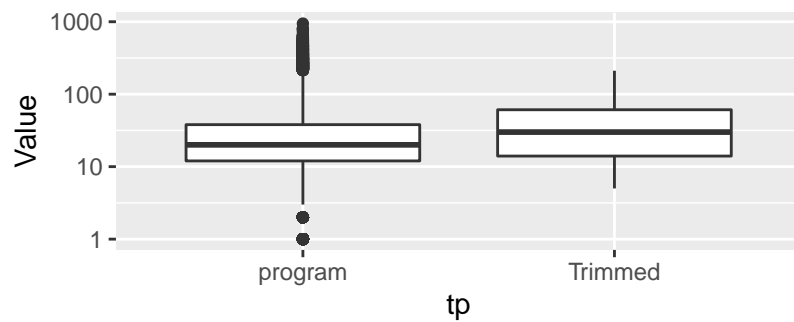
FL\_DEP\_FWMP



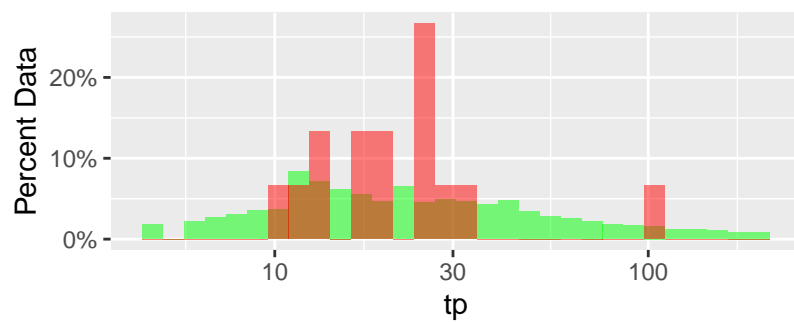
FL\_LAKEWATCH



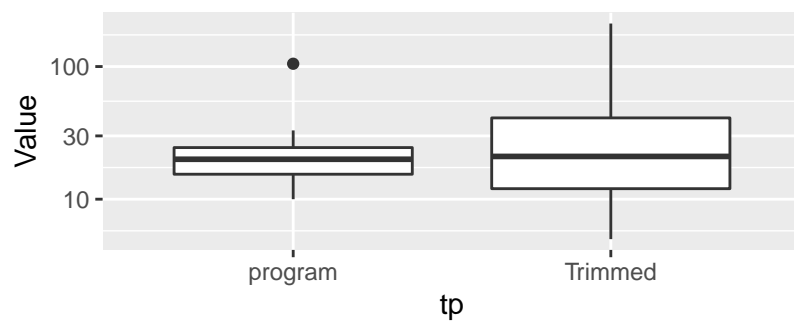
FL\_LAKEWATCH



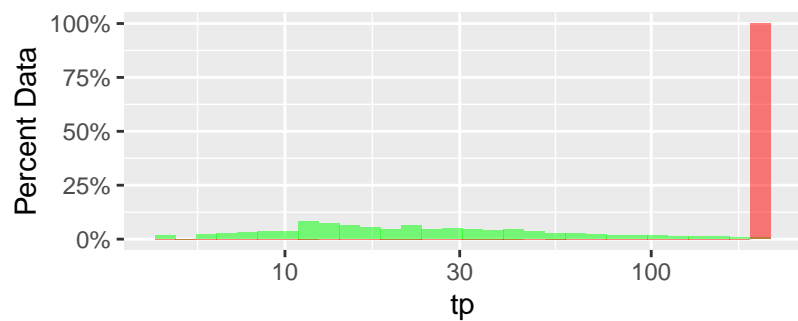
KY\_USGS



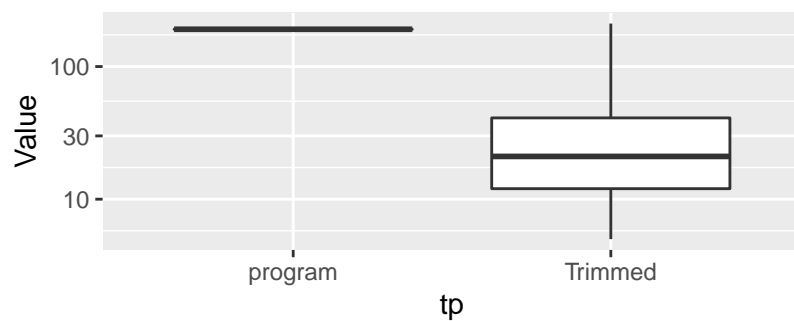
KY\_USGS



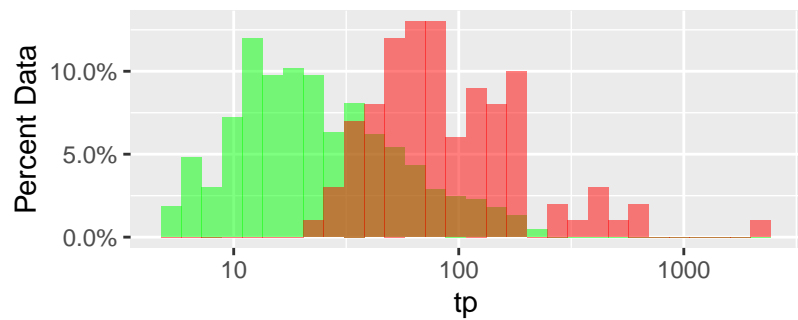
TN\_USGS



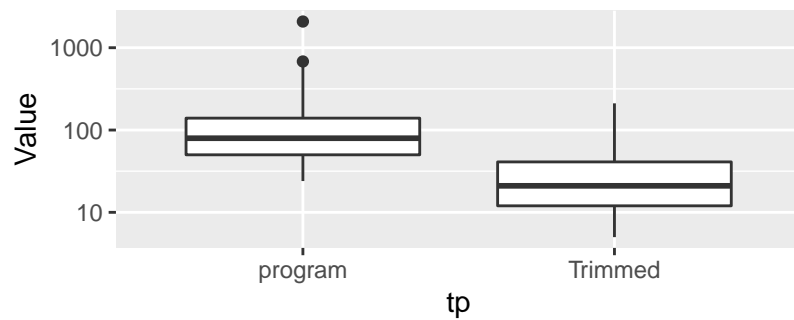
TN\_USGS



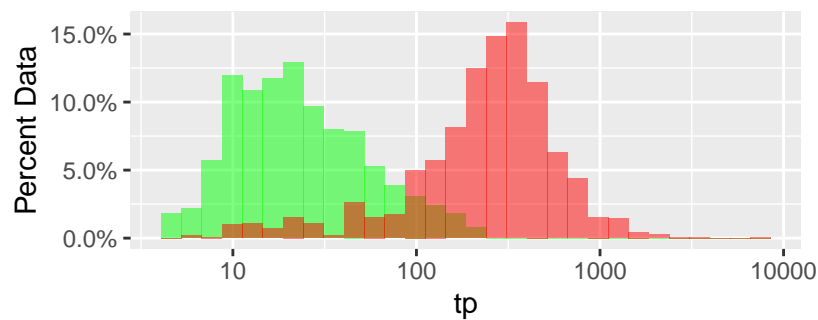
LA\_USGS



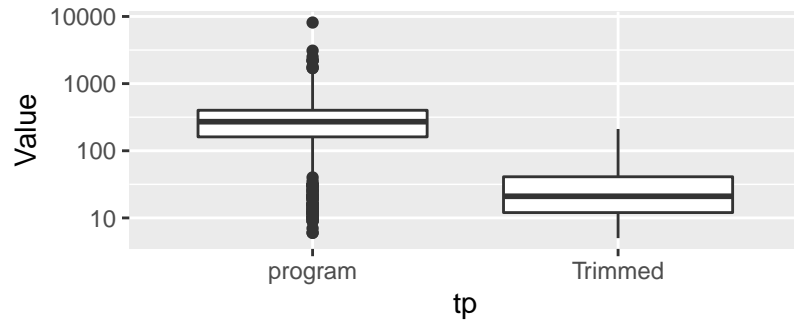
LA\_USGS



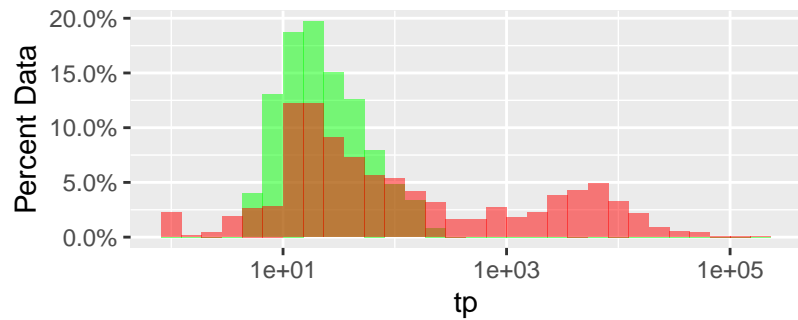
ND\_USGS



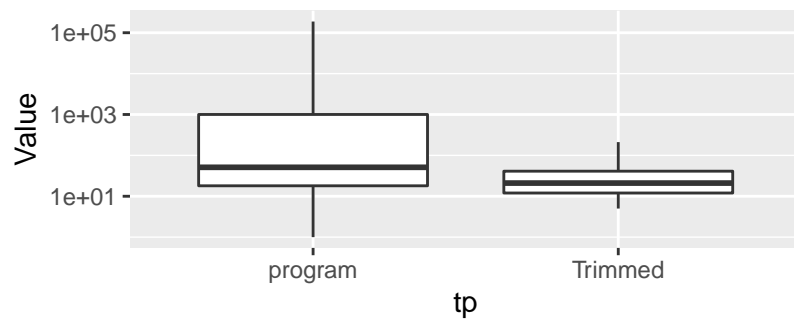
ND\_USGS



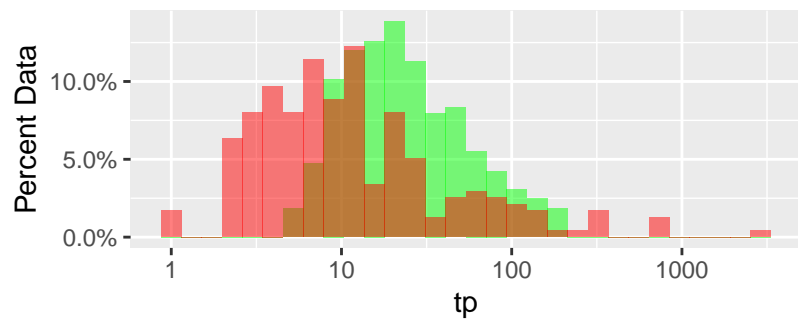
Western\_GLNC



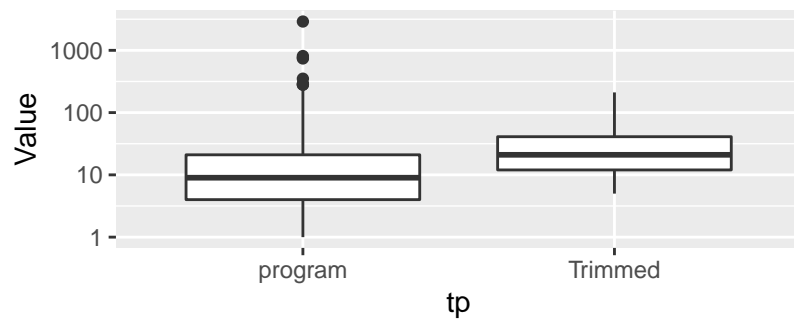
Western\_GLNC



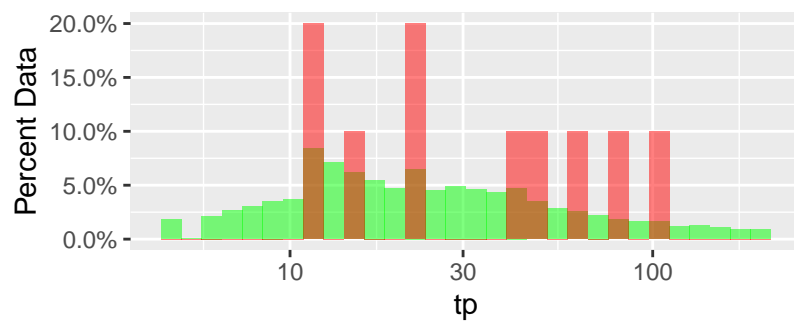
MT\_USGS



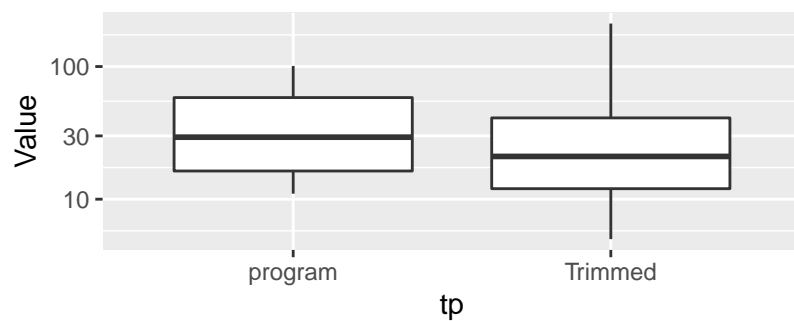
MT\_USGS



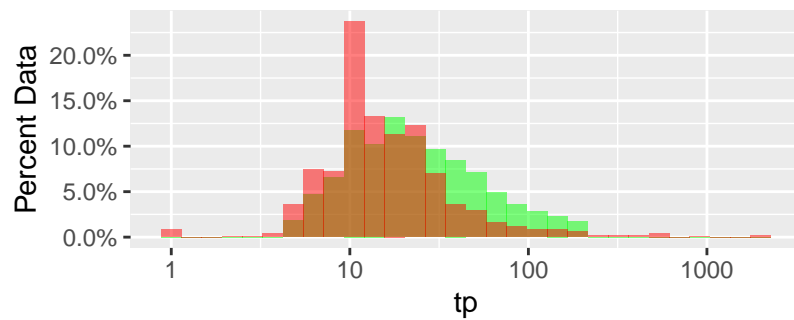
WY\_USGS



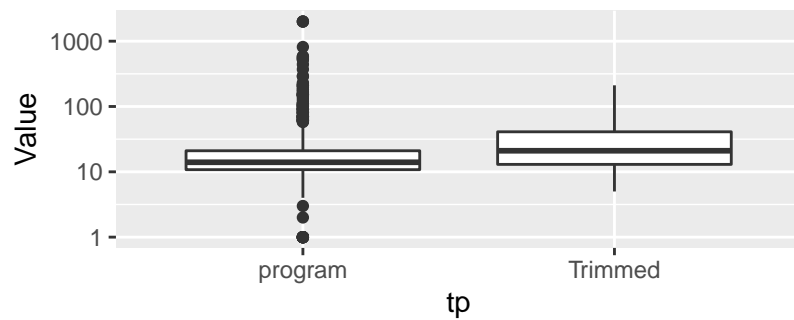
WY\_USGS



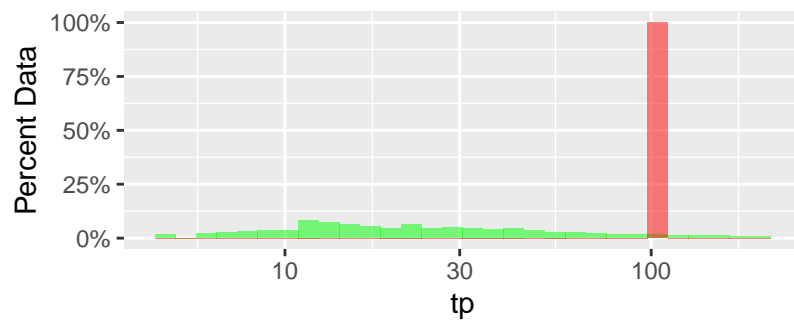
CO\_USGS



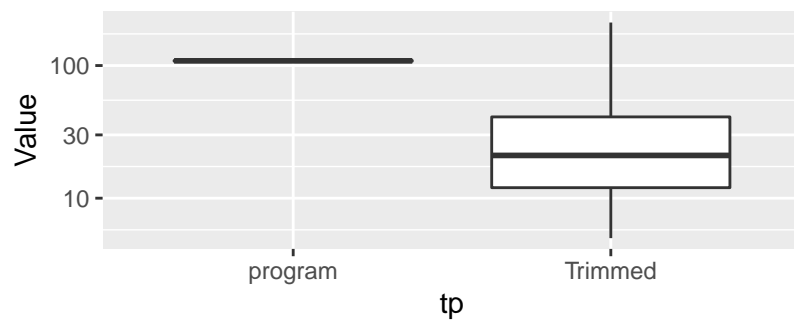
CO\_USGS



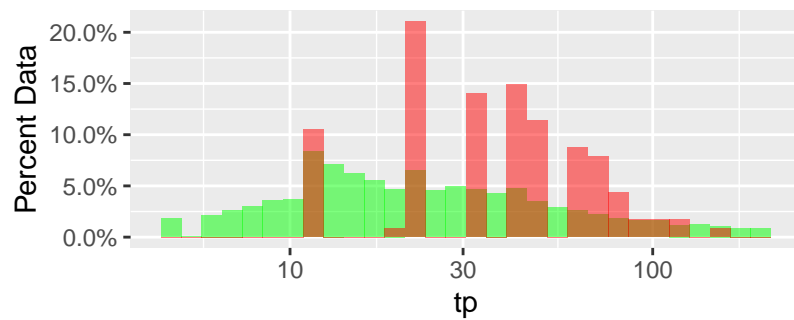
NE\_USGS



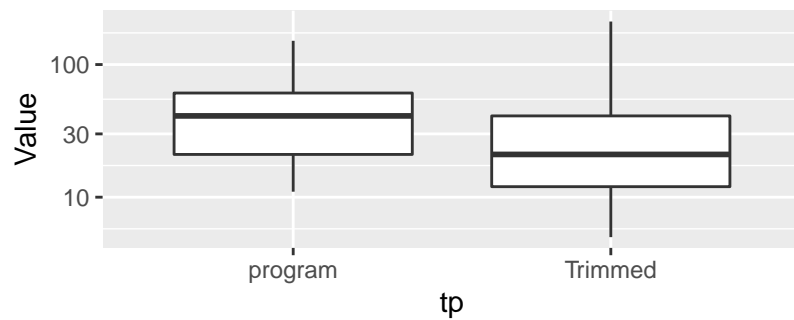
NE\_USGS



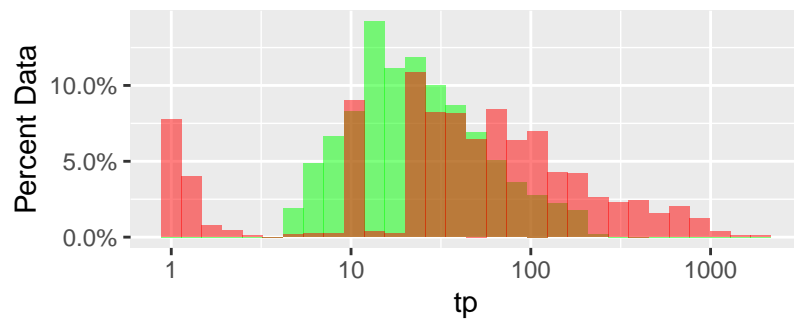
OK\_USGS



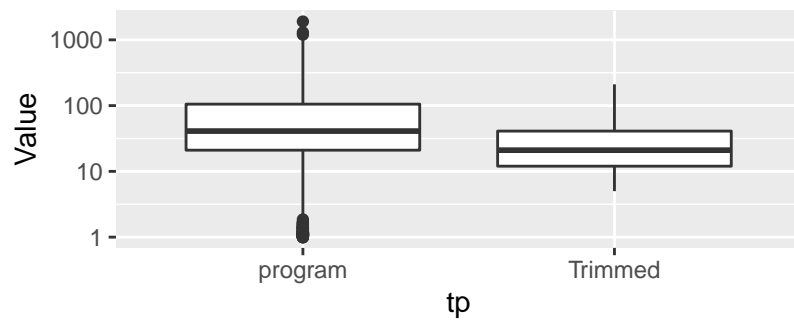
OK\_USGS



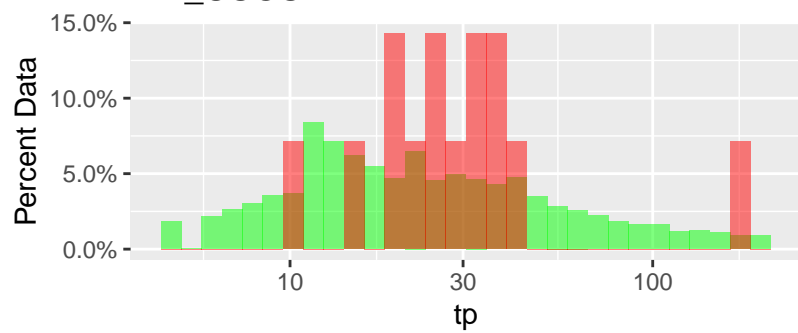
TX\_USGS



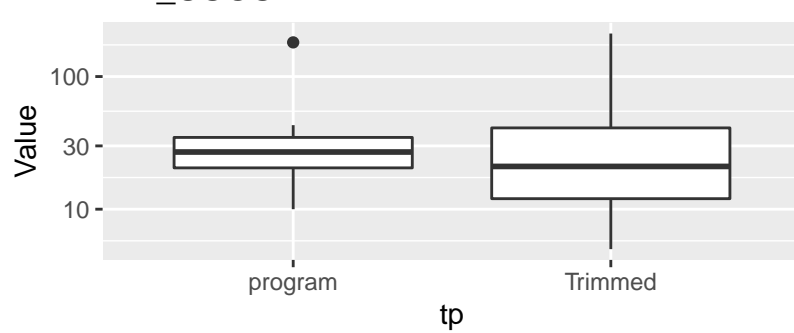
TX\_USGS



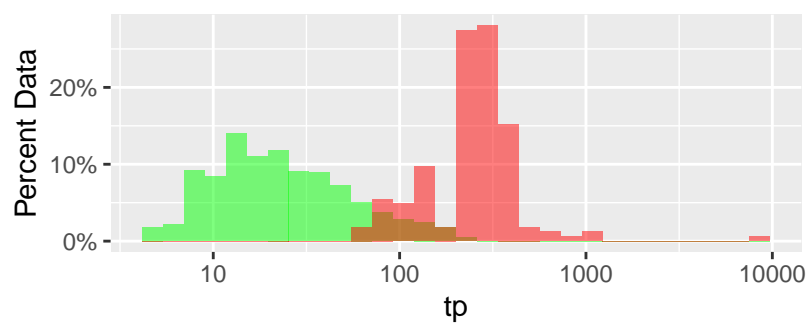
NM\_USGS



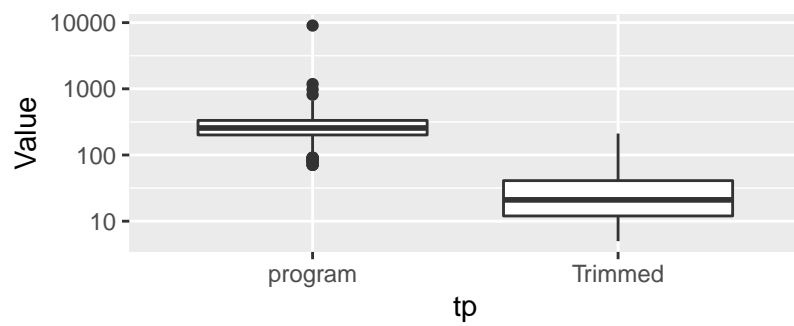
NM\_USGS



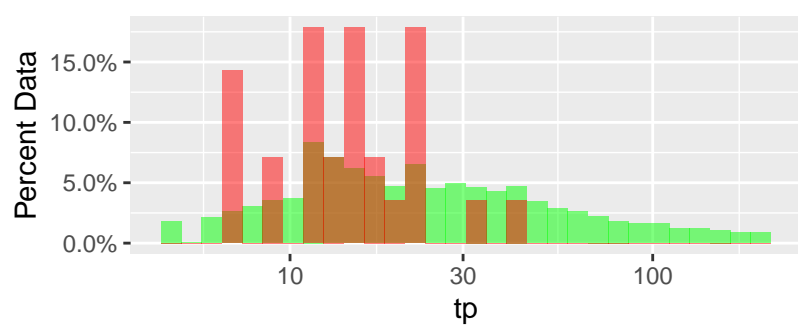
UT\_USGS



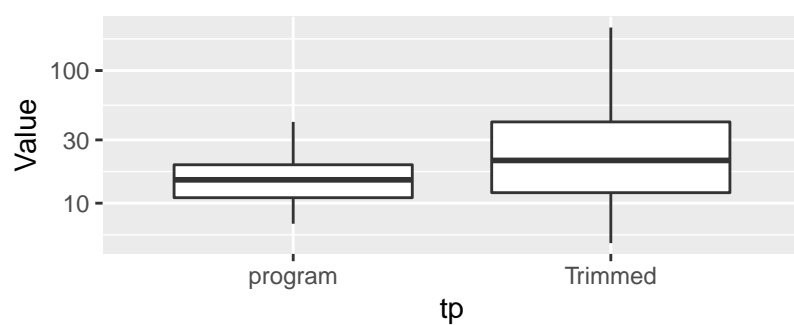
UT\_USGS



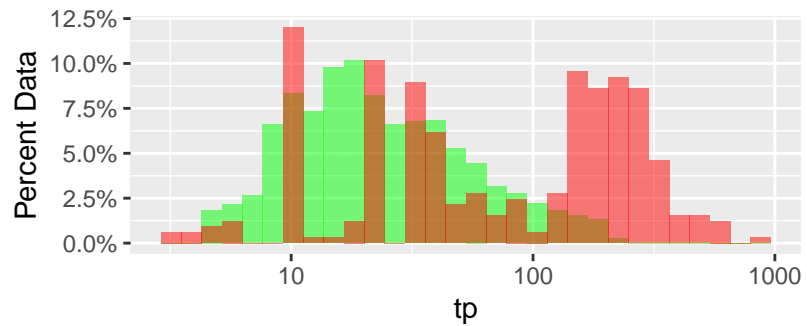
NV\_USGS



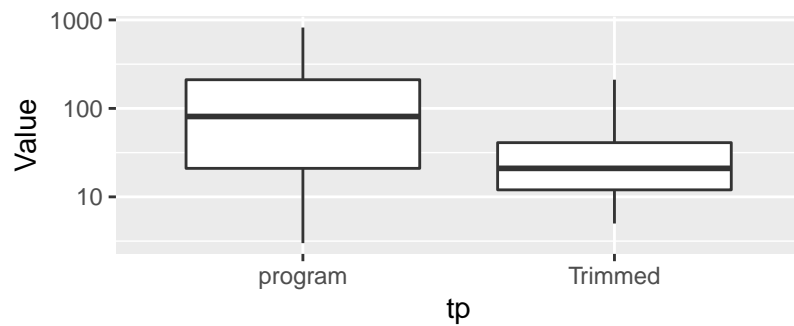
NV\_USGS



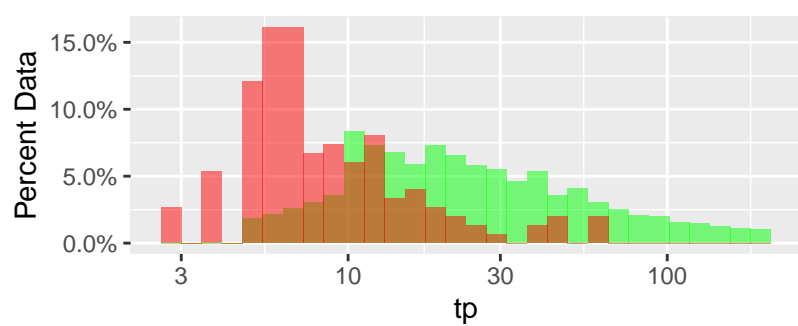
CA\_USGS



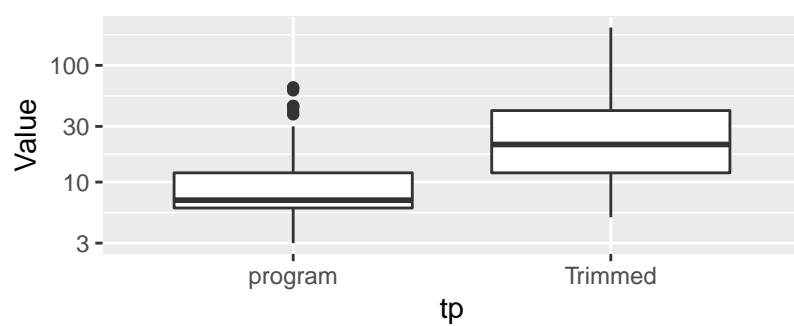
CA\_USGS



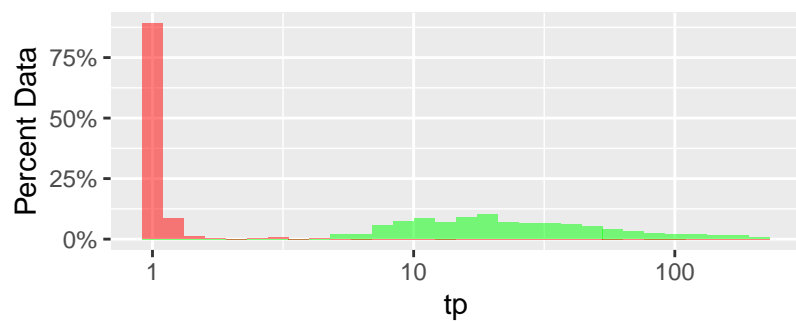
ID\_USGS



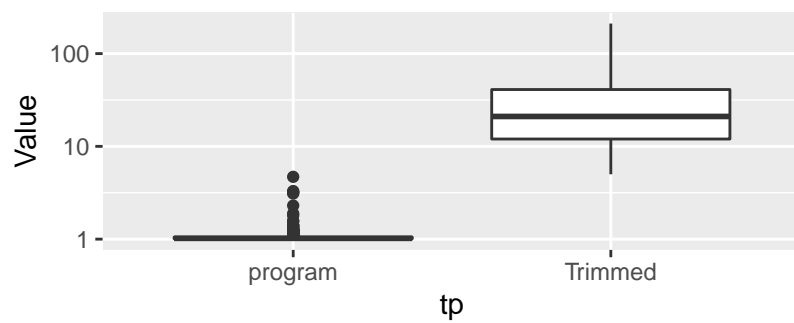
ID\_USGS



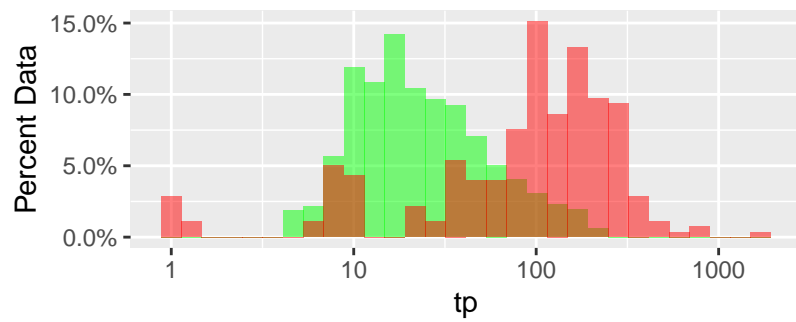
WA\_USGS



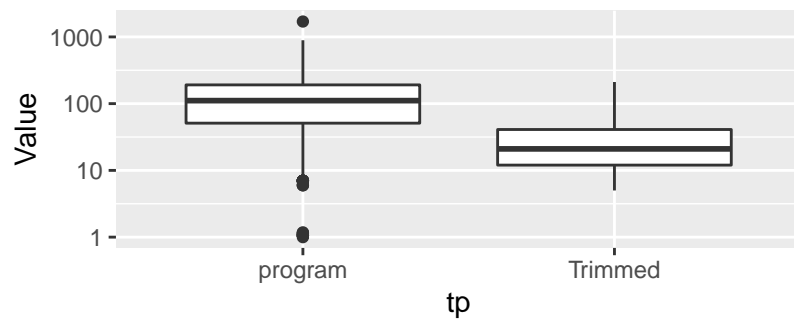
WA\_USGS



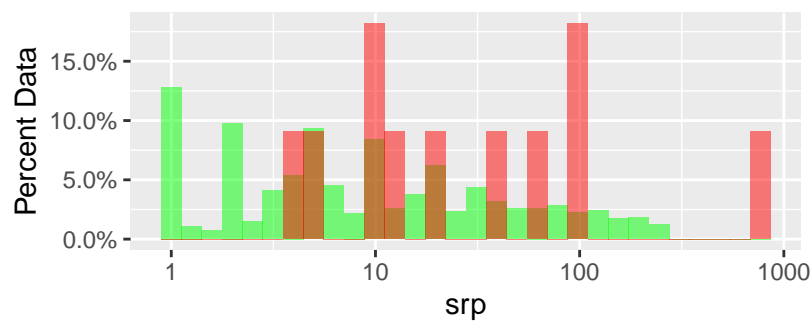
OR\_USGS



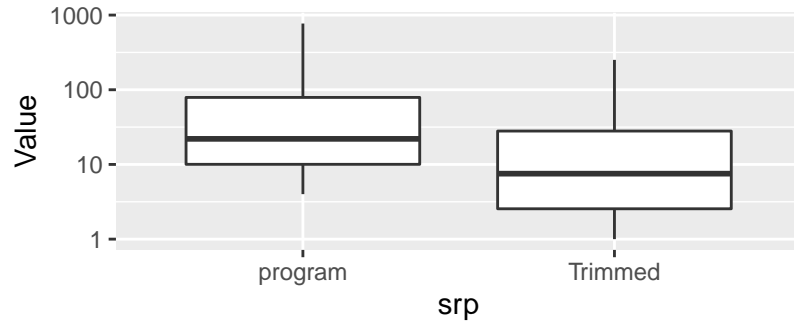
OR\_USGS



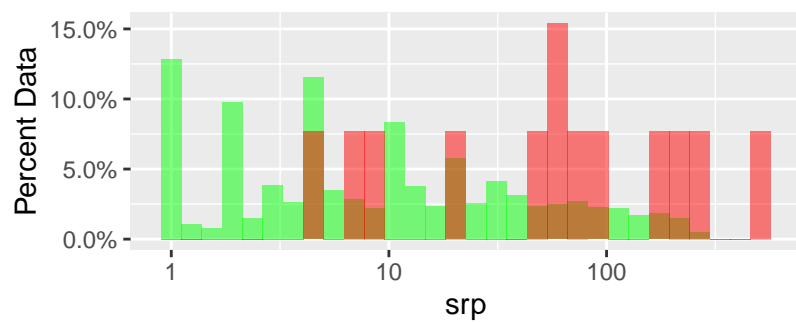
IL\_USGS



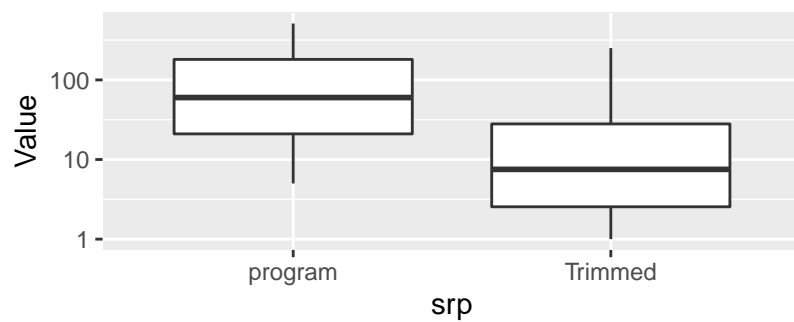
IL\_USGS



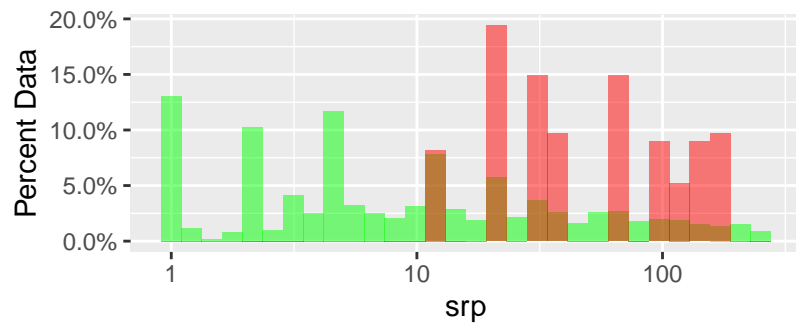
SD\_USGS



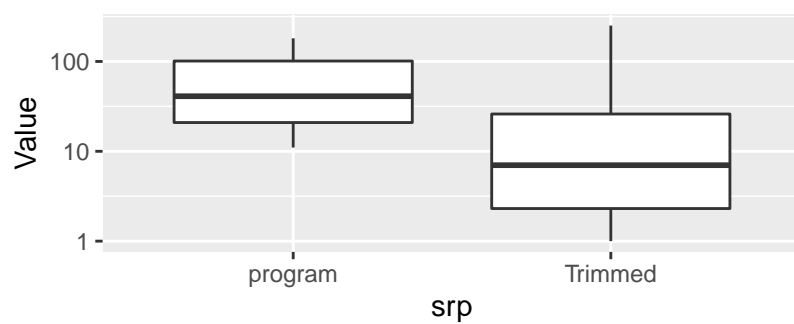
SD\_USGS



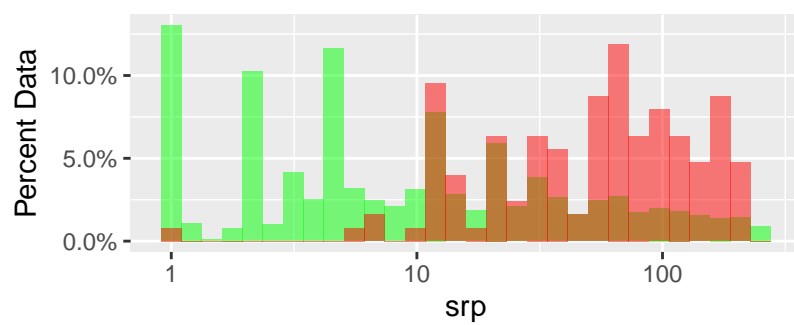
IA\_USGS



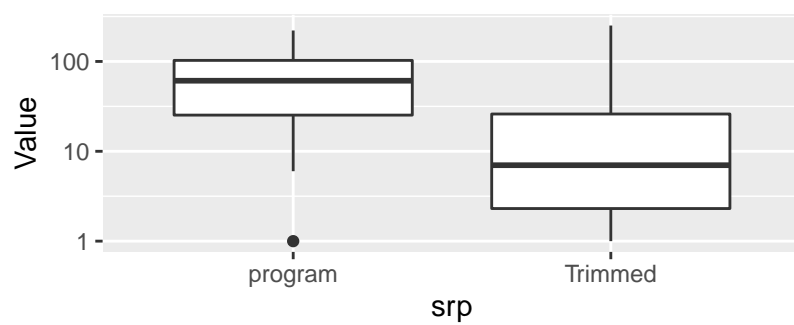
IA\_USGS



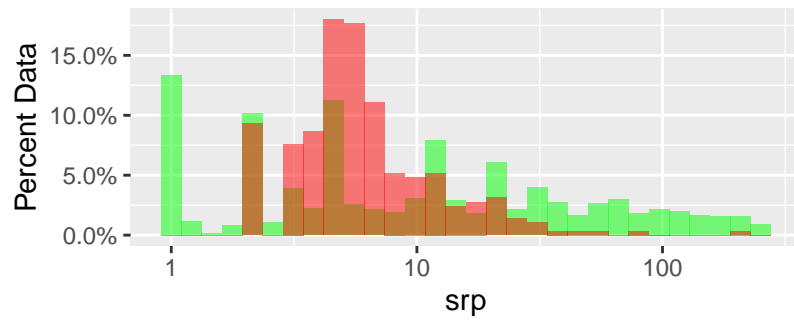
KS\_USGS



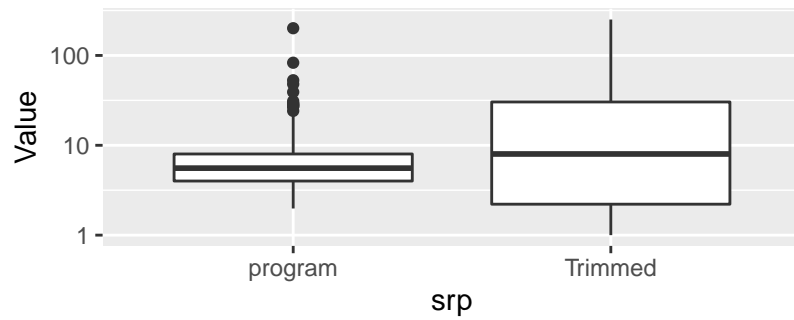
KS\_USGS



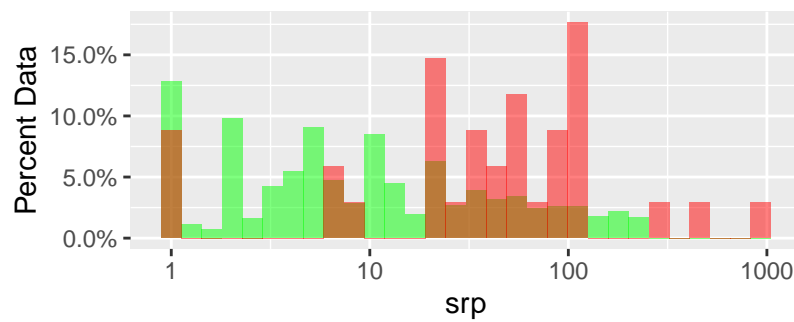
NC\_USGS



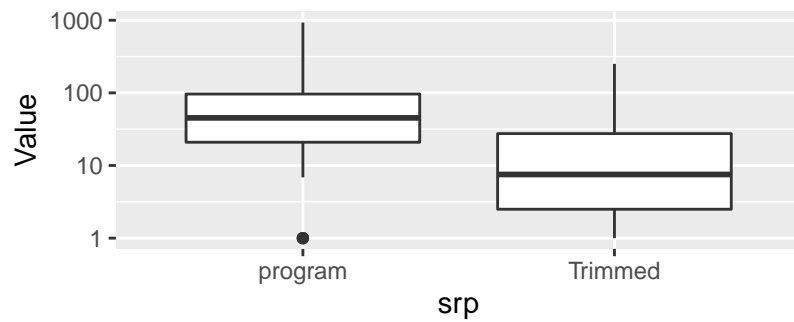
NC\_USGS



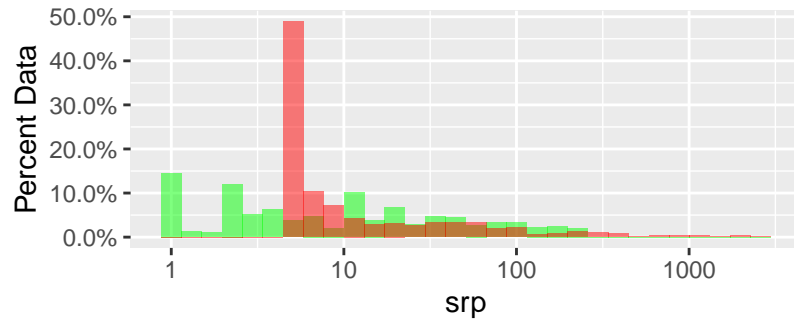
GA\_USGS



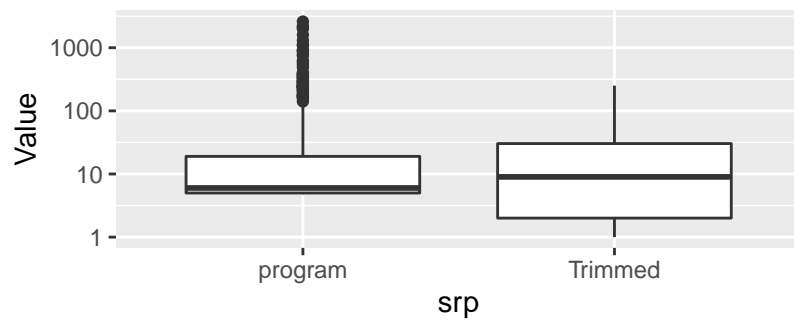
GA\_USGS



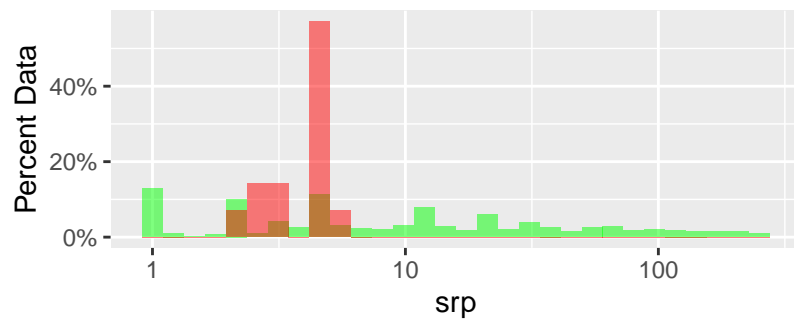
FL\_DEP\_FWMP



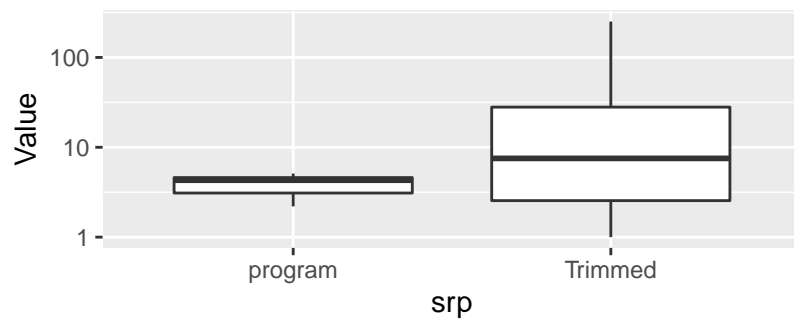
FL\_DEP\_FWMP



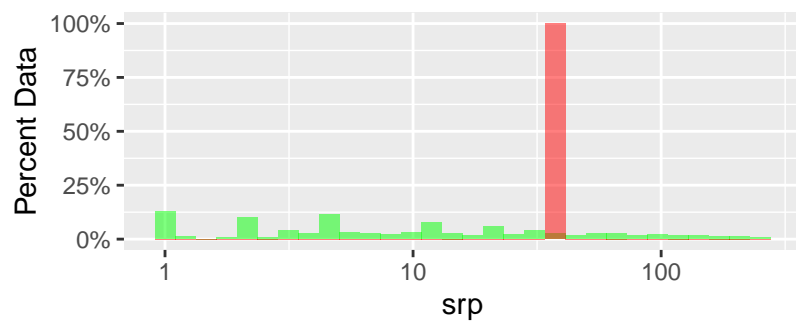
FL\_Seminole



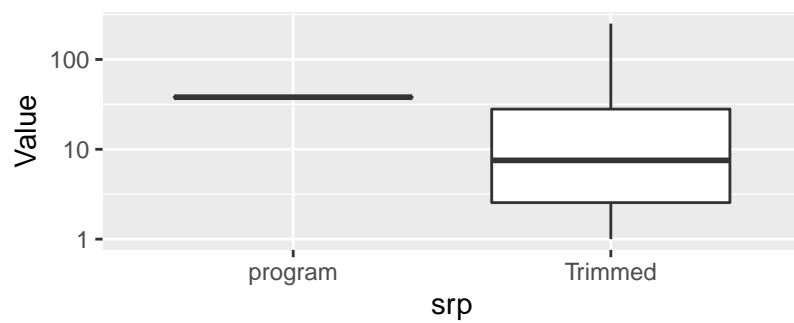
FL\_Seminole



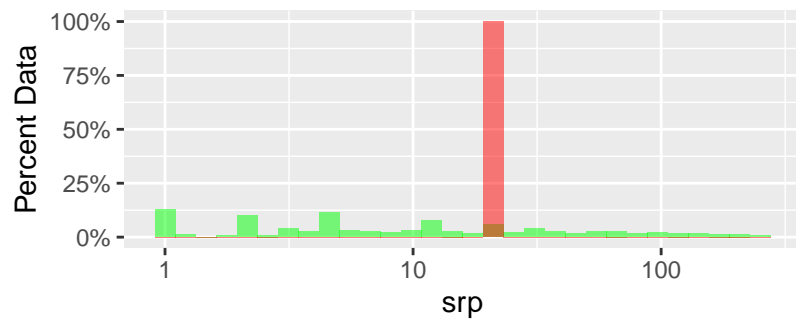
KY\_USGS



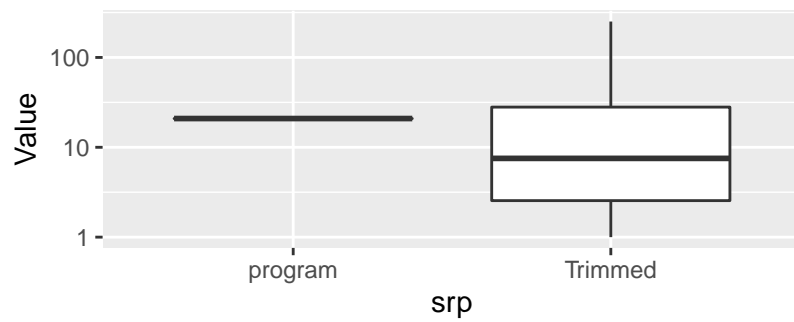
KY\_USGS



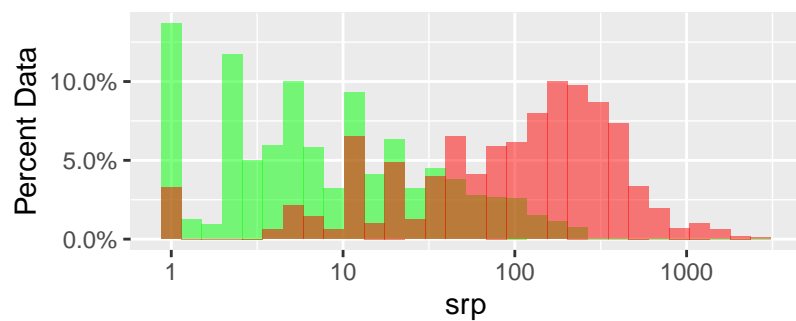
TN\_USGS



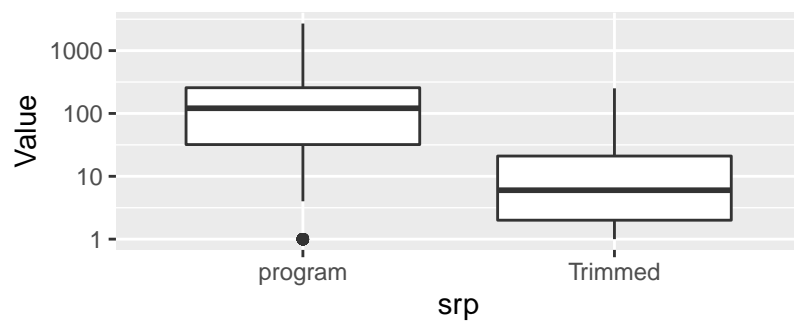
TN\_USGS



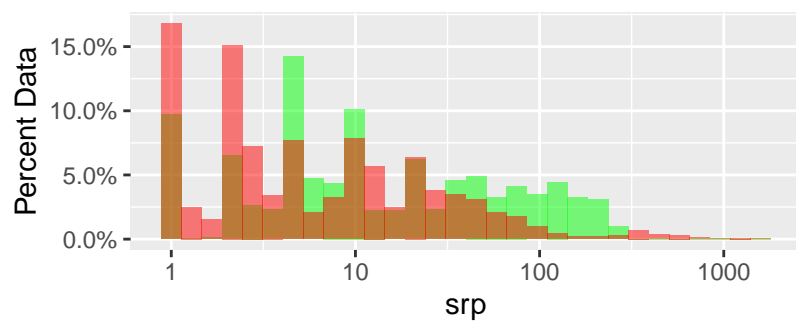
ND\_USGS



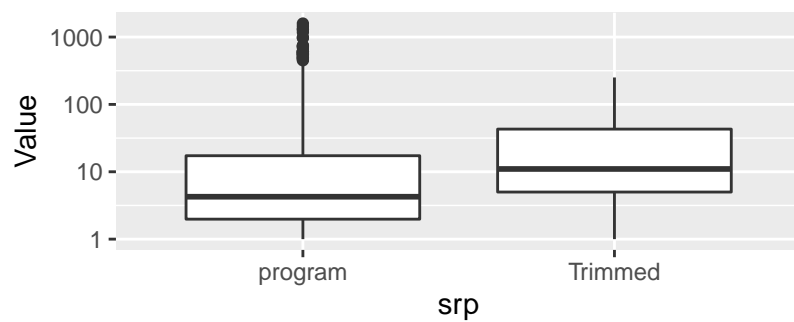
ND\_USGS



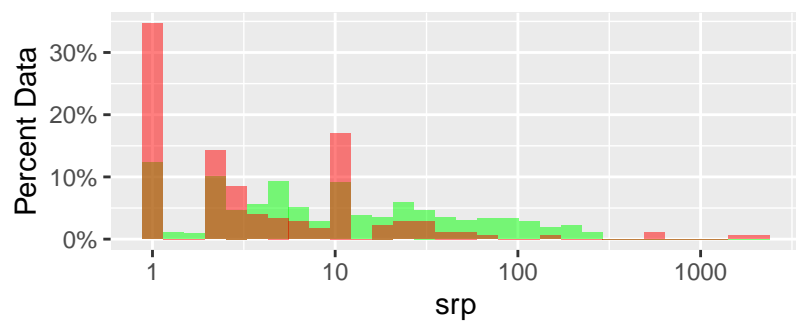
Western\_GLNC



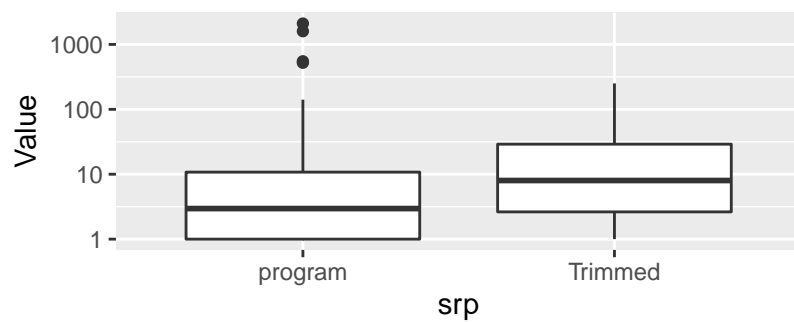
Western\_GLNC



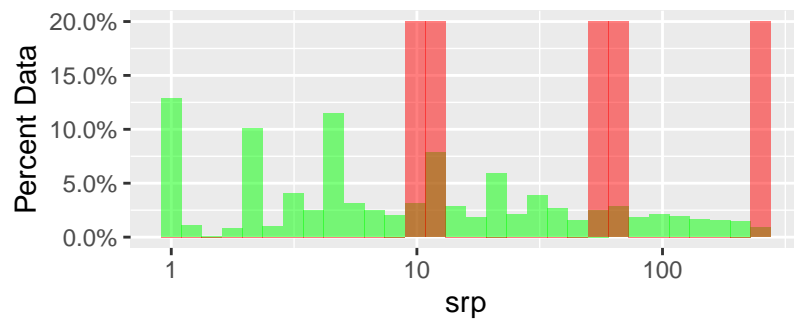
MT\_USGS



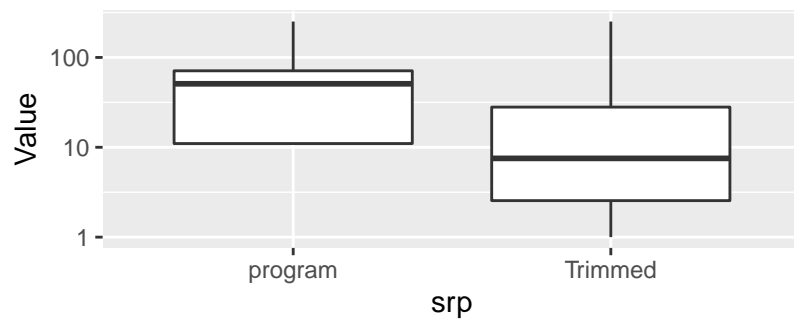
MT\_USGS



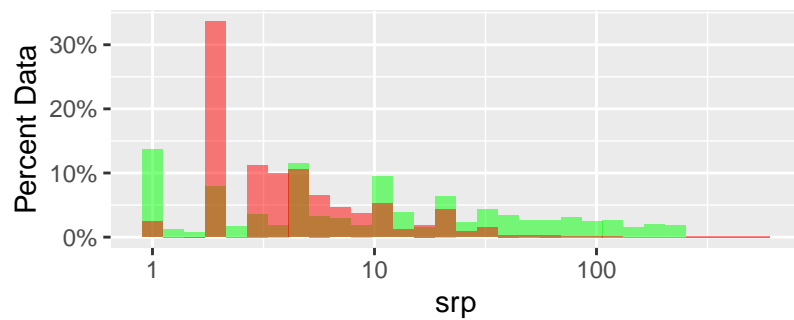
WY\_USGS



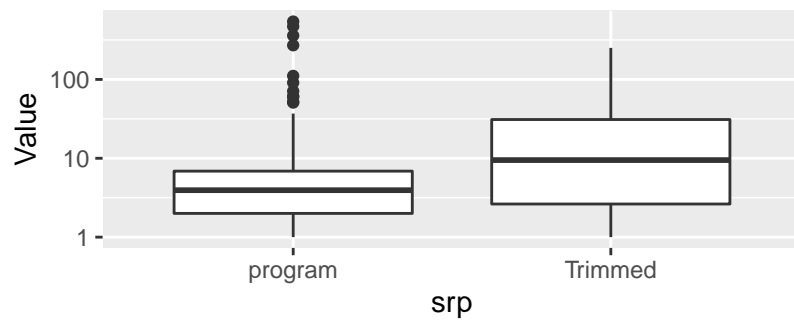
WY\_USGS



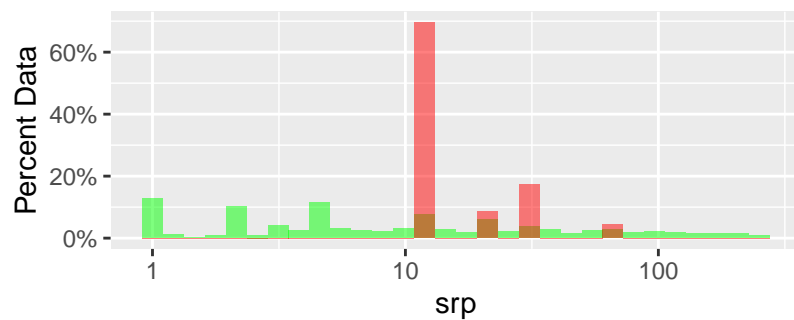
CO\_USGS



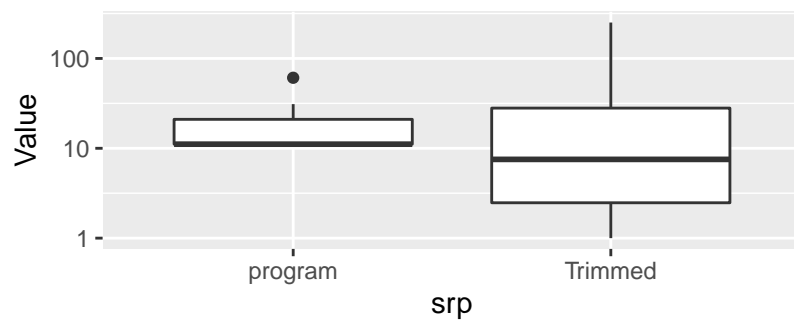
CO\_USGS



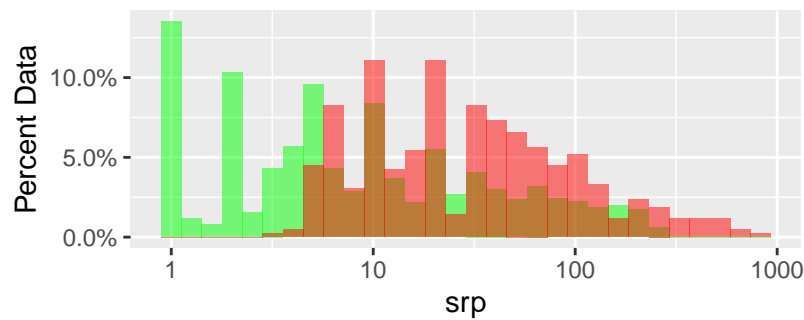
OK\_USGS



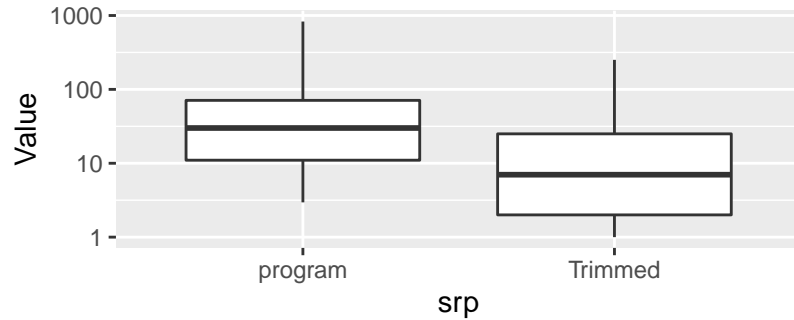
OK\_USGS



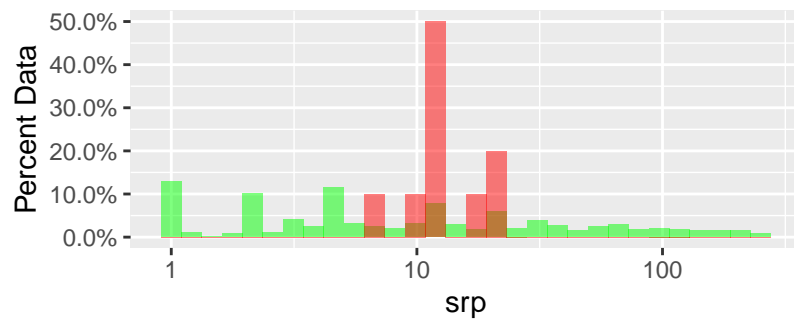
TX\_USGS



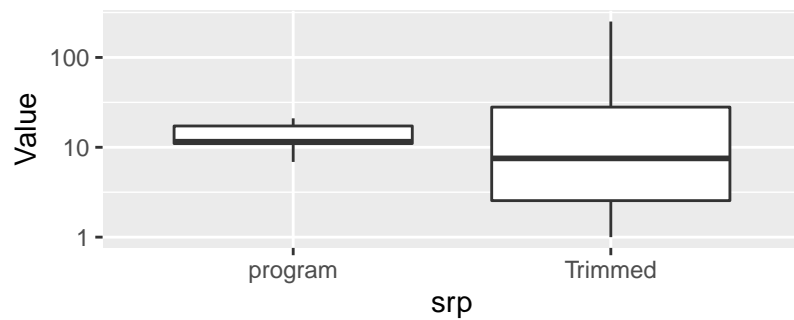
TX\_USGS



NM\_USGS

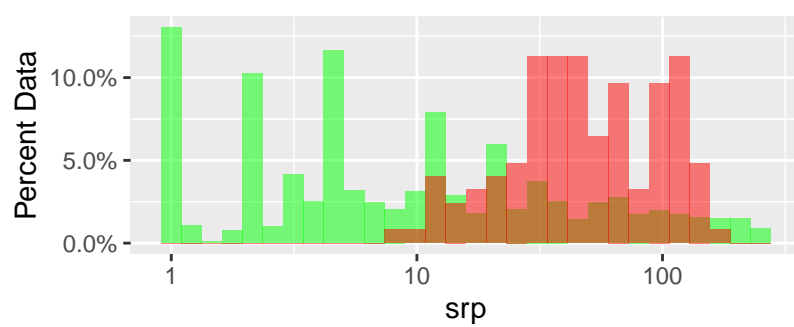


NM\_USGS

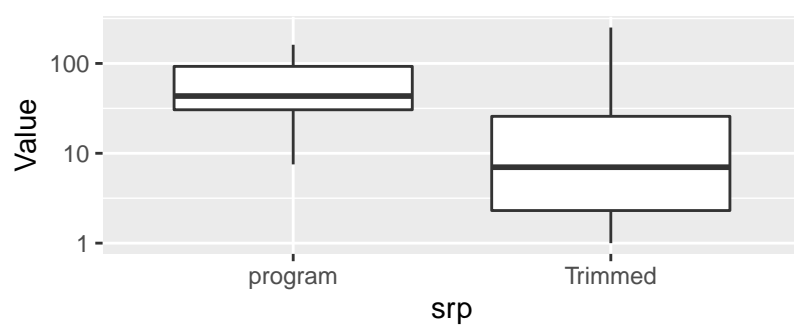




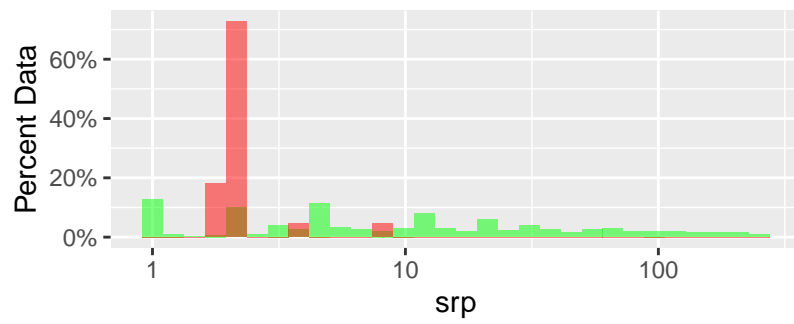
UT\_USGS



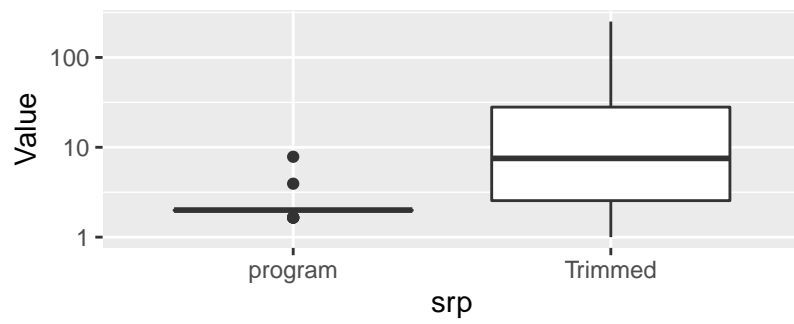
UT\_USGS



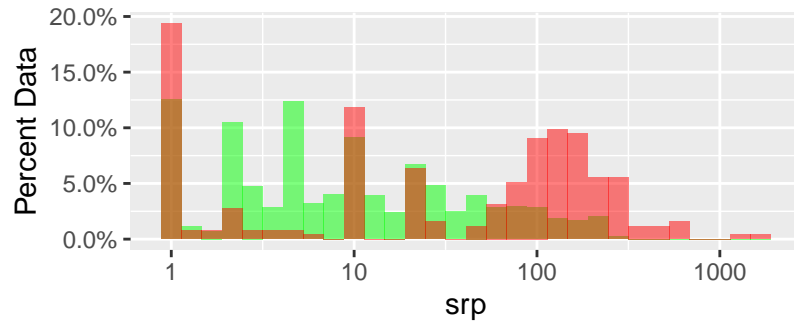
NV\_USGS



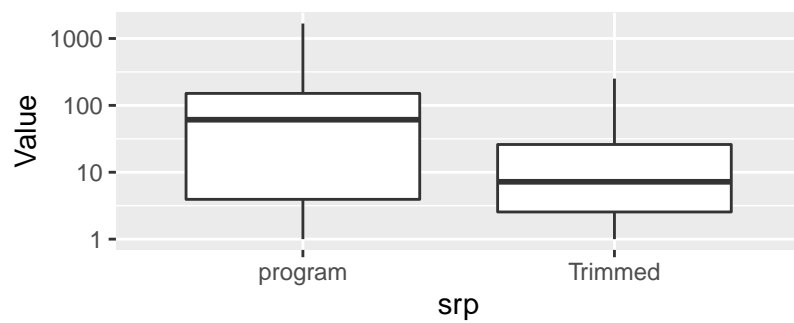
NV\_USGS



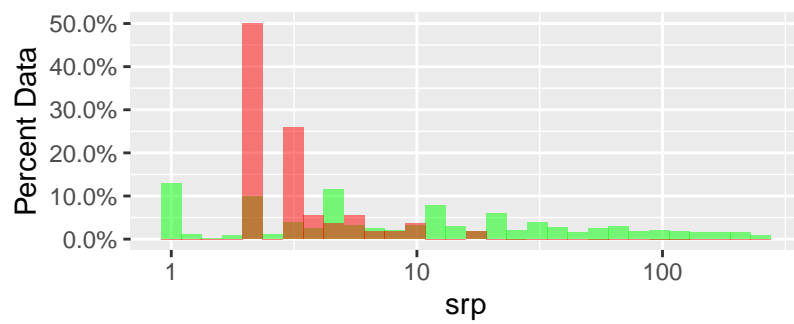
CA\_USGS



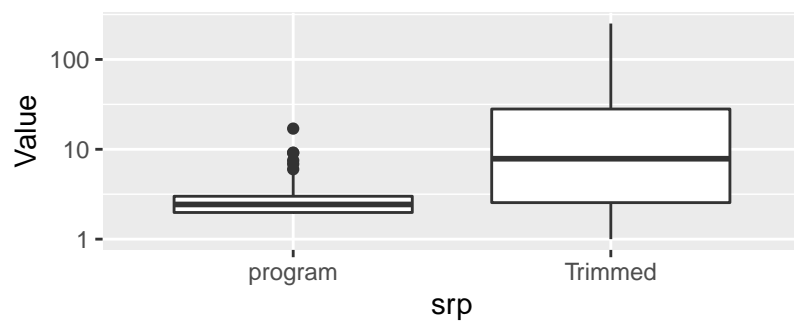
CA\_USGS



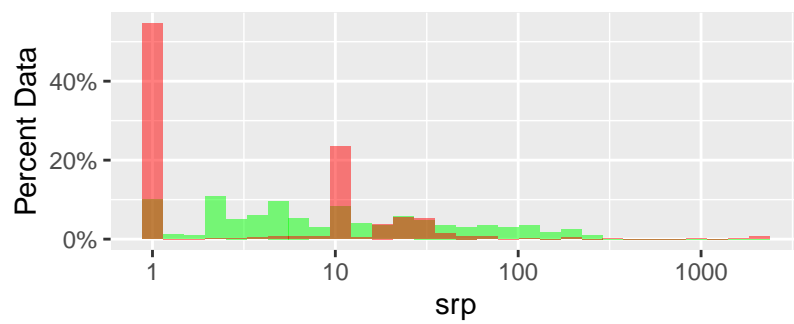
ID\_USGS



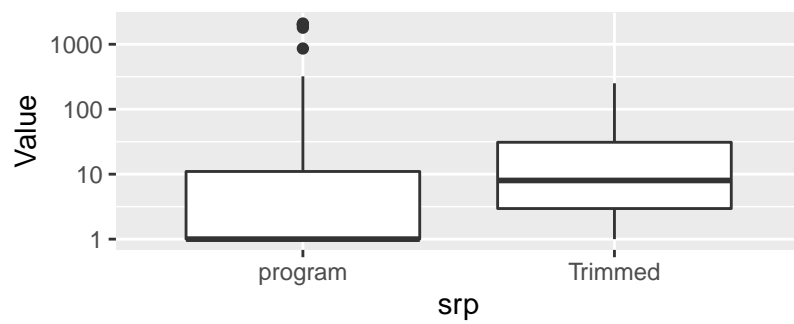
ID\_USGS



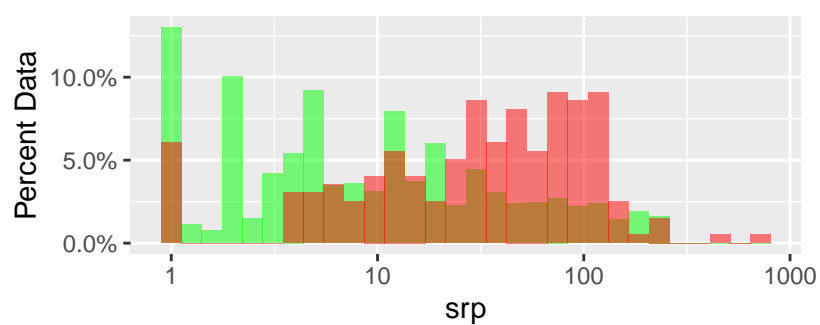
WA\_USGS



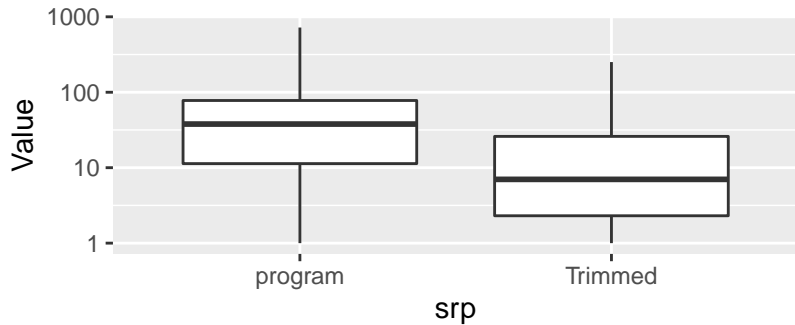
WA\_USGS



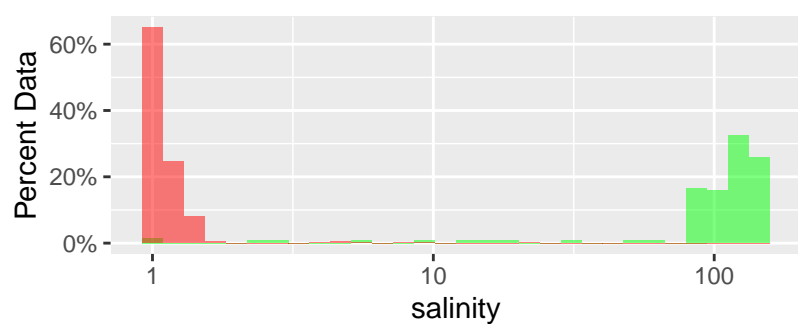
OR\_USGS



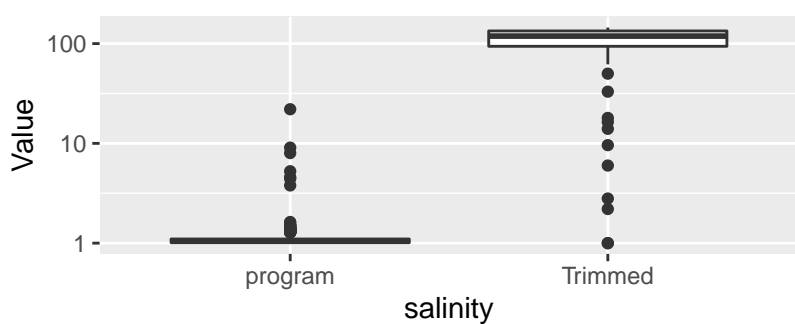
OR\_USGS



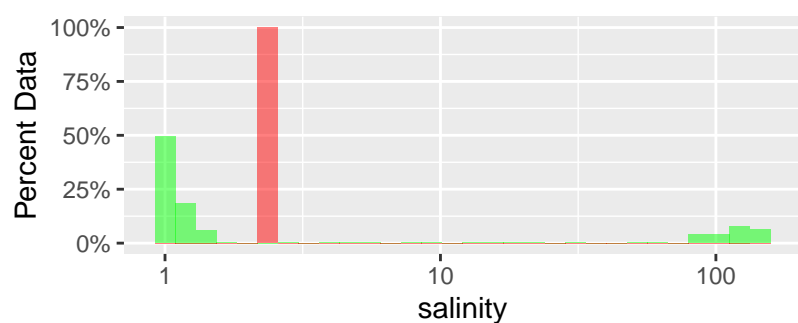
FL\_DEP\_FWMP



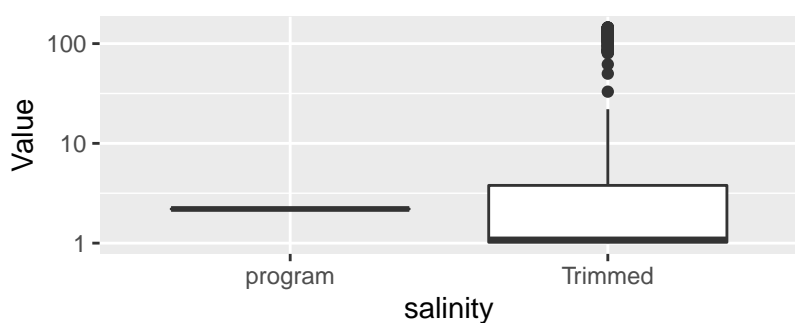
FL\_DEP\_FWMP



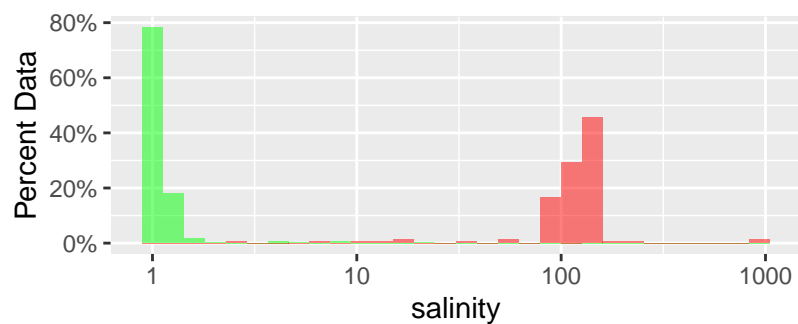
LA\_USGS



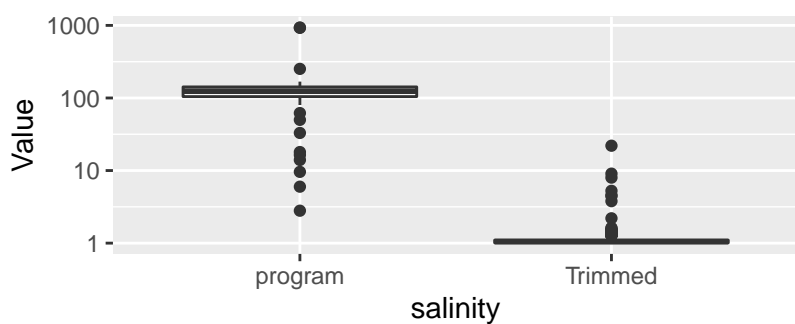
LA\_USGS



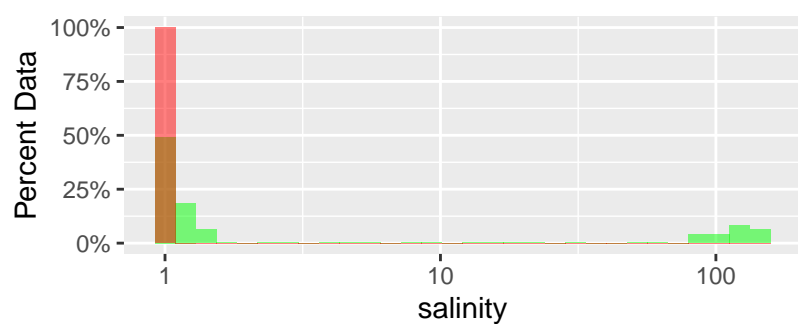
UT\_USGS



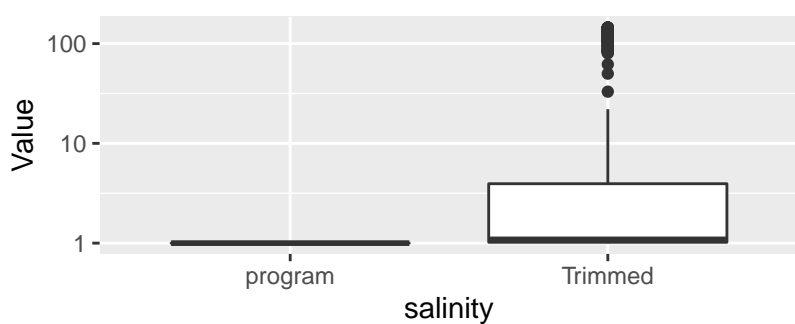
UT\_USGS



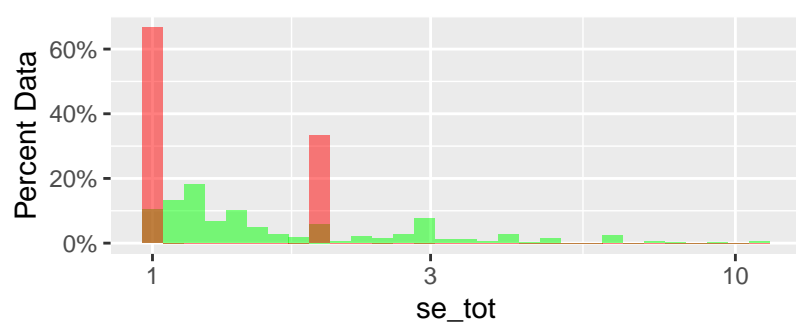
MT\_USGS



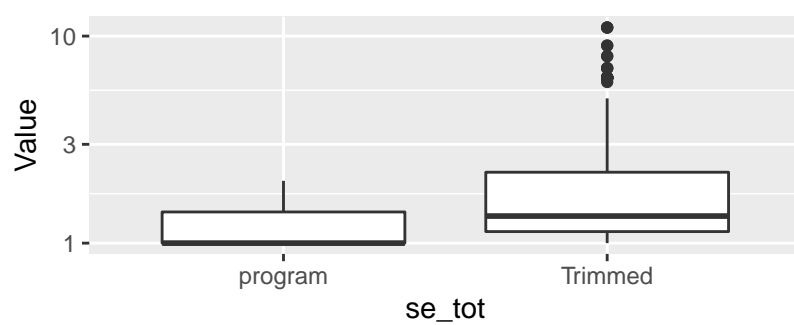
MT\_USGS



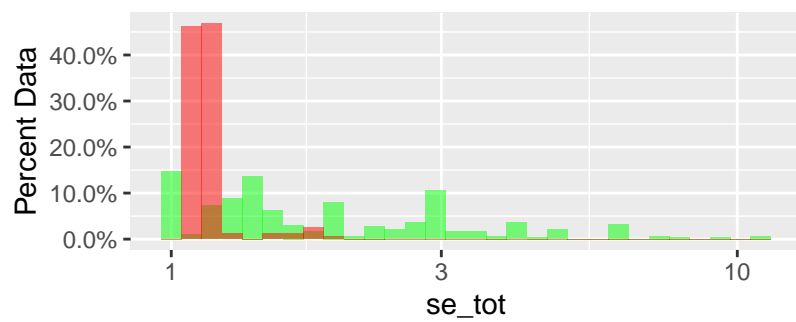
OH\_USGS



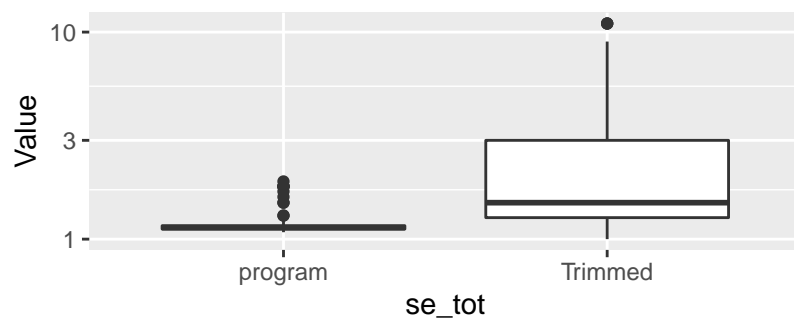
OH\_USGS



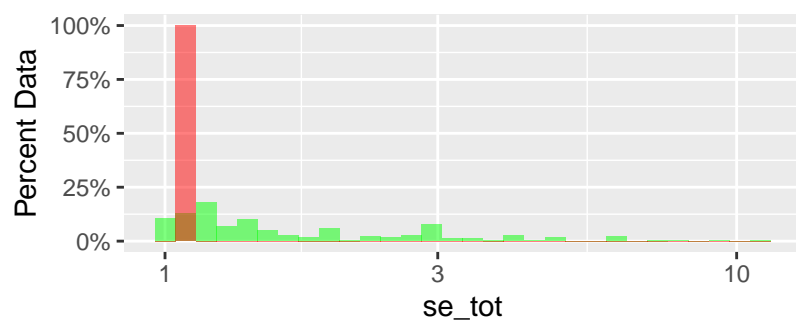
NC\_USGS



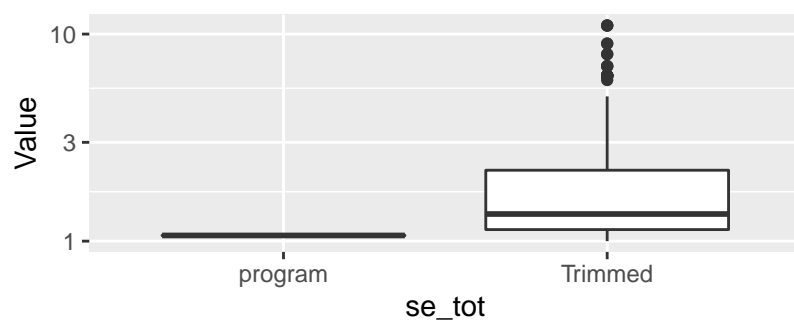
NC\_USGS



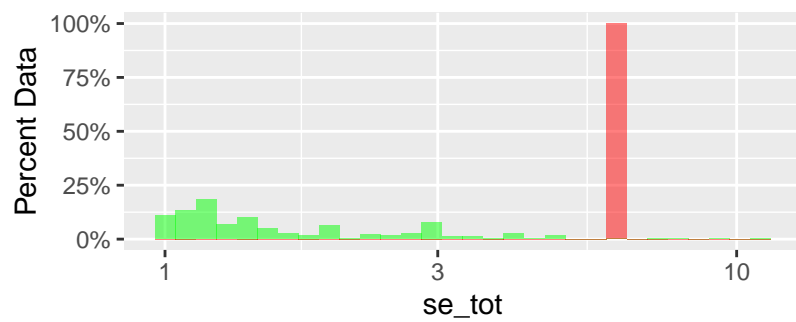
GA\_USGS



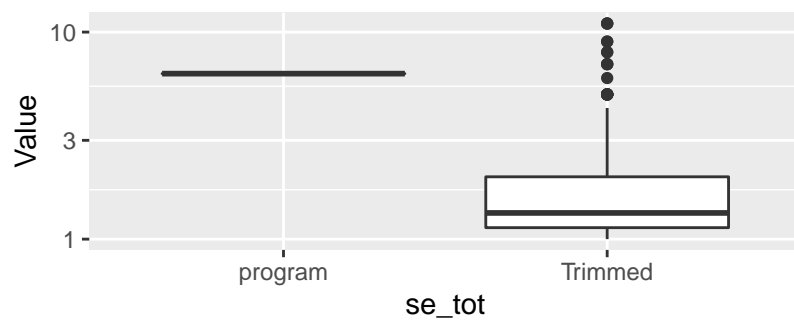
GA\_USGS



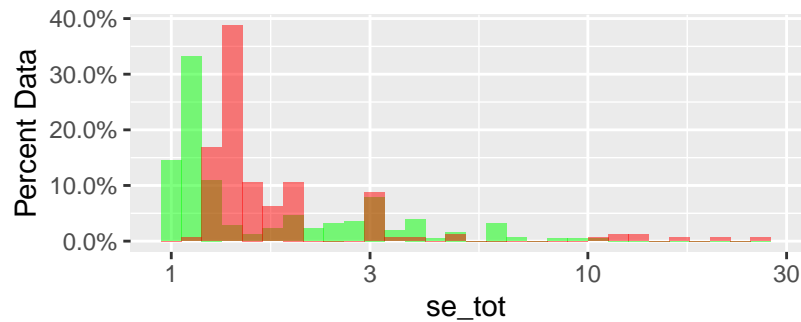
FL\_Seminole



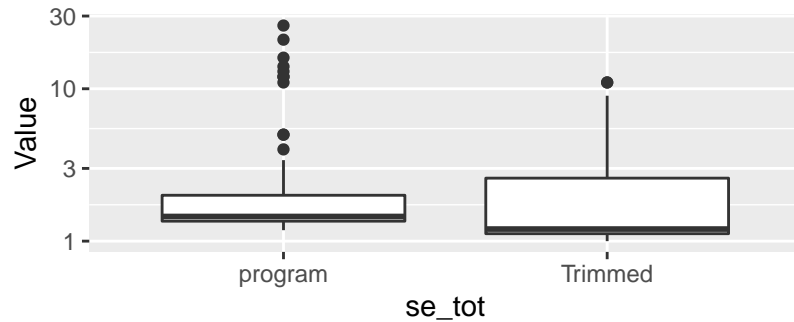
FL\_Seminole



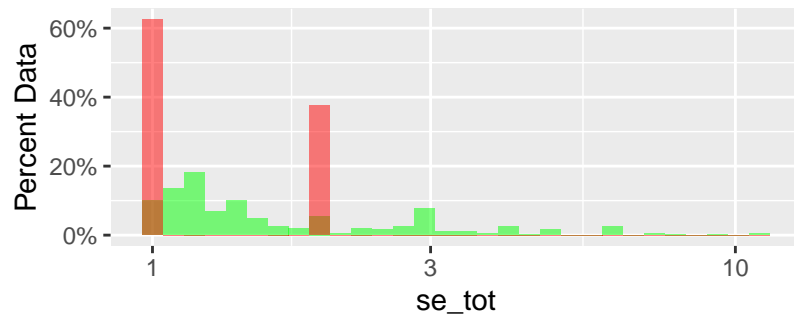
ND\_USGS



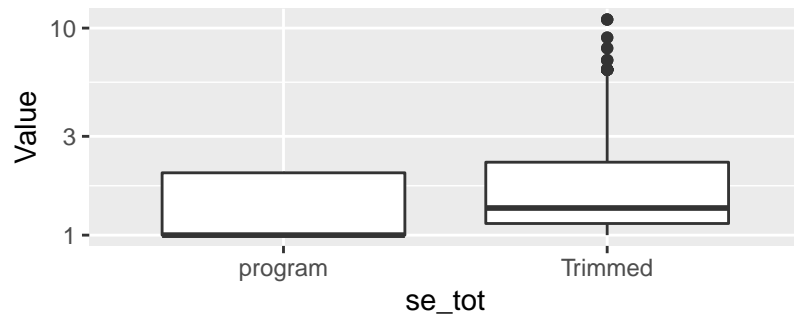
ND\_USGS



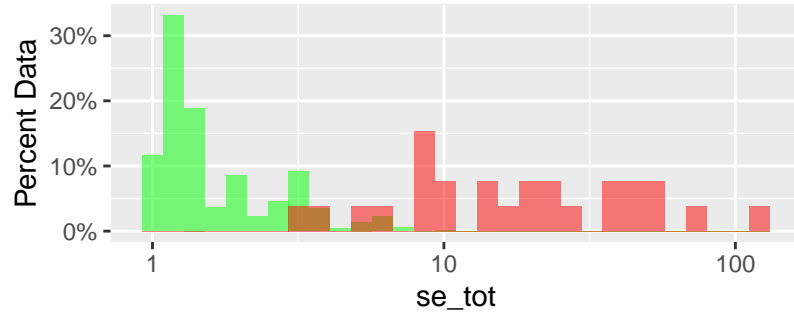
MT\_USGS



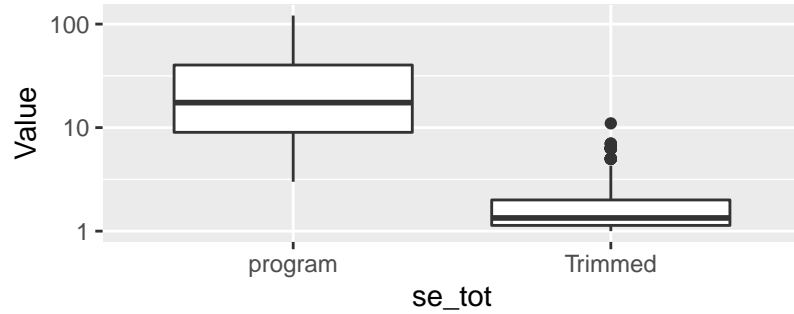
MT\_USGS



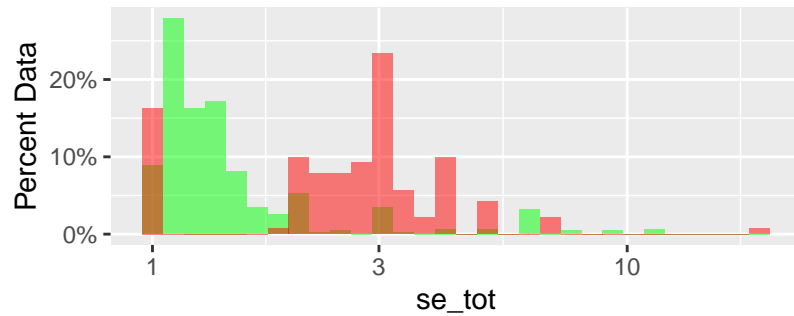
WY\_USGS



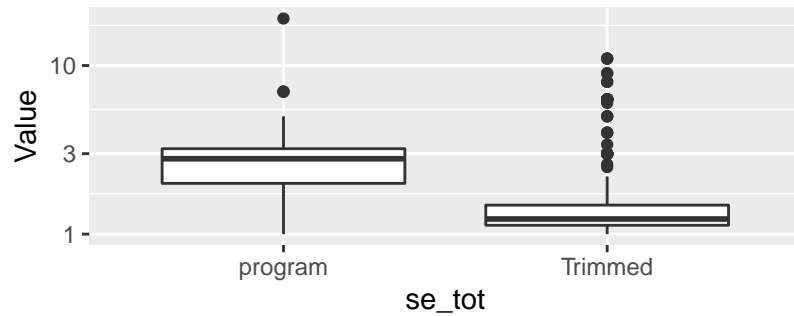
WY\_USGS



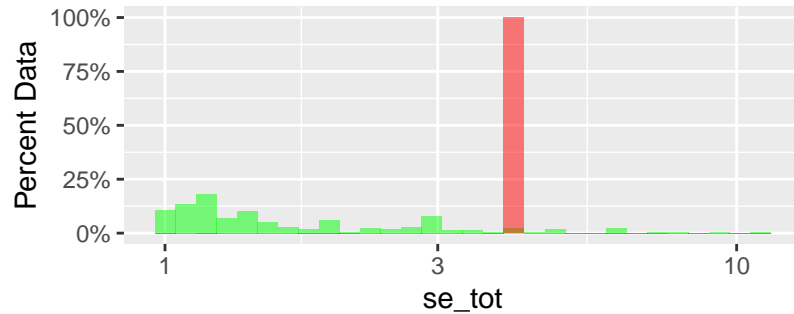
CO\_USGS



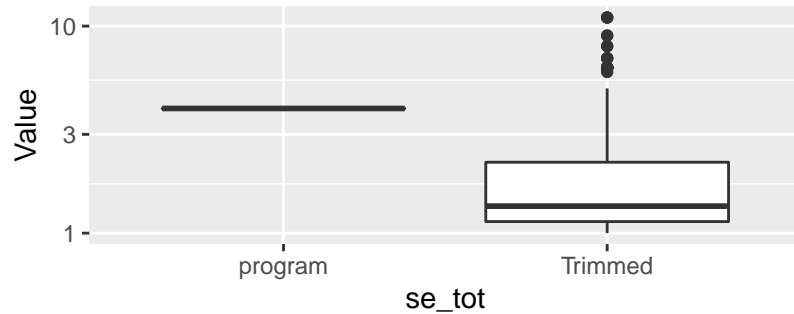
CO\_USGS



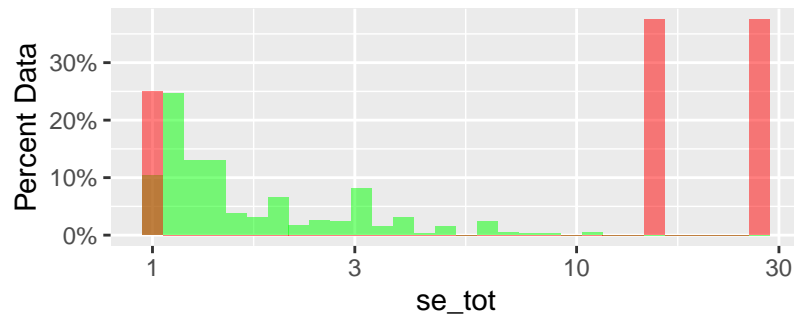
KS\_USGS



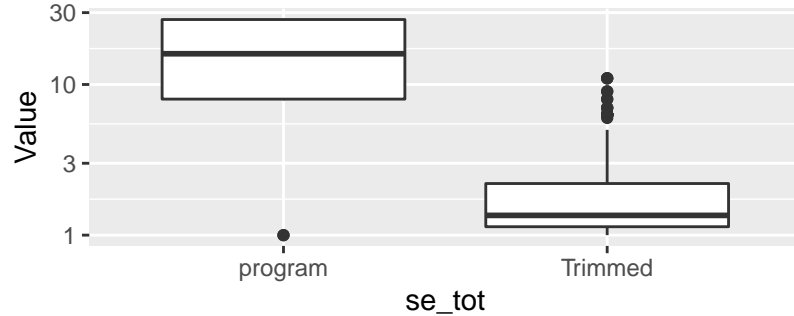
KS\_USGS



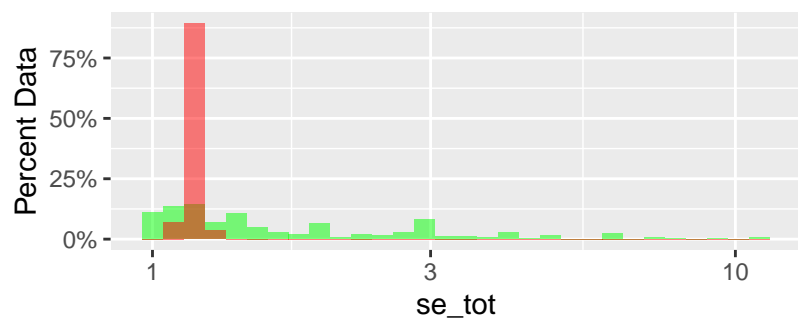
OK\_USGS



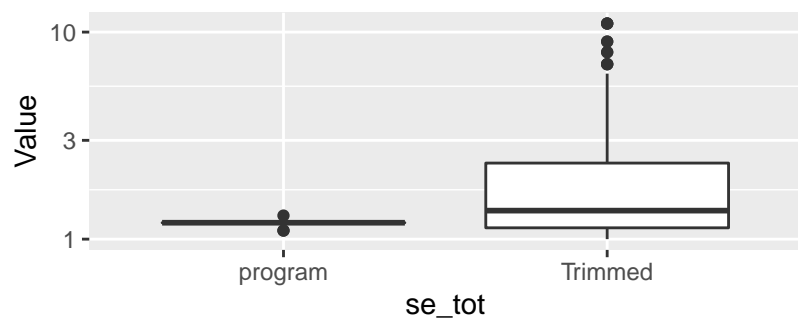
OK\_USGS



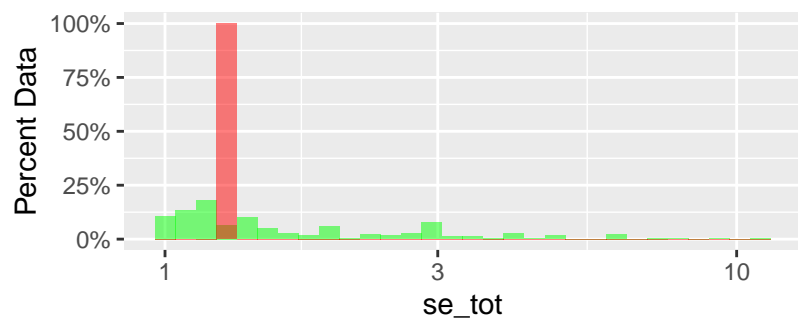
TX\_USGS



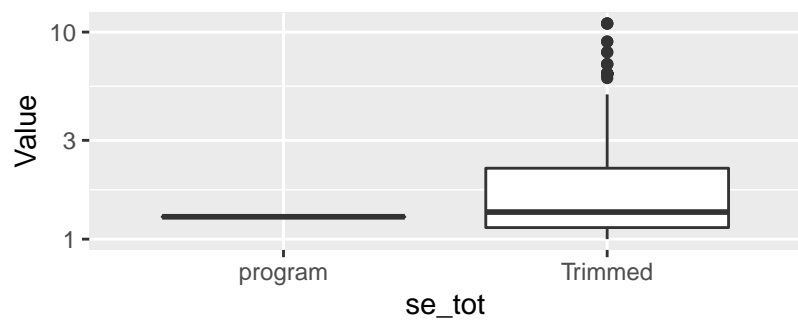
TX\_USGS



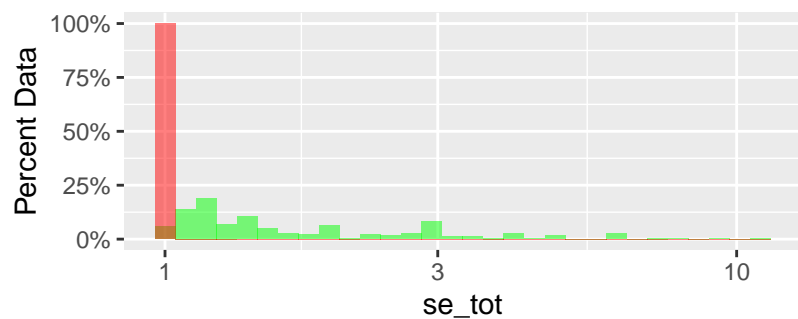
UT\_USGS



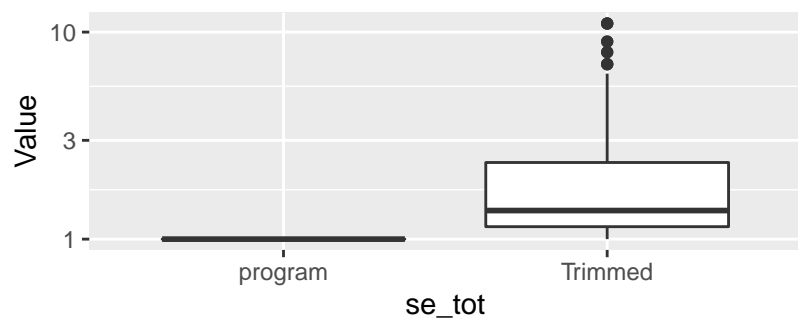
UT\_USGS



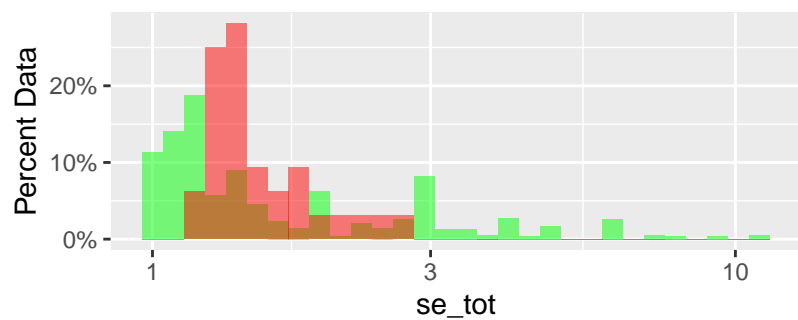
WA\_USGS



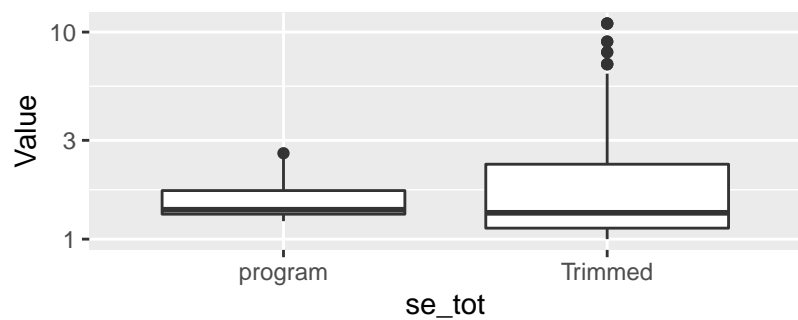
WA\_USGS



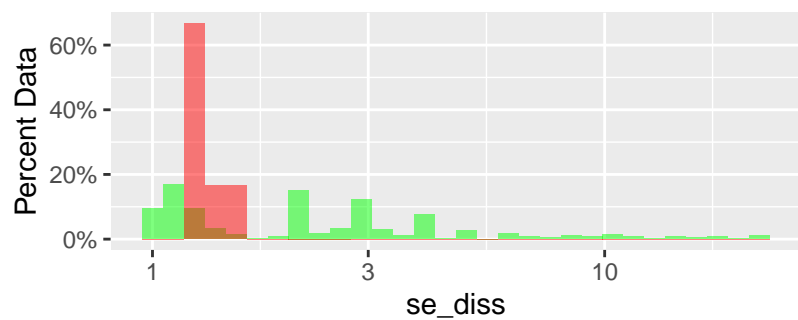
CA\_USGS



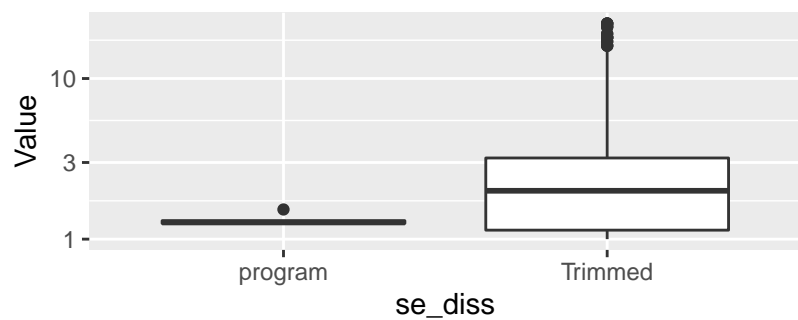
CA\_USGS



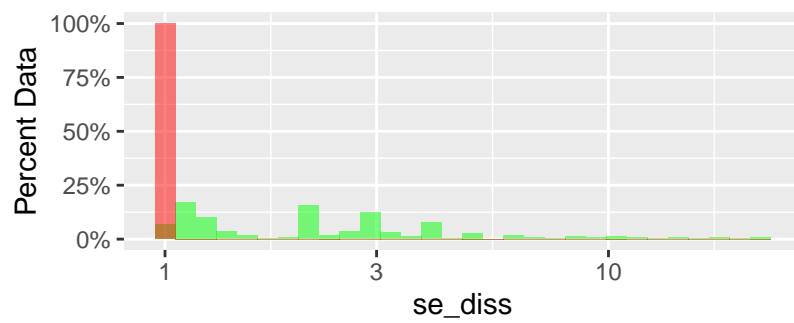
OH\_USGS



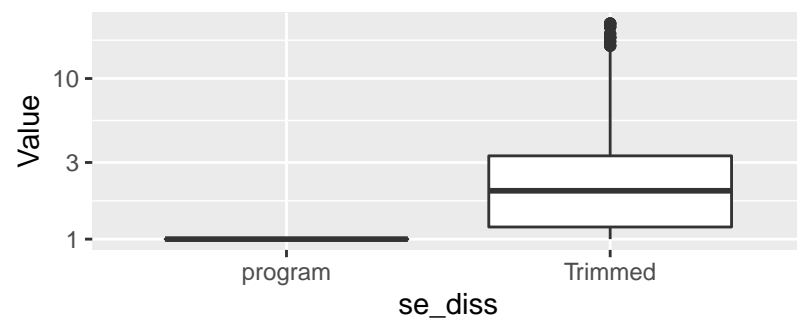
OH\_USGS



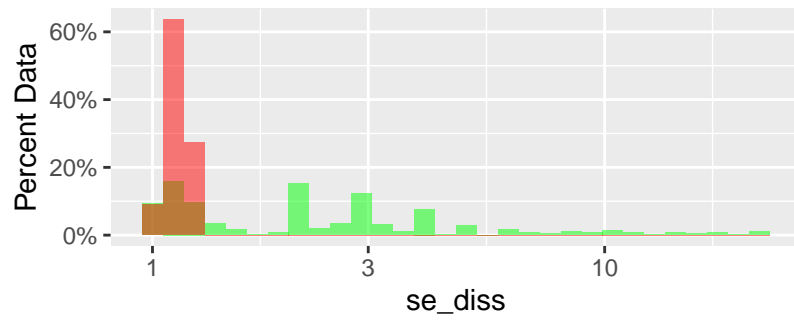
IL\_USGS



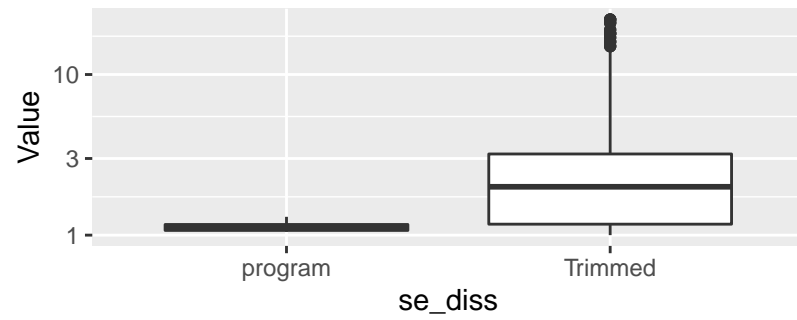
IL\_USGS



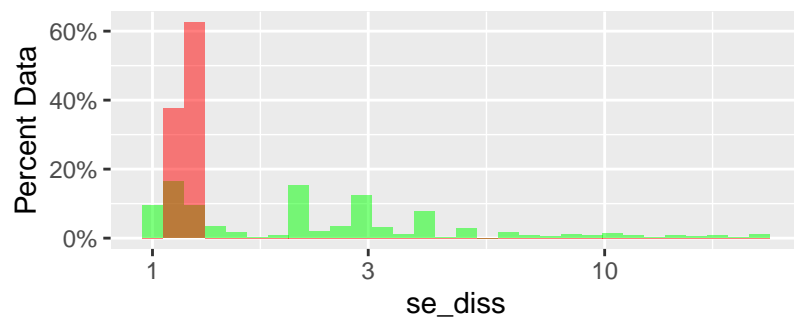
GA\_USGS



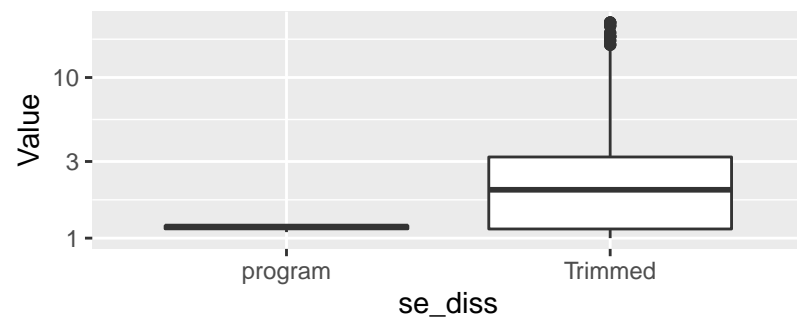
GA\_USGS



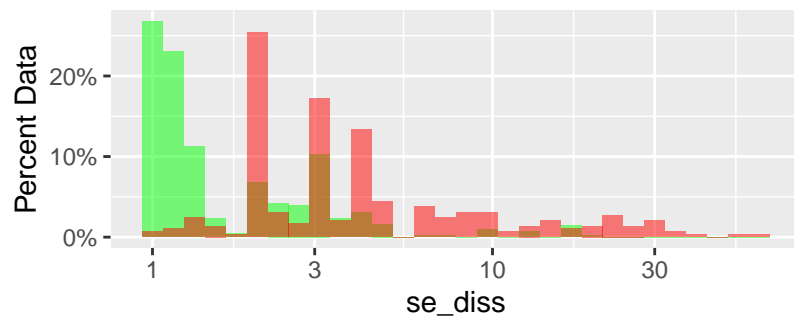
LA\_USGS



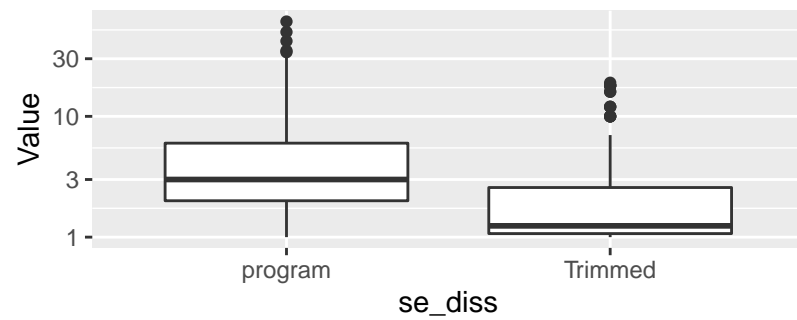
LA\_USGS



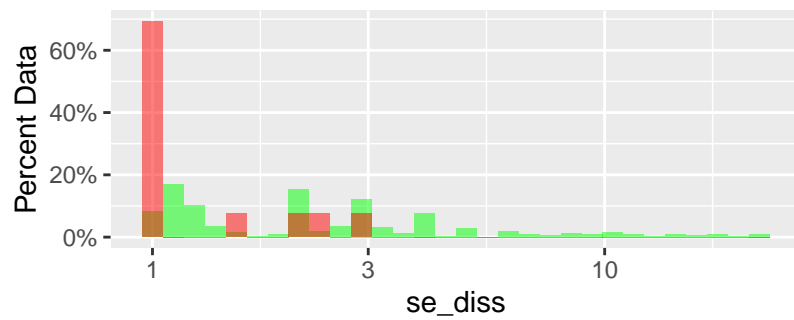
ND\_USGS



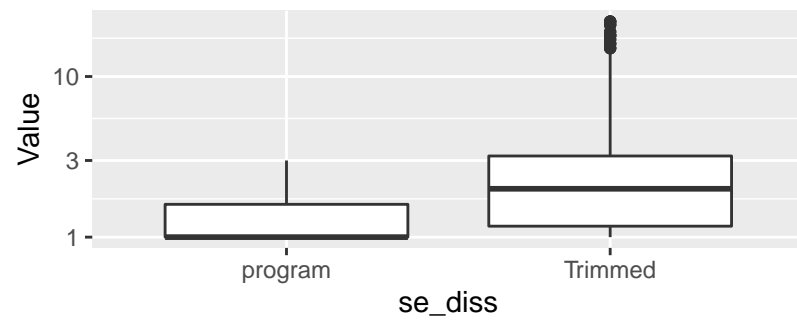
ND\_USGS



MT\_USGS



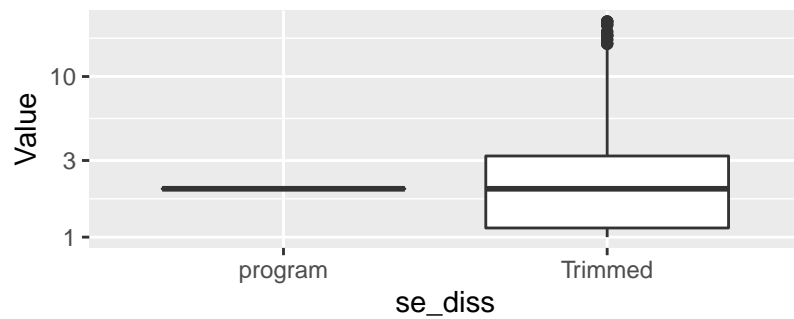
MT\_USGS



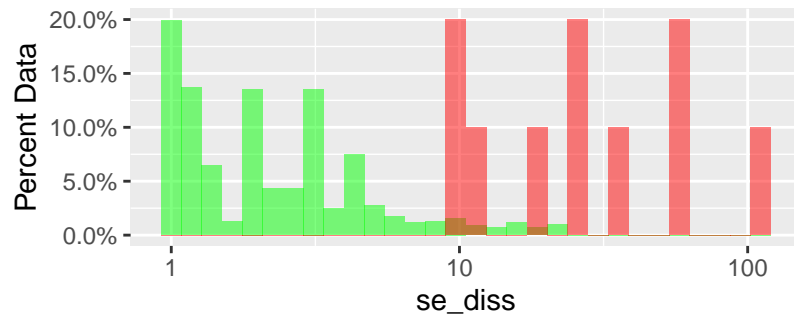
SD\_USGS



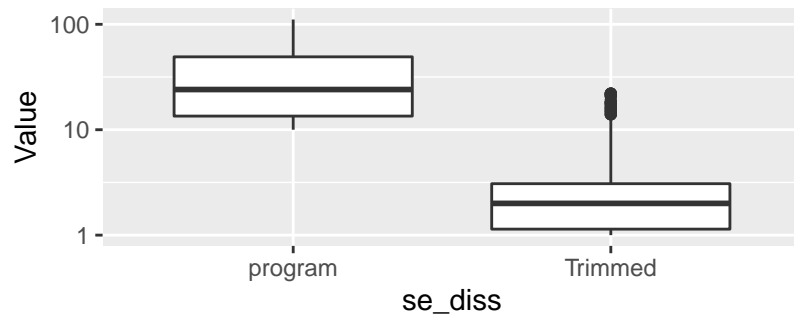
SD\_USGS



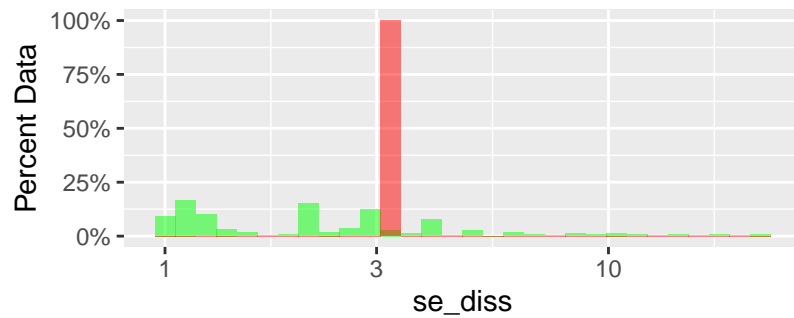
WY\_USGS



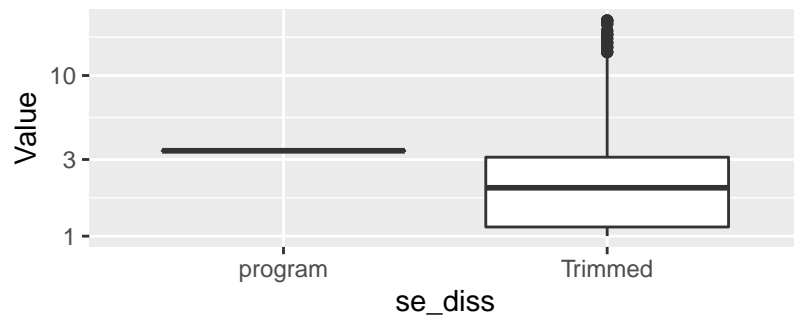
WY\_USGS



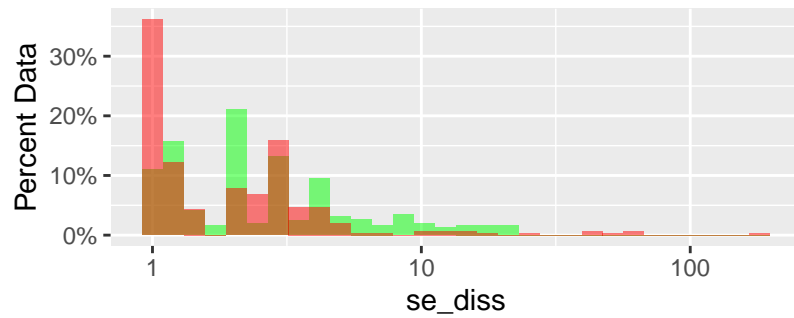
NE\_USGS



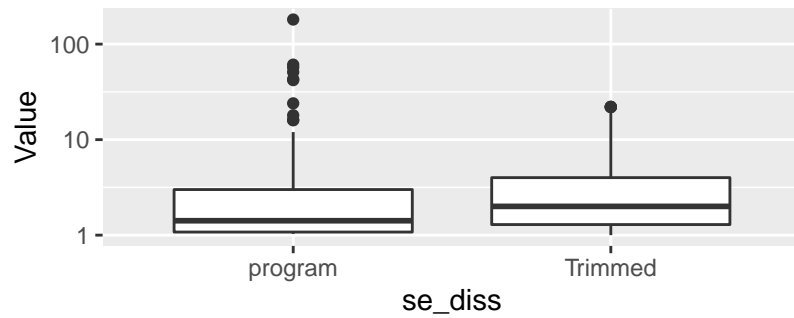
NE\_USGS



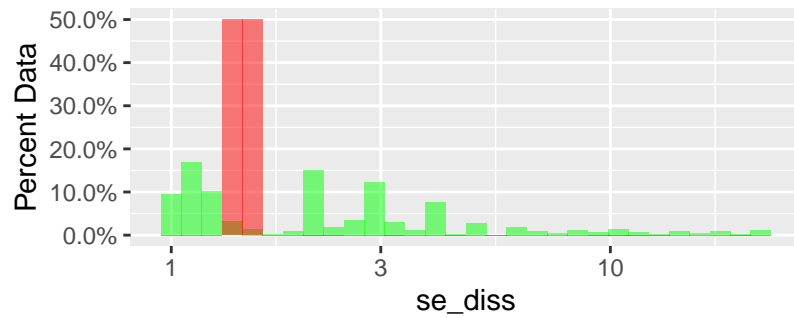
CO\_USGS



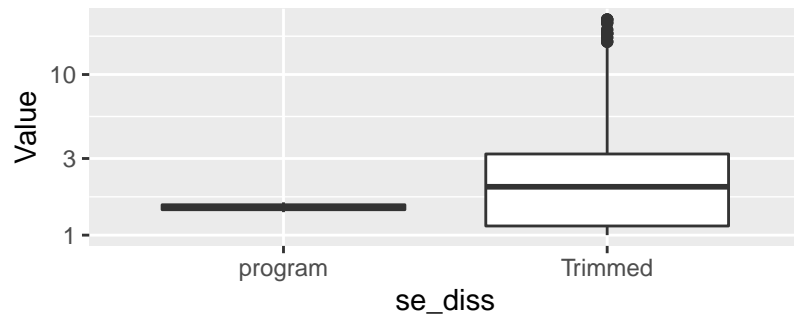
CO\_USGS



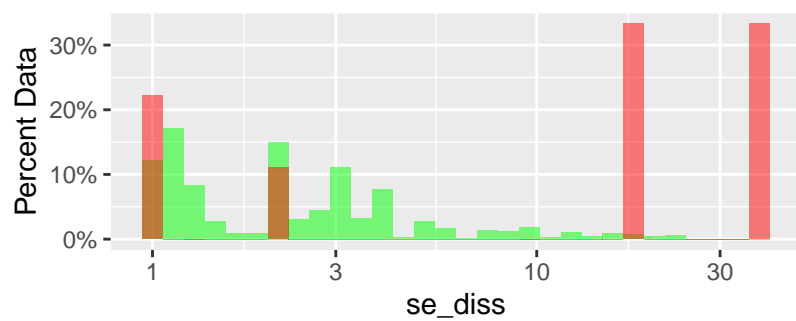
KS\_USGS



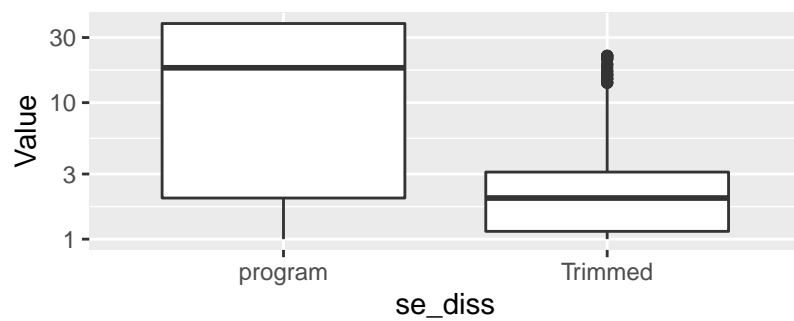
KS\_USGS



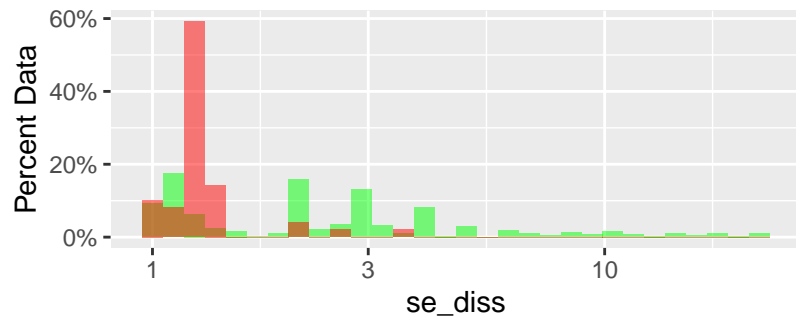
OK\_USGS



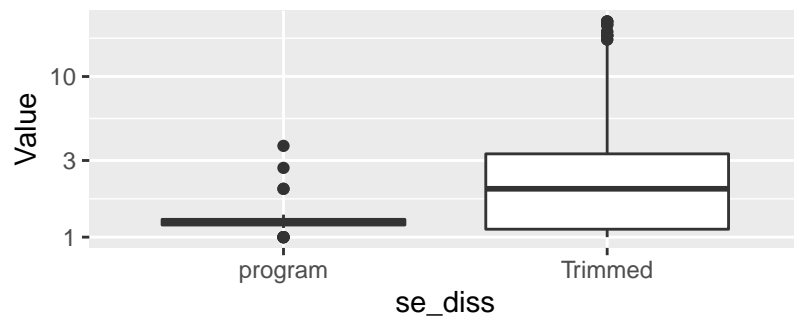
OK\_USGS



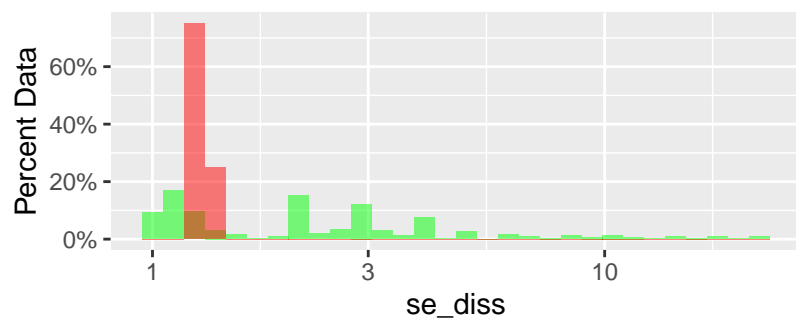
TX\_USGS



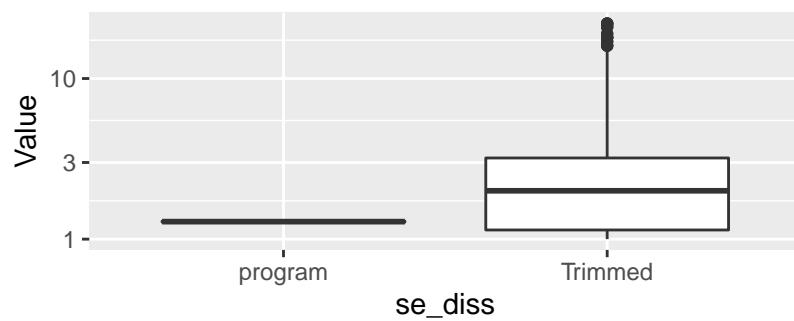
TX\_USGS



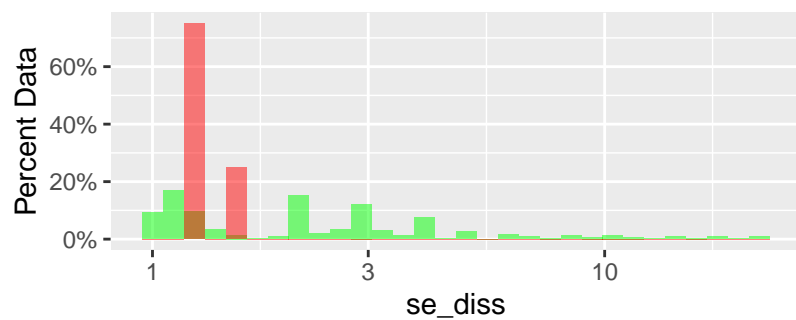
NM\_USGS



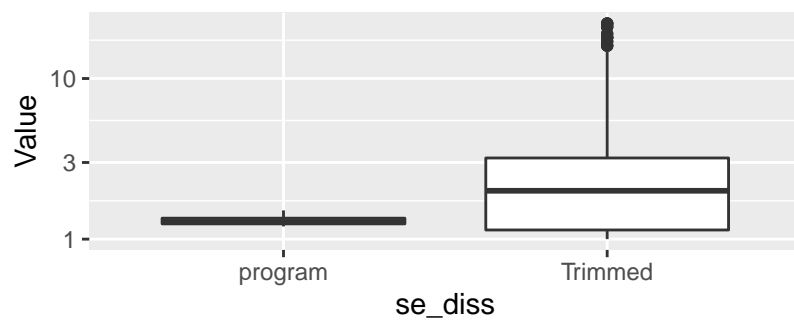
NM\_USGS



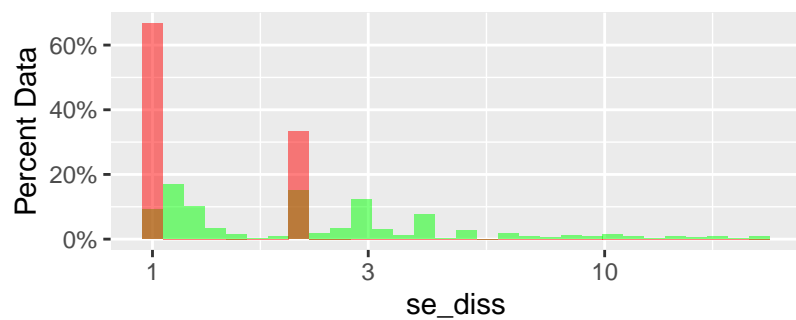
UT\_USGS



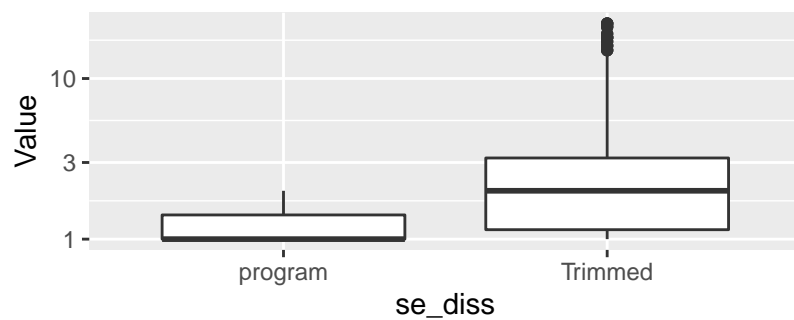
UT\_USGS



WA\_USGS

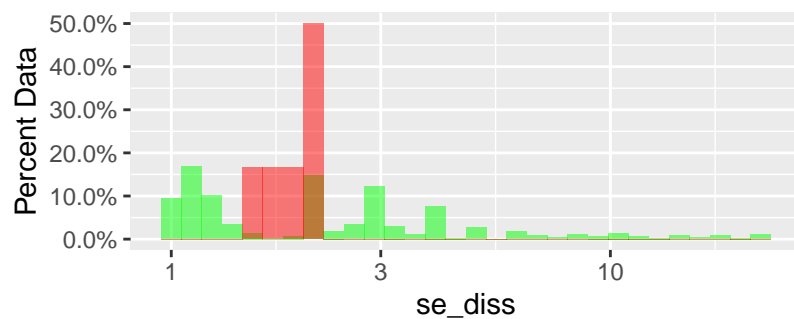


WA\_USGS

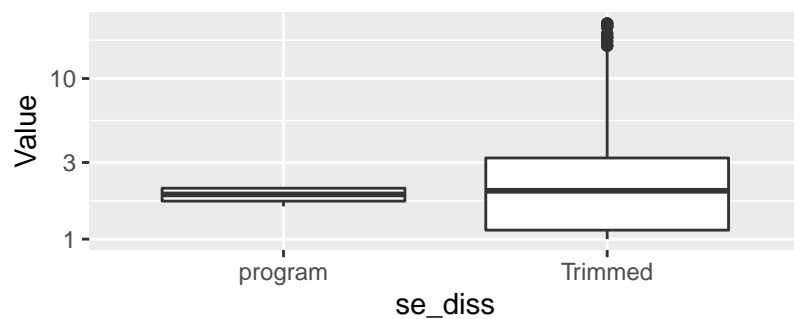




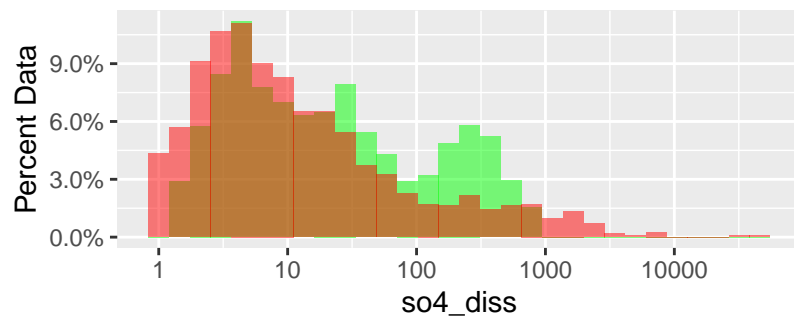
CA\_USGS



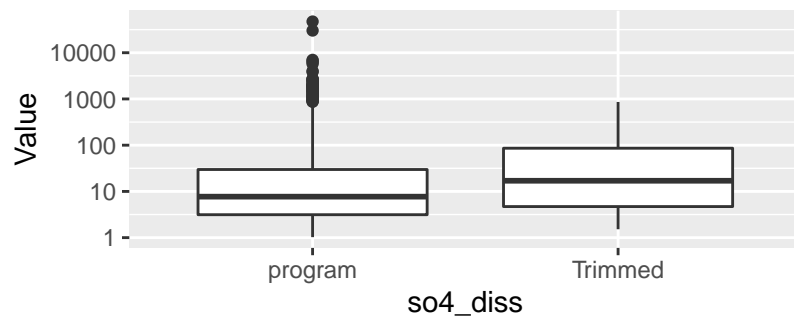
CA\_USGS



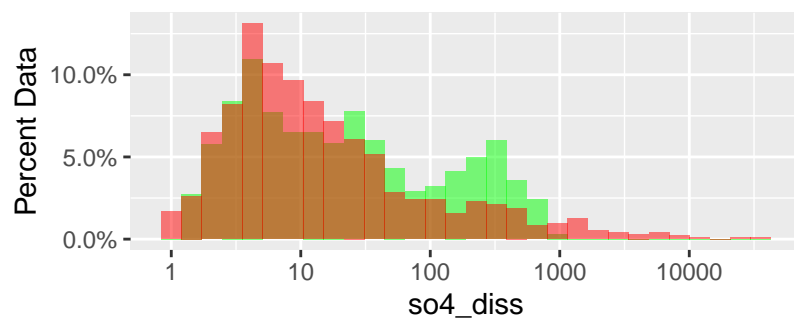
EPA\_NLA2012



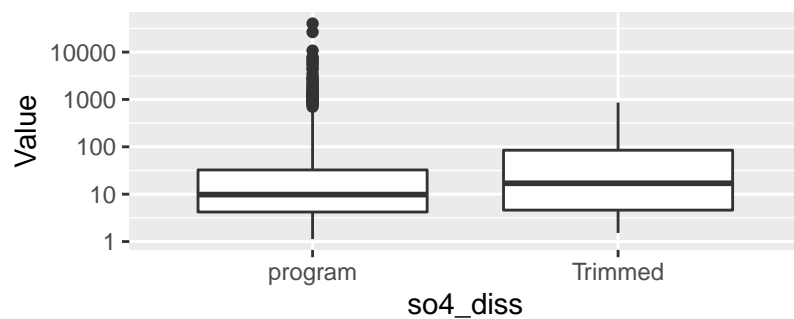
EPA\_NLA2012



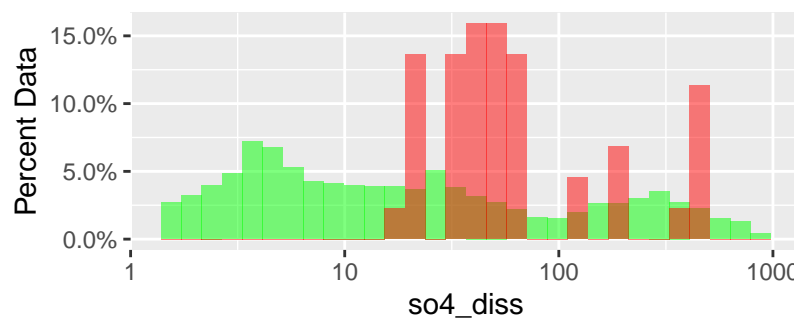
EPA\_NLA2007



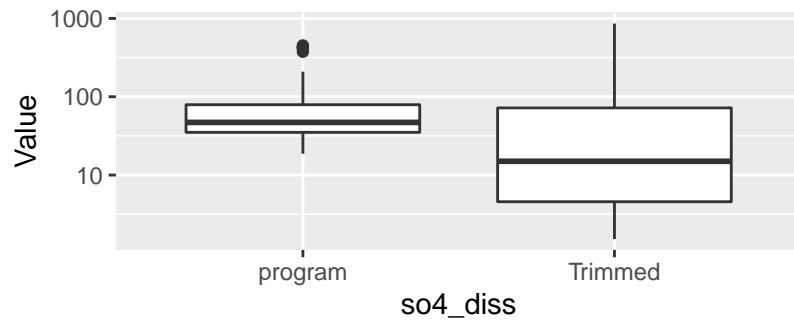
EPA\_NLA2007



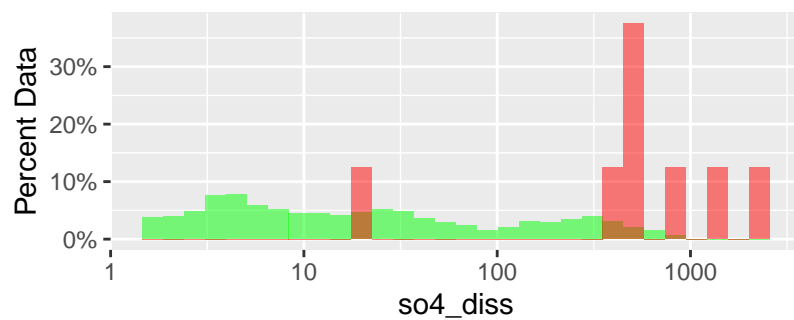
OH\_USGS



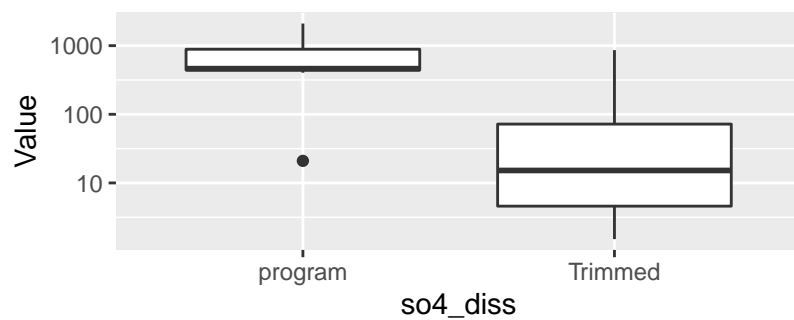
OH\_USGS



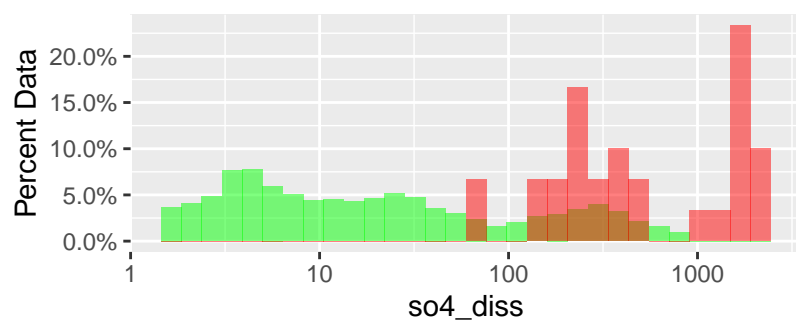
SD\_USGS



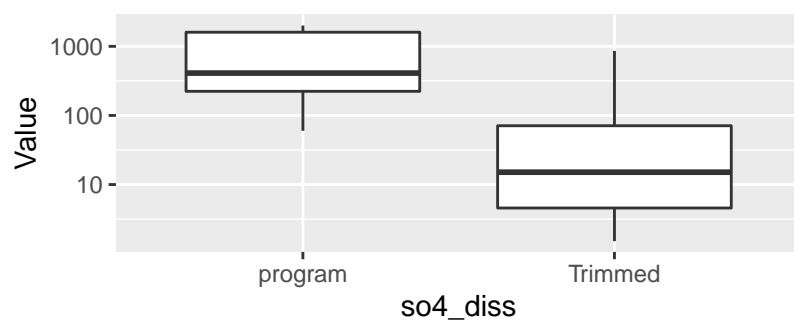
SD\_USGS



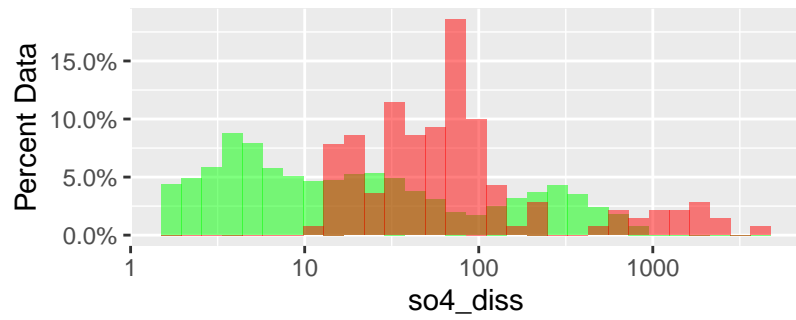
IL\_USGS



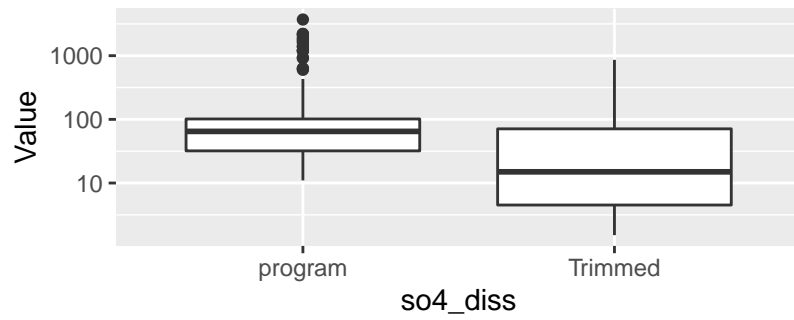
IL\_USGS



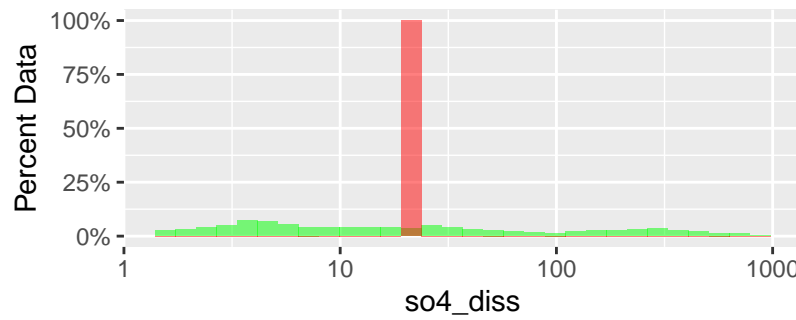
KS\_USGS



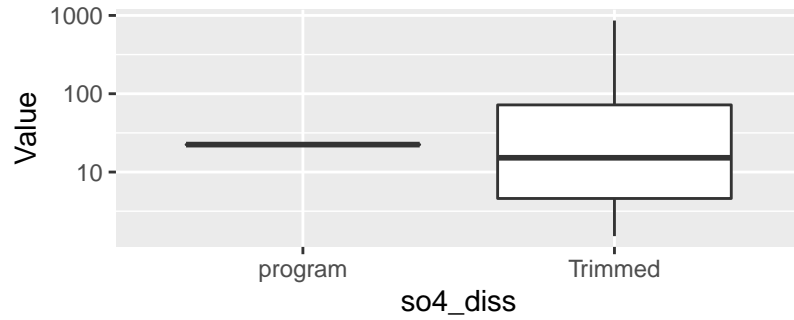
KS\_USGS



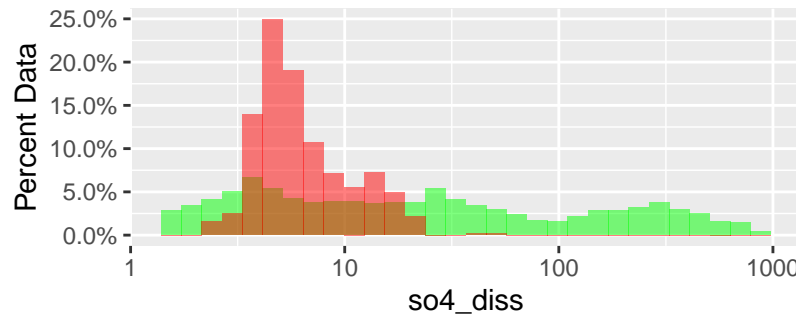
IA\_USGS



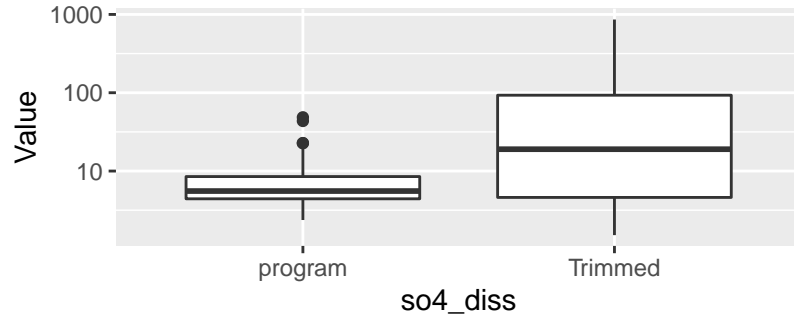
IA\_USGS



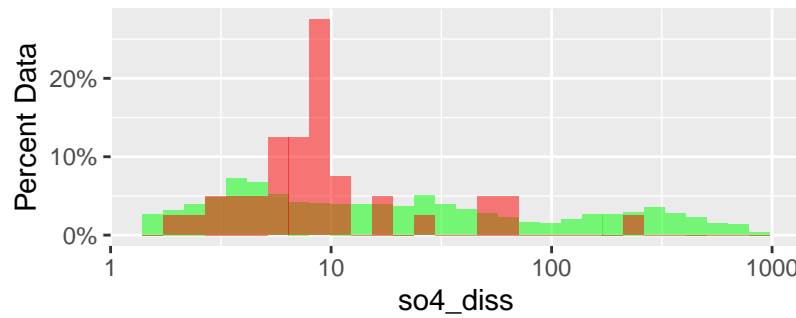
NC\_USGS



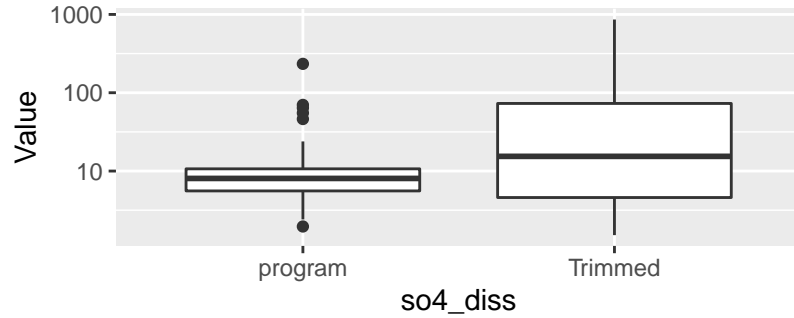
NC\_USGS



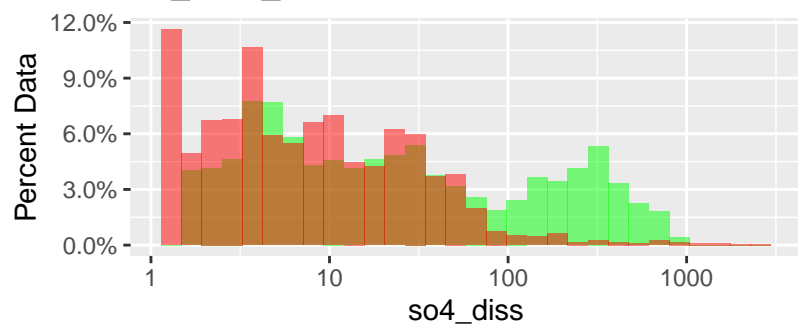
GA\_USGS



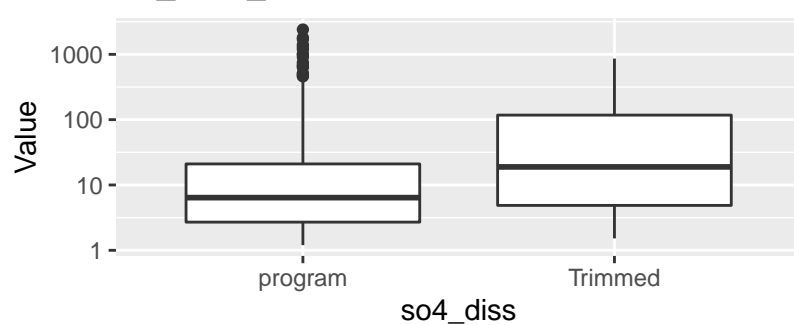
GA\_USGS



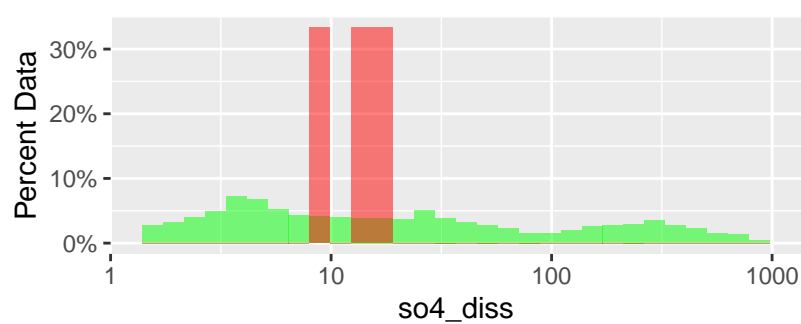
FL\_DEP\_FWMP



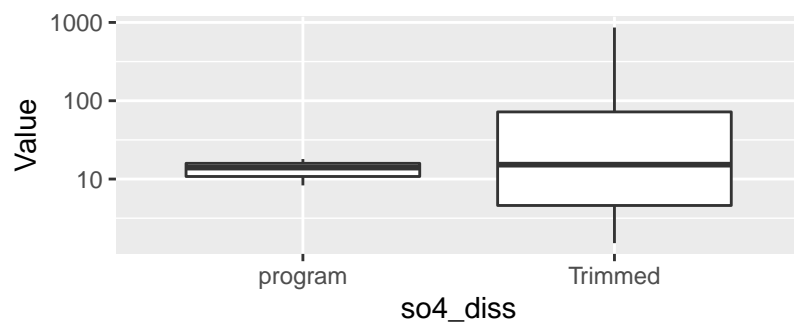
FL\_DEP\_FWMP



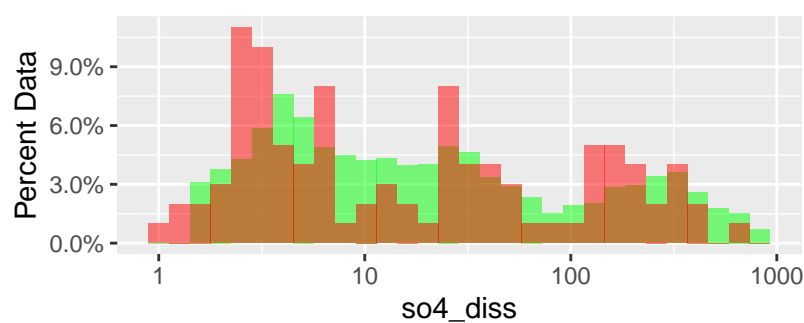
TN\_USGS



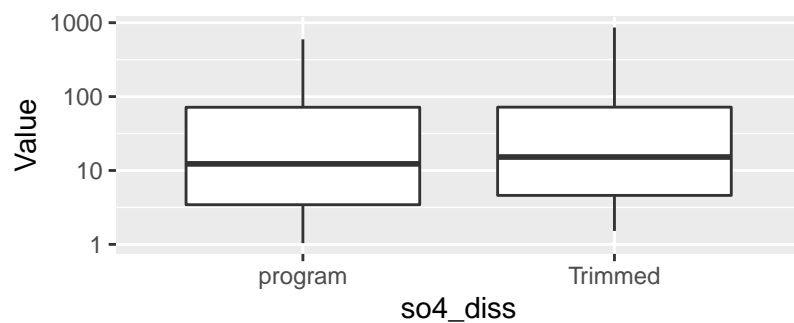
TN\_USGS



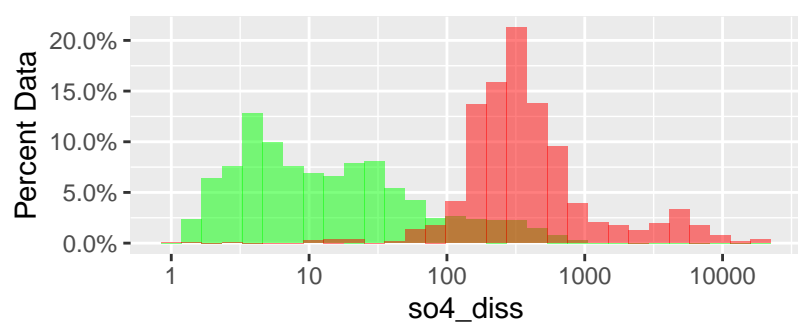
LA\_USGS



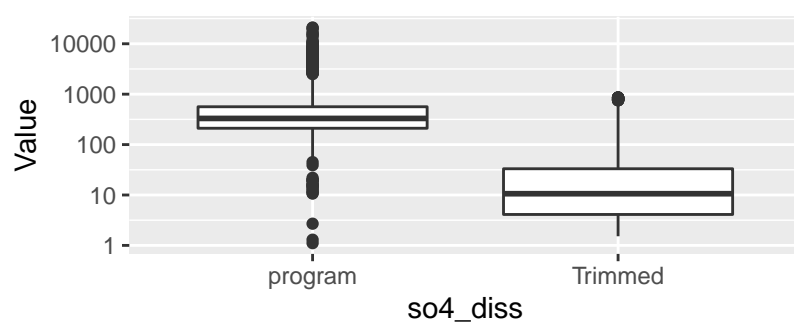
LA\_USGS



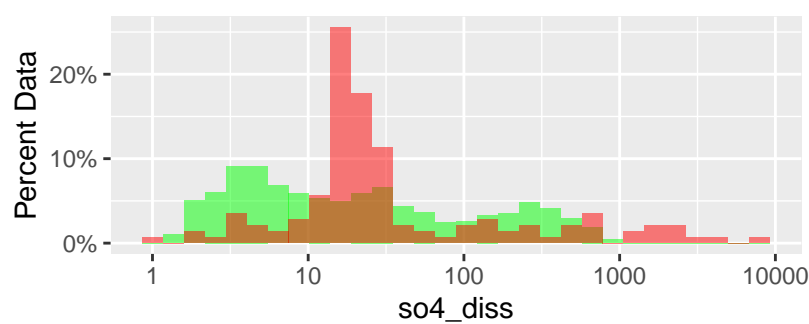
ND\_USGS



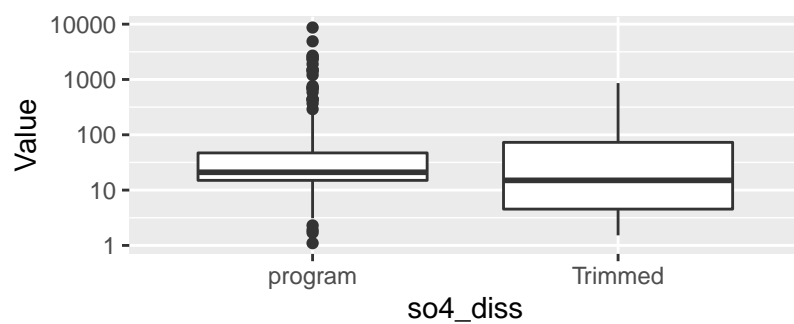
ND\_USGS



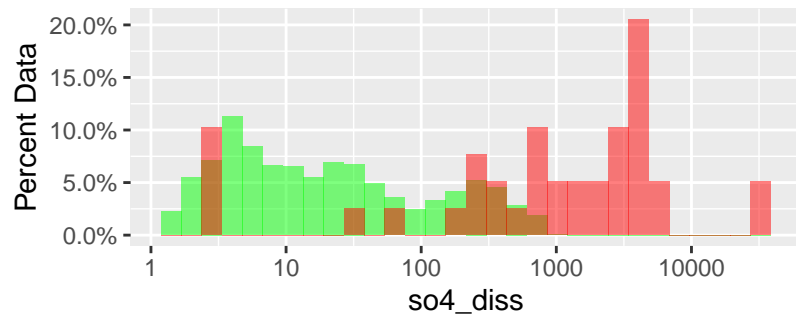
MT\_USGS



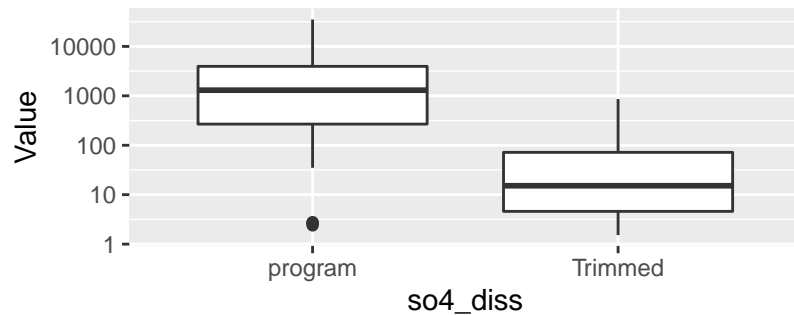
MT\_USGS



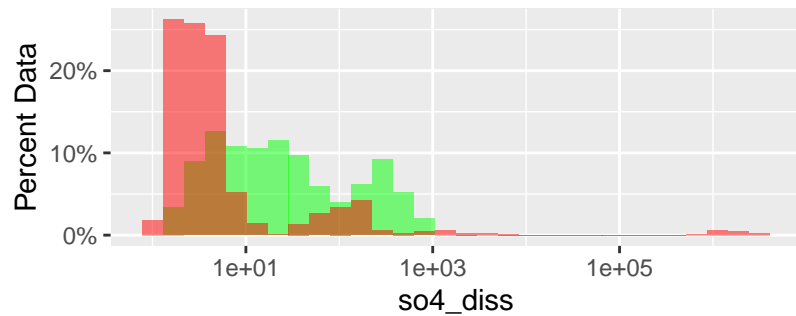
WY\_USGS



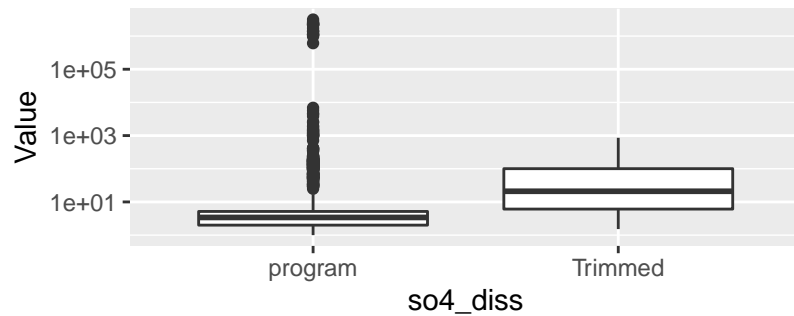
WY\_USGS



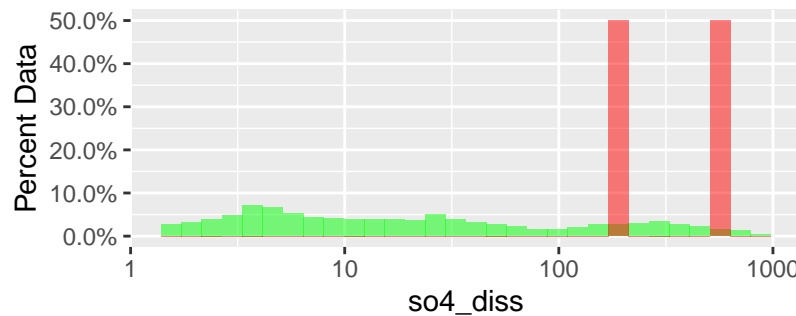
CO\_USGS



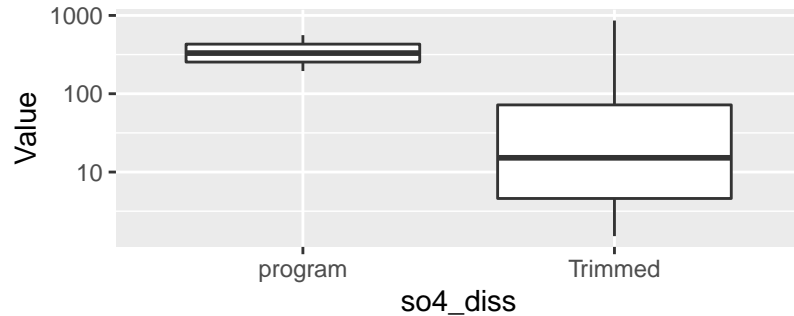
CO\_USGS



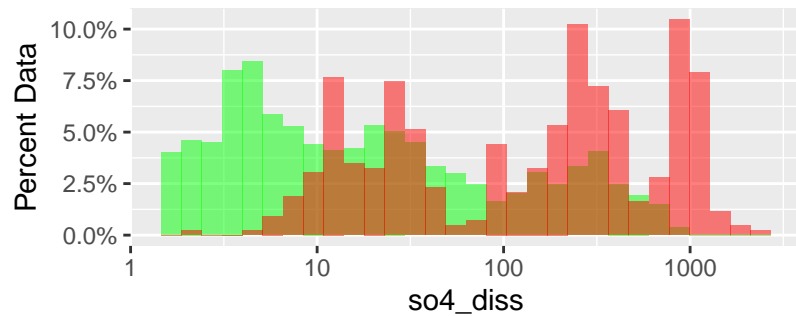
NE\_USGS



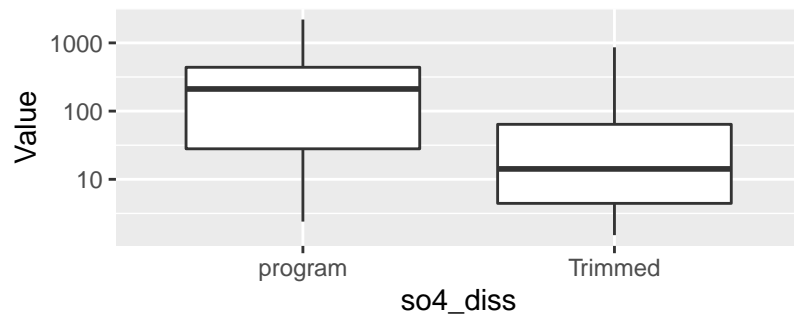
NE\_USGS



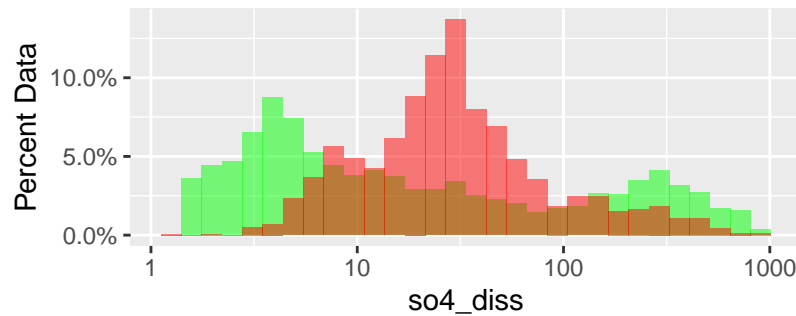
OK\_USGS



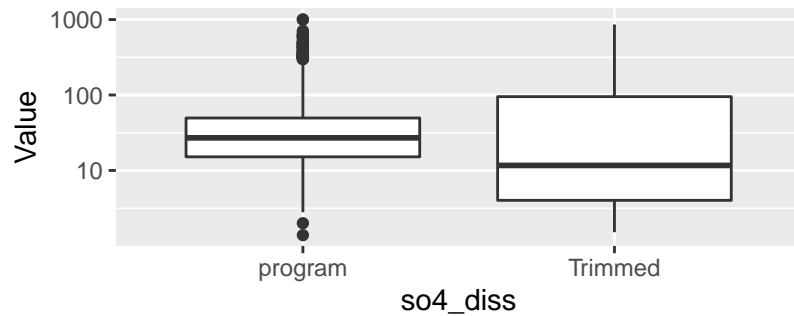
OK\_USGS



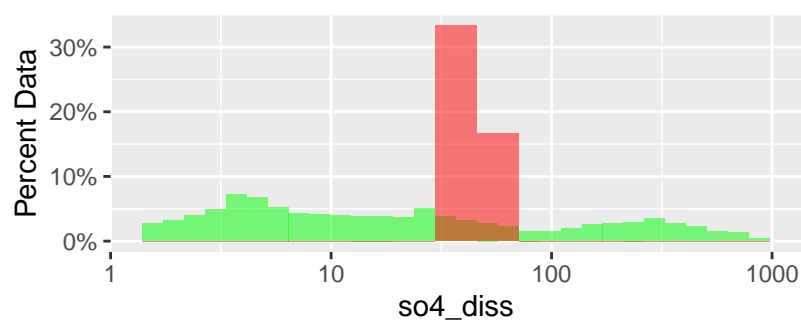
TX\_USGS



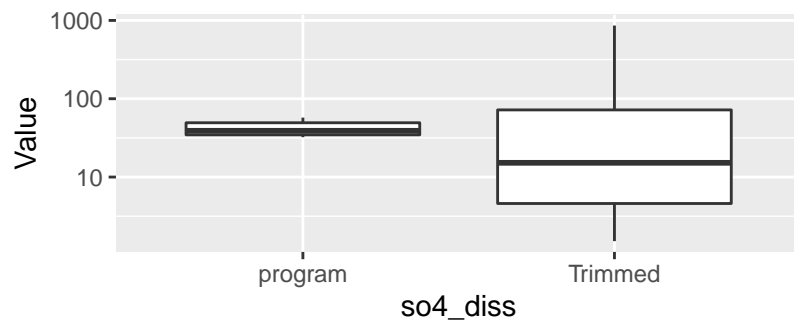
TX\_USGS



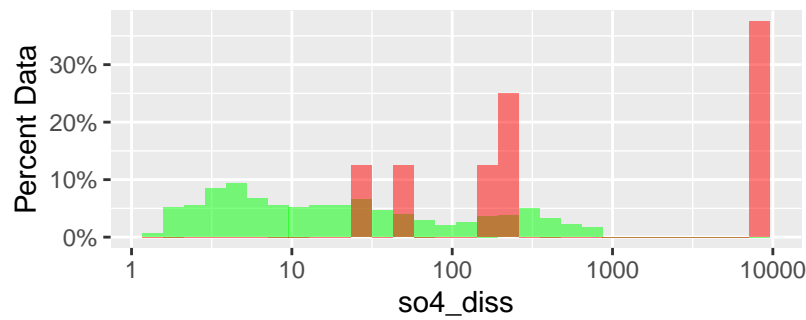
NM\_USGS



NM\_USGS



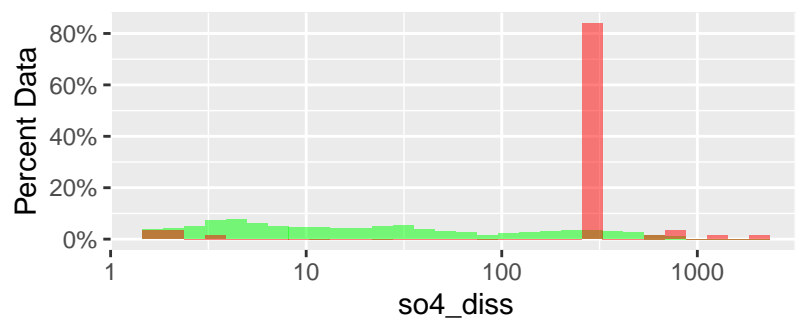
UT\_USGS



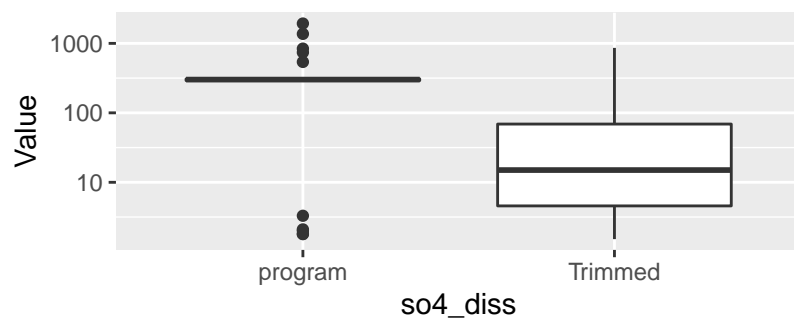
UT\_USGS



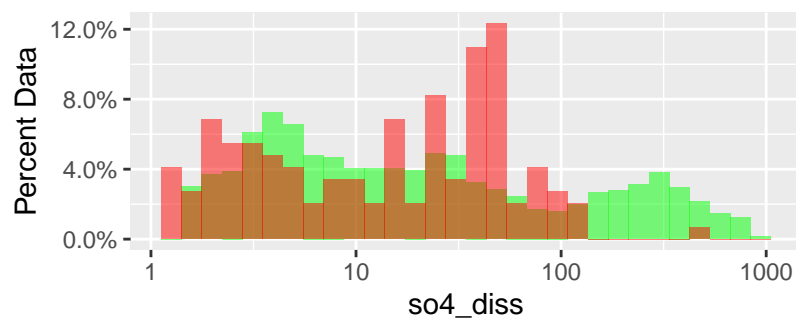
NV\_USGS



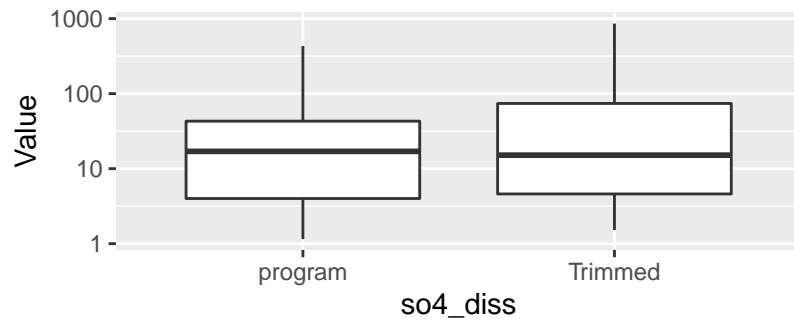
NV\_USGS



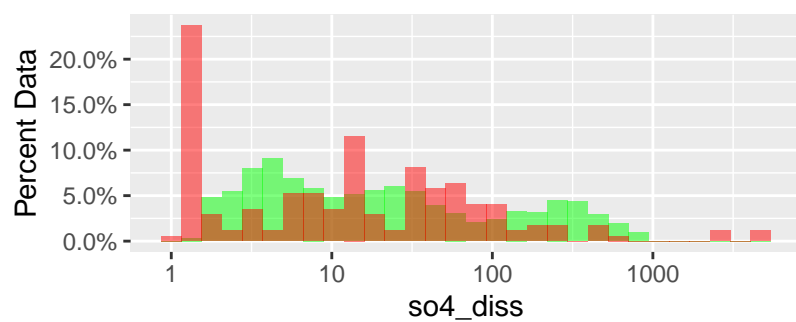
CA\_USGS



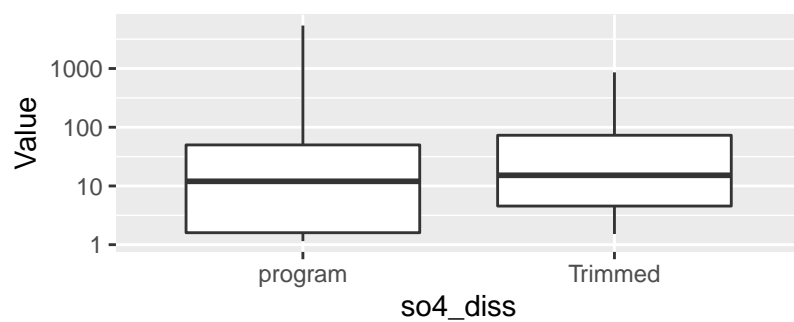
CA\_USGS

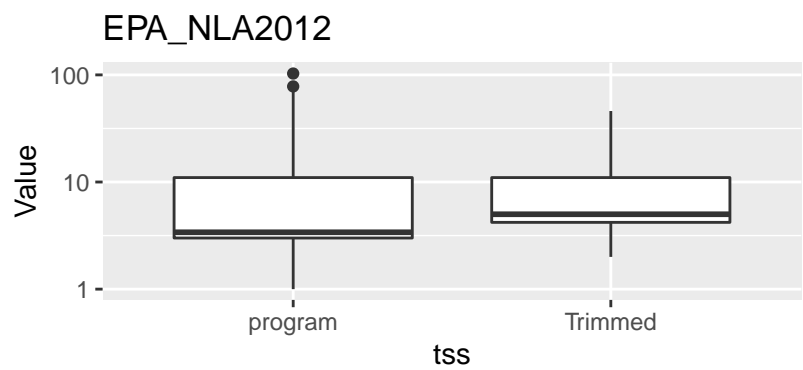
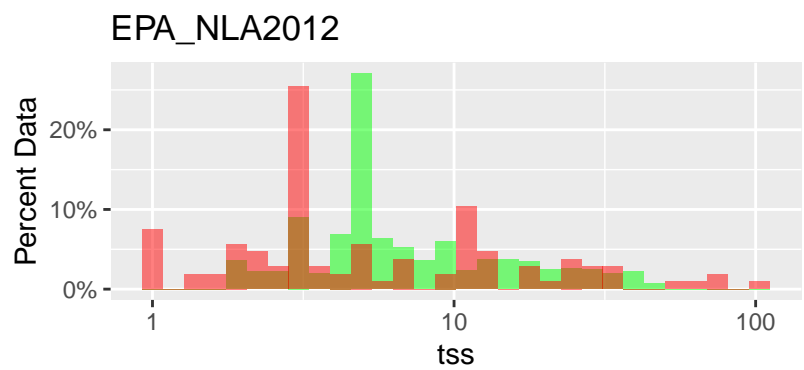
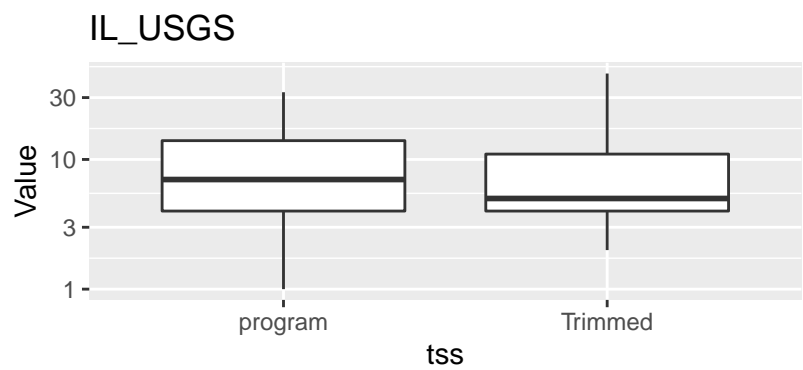
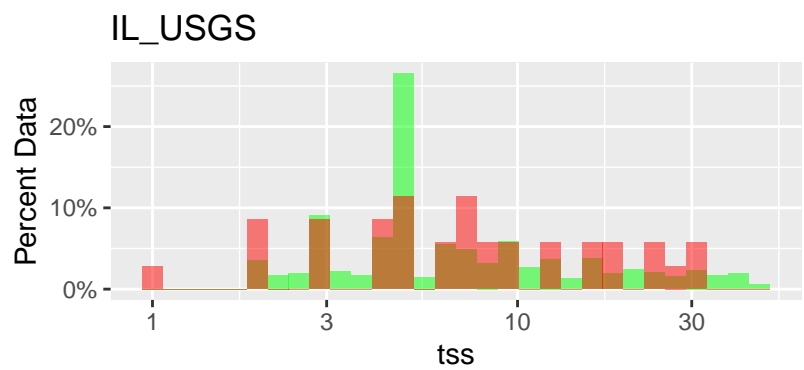
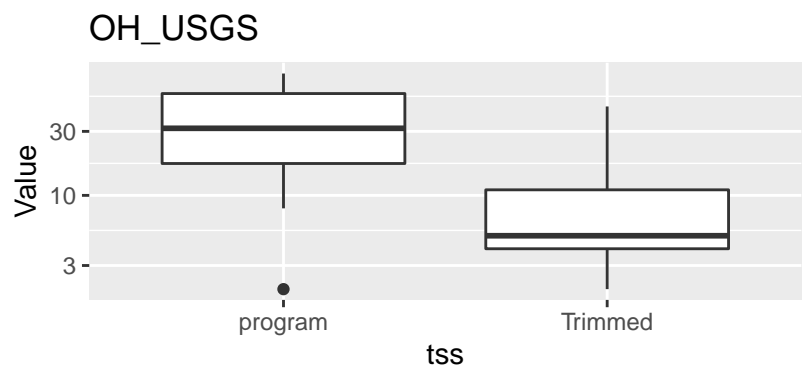
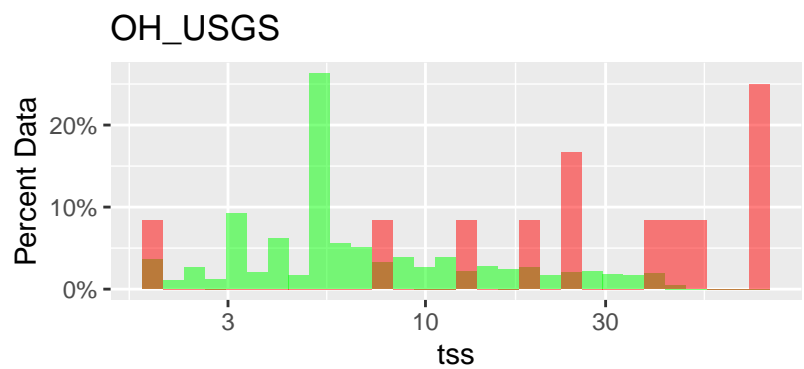
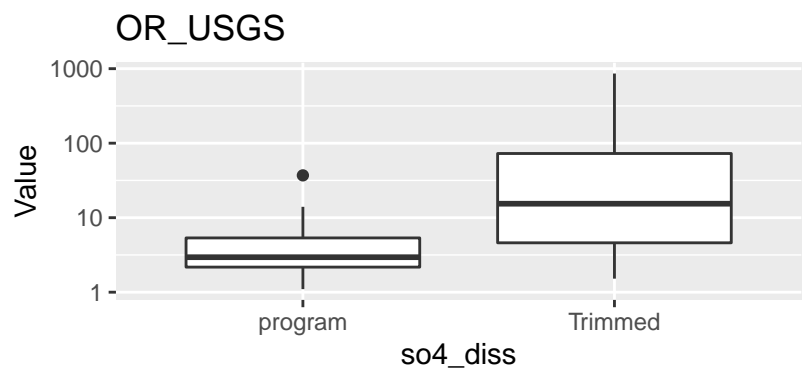
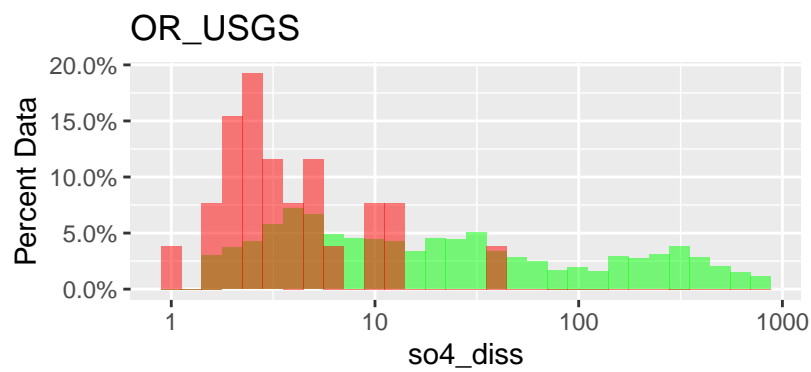
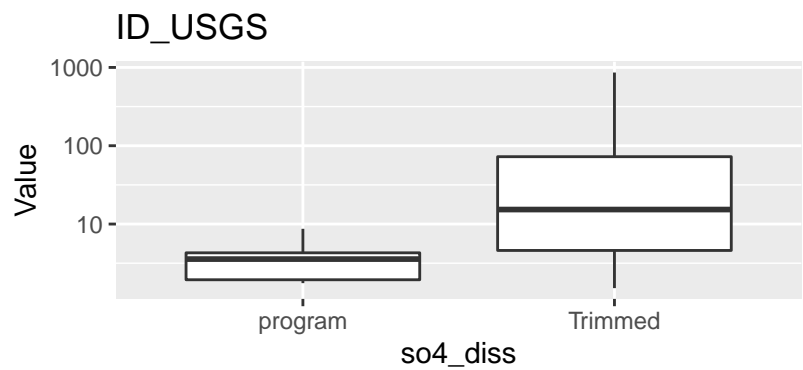
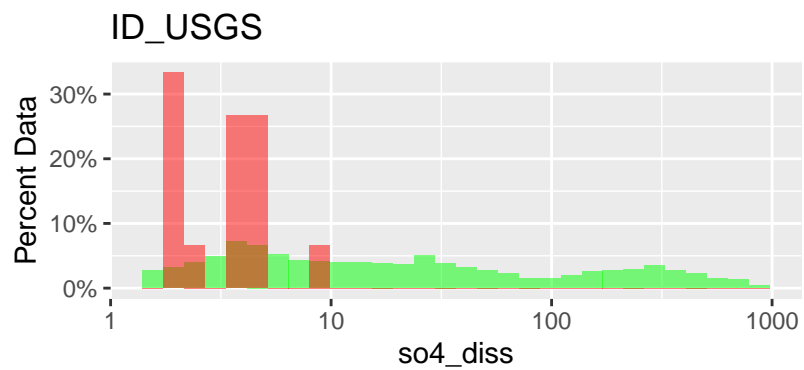


WA\_USGS

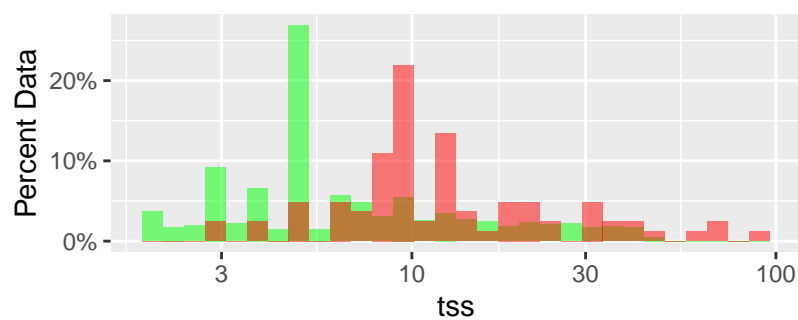


WA\_USGS

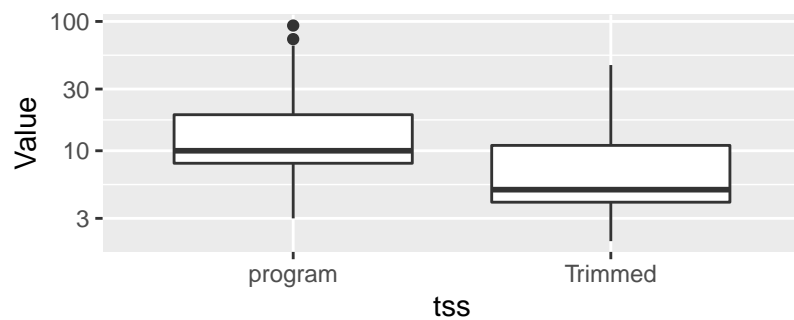




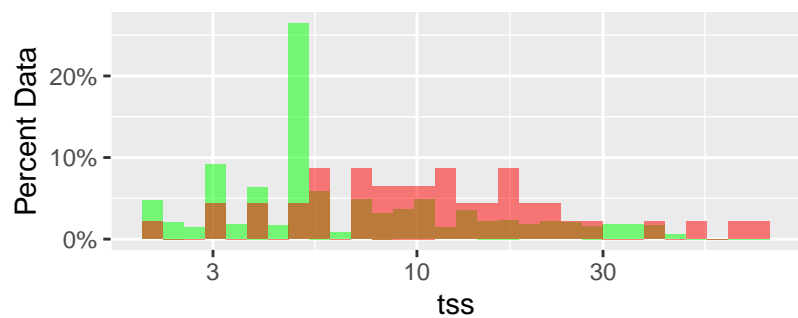
KS\_USGS



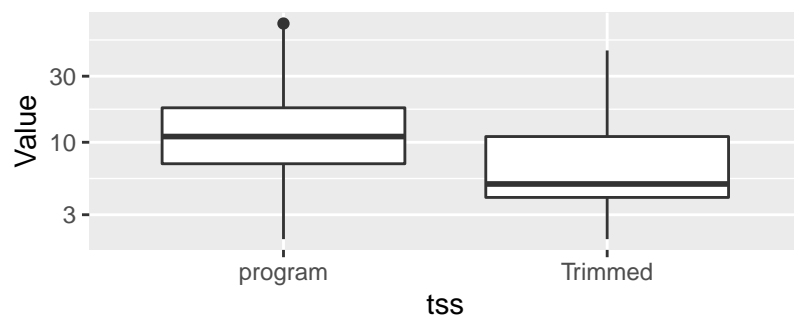
KS\_USGS



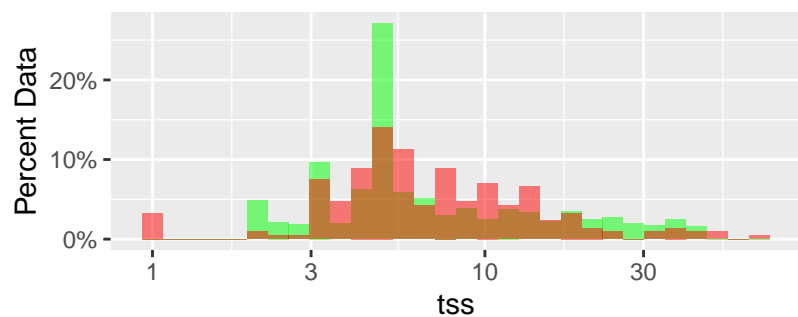
NC\_USGS



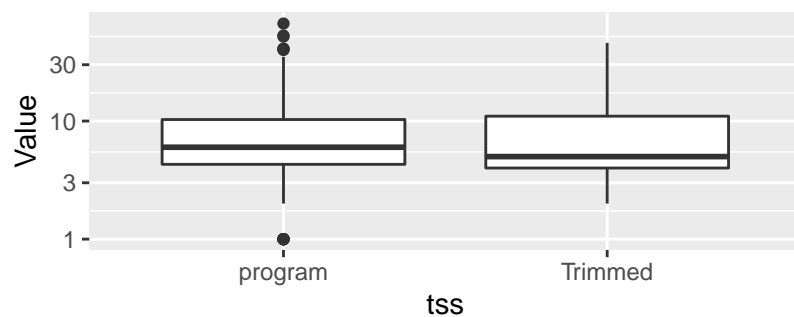
NC\_USGS



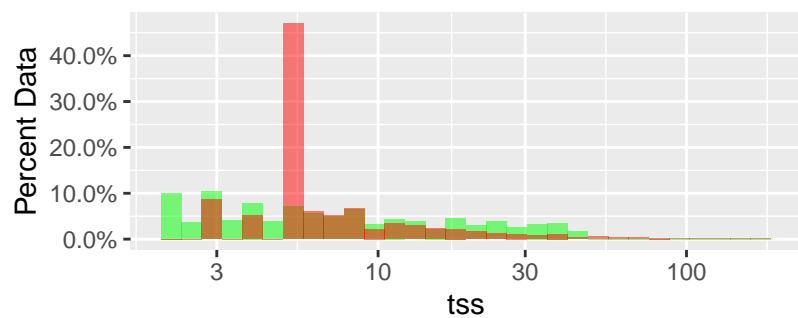
GA\_USGS



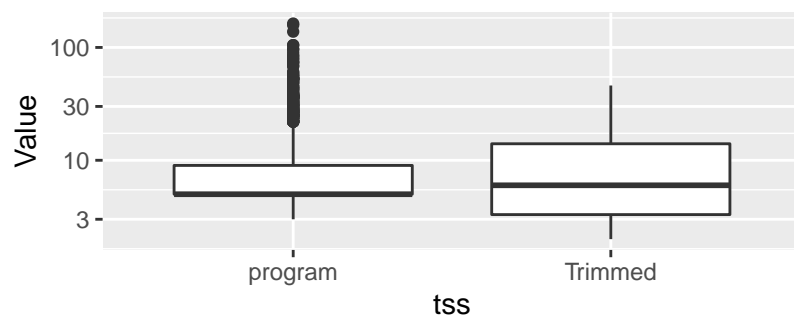
GA\_USGS



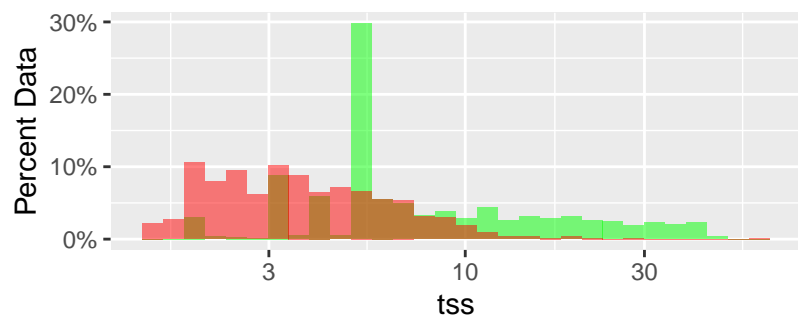
FL\_DEP\_FWMP



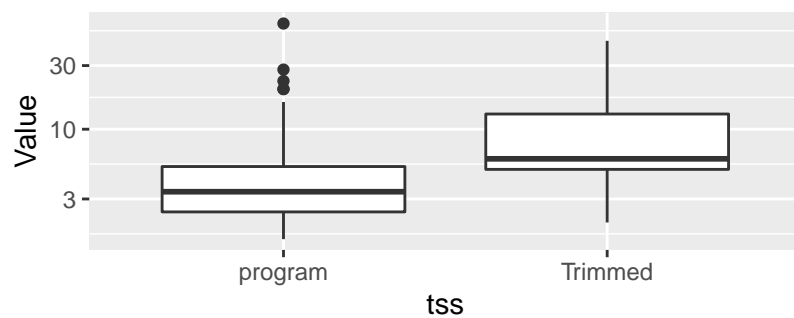
FL\_DEP\_FWMP



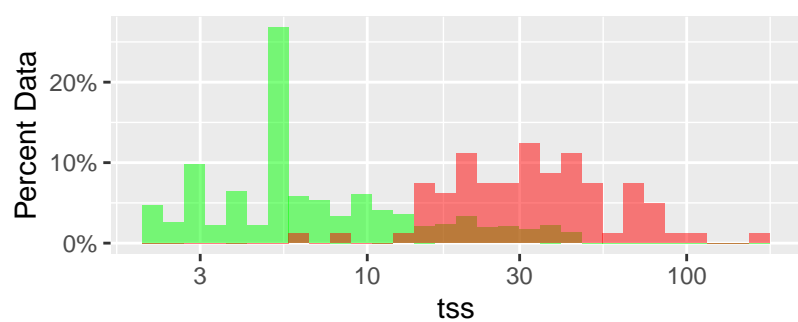
FL\_Seminole



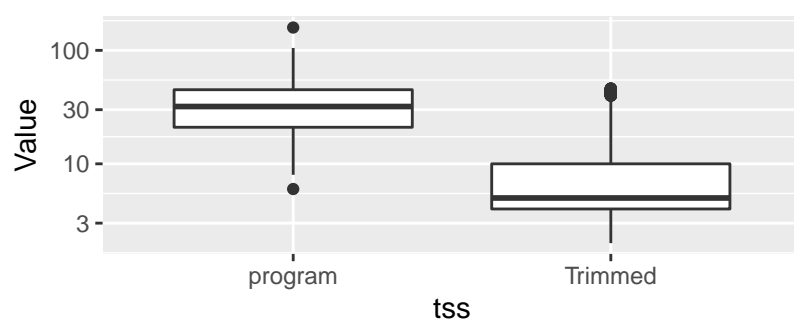
FL\_Seminole



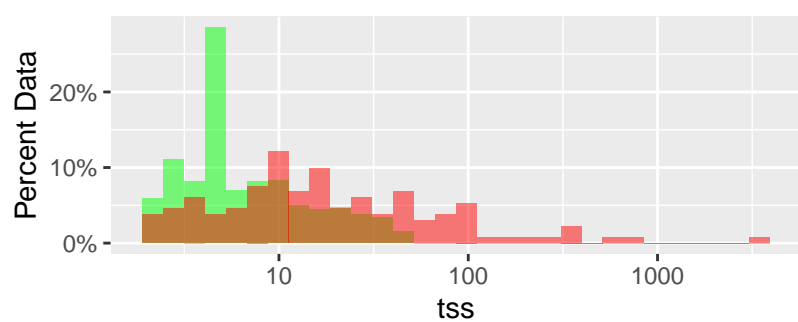
LA\_USGS



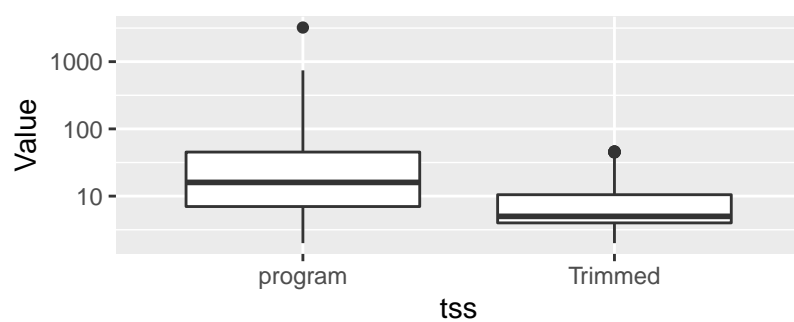
LA\_USGS



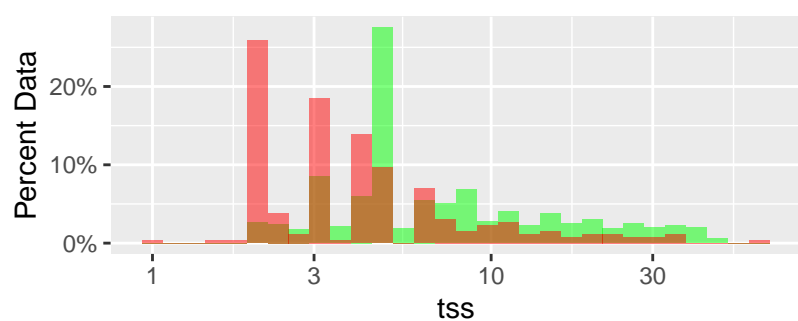
ND\_USGS



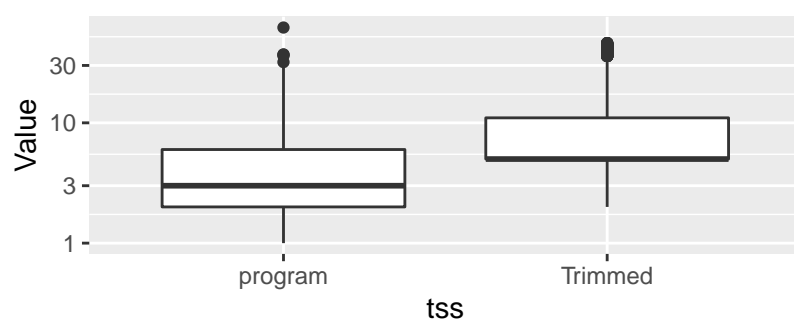
ND\_USGS



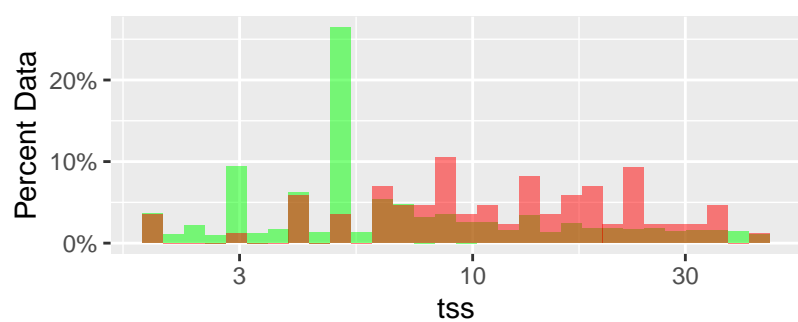
CO\_USGS



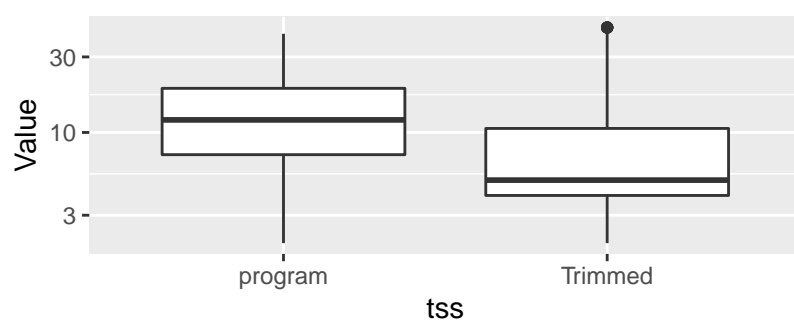
CO\_USGS



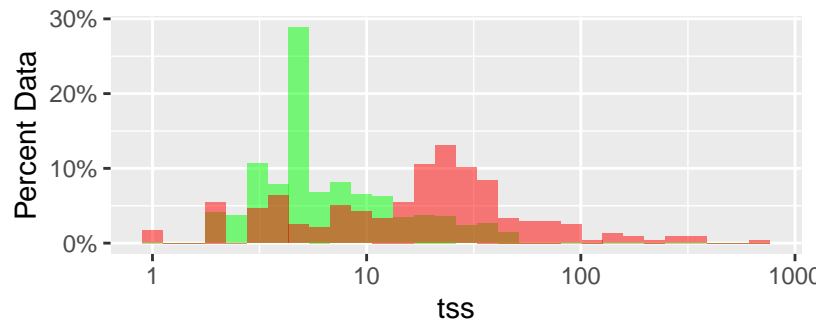
OK\_USGS



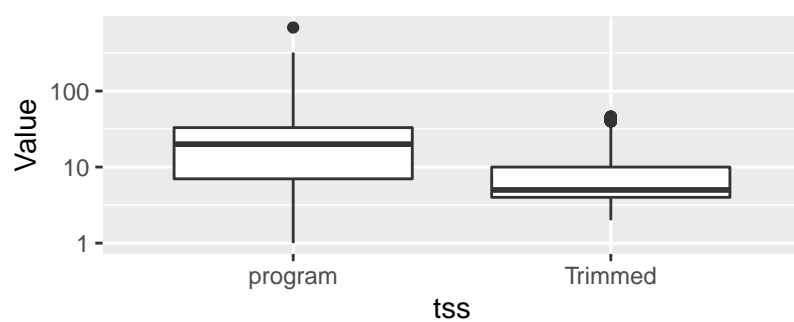
OK\_USGS



TX\_USGS

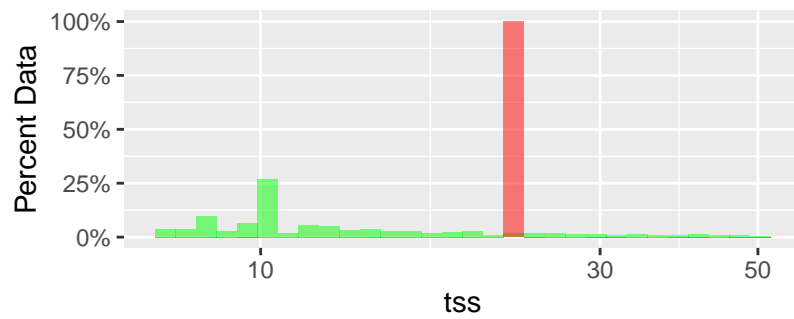


TX\_USGS

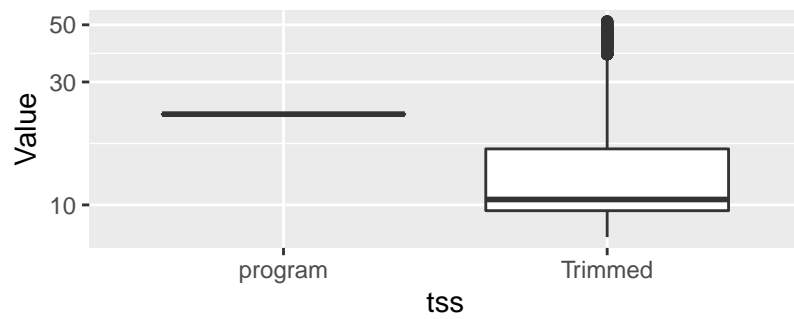




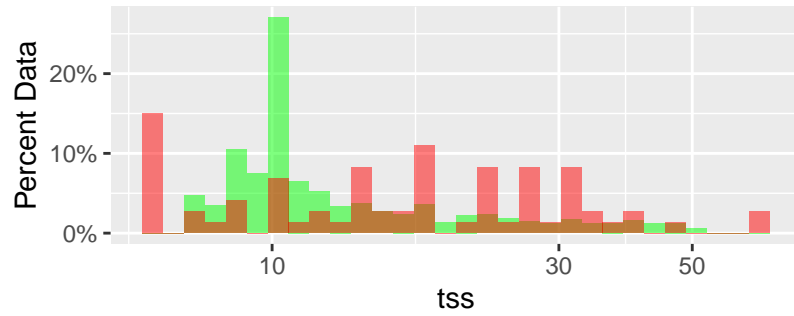
NV\_USGS



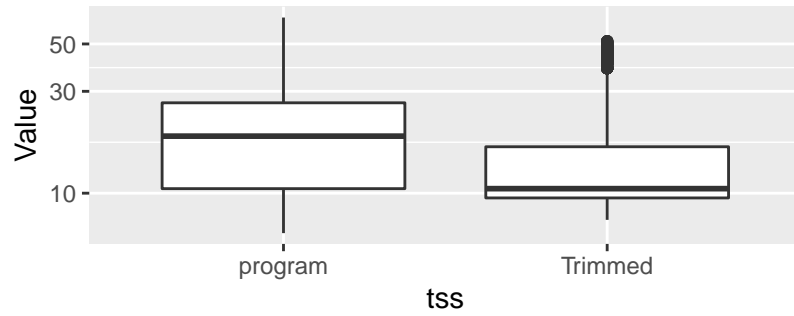
NV\_USGS



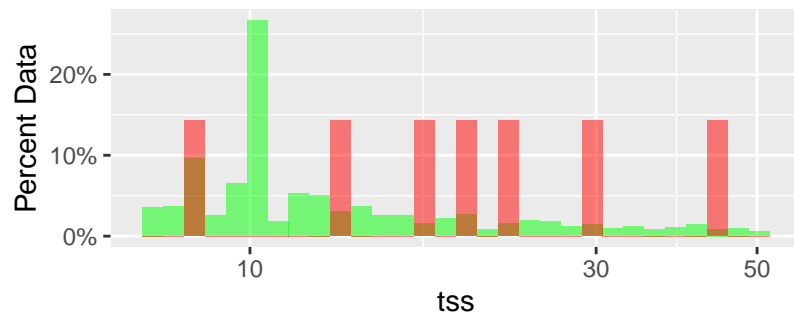
WA\_USGS



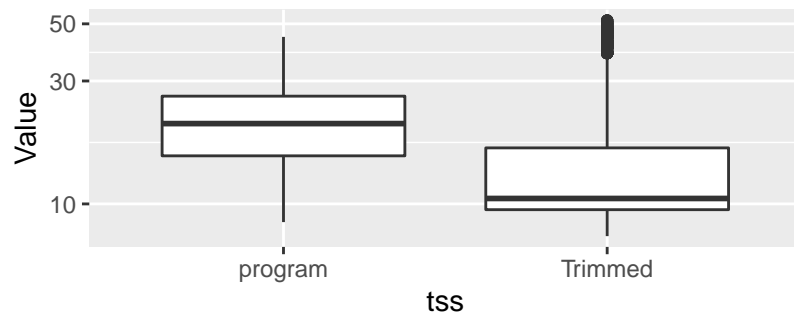
WA\_USGS



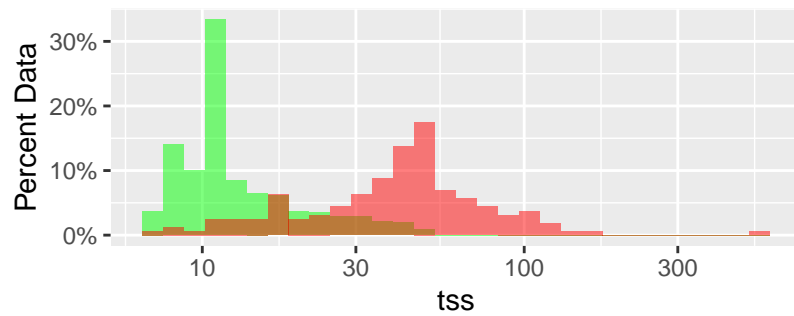
OR\_USGS



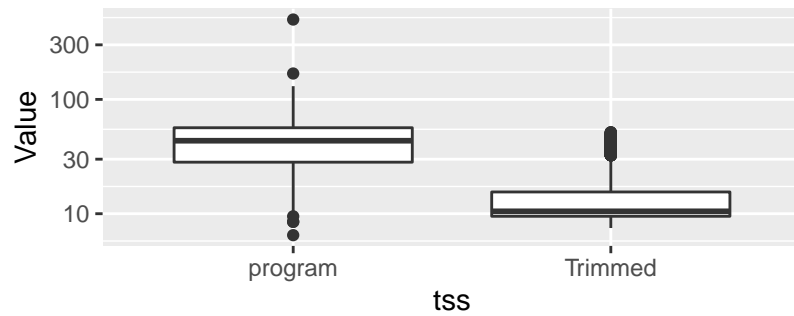
OR\_USGS



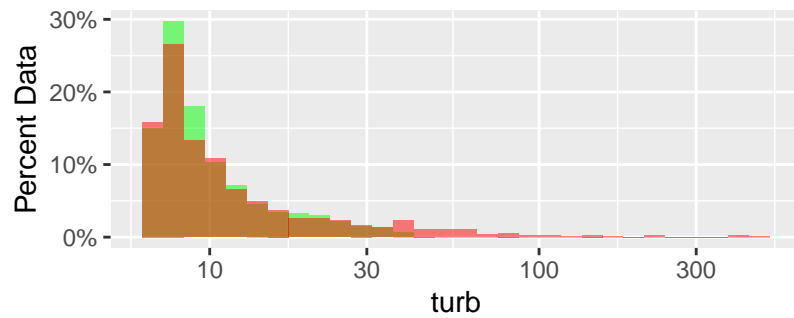
CA\_USGS



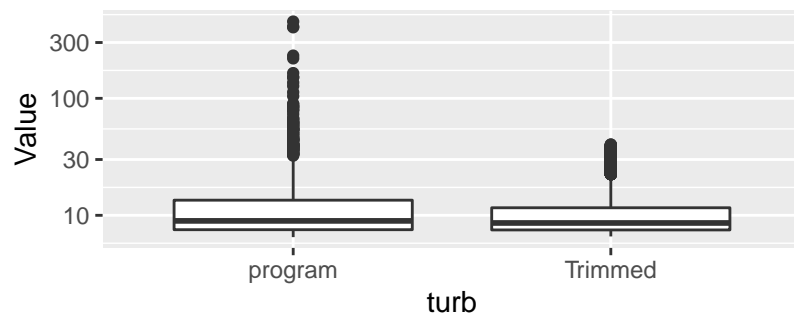
CA\_USGS



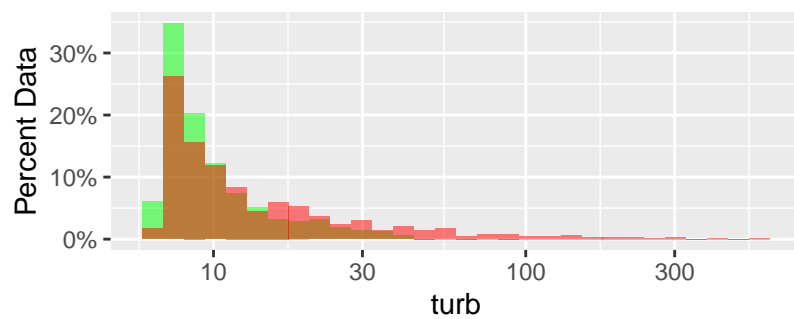
EPA\_NLA2012



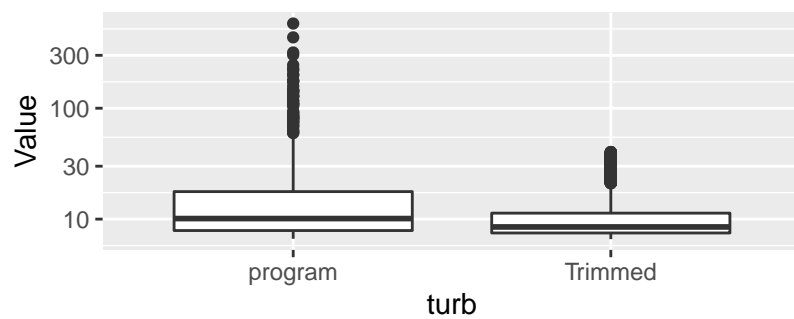
EPA\_NLA2012



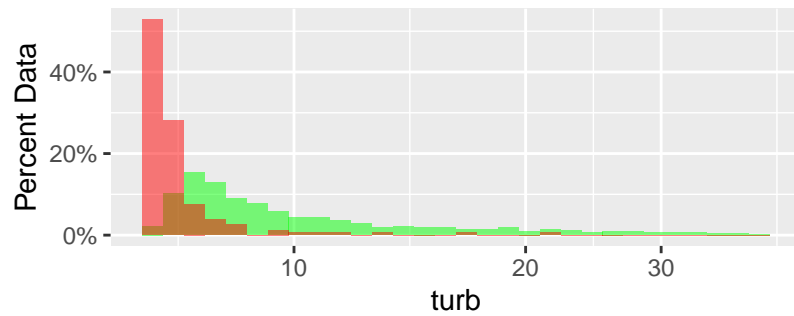
EPA\_NLA2007



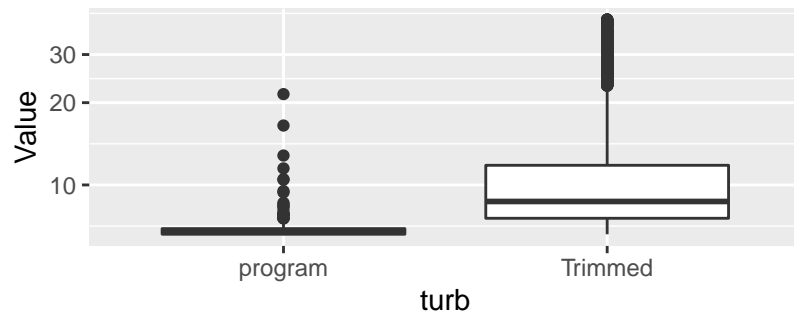
EPA\_NLA2007



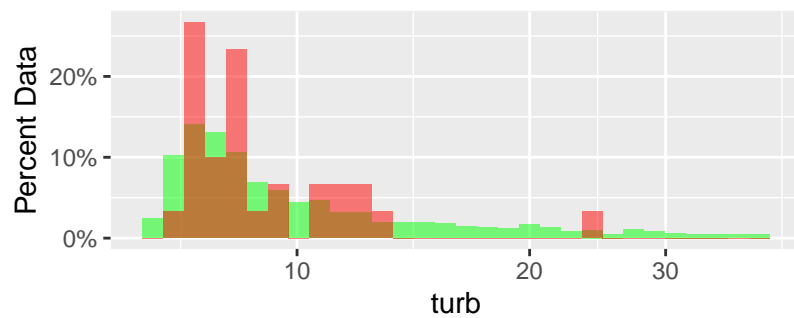
OH\_USGS



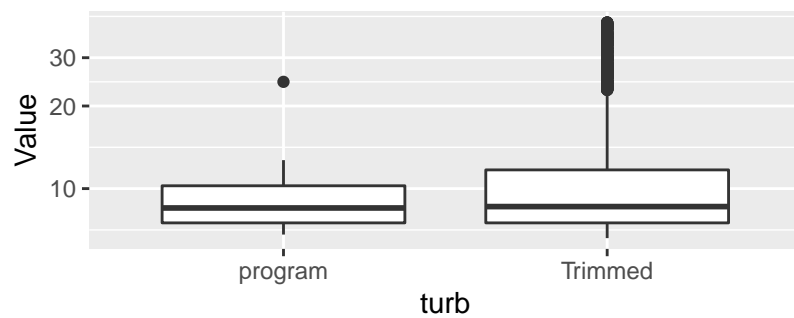
OH\_USGS



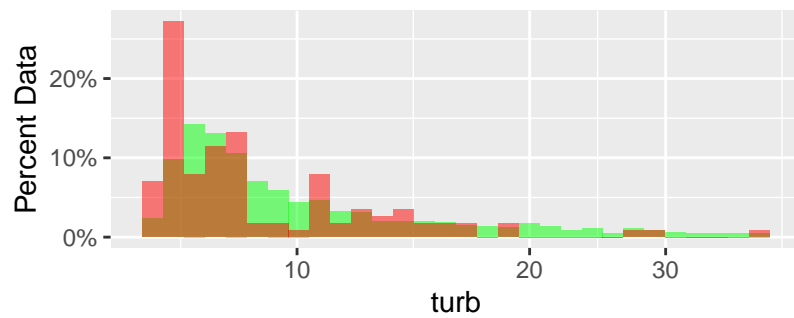
IL\_USGS



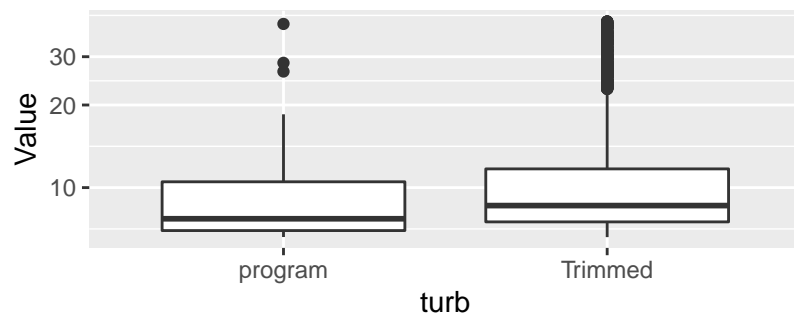
IL\_USGS



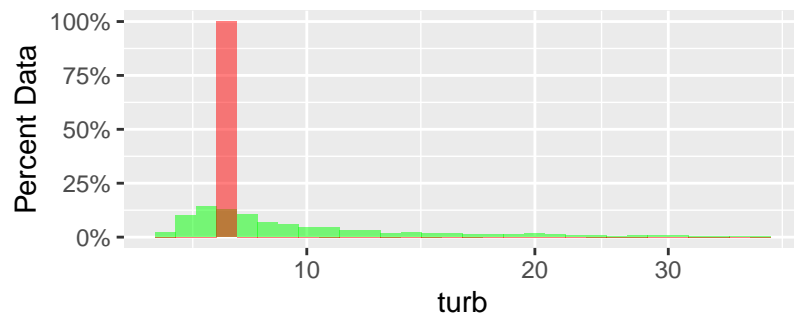
KS\_USGS



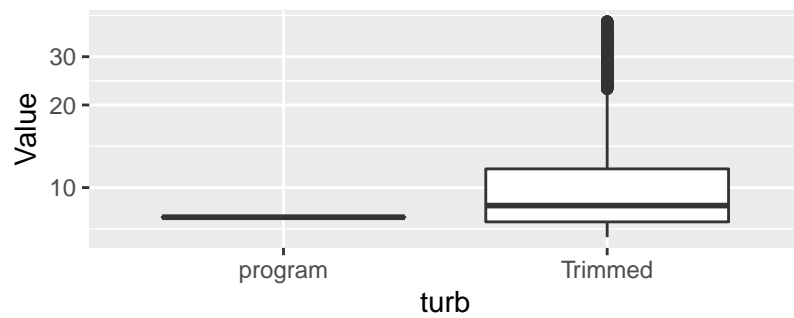
KS\_USGS



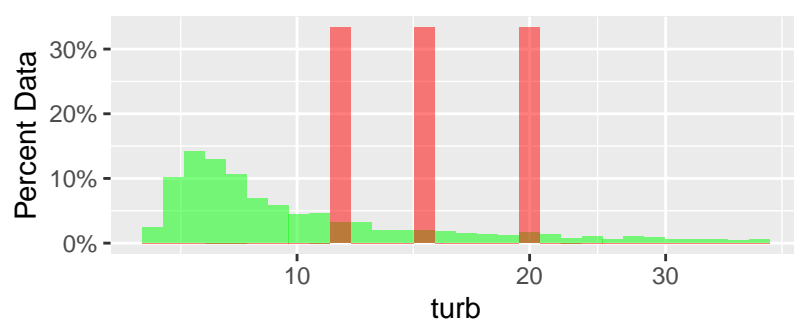
SD\_USGS



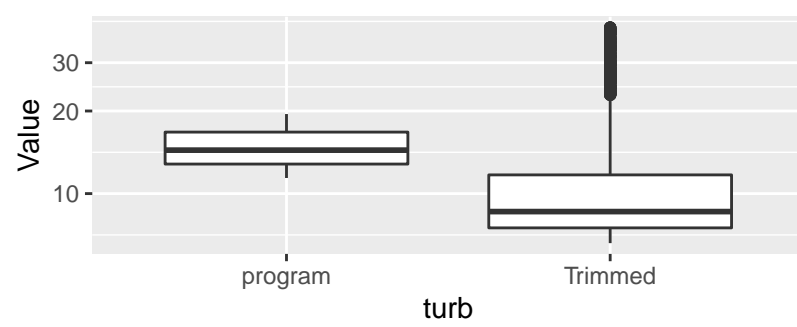
SD\_USGS



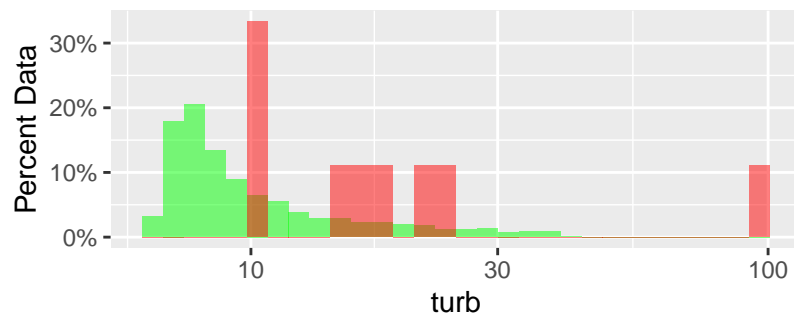
IA\_USGS



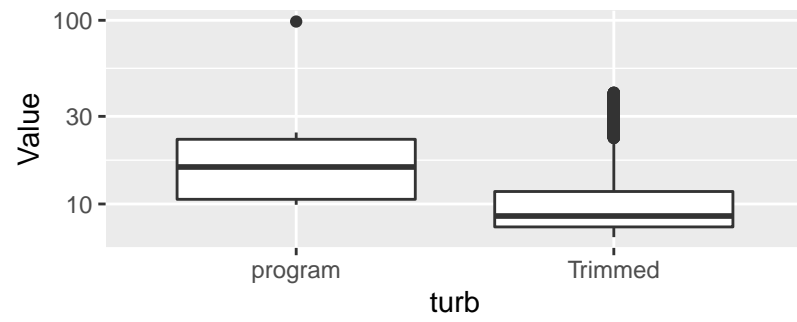
IA\_USGS



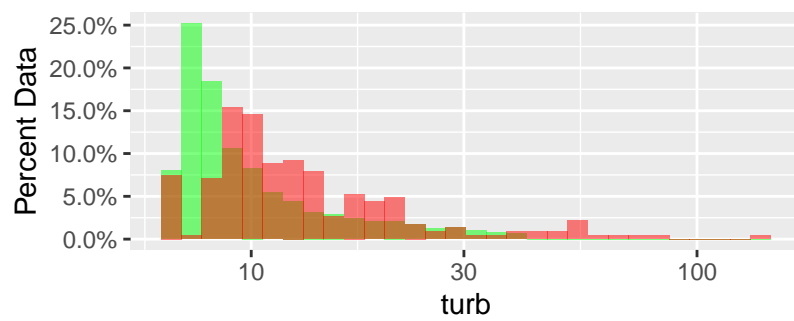
NC\_USGS



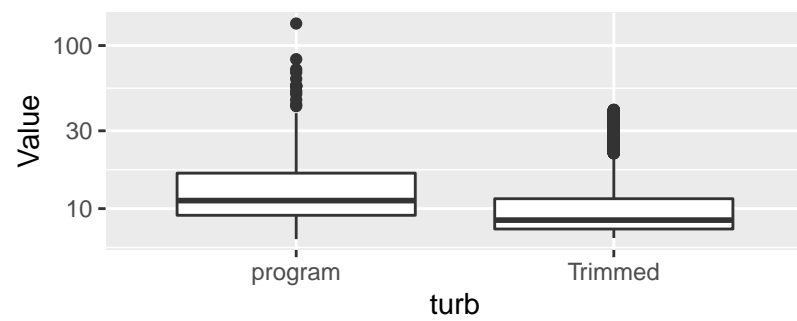
NC\_USGS



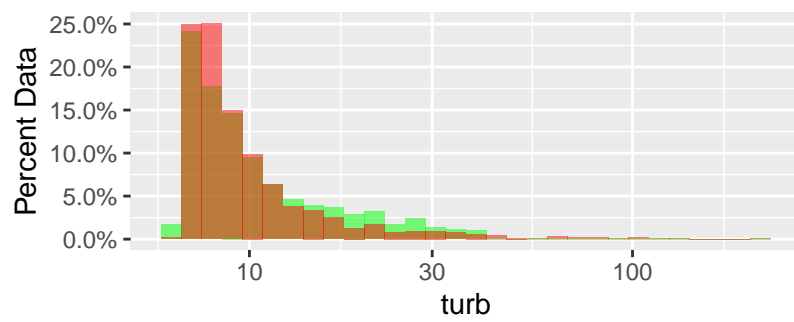
GA\_USGS



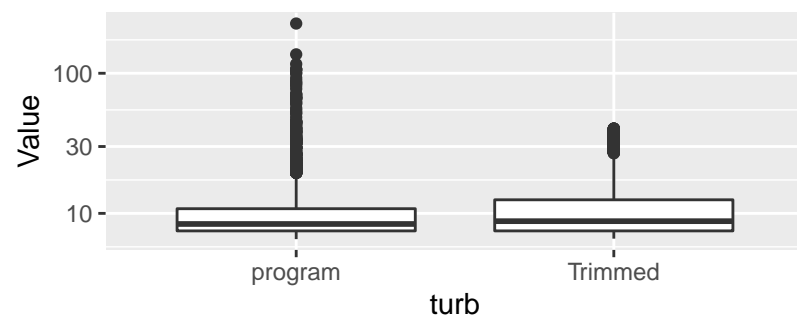
GA\_USGS



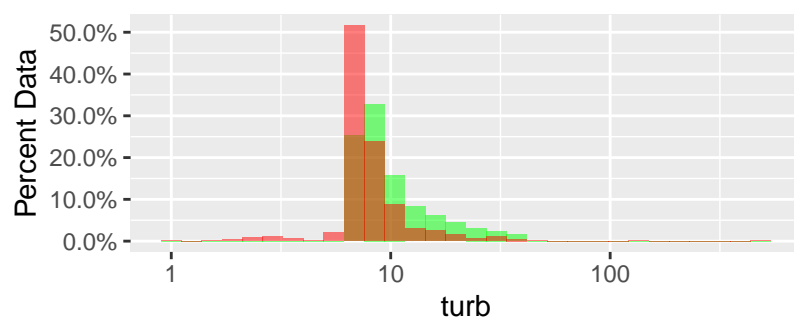
FL\_DEP\_FWMP



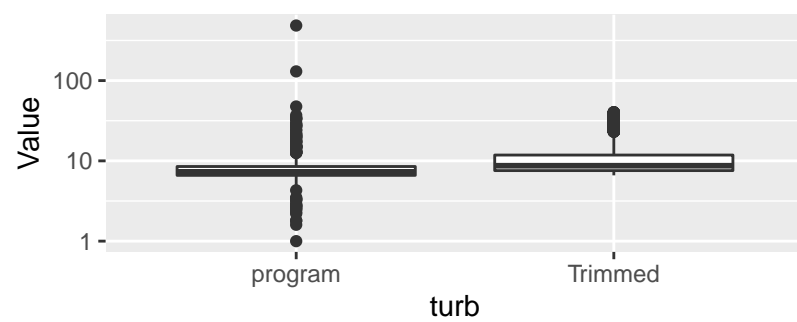
FL\_DEP\_FWMP



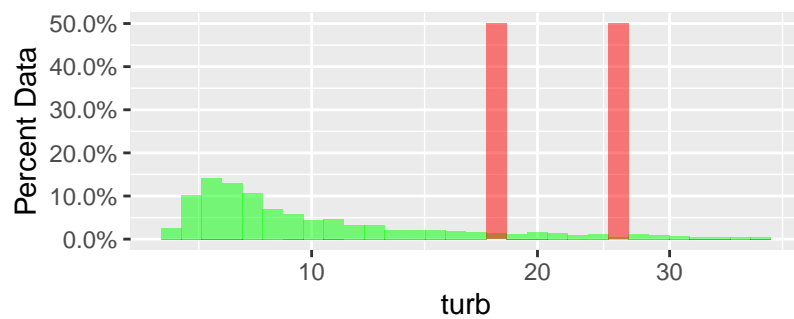
FL\_Seminole



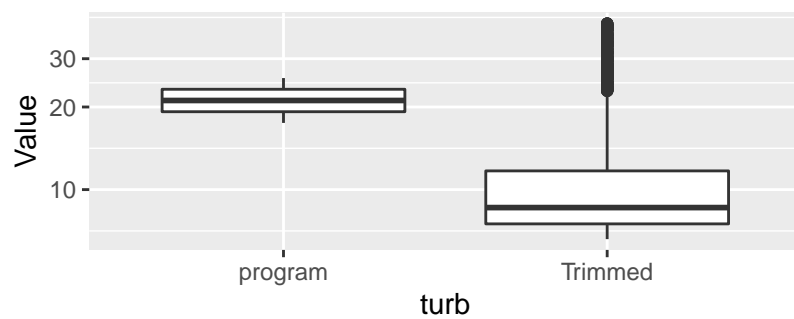
FL\_Seminole



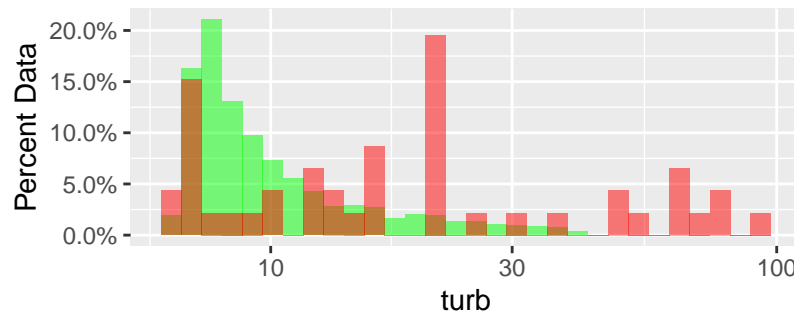
TN\_USGS



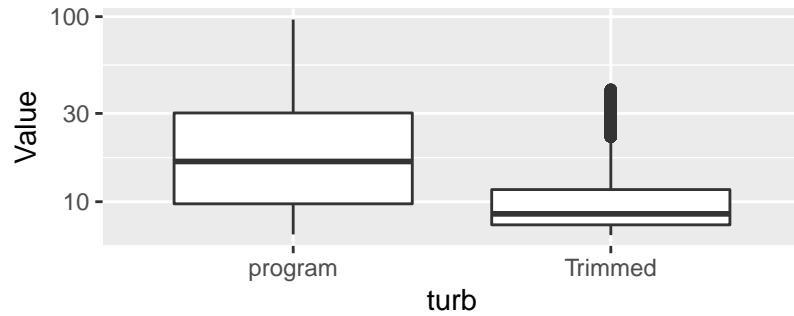
TN\_USGS



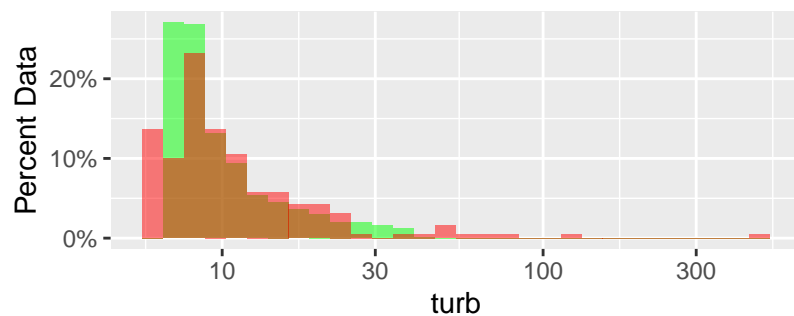
LA\_USGS



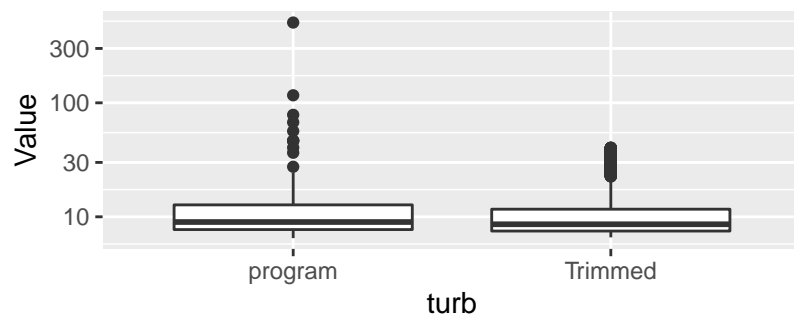
LA\_USGS



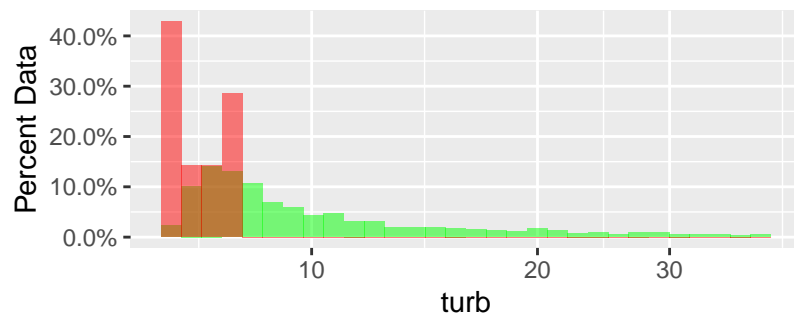
ND\_USGS



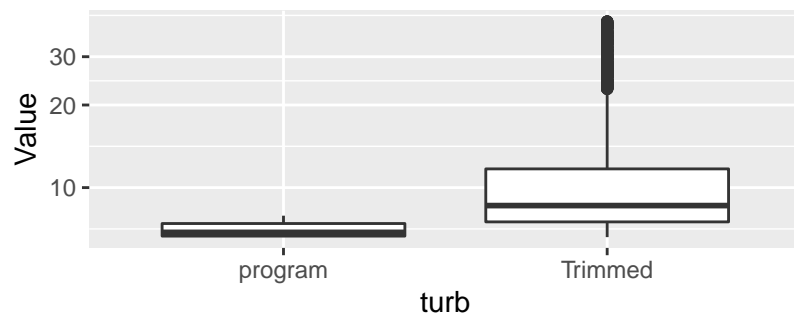
ND\_USGS



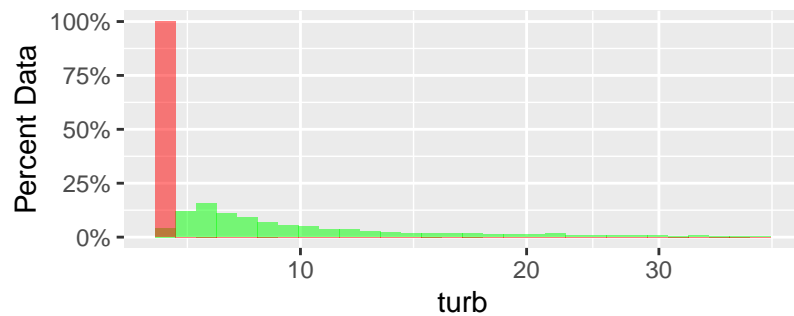
MT\_USGS



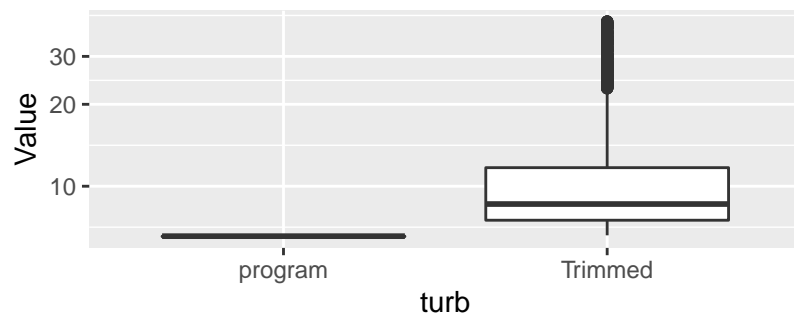
MT\_USGS



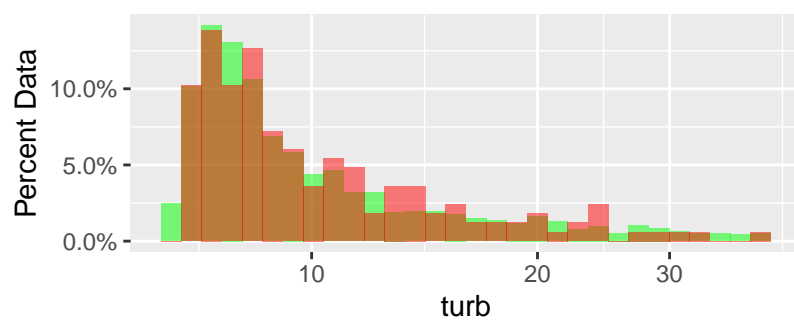
WY\_USGS



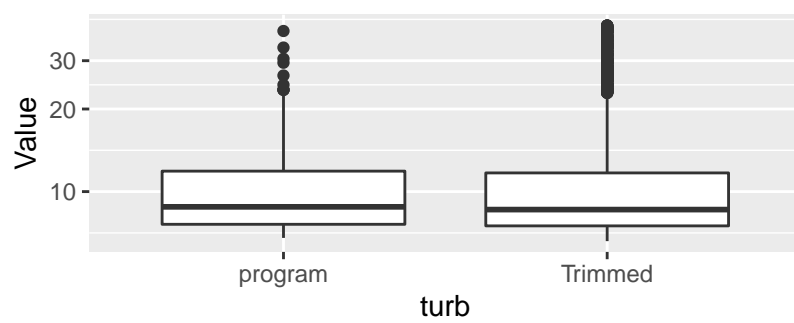
WY\_USGS



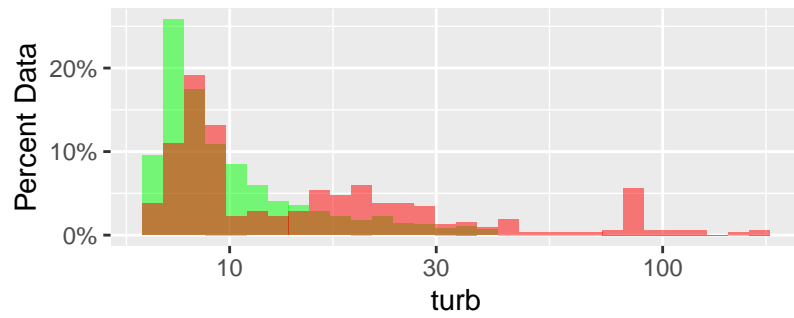
CO\_USGS



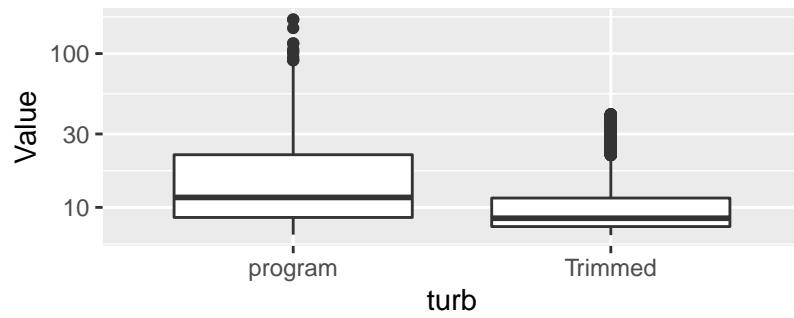
CO\_USGS



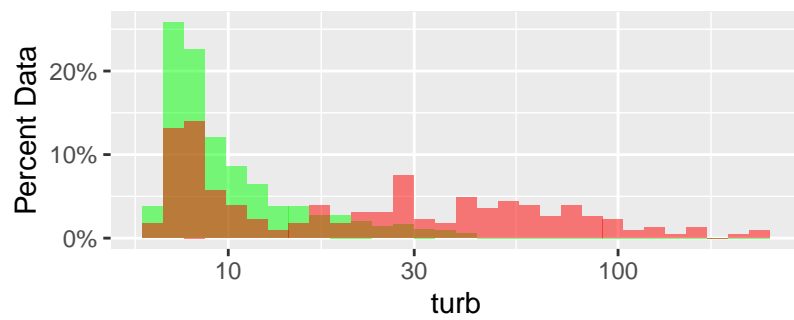
OK\_USGS



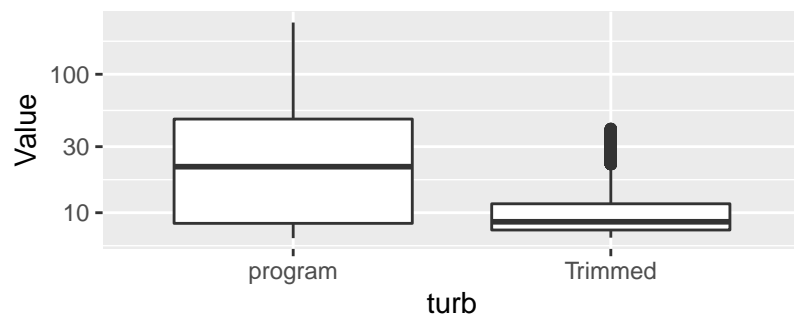
OK\_USGS



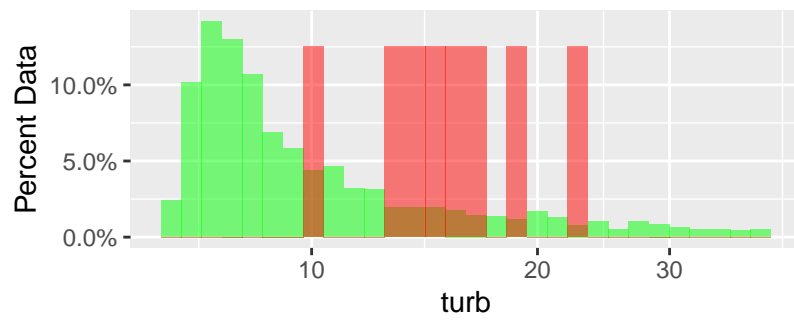
TX\_USGS



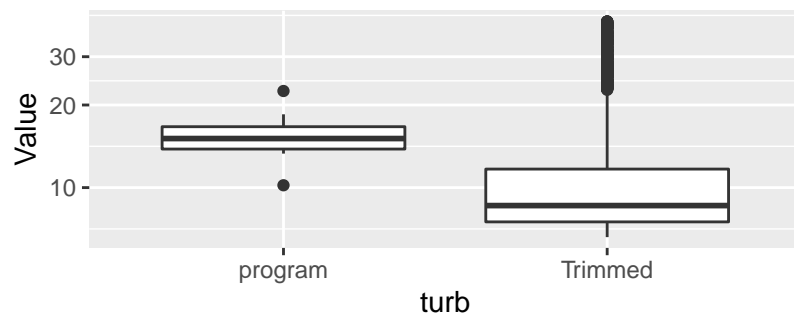
TX\_USGS



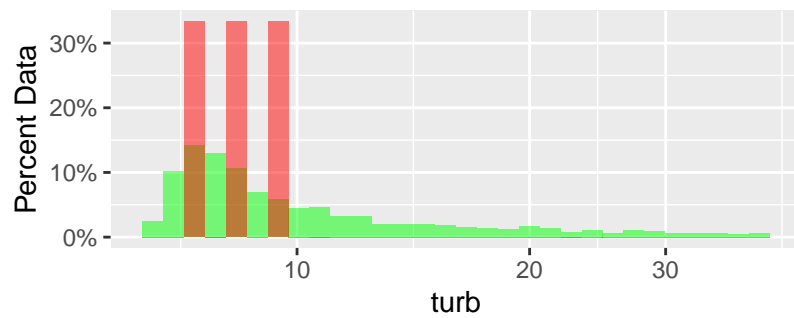
NM\_USGS



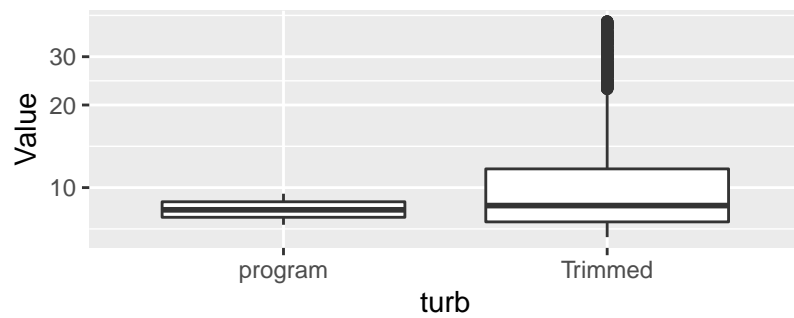
NM\_USGS



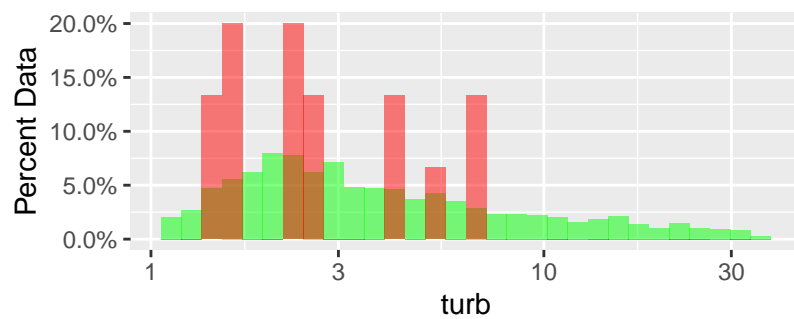
UT\_USGS



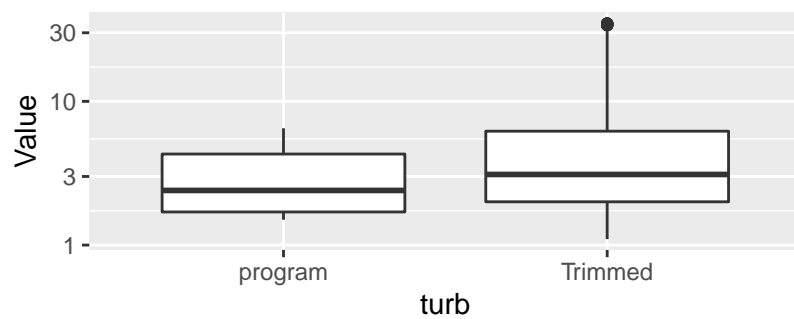
UT\_USGS



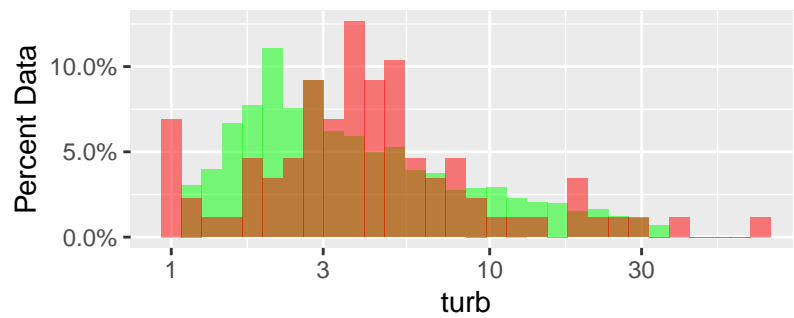
NV\_USGS



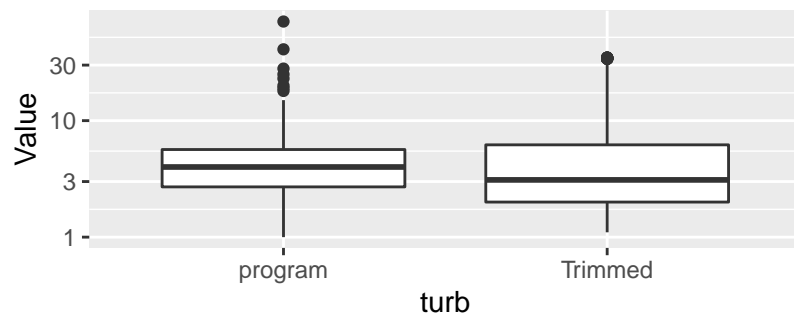
NV\_USGS



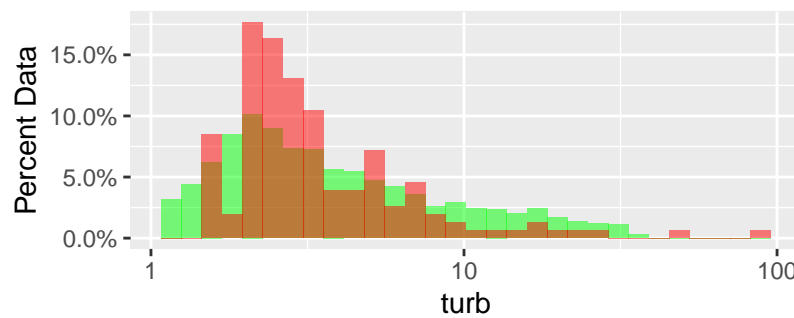
CA\_USGS



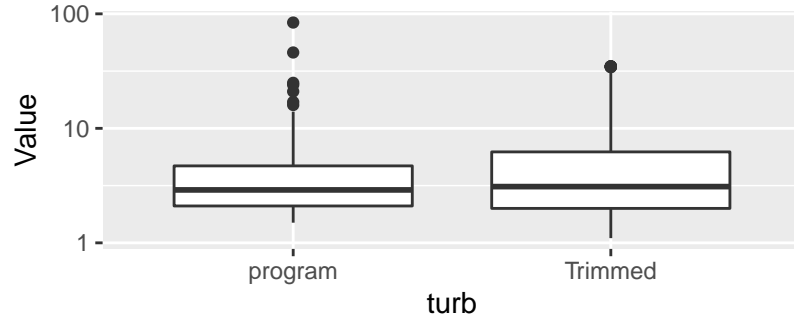
CA\_USGS



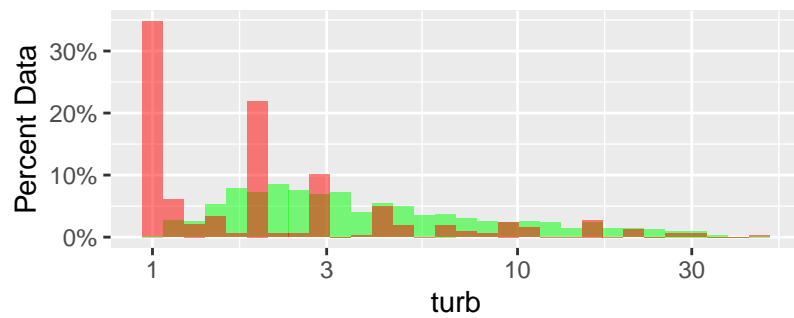
OR\_USGS



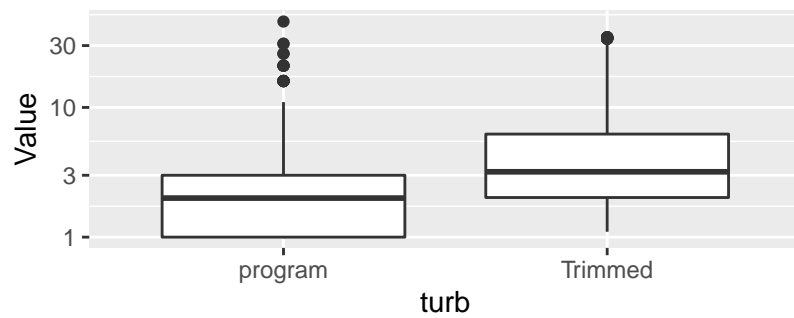
OR\_USGS



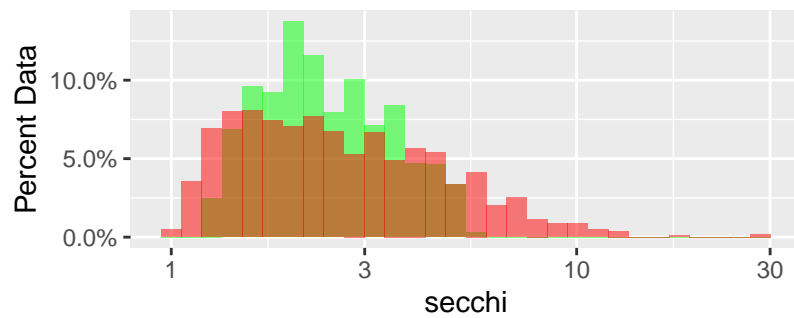
WA\_USGS



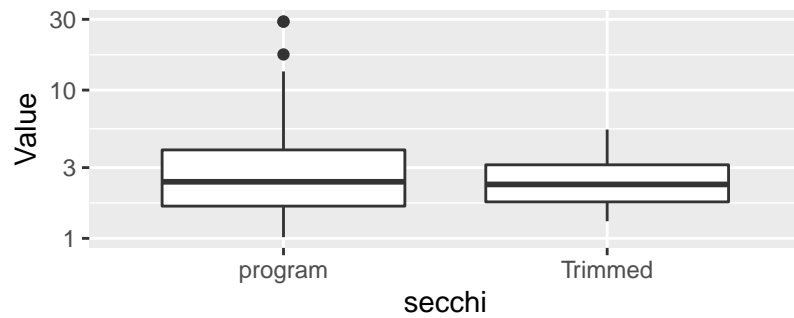
WA\_USGS



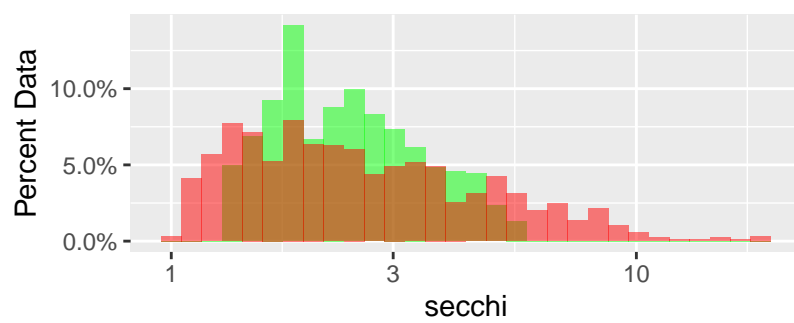
EPA\_NLA2012



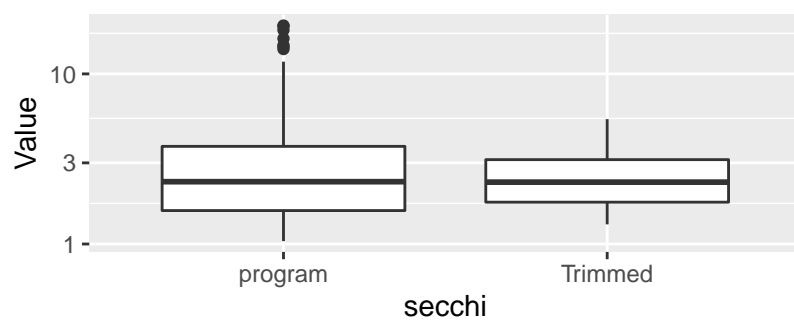
EPA\_NLA2012



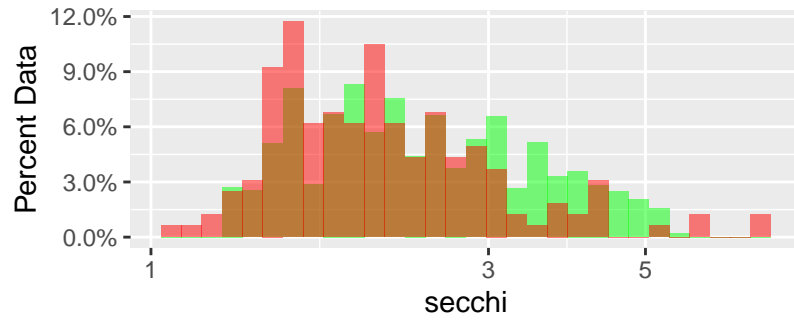
EPA\_NLA2007



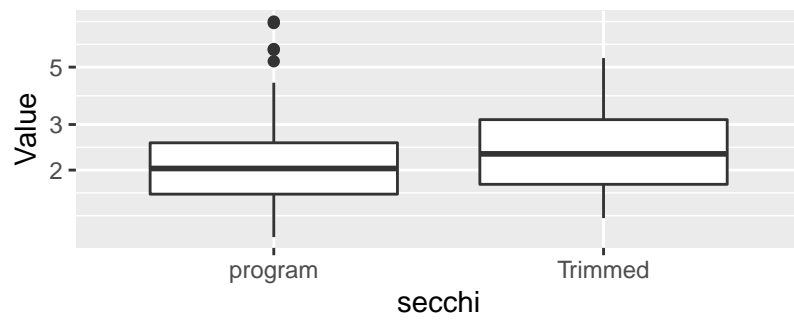
EPA\_NLA2007



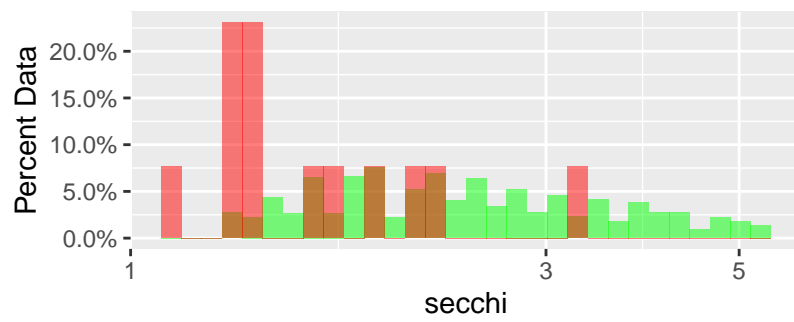
OH\_USGS



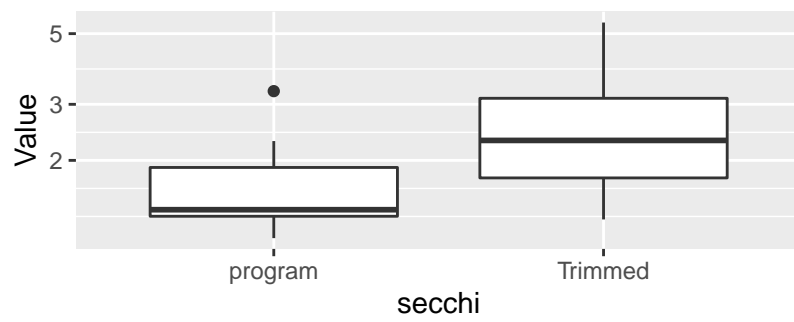
OH\_USGS



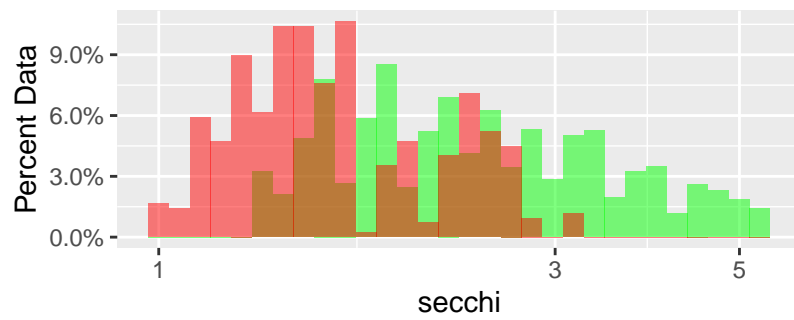
SD\_USGS



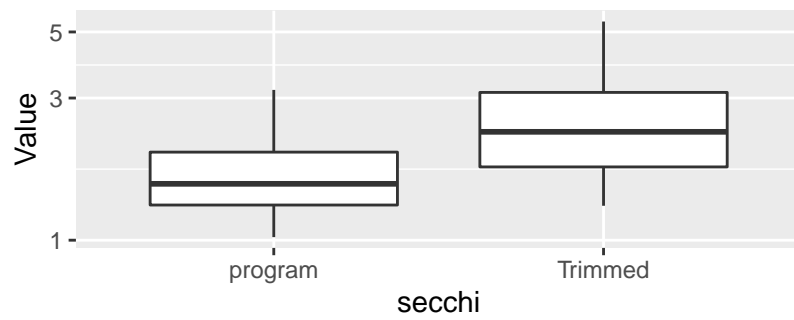
SD\_USGS



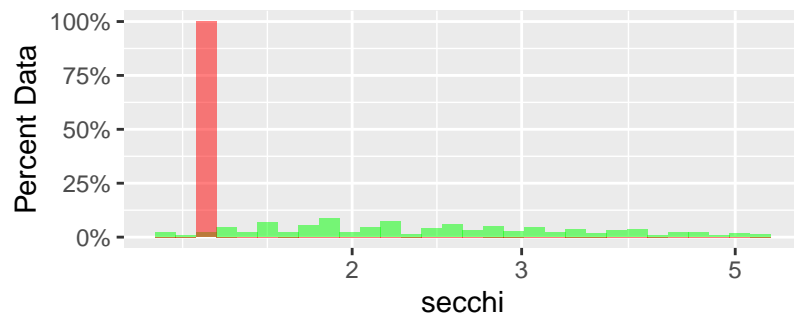
IA\_USGS



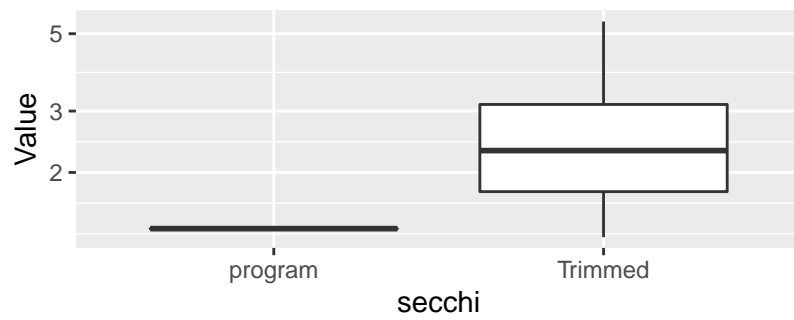
IA\_USGS



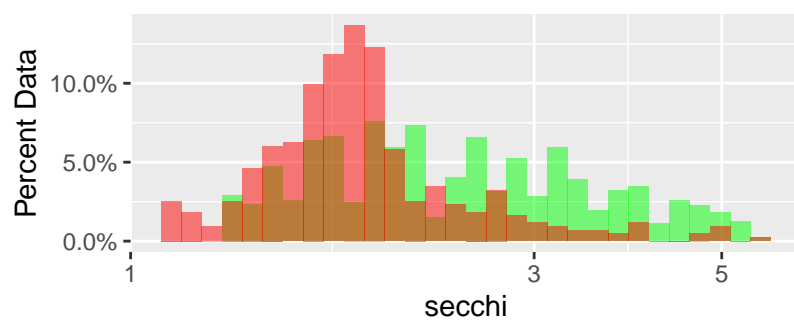
IL\_USGS



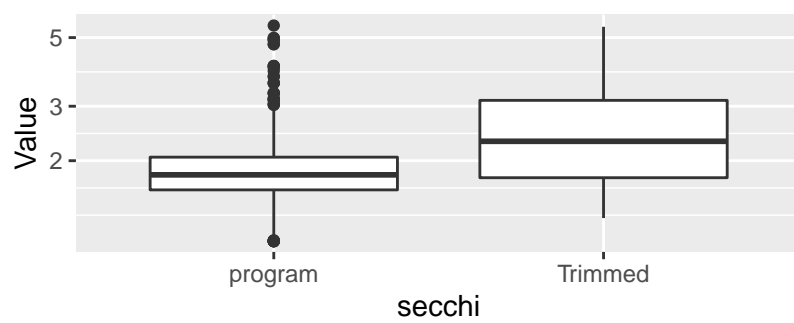
IL\_USGS



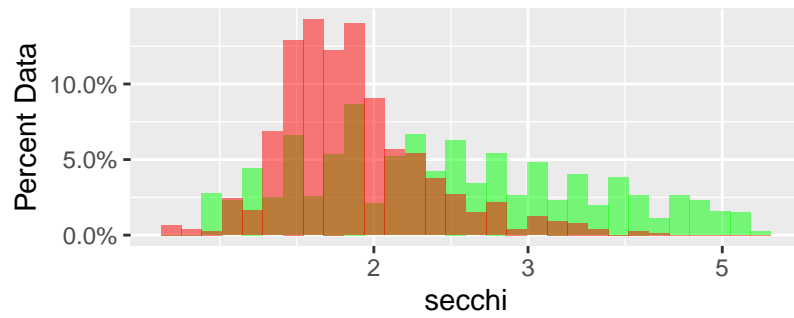
KS\_USGS



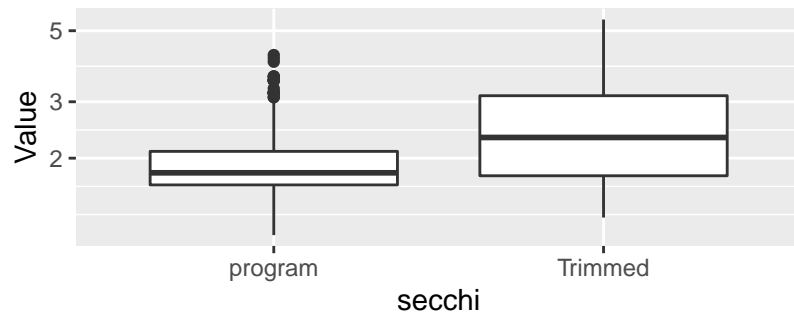
KS\_USGS



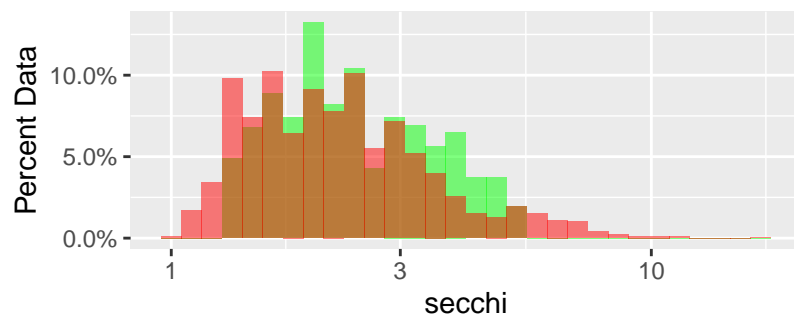
NC\_USGS



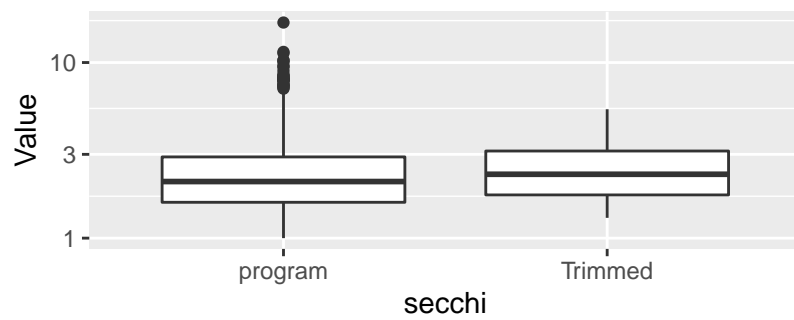
NC\_USGS



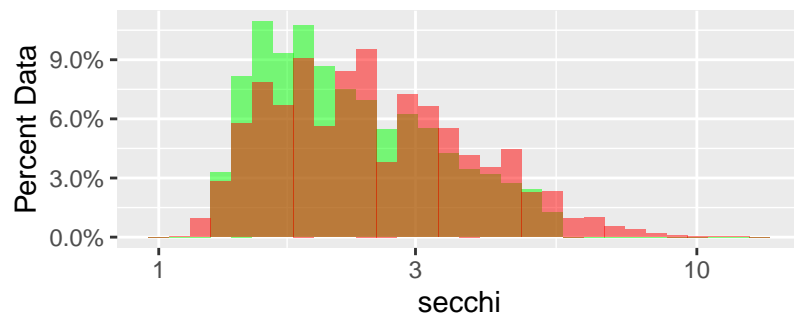
FL\_DEP\_FWMP



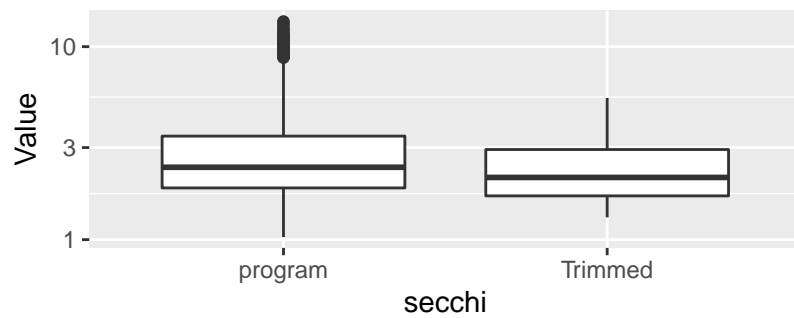
FL\_DEP\_FWMP



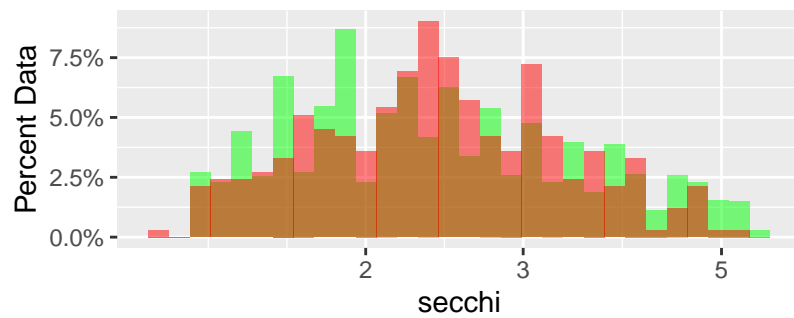
FL\_LAKEWATCH



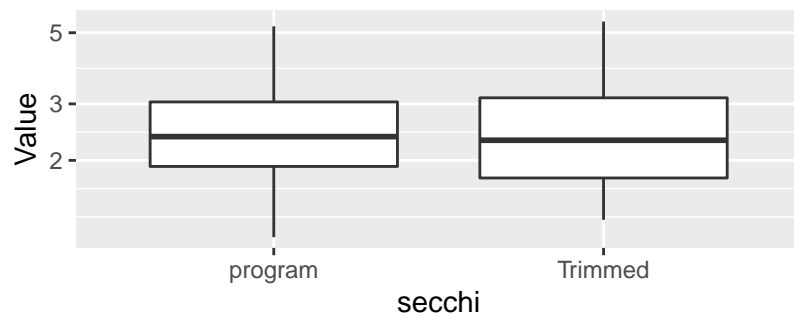
FL\_LAKEWATCH



FL\_Seminole

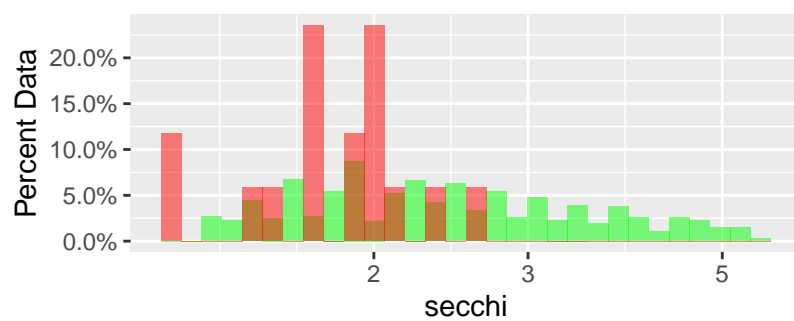


FL\_Seminole

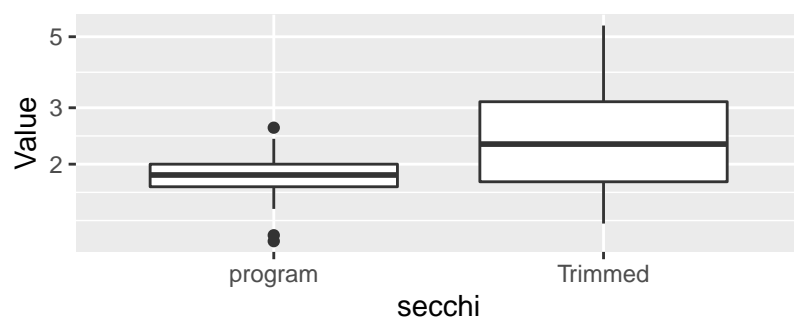




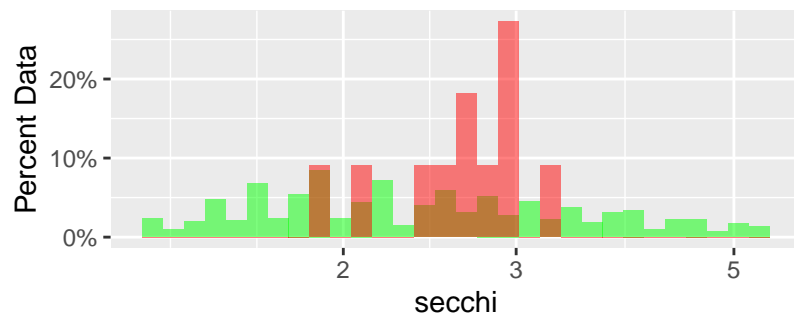
GA\_USGS



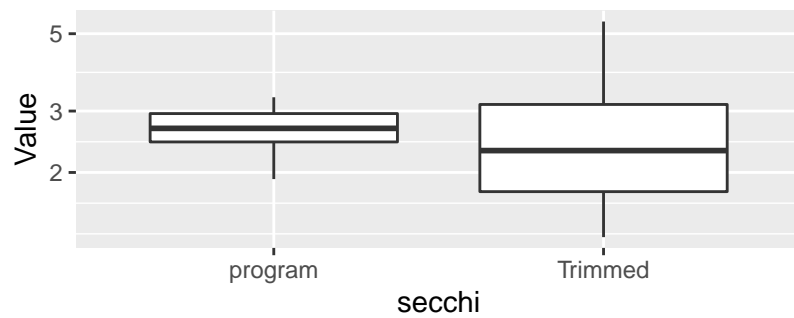
GA\_USGS



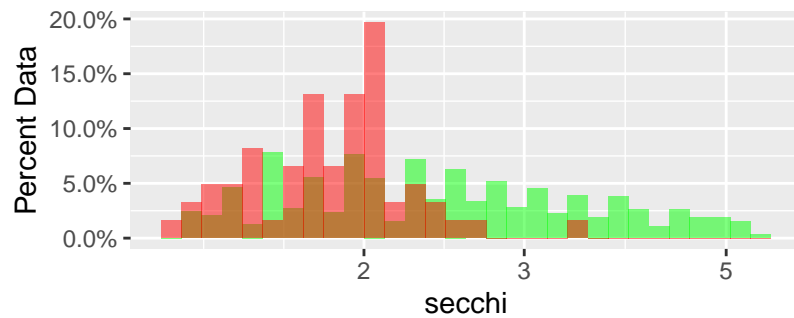
KY\_USGS



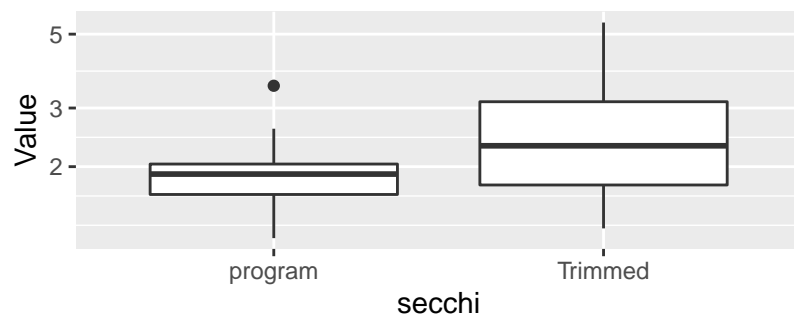
KY\_USGS



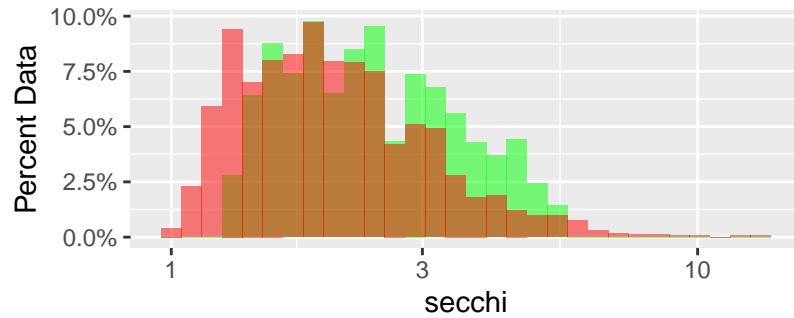
LA\_USGS



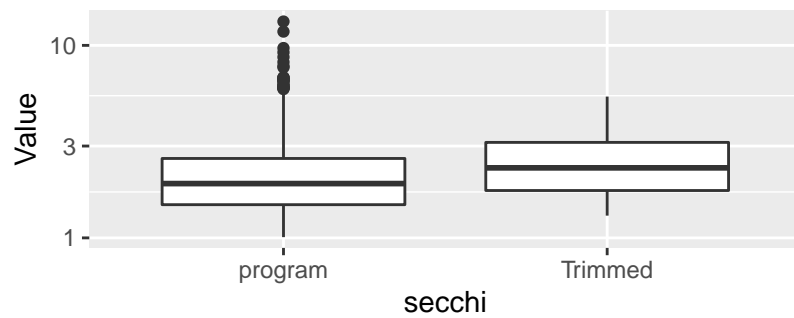
LA\_USGS



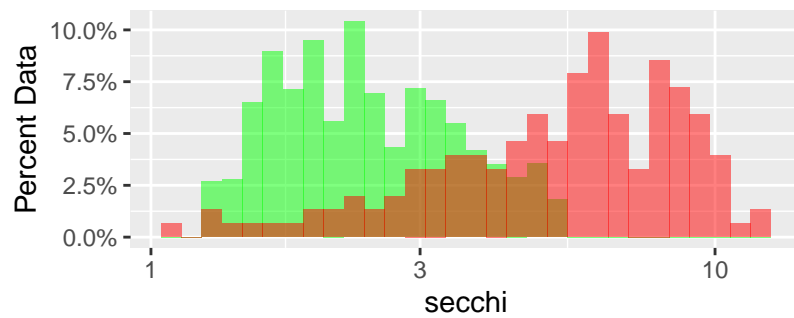
ND\_USGS



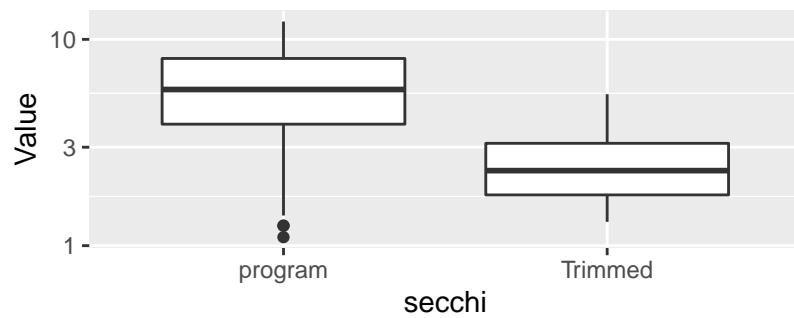
ND\_USGS



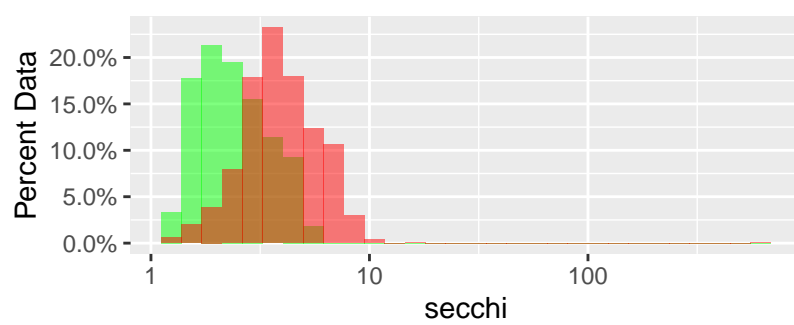
MT\_USGS



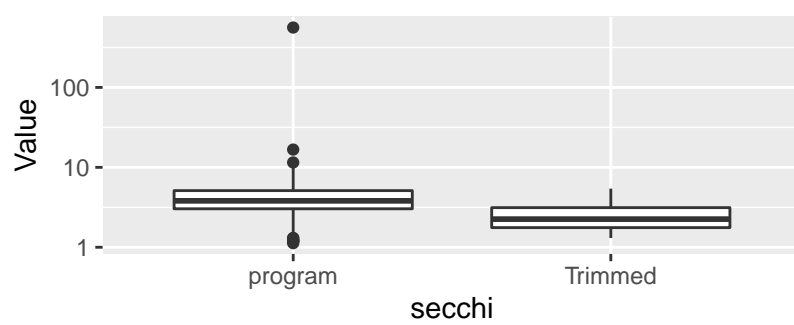
MT\_USGS



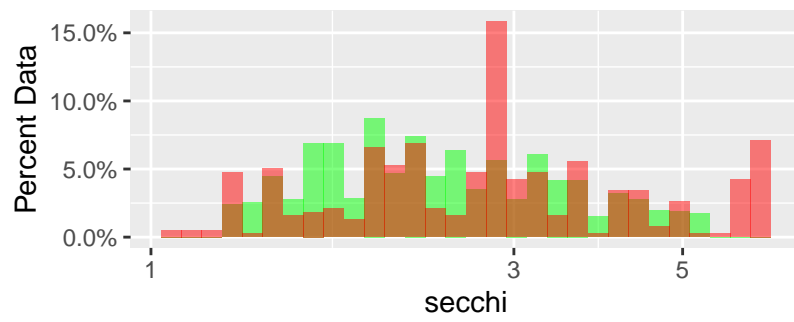
CO\_USGS



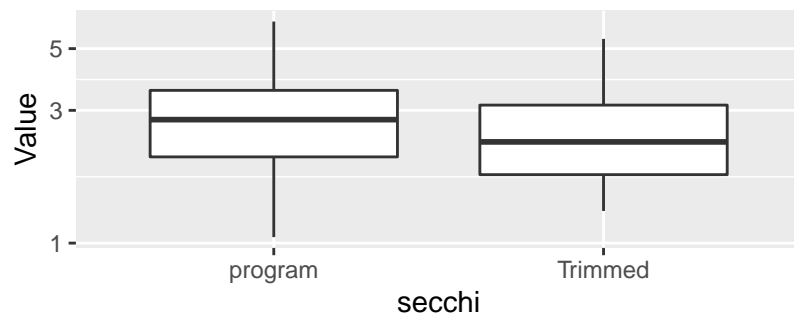
CO\_USGS



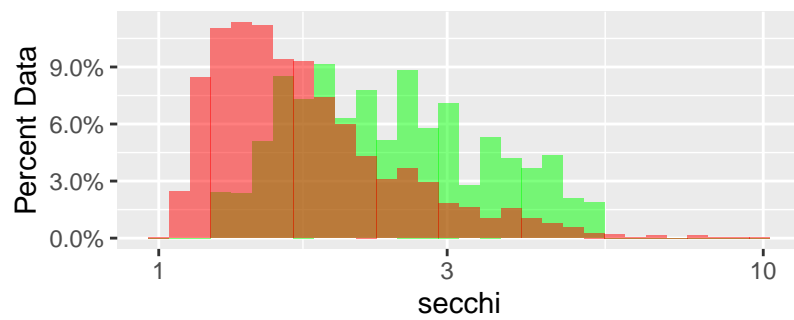
OK\_USGS



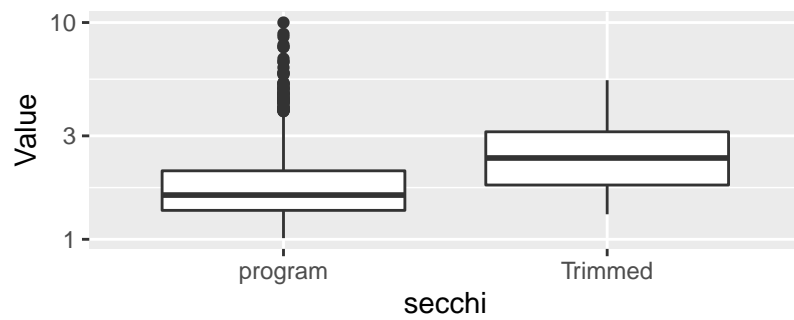
OK\_USGS



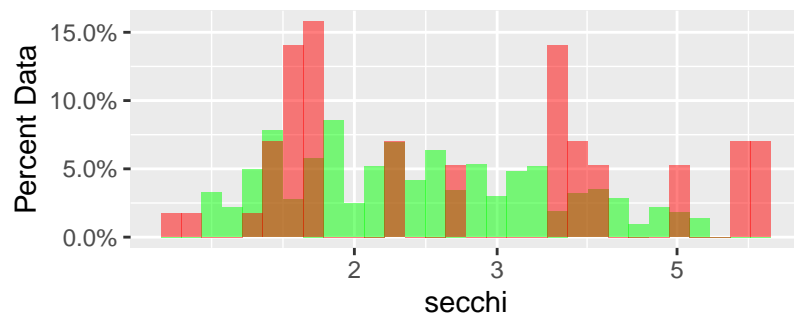
TX\_USGS



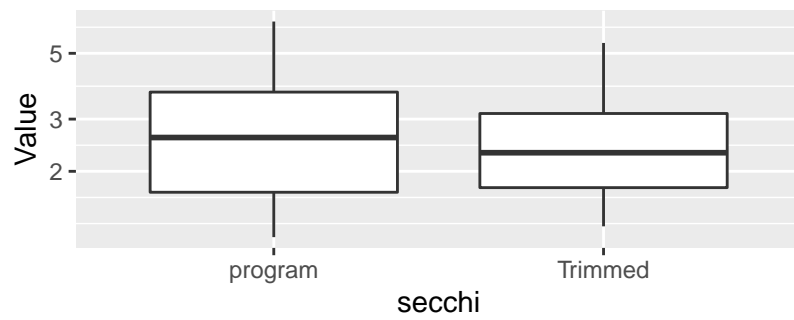
TX\_USGS



UT\_USGS



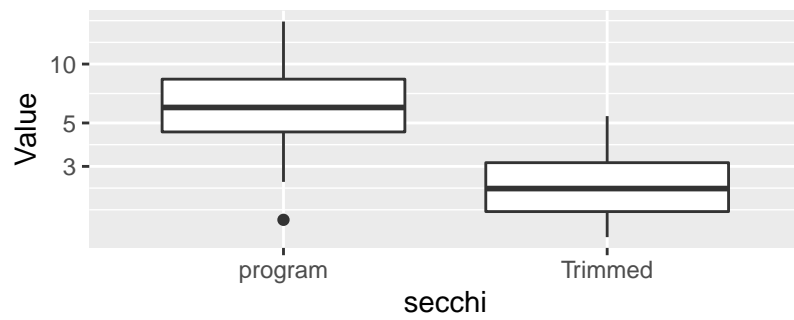
UT\_USGS



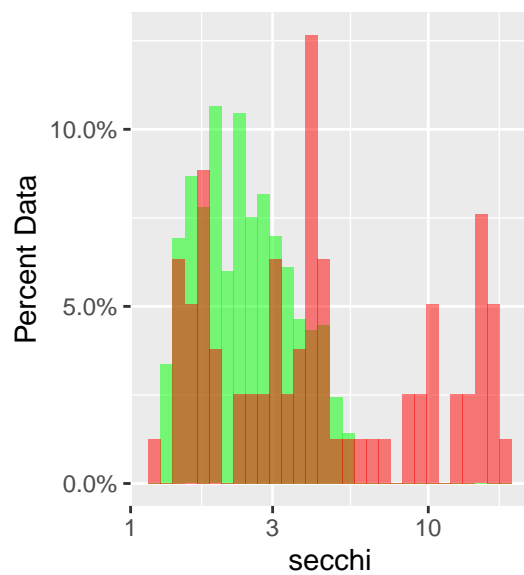
NV\_USGS



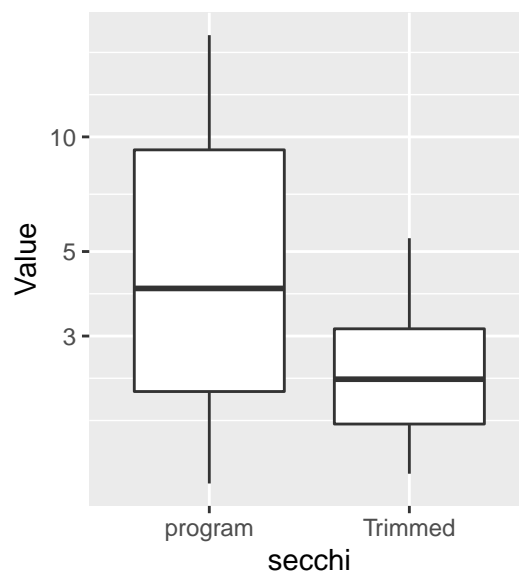
NV\_USGS



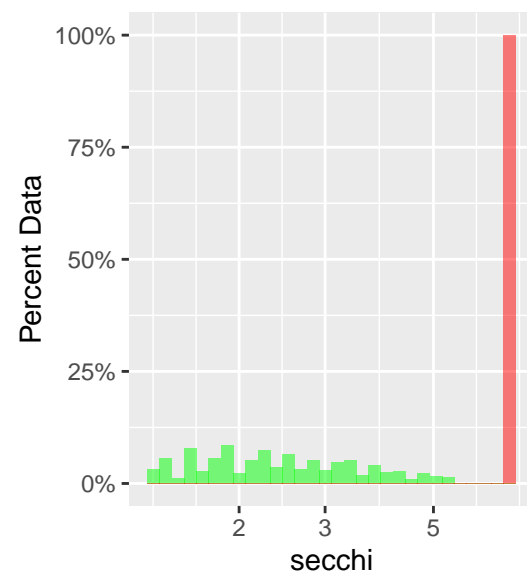
CA\_USGS



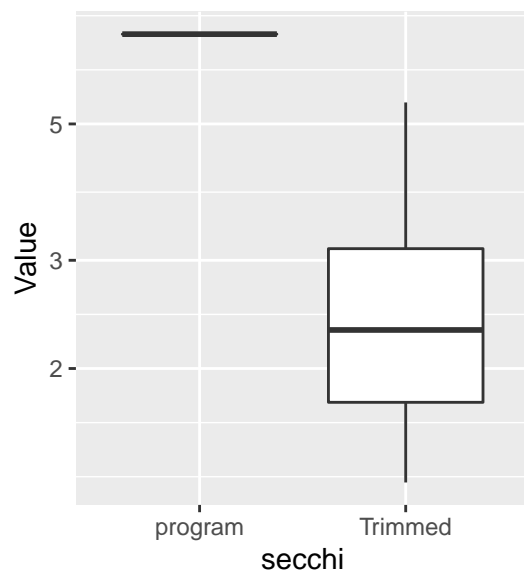
CA\_USGS



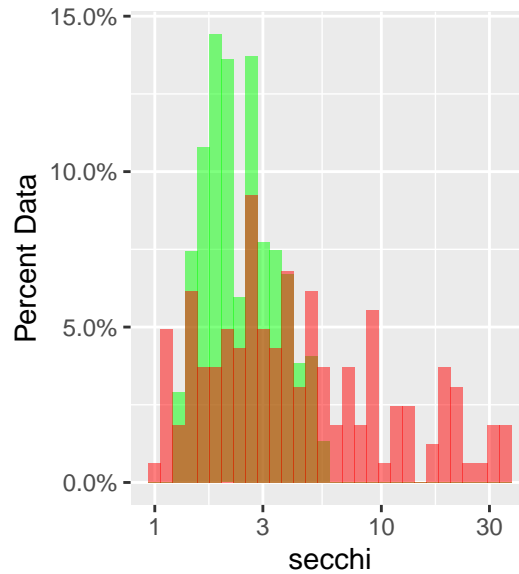
ID\_USGS



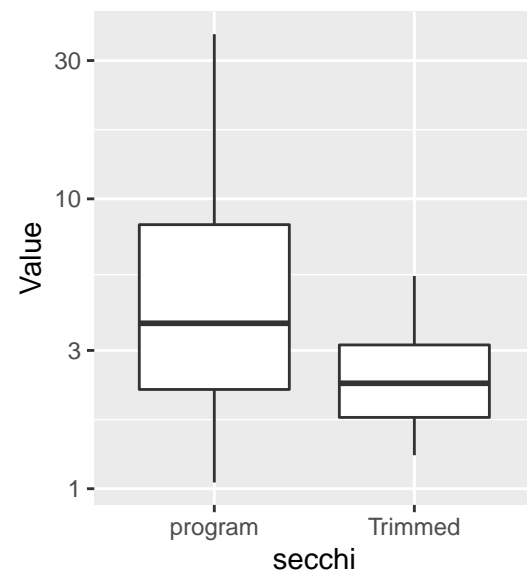
ID\_USGS



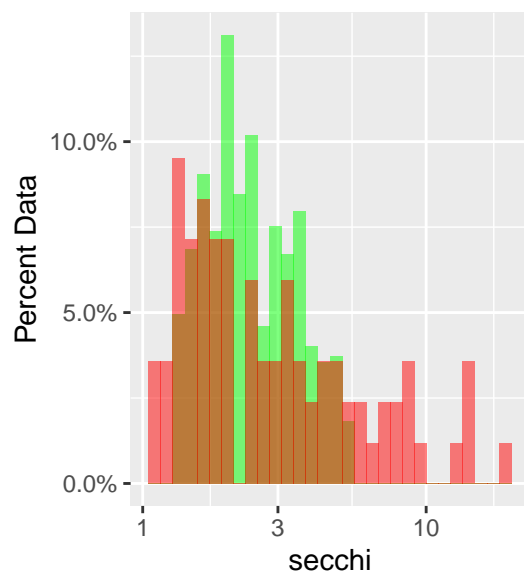
OR\_USGS



OR\_USGS



WA\_USGS



WA\_USGS

