



Mangrove Mapping

Grp 8





Table of contents

01

Background

02

Carbon Trading

03

Our Solutions



01

Background

why are mangroves important?







Paris Climate Agreement



Cannot exceed certain levels of CO₂!!!

Then how?






Plant more trees?

Intro to mangroves!





**Mangroves are X4 better
at absorbing CO₂ than the
amazon rainforest!!**



Bonus perk: **Protects** shoreline





02

Carbon Trading

why countries *love (need)* it





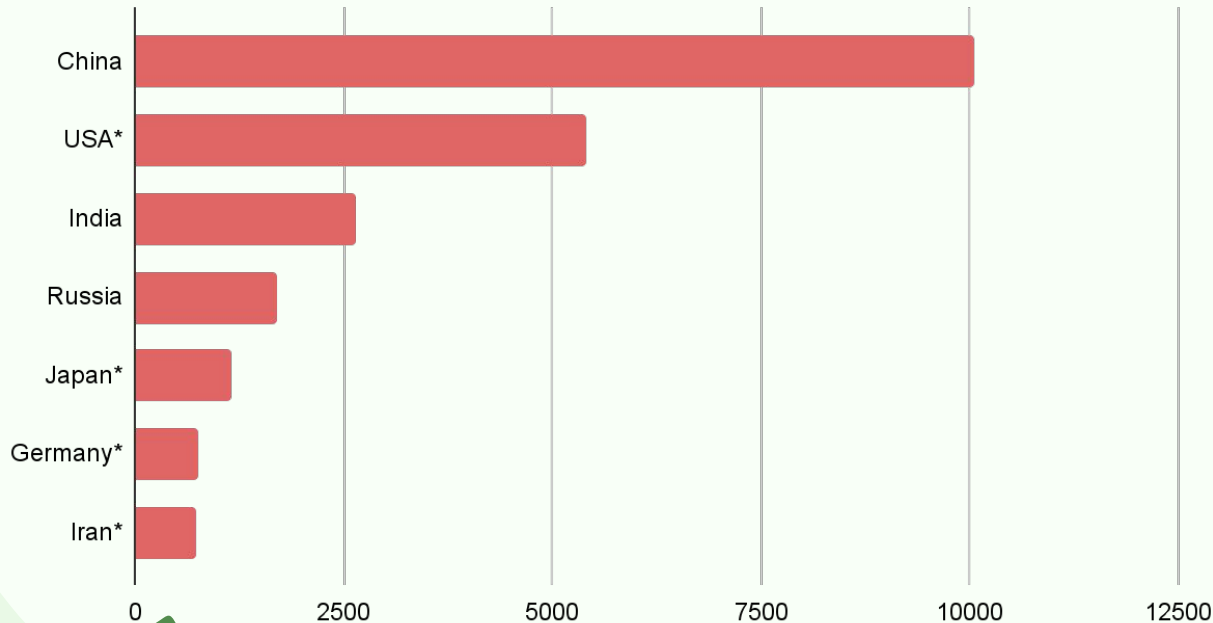


**Consider: Using
mangroves to offset
carbon**



who may **consider** using mangroves?

CO2 emission (mil)




*Countries that have little to no mangroves at all!!!



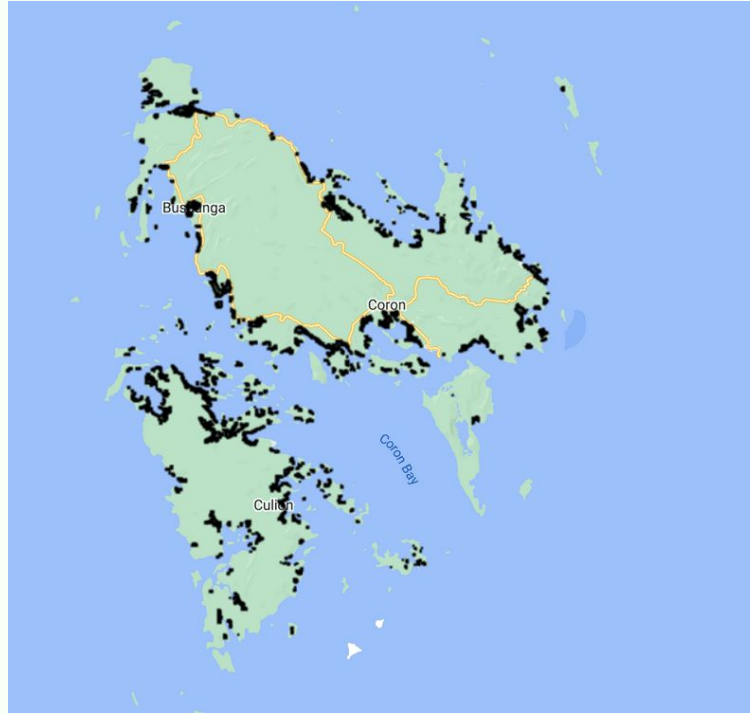
03

How to identify the mangrove clusters?





Remote islands in the Philippines:



Sentinel-2 with MWI filter



Taken from GEE using sentinel-2

More brown!



Mangroves
have a **higher**
MVI index
compared to
other types of
vegetation

Which is why
the filter
shows
mangroves
with a **darker**
colour





For easier visualization, set value of MWI from 4.5 to 5





How to calibrate/ensure accuracy?



comparison: large & no amount of mangroves



The Philippines

VS



Africa



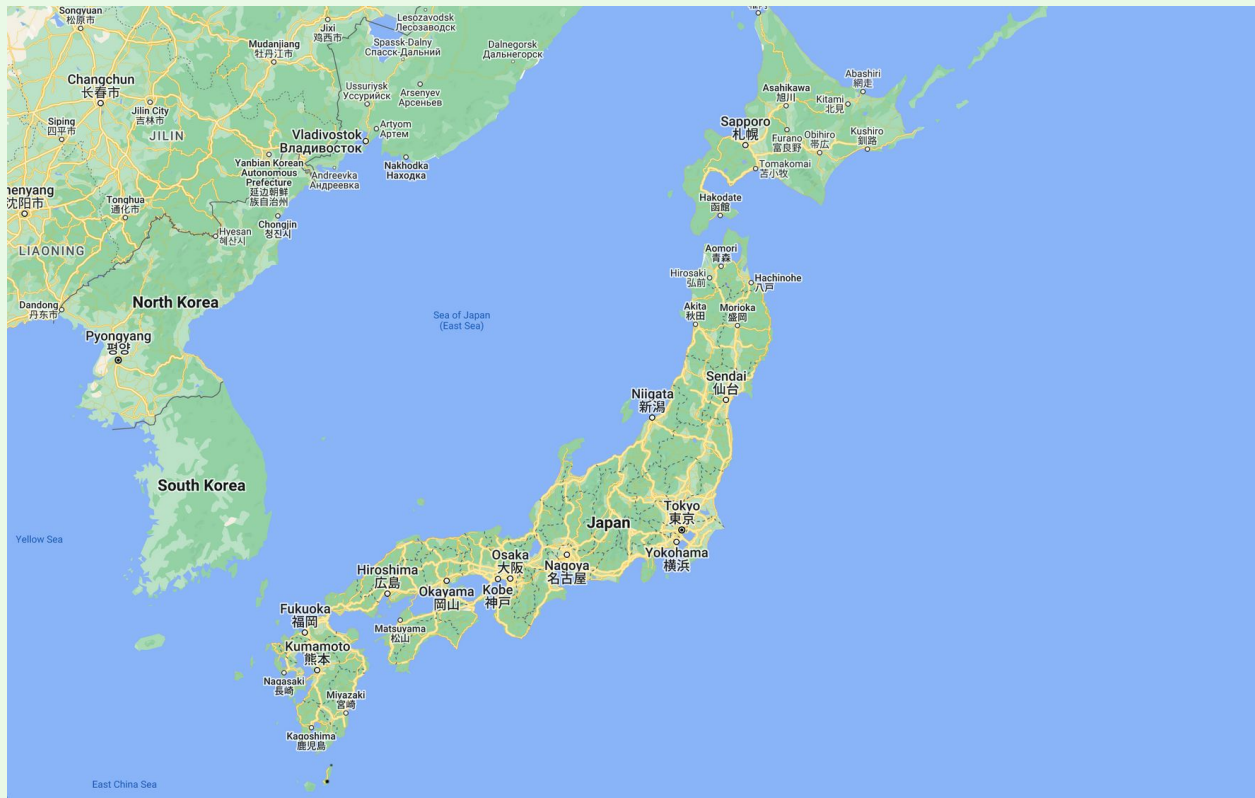
**let's take a look at
some potential
target countries**





United States
of America

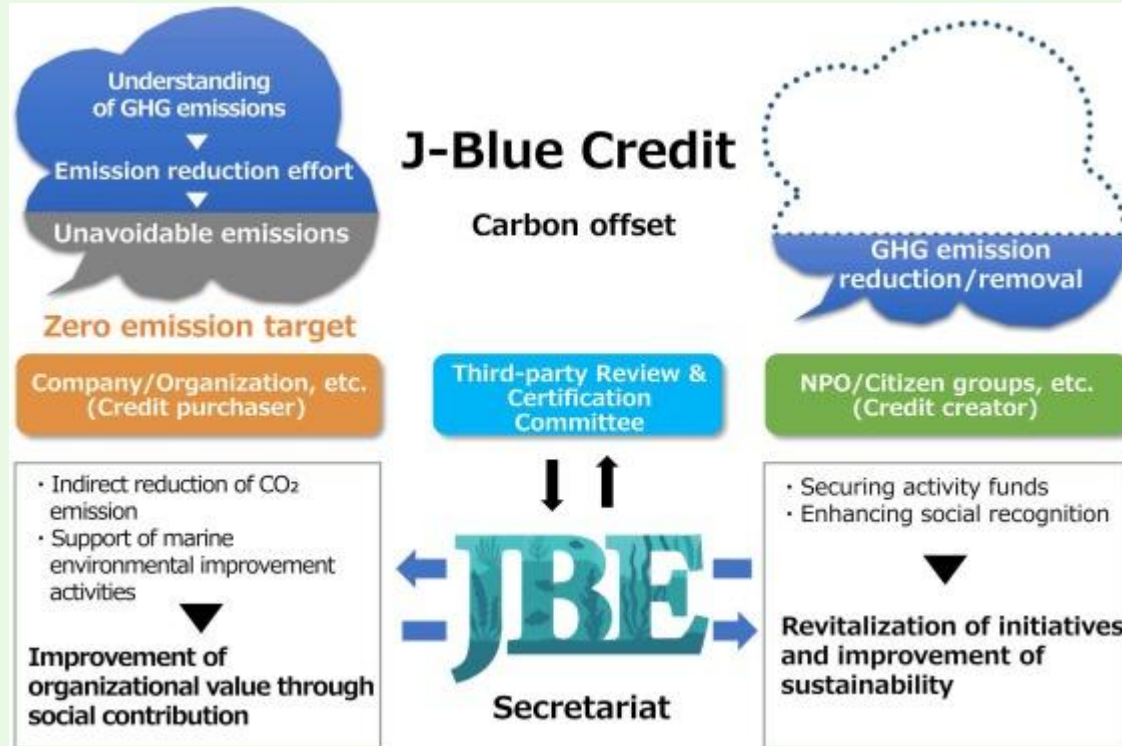
belongs to
mexico



Japan**



Japan is investing **A LOT** into offsetting carbon!!!





**So which
countries has
plenty of
mangroves?**



~6 million hectares!

Thank you!

