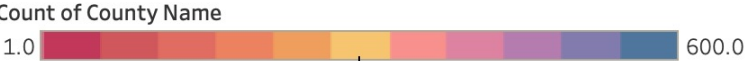
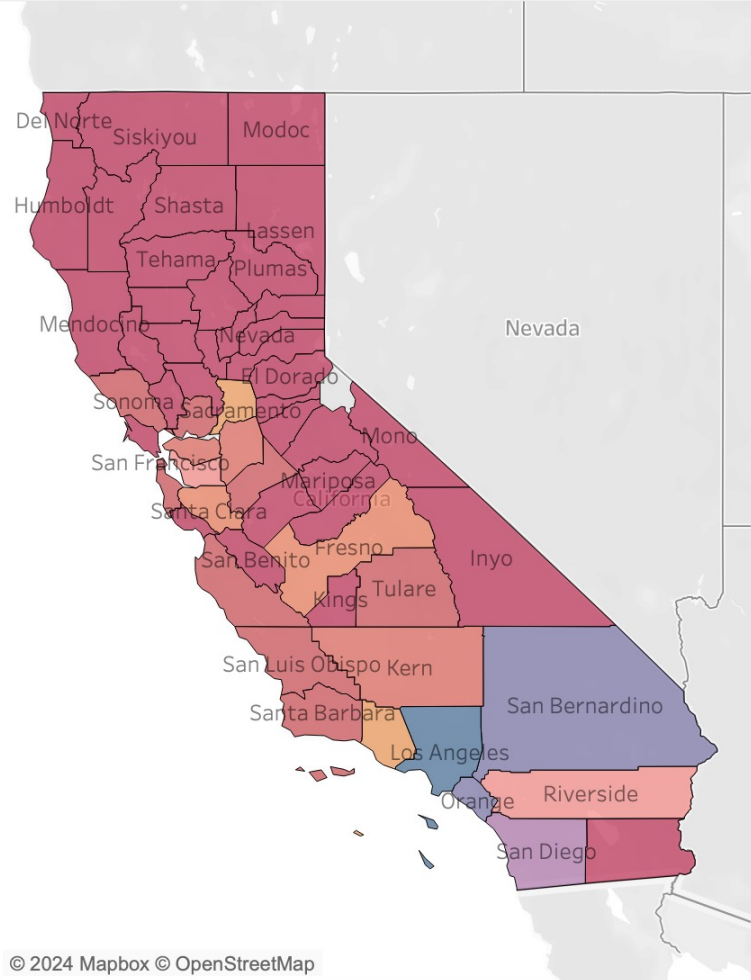


Distribution of Medical Facilities

Explore California's Medical Landscape: This Dashboard Maps Healthcare Facilities Across Counties and Reveals Population-Based Distribution.

Number of Facilities by County




"Los Angeles has higher proportion of facilities. however the **Population Adjusted** distribution looks much more uniform."



Distribution taking population into account.

Facilities by County (Not Population Adjusted)



Facilities by County (Population Adjusted)

