

# GeoApp

Pane Kuzmanov  
Jakub Šimek  
Jan Kučera

# Použitý software

- Python 3
- PyQt5



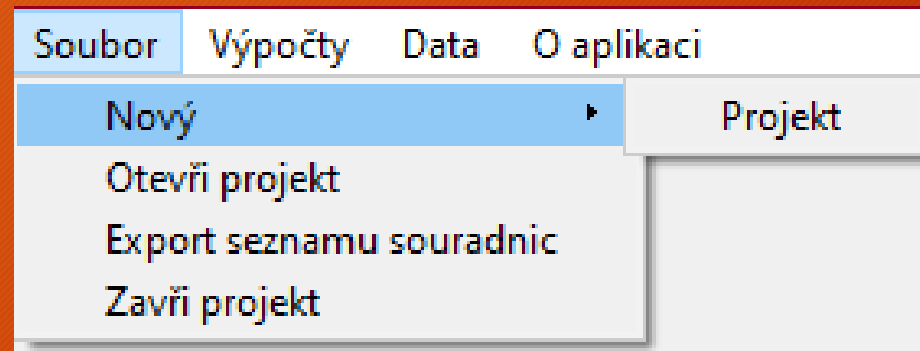
# Vstupní data

```
00NMSDR20      V03-05      21-011-19 12:11 213121
10NMPESL2011
13CPKor. z nadm. vysky: X
13CPRefr a zakriv: X
13CPAtmos korekce: X
06NM1.00000000
1300Aktualni tvar,POS
13TS21-011-19 10:05
13JS10000
13TS21-011-19 10:05
01NM:SET3030R3      139820      00000031      0.00000000
13PCTyp hranolu: Hranol
13PCP.C. mm Pouzito: -30.000
02TP9998      0.00000000
13TS21-011-19 10:17
09F19998400346.2410000100.817800236.9820000R
09F19998400238.529000099.6862000318.4694000R
09F19998400122.470000099.70880006.408600000R
13TPAkce Uloz Mer      Z bodu 9998      Na bod 4001
09F1999800013.11200000102.28560058.3324000I
09F1999800027.9480000099.8526000347.286000I
09F1999800037.57700000100.547000312.886000I
09F1999800045.22900000102.002600256.260000SK
09F1999800052.30700000104.042000170.470600DL
09F1999800062.09800000102.204400362.935800PHR
09F1999800072.88300000101.250400360.954800PHR
09F1999800082.21600000102.194000333.794200PHR
09F1999800092.93800000101.326200339.209000PHR
09F1999800103.00800000102.199400335.904800J
09F1999800111.79100000103.952600324.440400J
09F1999800122.28500000105.540000279.180000JJ
09F1999800132.35000000103.278600268.217600J
09F1999800143.04300000103.027000258.314200J
09F1999800154.69000000101.713600286.604600J
09F1999800164.37900000102.353800297.768200J
09F1999800173.97800000103.014800297.897000JJ
09F1999800183.97800000103.486800303.254600JJ
09F1999800193.70100000103.486800303.439600J
09F1999800203.96600000102.911200309.249000J
09F1999800213.88100000101.105000332.294400J
```

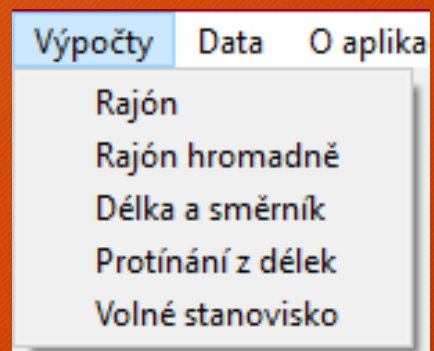
```
4001 736712.811 1041118.761 206.399
4002 736749.135 1041100.213 206.464
4003 736774.713 1041144.320 205.719
101 736784.713 1041154.320 205.719 A
102 736794.700 1041164.314 205.717 R
103 736734.714 1041134.326 205.734 JJ
```



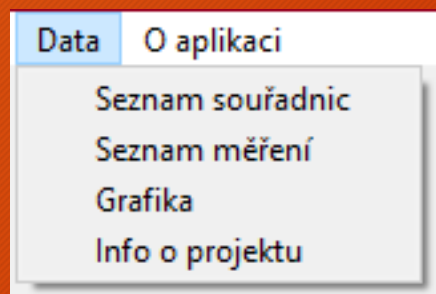
# Panel Soubor



# Panel Výpočty



# Panel Data





# Panel 0 aplikaci

O aplikaci

Informace o aplikaci

Děkujeme za pozornost!