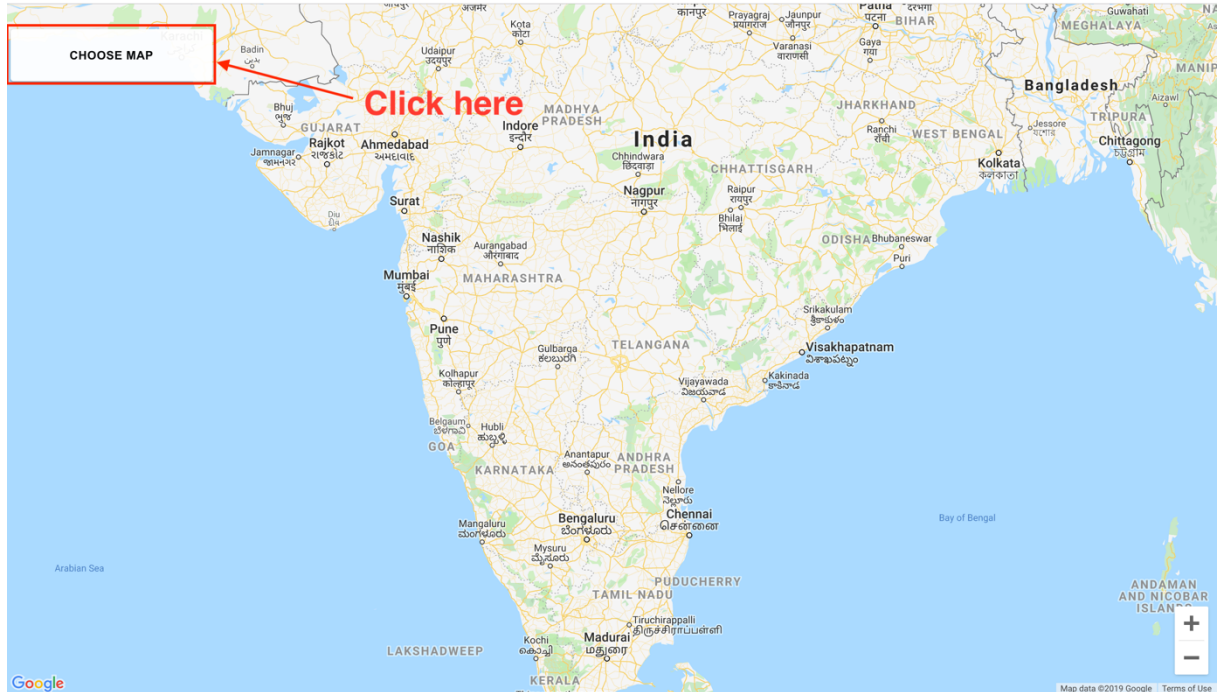


# Maps of India Tutorial

## Choose Map

1. Click on Choose Map button



2. Choose map form shows up. You need to fill in all fields.

3. After you filled in all fields, you can click on submit button.

**Choose Map**

**Click here to submit**

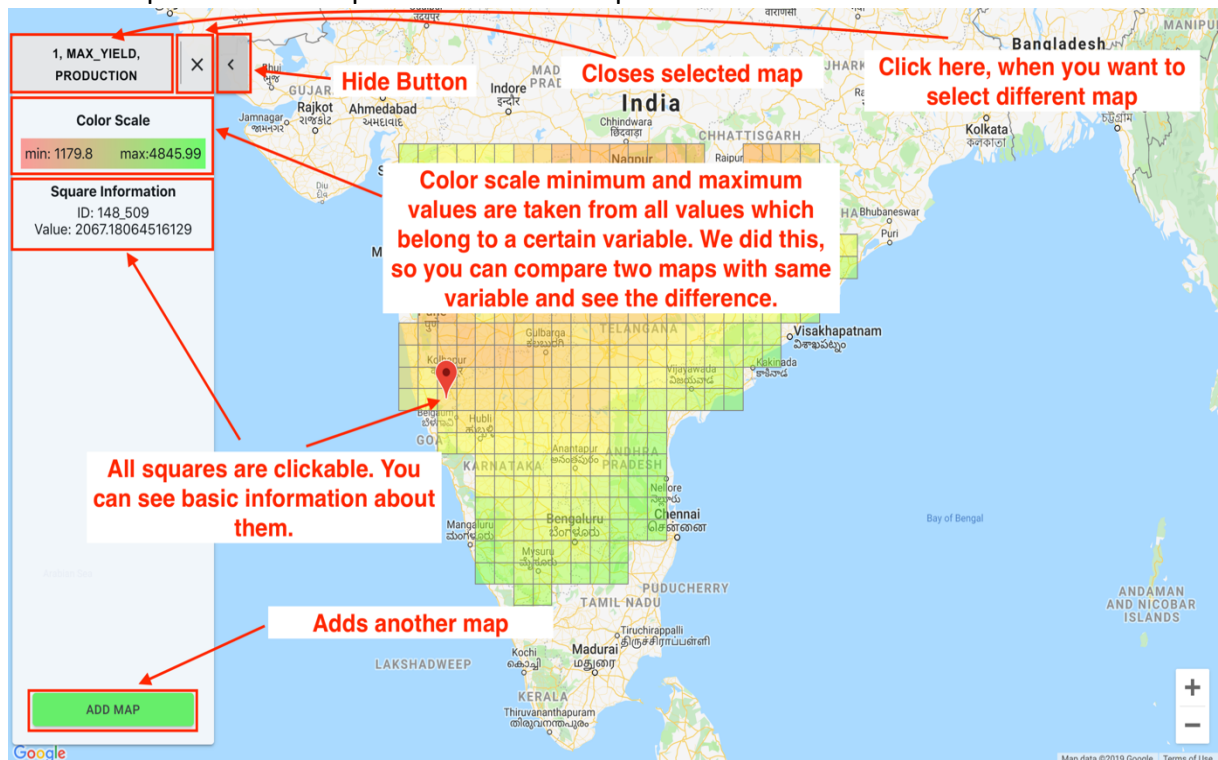
Variable ▼

Soil Type ▼

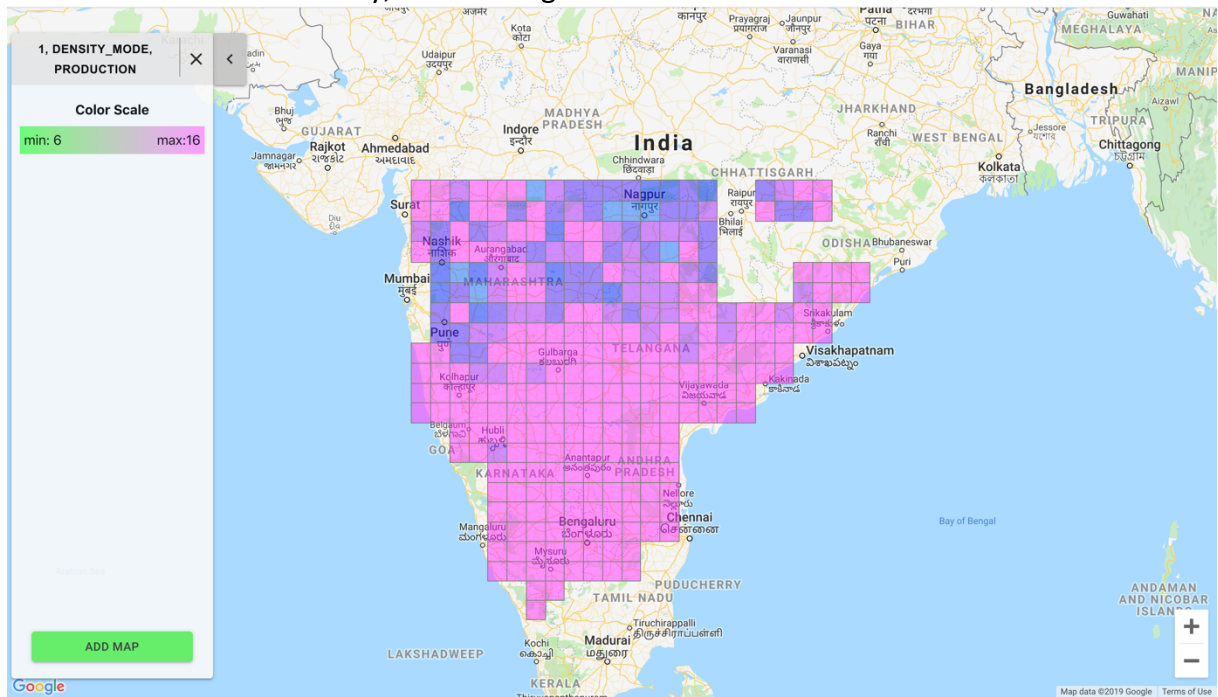
Scenario ▼

CANCEL SUBMIT

4. Map with selected parameters shows up.



5. Some maps, have a color scale from green to purple. These maps contain values, where it's hard to say, whether higher value is better or not.



## Working with two maps

