

# Nathan & Emily's wedding: The essentials

## Venue

### **Cottonwood Barn**

206 E. Odense St  
Kimballton, Iowa  
(712) 249-0596

## Schedule

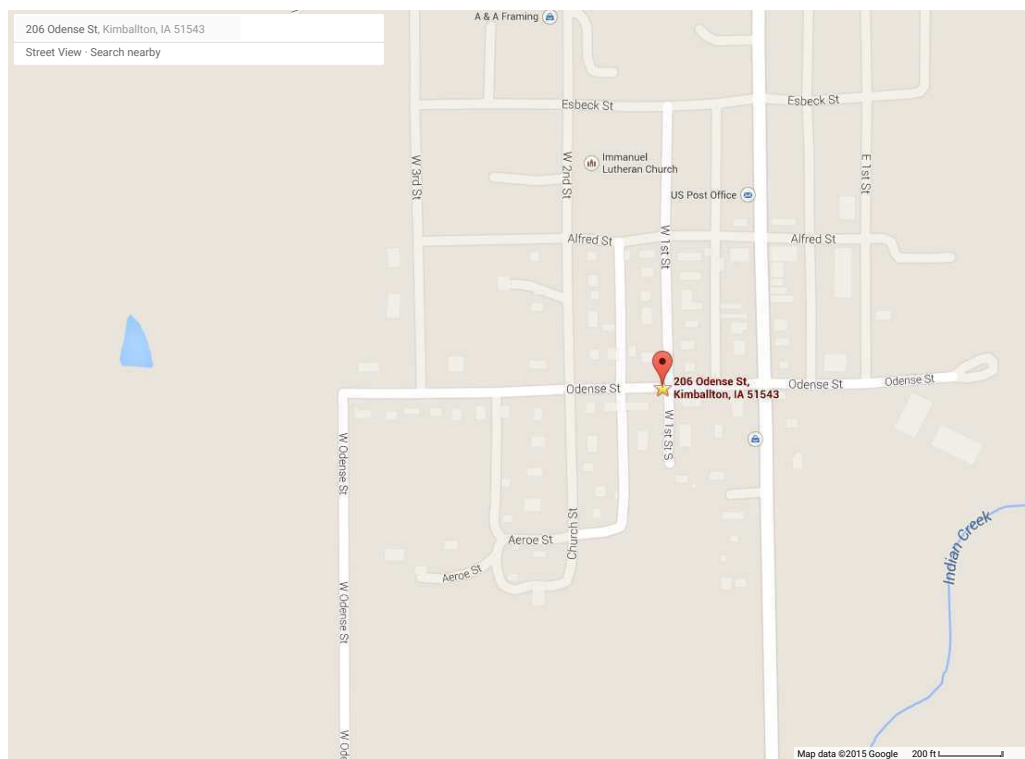
All events will be at the Cottonwood Barn on Saturday, June 13th, 2015.

Ceremony begins at 4 pm, outdoors, under the large tree.

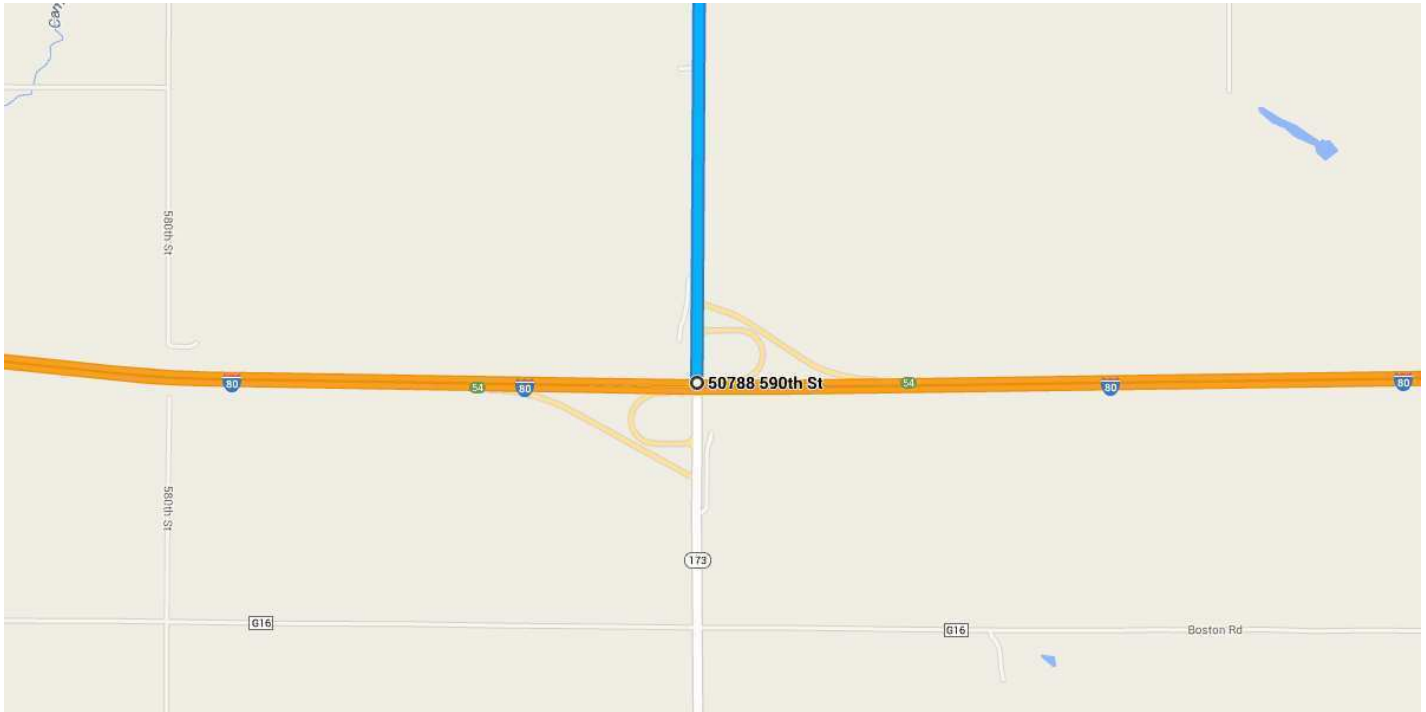
Dinner and dancing will follow inside the barn.

## Directions

See the following pages for maps.



Directions from 50788 590th St to 206 Odense St



○ 50788 590th St

Atlantic, IA 50022

1. Head north on IA-173 N



9.5 mi

2. Turn left onto Odense St



Destination will be on the right

325 ft

⦿ 206 Odense St

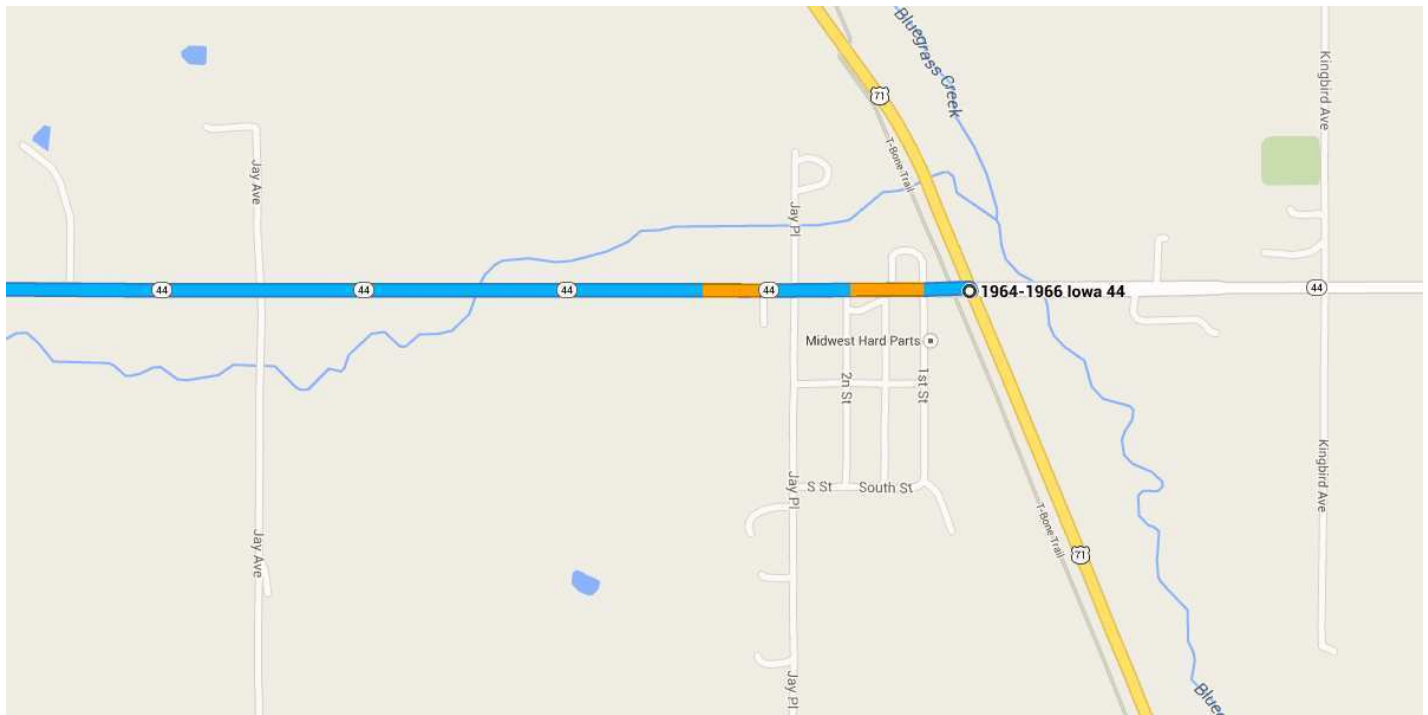
Kimballton, IA 51543

These directions are for planning purposes only. You may find that construction projects, traffic, weather, or other events may cause conditions to differ from the map results, and you should plan your route accordingly. You must obey all signs or notices regarding your route.



Drive 10.2 miles, 13 min

## Directions from 1964-1966 Iowa 44 to 206 Odense St



- 1964-1966 Iowa 44

Hamlin, IA 50117

1. Head **west** on **IA-44 W** toward **IA-44 W**



9.9 mi

2. Turn **left** onto N Main St



0.3 mi

3. Turn **right** onto Odense St



 Destination will be on the right

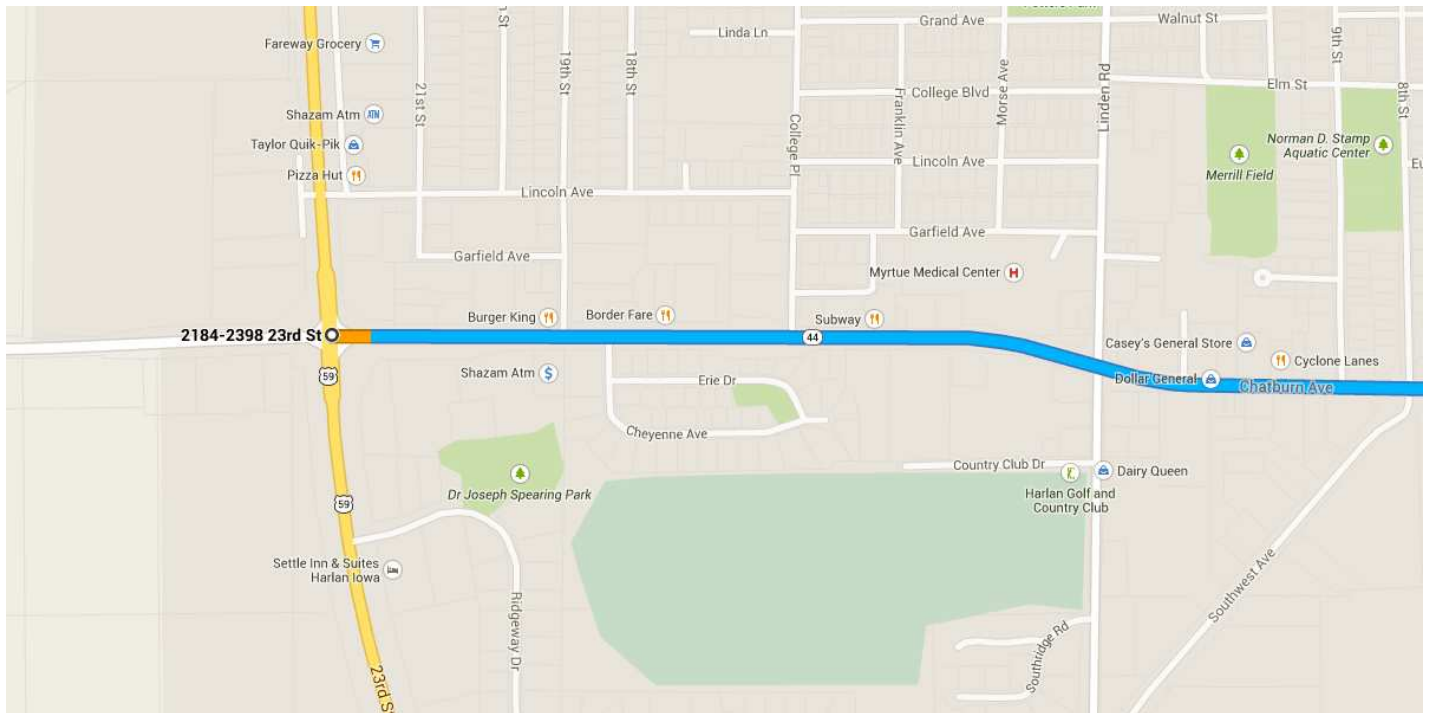
325 ft

© 206 Odense St

Kimballton, IA 51543

These directions are for planning purposes only. You may find that construction projects, traffic, weather, or other events may cause conditions to differ from the map results, and you should plan your route accordingly. You must obey all signs or notices regarding your route.

Directions from 2184-2398 23rd St to 206 Odense St



○ 2184-2398 23rd St

Harlan, IA 51537

1. Head **east** on **IA-44 E/Chatburn Ave** toward **19th St**



**i** Continue to follow **IA-44 E**

14.4 mi

2. Turn **right** onto **N Main St**



0.3 mi

3. Turn **right** onto **Odense St**



**i** Destination will be on the right

325 ft

⦿ 206 Odense St

Kimballton, IA 51543

These directions are for planning purposes only. You may find that construction projects, traffic, weather, or other events may cause conditions to differ from the map results, and you should plan your route accordingly. You must obey all signs or notices regarding your route.