

1

La Palma Earthquakes

2

Steve Purves¹, Rowan Cockett¹

3

¹Curvenote,

Corresponding author: Steve Purves, steve@curvenote.com

Abstract

In September 2021, a significant jump in seismic activity on the island of La Palma (Canary Islands, Spain) signaled the start of a volcanic crisis that still continues at the time of writing. Earthquake data is continually collected and published by the Instituto Geográfico Nacional (IGN). ...

Plain Language Summary

Earthquake data for the island of La Palma from the September 2021 eruption is found ...

1 Introduction

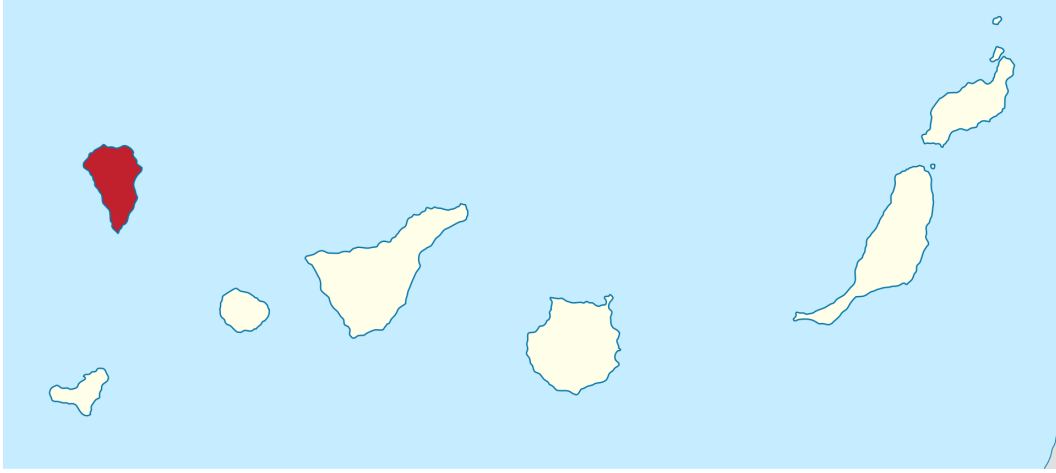


Figure 1: Map of La Palma

La Palma is one of the west most islands in the Volcanic Archipelago of the Canary Islands (Figure 1).

Table 1: Recent historic eruptions on La Palma

Name	Year
Current	2021
Teneguía	1971
Nambroque	1949
El Charco	1712
Volcán San Antonio	1677
Volcán San Martín	1646
Tajuya near El Paso	1585
Montaña Quemada	1492

Table 1 summarises the eruptions recorded since the colonization of the islands by Europeans in the late 1400s.

Data and methods are discussed in Section 2.

Let x denote the number of eruptions in a year. Then x can be modeled by a Poisson distribution:

$$p(x) = \frac{e^{-\lambda} \lambda^x}{x!} \quad (1)$$

20 Where λ is the rate of eruptions per year. Using Equation 1, the probability of an
21 eruption in the next t years can be calculated.

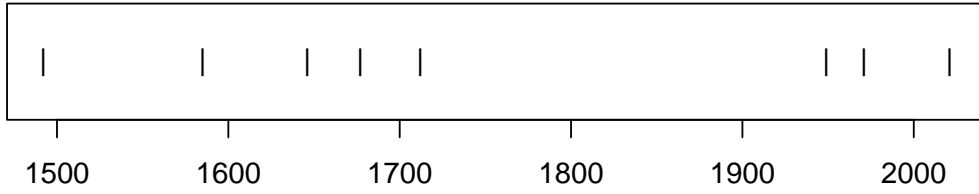


Figure 2: Timeline of recent earthquakes on La Palma Source: [Article Notebook](#)

22 Based on the eruptions up to and including 1971, we would estimate λ to be $\frac{1}{79.8}$.

23 Studies of the magma systems feeding the volcano, such as Marrero et al. (2019),
24 have proposed that there are two main magma reservoirs feeding the Cumbre Vieja
25 volcano; one in the mantle (30-40km depth) which charges and in turn feeds a shal-
26 lower crustal reservoir (10-20km depth).

27 A prior study of the magma systems feeding the volcano proposed that there are two
28 main magma reservoirs feeding the Cumbre Vieja volcano (Marrero et al., 2019).

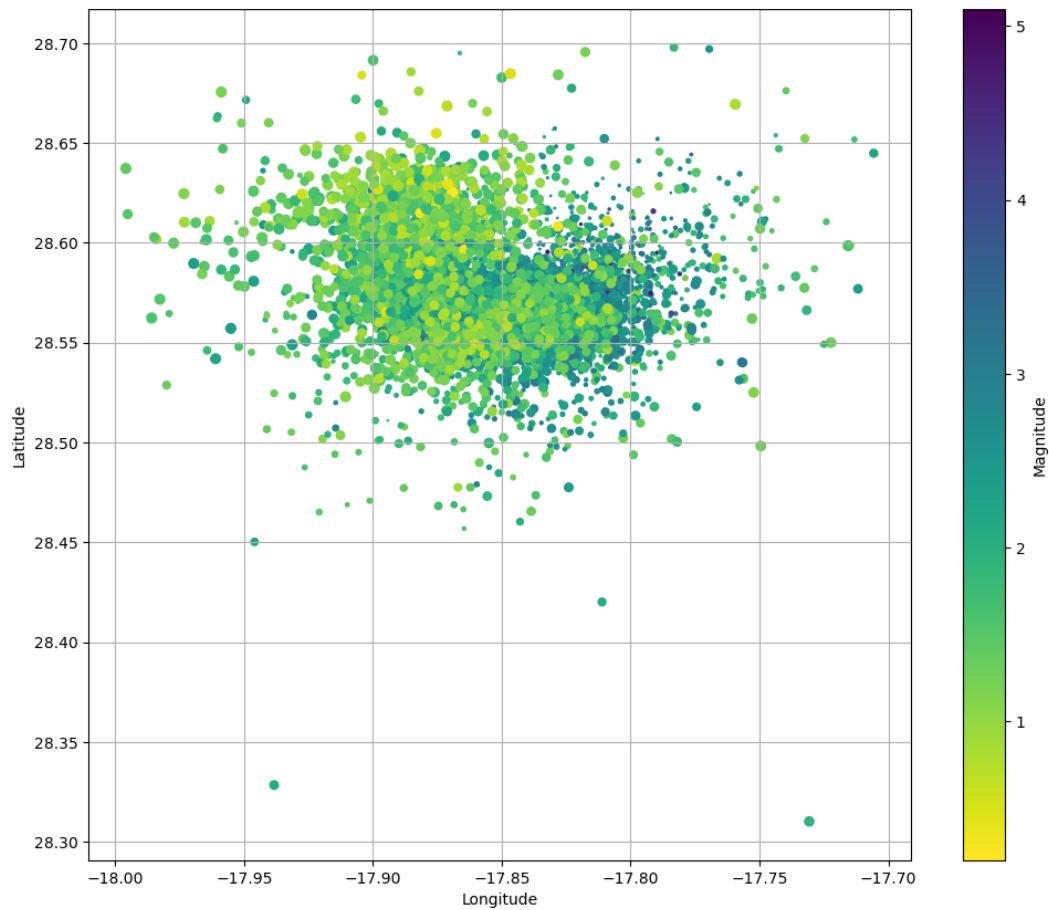


Figure 3: Locations of earthquakes on La Palma since 2017. Source: [Article Notebook](#)
Source: [Data Screening](#)

Figure 3 shows the location of recent Earthquakes on La Palma.

2 Data & Methods

3 Conclusion

References

Marrero, J., García, A., Berrocoso, M., Llinares, Á., Rodríguez-Losada, A., & Ortiz, R. (2019). Strategies for the development of volcanic hazard maps in monogenetic volcanic fields: The example of La Palma (Canary Islands). *Journal of Applied Volcanology*, 8. <https://doi.org/10.1186/s13617-019-0085-5>