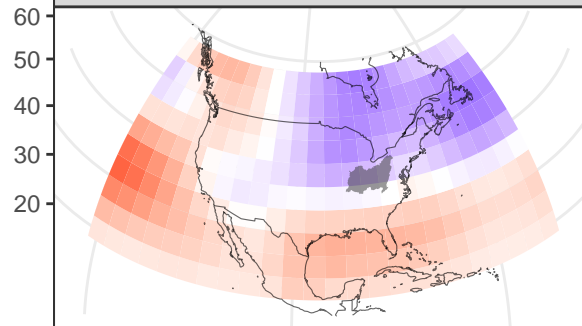
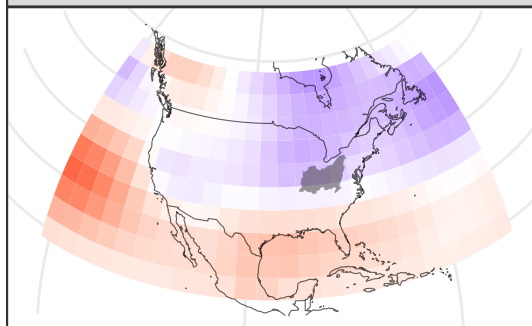


Latitude

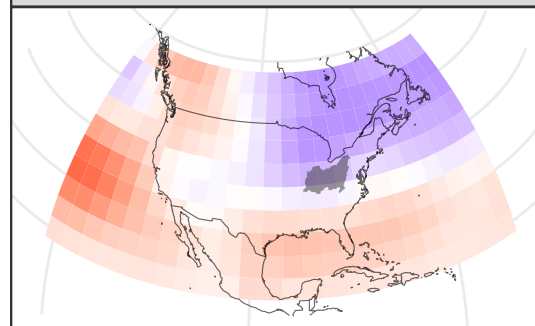
GCM 1 – NCEP/NCAR



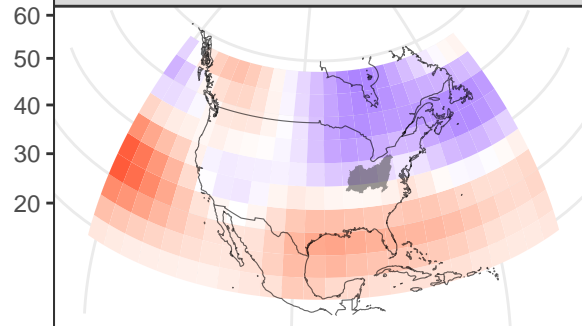
GCM 2 – NCEP/NCAR



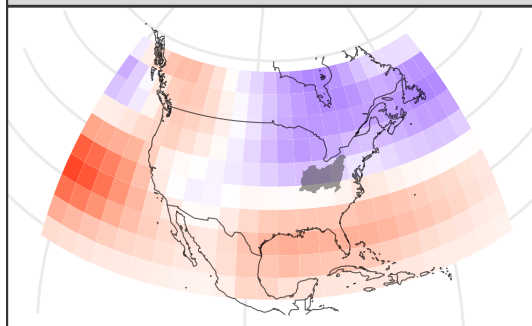
GCM 3 – NCEP/NCAR



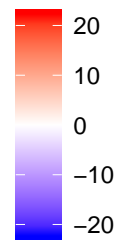
GCM 4 – NCEP/NCAR



GCM 5 – NCEP/NCAR



$\Delta\sigma_{z_{700}}$ (m)



Longitude