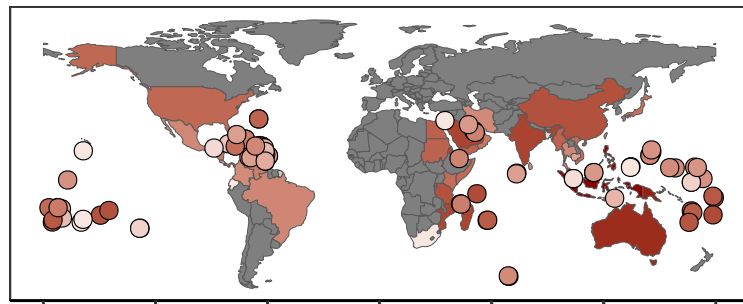
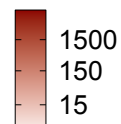
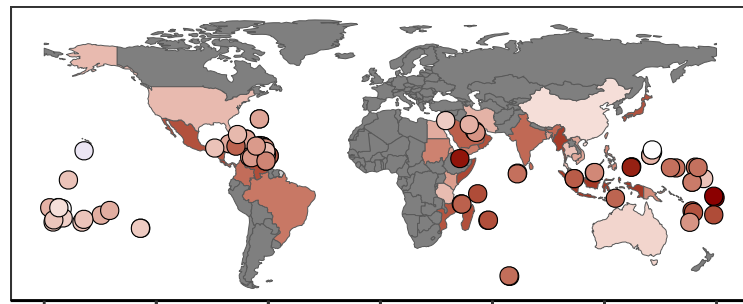
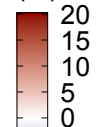


A

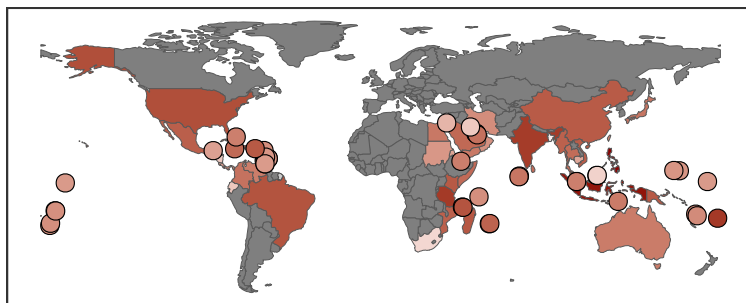
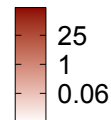
Non-MPA
reef
area (km²)

**B**

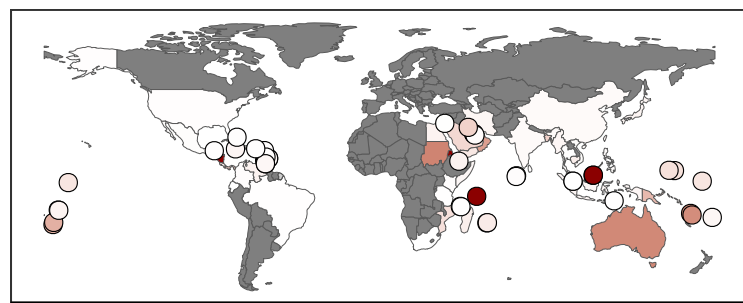
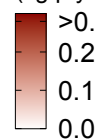
Predicted
change
in catch
(%)

**C**

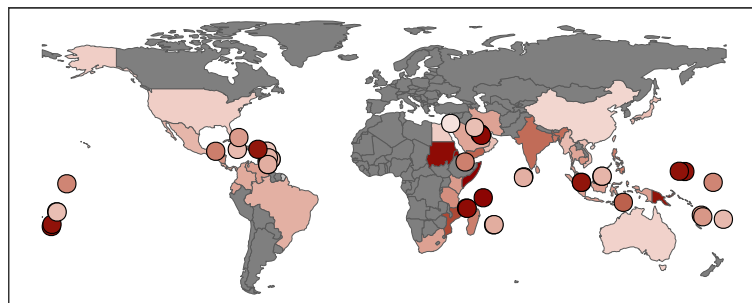
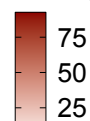
People near
non-MPA
reefs
(millions)

**D**

Change in
per capita
seafood
consumption
(kg/p/yr)

**E**

Inadequate
intake (%)

**F**

Reduction in
inadequate
intake (%)

