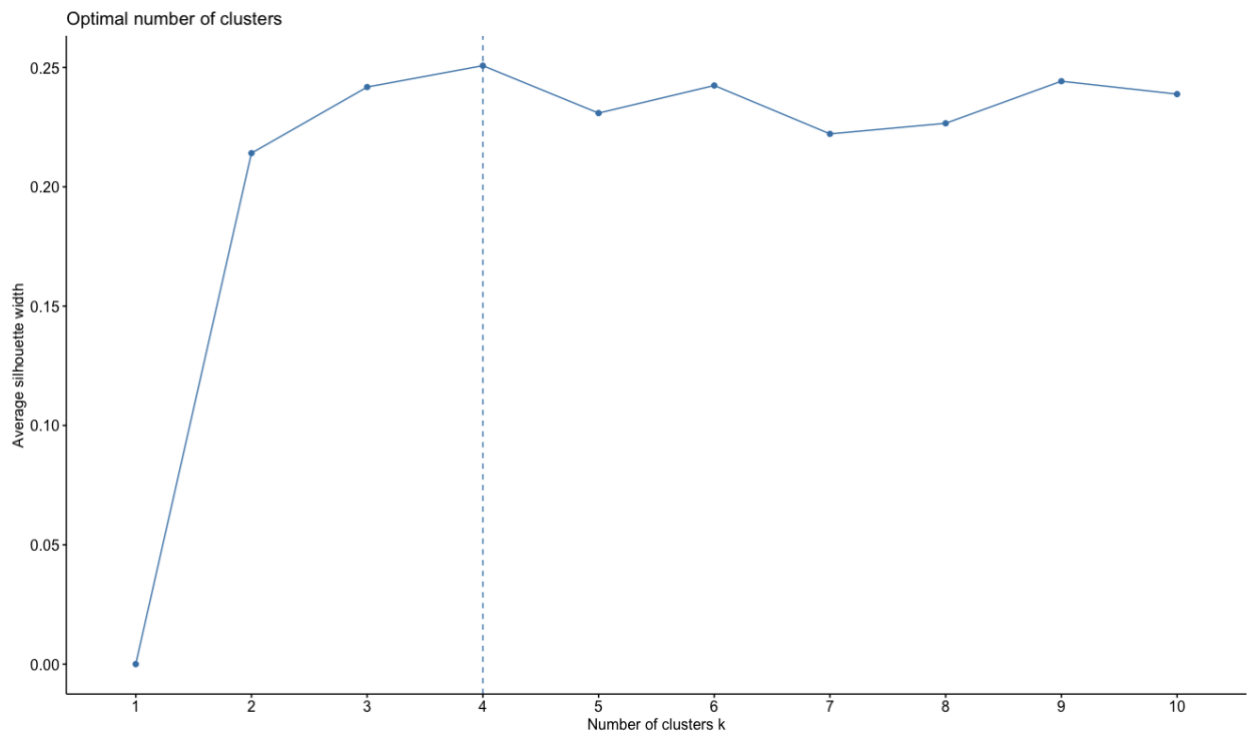
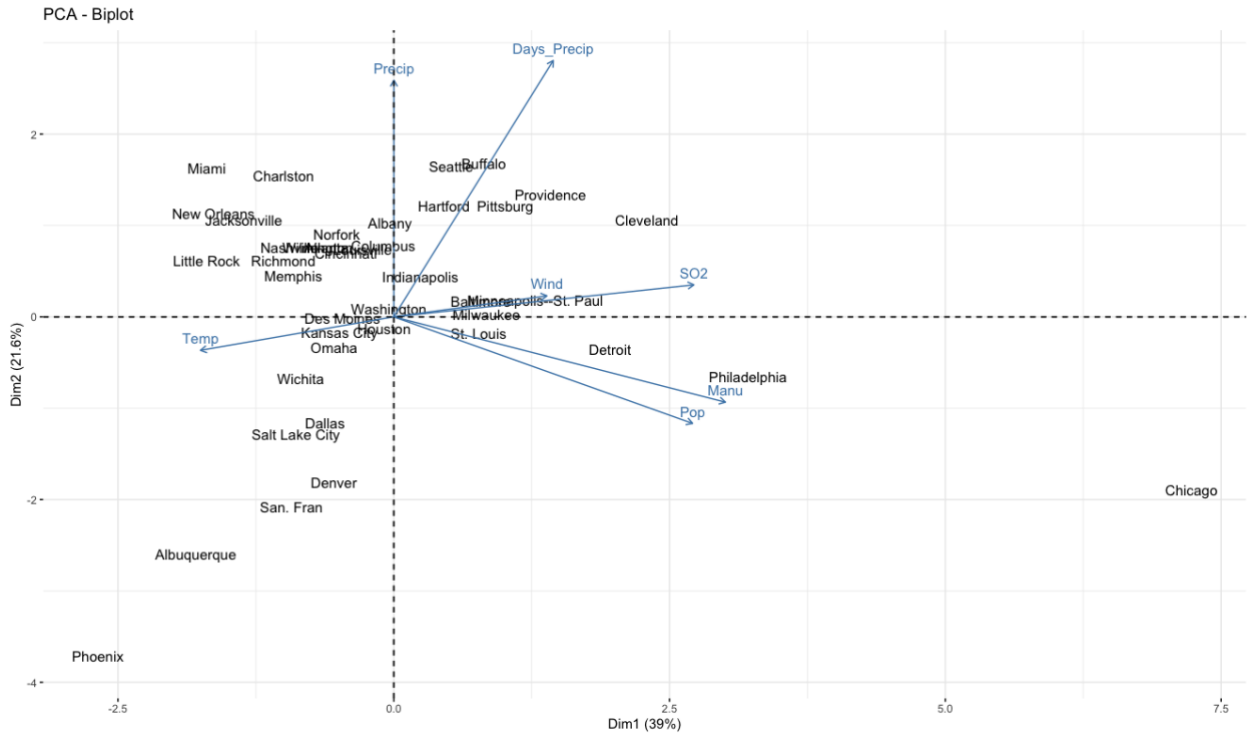
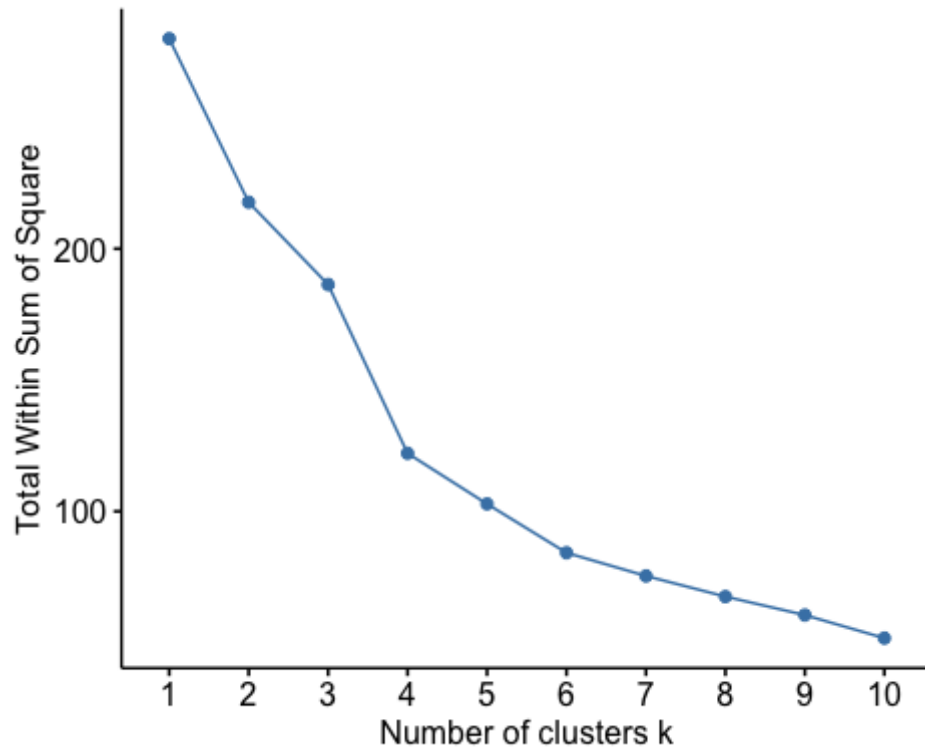


```
> city_PCR$rotation
```

	PC1	PC2
SO2	0.4896988171	0.08457563
Temp	-0.3153706901	-0.08863789
Manu	0.5411687028	-0.22588109
Pop	0.4875881115	-0.28200380
Wind	0.2498749284	0.05547149
Precip	0.0001873122	0.62587937
Days_Precip	0.2601790729	0.67796741



Optimal number of clusters



Cluster plot

