


# 2025

## MIGRATORY BIRDS

WATERFOWL • SANDHILL CRANE • MOURNING DOVE • SNIPE

MONTANA FWP | Hunting Regulations



Green-winged Teal | *Anas crecca*

**TURN IN POACHERS: CALL 1-800-TIP-MONT**

**[fwp.mt.gov](http://fwp.mt.gov)**

## Highlights/Reminders

- **72 hour Reporting Requirement:** Federal regulations require that hunters shooting a swan in either flyway in Montana must complete and return a Swan Bill Measurement Card within 72 hours of harvesting a swan.
- The Central Flyway is divided into two “zones” in order to increase opportunity (see map on page 8). The two zones have different season dates. Zone 2, includes Big Horn, Carbon, Custer, Prairie, Rosebud, Treasure and Yellowstone counties. Zone 1 includes all other counties in the Central Flyway portion of Montana.
- Be aware of split seasons and carefully note closed and open days for hunting and note zone differences. All split seasons have been eliminated except for Central Flyway Zone 2.
- Special restrictions apply when hunting at Canyon Ferry. See exceptions on page 7.

## Regulations are adopted by the Fish and Wildlife Commission

Regulations for season dates, structures, and restrictions were adopted by the Fish and Wildlife Commission on April 17, 2025, under the authority granted in MCA 87-1-301 and are valid March 1, 2025, through Feb. 28, 2026. The commission reserves the authority to amend the seasons, limits, and regulations herein if deemed necessary for wildlife management purposes. Statutes and other information, including other agencies’ restrictions, are provided as a courtesy and do not fall under commission authority. *Christy Clark, Director.*

**Discrimination Prohibited** – State and Federal laws, Title VI of Civil Rights Act of 1964, Section 504 of the Rehabilitation Act of 1973, Title II of the Americans with Disabilities Act of 1990, the Age Discrimination Act of 1975, and Title IX of the Education Amendments of 1972, prohibit discrimination on the basis of race, color, sex, age, religion, national origin, or disability. Anyone believing he or she has been discriminated against (as described above) in any FWP program, activity, or facility may write to FWP Human Resources, 1420 East Sixth Avenue, PO Box 200701, Helena, MT 59620-0701 or the Office of Diversity, Inclusion and Civil Rights, U.S. Department of the Interior, 1849 C Street, NW Washington, DC 20260. Any changes made to this printed publication can be found on the FWP website or by inquiring at any local FWP office.

## Obtain a License

The following licenses are available at all Fish, Wildlife & Parks offices, FWP license providers throughout the state, and online at [ols.fwp.mt.gov](https://ols.fwp.mt.gov). **Exception:** The Federal Migratory Bird Stamp (Federal Duck Stamp) is available from the USPS as well as all Fish, Wildlife & Parks offices. The stamp is valid July 1, 2025, through June 30, 2026. The law requires that each waterfowl hunter 16 years of age and older must carry on his/her person a Federal Migratory Bird Stamp that is validated by the hunter signing the stamp in ink across the face of the stamp. Hunters also have the option to purchase an E-stamp online. An E-stamp allows hunters to immediately use the certification to legally hunt for 45 days while the physical stamp is mailed to the purchaser. For more information on purchasing an E-stamp, go to [www.fws.gov/service/buy-duck-stamp-or-e-stamp](https://www.fws.gov/service/buy-duck-stamp-or-e-stamp).

### Migratory Bird Harvest Information Program (HIP)

All migratory bird hunters in Montana, as well as in all other states, are required to take part in a National Harvest Survey Program. To comply with HIP, you must complete a survey including your name, address, and date of birth before you can purchase your Montana Migratory Bird License. In addition, you will be asked to respond to several questions about your hunting experience in Montana during last year’s season.

## License Chart

	Ducks, Geese, and Swans				Cranes, Doves, and Snipe		
	12 to 15	16 to 17	18 to 61	62+	12 to 15	16 to 17	18+
<b>Federal Migratory Bird Stamp</b>	No	Yes	Yes	Yes	No	No	No
<b>MT Migratory License</b>	Yes	Yes	Yes	Yes	Yes	Yes	Yes
<b>Conservation License</b>	Yes	Yes	Yes	Yes	Yes	Yes	Yes
<b>Base Hunting License</b>	Yes	Yes	Yes	Yes	Yes	Yes	Yes
Cost							
	Resident				Nonresident		
	12 to 15	16 to 17	18 to 61	62+	12 to 15	16 to 17	18+
<b>Federal Migratory Bird Stamp</b>	NA	\$25.00	\$25.00	\$25.00	NA	\$25.00	\$25.00
<b>MT Migratory License</b>	\$2.75	\$2.75	\$5.50	\$5.50	\$75.00	\$75.00	\$150.00
<b>Conservation License</b>	\$4.00	\$4.00	\$8.00	\$4.00	\$10.00		
<b>Base Hunting License</b>	\$10.00				\$15.00		

## Drawing Applications

### License Applications –

- Online at [ols.fwp.mt.gov](https://ols.fwp.mt.gov) no later than 11:45 p.m. MDT:
  - **Sandhill crane** special license application period May 1 - June 1
  - **Swan** special license application period May 1 - June 1
- Over-the-counter at any FWP regional office, FWP area office, and/or the Helena Headquarters
- A \$5 application fee must be paid at the time of application
- Applicants must possess a current year Conservation and Base Hunting License to apply
- Successful applicants will be required to purchase a Montana Migratory Bird License and Federal Migratory Bird Stamp if necessary as specified in these regulations

## Hunter Education and Youth Hunting Opportunities

If you were born after Jan. 1, 1985, you are required to show proof of completing a Montana hunter safety and education course (or an approved hunter safety course from any other state or province) prior to applying for or purchasing a hunting license.

### Youth Hunters – there are two ways to be a youth hunter:

1. An **apprentice hunter** is a resident or nonresident at least 10 years of age certified at an FWP office. This allows the apprentice to hunt some species, while accompanied by a mentor, without first completing a hunter education course. The apprentice hunter may not purchase a mountain lion, black bear, or wolf license, or apply for a bighorn sheep license or a hunting license or permit with a limited quota. The apprentice hunter may not purchase an elk license if he/she is under 15 years of age. Other restrictions apply. See our website for details at: [fwp.mt.gov/hunt/education/apprentice-hunter](https://fwp.mt.gov/hunt/education/apprentice-hunter).
2. A resident or nonresident youth 12-17 years of age may hunt any game species for which their license is valid. Those who will reach 12 years of age by Jan. 16, 2026, may hunt any game species, for which their license is valid, after Aug. 15 of the 2025 license year. Proof of hunter education must be presented at the time of purchase.

**Special Youth Waterfowl Hunt Sept. 27-28, 2025** - Youth 10 to 15 years old may participate in a special two-day early hunt for waterfowl. A youth 10-15 participating as an apprentice hunter must be accompanied by a nonhunting adult mentor at least 21 years of age. Otherwise, youth 12-15 who are Hunter Education Certified must be accompanied by a nonhunting adult at least 18 years of age.

## Laws & Rules

### Statute denoted by MCA and Commission Rule denoted by CR

**Baiting (CR)** – Title 50, Code of Federal Regulations, Part 20.11 and 20.21(i). You cannot hunt waterfowl or any other migratory game bird by the aid of baiting or on or over any baited area where you know or reasonably should know that the area is or has been baited. Baiting is the direct or indirect placing, exposing, depositing, distributing, or scattering of salt, grain, or other feed that could lure or attract migratory game birds to, on, or over any areas where hunters are attempting to take them. A baited area is any area on which salt, grain, or other feed has been placed, exposed, deposited, distributed, or scattered, if that salt, grain, or feed could serve as a lure or attraction for migratory game birds.

**The 10-Day Rule:** A baited area remains off limits to hunting for 10 days after all salt, grain, or other feed has been completely removed. Waterfowl will habitually still be attracted to the same area even after the bait is gone. The 10-day rule recognizes that removing bait does not remove the lure created and that waterfowl will still be attracted to the area.

### Boat Launching and Transporting (MCA Title 80, Chapter 7, Part 10) Transporting watercraft within Montana -

- STOP at all open inspection stations as directed by signs.
- When traveling west across the Continental Divide, watercraft must be inspected before launching. Boats with a ballast or bladder, such as wakeboard or wake-surfing boats, must obtain a hot-water decontamination before launching.
- Inspections are required for all watercraft coming off Tiber Reservoir. Hot-water wash may be required.
- Transporting watercraft into Montana:
- Watercraft must be inspected before launching.
- Nonresident boats launching on Montana waters must purchase an AIS Prevention Pass and watercraft with a ballast or bladder (such as wakeboard or wake-surfing boats) that intend to launch on Montana waters must receive a hot-water decontamination prior to launching. Go to **fwp.mt.gov** for more information. Motorized watercraft fee is \$30. Nonmotorized watercraft fee is \$10.
- Watercraft with a ballast or bladder, such as wakeboards or wake-surfing boats, that intend to launch on Montana waters must receive a hot-water decontamination prior to launching.

**Check Stations (MCA 87-6-218)** – All hunters are required by law to stop as directed at all designated check stations on their way to and from hunting areas, even if they have no game to be checked.

### Hunter Harassment (MCA 87-6-215)

It is unlawful to:

- Intentionally interfere with the lawful taking of a wild animal.
- Disturb an individual engaged in the lawful taking of a wild animal with intent to prevent the taking of the animal.

**Hunting Hours (CR)** – Authorized shooting hours begin one-half hour before sunrise and **end at sunset** each day of the hunting season unless otherwise stated in the regulations. See official sunrise-sunset tables on page 11 in these regulations.

**Landowner Permission (MCA 87-6-415)** – A person may not hunt or attempt to hunt furbearers, game animals, migratory game birds, nongame wildlife, predatory animals, upland game birds, or wolves while hunting on private property without first obtaining permission of the landowner, the lessee, or their agents. Regardless of whether the land is posted or not, hunters must have permission from the landowner, lessee, or their agent before hunting on private property.

For the purposes of this section, the term “hunt” has the same meaning as provided in 87-6-101 and includes entering private land to: (a) retrieve wildlife; or (b) access public land to hunt.

### License and Permit Possession/Use (MCA 87-6-304)

It is unlawful to:

- Hunt or attempt to hunt for any migratory game bird unless the person is carrying the required license or permit at the time.
- Refuse to produce a license or permit and the identification used in purchasing a license or permit for inspection to a game warden.
- Alter or change a license in any material manner.
- Loan or transfer any license to another person.
- Use a license issued to another person.

- Attach the person's license to a migratory game bird killed by another person.
- Have physical control over a valid and unused hunting license or permit issued to another person while in any location that the species to be hunted may inhabit. This prohibition does not apply to a person who is carrying or has physical control over a license or permit issued to that person's spouse or to any minor when the spouse or minor is hunting with that person.

**Method of Taking** – Migratory birds may be taken only with long, recurve or compound bow and arrow, shotgun not larger than 10 gauge incapable of holding more than three shells and fired from the shoulder, or by means of falconry.

### You can hunt migratory game birds, including waterfowl, on, over, or from:

- Standing crops or flooded standing crops, including aquatic plants.
- Standing, flooded, or manipulated natural vegetation.
- Flooded harvested croplands.
- Lands or areas where grains have been scattered solely as the result of a normal agricultural harvesting or normal agricultural post-harvest manipulation.
- Lands or areas where top-sown seeds have been scattered solely as the result of a normal agricultural planting, or a planting for agricultural soil erosion control or post-mining land reclamation.
- A blind or other place of concealment camouflaged with natural vegetation.
- A blind or other place of concealment camouflaged with vegetation from agricultural crops, provided your use of such vegetation does not expose, deposit, distribute, or scatter grain or other feed. You should be aware that seeds or grains from such vegetation could create a baited area.
- Standing or flooded standing agricultural crops where grain is inadvertently scattered solely as the result of hunters entering or leaving the area, placing decoys, or retrieving downed birds. Hunters are cautioned that while conducting these activities, any intentional scattering of grains will create a baited area.

### It is unlawful to hunt migratory game birds:

- With a trap, snare, net, rifle, pistol, swivel gun, shotgun larger than 10 gauge, punt gun, battery gun, machine gun, fish hook, poison, drug, explosive, or stupefying substance.
- With a shotgun of any description capable of holding more than three shells, unless it is plugged with a one-piece filler, incapable of removal without disassembling the gun, so its total capacity does not exceed three shells.
- From or by means, aid, or use of a sink box or any other type of low floating device, having a depression affording the hunter a means of concealment beneath the surface of the water.
- By the use or aid of live birds as decoys; although not limited to, it shall be a violation of this paragraph for any person to take migratory waterfowl on an area where tame or captive live ducks or geese are present unless such birds are and have been for a period of 10 consecutive days prior to such taking, confined within an enclosure that substantially reduces the audibility of their calls and totally conceals such birds from the sight of wild migratory waterfowl.

### Motorized Vehicles and Public Roadways (MCA 87-6-405 and MCA 87-6-403)

No person shall take migratory game birds:

- From or by means, aid, or use of any motor vehicle, motor-driven land conveyance, or aircraft of any kind.
- From or by means of any motorboat or other craft having a motor attached, or any sailboat, unless the motor has been completely shut off and/or the sails furled, and its progress therefrom has ceased.
- From or by means, aid, of any motor-driven land, water, or air conveyance, or any sailboat used for the purpose of, or resulting in, the concentrating, driving, rallying, or stirring up of any migratory bird.
- It is unlawful for anyone to hunt or attempt to hunt any game animal or game bird on, from, or across any public highway or the shoulder, berm, borrow pit, or right-of-way of any public highway (the entire width between the boundary lines of every publicly maintained way when any part thereof is open to the use of the public for purposes of vehicular travel).



**Nontoxic Shot (MCA 87-3-403 and MCA 87-6-410)** - No person may take ducks, geese, swans, or coots while possessing shot (either in shot shells or as loose shot for muzzle loading) other than approved nontoxic shot.

Nontoxic shot is not required for webless migratory birds (sandhill crane, mourning dove, and snipe) except on national wildlife refuges and waterfowl production areas. However, it is unlawful for anyone to use or possess a shotgun shell or ammunition loaded with or containing other than federally approved nontoxic shot while hunting, taking, or attempting to take ducks, geese, swans, or coots. If hunters have specific questions regarding this regulation, please inquire at the local refuge office.

**Possession Limit** - The number of birds that may be possessed at any time in any form: fresh, stored in freezers or lockers, salted, smoked, dried, canned, or preserved.

**Possession Limit while in the Field** - No person shall possess more than one daily bag limit while in the field, or while returning from the field to one's vehicle, hunting camp, home, etc.

**Possession of Live Birds** - Wounded birds reduced to possession shall be immediately killed and included in the daily bag limit.

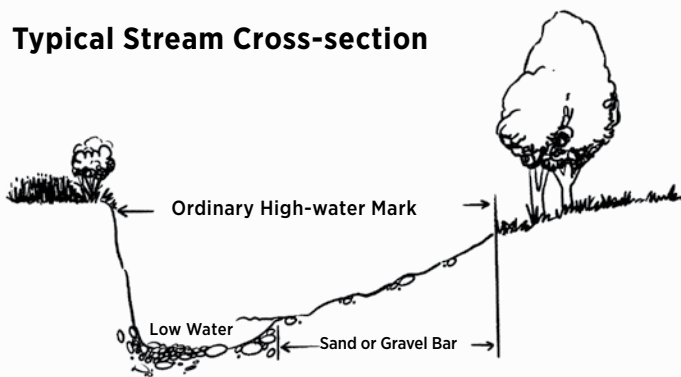
**Recorded Animal Sounds (MCA 87-6-401)** - It is unlawful to use any recorded or electrically amplified bird or animal calls or sounds or imitations of bird or animal calls or sounds to assist in the hunting, taking, killing, or capturing of any wildlife except predatory animals, wolves, and those birds not protected by state or federal law.

**Selling/Possession of Migratory Game Birds** - Title 50, Code of Federal Regulations, Part 20.91. Any person may possess, purchase, sell, barter, or transport for the making of fishing flies, and for similar commercial uses the feathers of migratory waterfowl.

**Exception:** No person shall sell, barter, or offer to purchase, sell, or barter for millinery or ornamental use the feathers or mounted specimens of migratory game birds.

**Stream Access (MCA 23-2-301)** - Hunting for upland game birds and waterfowl is lawful between the ordinary high-water mark of rivers and streams. Hunters will need landowner permission to retrieve any upland game birds or waterfowl that fall above the ordinary high-water mark. "Ordinary high-water mark" means the line that water impresses on land by covering it for sufficient periods to cause physical characteristics that distinguish the area below the line from the area above it. Characteristics of the area below the line include, when appropriate, but are not limited to deprivation of the soil of substantially all terrestrial vegetation and destruction of its agricultural vegetative value. A flood plain adjacent to surface waters is not considered to lie within the surface waters' high-water marks.

### Typical Stream Cross-section



### Transporting Waterfowl, Sandhill Cranes, Mourning Doves & Snipe -

**Species Identification Requirement** - No person shall transport within the United States any migratory game birds, except doves and band-tailed pigeons, unless the head or one fully feathered wing remains attached to each such bird at all times while being transported from the place where taken until they have arrived at the personal abode of the possessor or a migratory bird preservation facility.

**Tagging** - No person shall give, put, or leave any migratory birds at any place or in custody of another person unless the

birds are tagged by the hunter with the following information: 1) the hunter's signature; 2) the hunter's address; 3) the total number of birds involved, by species; 4) the dates such birds were killed. Tagging is required if the birds are being transported by another person for the hunter, or if the birds have been left for cleaning, storage (including temporary storage), shipment, or taxidermy services.

**Shipping** - No person shall ship migratory game birds unless the package is marked on the outside with: (1) the name and address of the person sending the birds, (2) the name and address of the person to whom the birds are being sent, and (3) the number of birds, by species, contained in the package.

### Unlawful Posting of State or Federal Land (MCA 45-8-115)

It is unlawful for a person to knowingly post land that is under the ownership or control of the state or federal government to restrict access or use of state or federal land.

### Waste of Game (MCA 87-6-205)

**Wanton Waste** - No person shall kill or cripple any migratory game bird pursuant to this part without making a reasonable effort to retrieve the bird, and retain it in his/her actual custody. Under Montana law, it is unlawful to waste any part of a game bird suitable for food. For migratory birds, suitable for food means the breast meat.

**Whooping Cranes** - Whooping cranes are protected by law. It is unlawful to take or attempt to take this bird. If a whooping crane is sighted, please call 406-444-2612. For more information on distinguishing sandhill cranes and waterfowl from the protected, endangered whooping crane, you may go to the USFWS website.

### General Information

**Duck Identification** - Most FWP regional offices have free waterfowl ID guides. An electronic version of this guide (Waterfowl Identification in the Central Flyway) and other duck ID information, including a video guide to identifying ducks by wings, can be found at: [centralflyway.org/education/](http://centralflyway.org/education/).

**Eurasian Collared Doves** - An exotic species now found throughout much of Montana, especially in and near cities and towns. They are:

- An unprotected species, as designated by the Montana Fish and Wildlife Commission, that may be taken without license, season, or limit. They do not count against a hunter's mourning dove limit.
- Different from a mourning dove in that they are larger, have a rounded tail rather than a pointed one, and they have a black ring around the back of the neck.

**Reporting Banded Birds** - Internet reporting of bird bands is encouraged and may be easily done by going to: [www.report-band.gov](http://www.report-band.gov). In most cases, you will quickly receive information on when and where a bird was banded.

**Waterfowl Information** - The U.S. Fish and Wildlife Service site, [www.fws.gov/program/migratory-birds](http://www.fws.gov/program/migratory-birds), has links to information about waterfowl and other birds. In about mid-August, it will have the waterfowl status report.

### Hunter Land Access

**Hunters, it is your responsibility to know where you are, to know who owns the land, and to know what access restrictions apply.**

**Fishing Access Sites** - Many of Montana's Fishing Access Sites (FAS) offer hunting opportunities, however, certain restrictions may apply such as no-hunting safety zones and/or restrictions on the type of hunting weapon or firearm that may be used. Refer to the Fishing Access Site website at [myfwp.mt.gov/fishMT/explore](http://myfwp.mt.gov/fishMT/explore) for site-specific information, opportunities, and restrictions.

**Montana State Parks** - Some of Montana's State Parks provide hunting opportunities; however, certain restrictions may apply, such as no-hunting safety zones and/or restrictions on the type of hunting weapon or firearm that may be used. Contact the specific park and/or refer to the Montana State Park website at [fwp.mt.gov/stateparks/](http://fwp.mt.gov/stateparks/) for site specific information regarding hunting opportunities and restrictions.

### Federal Land Access

- National Parks are closed to hunting.
- National Wildlife Refuges - More restrictive regulations may apply to national wildlife refuges or Federal Waterfowl Produc-

tion Areas open to public hunting. For additional information on federal regulations visit: [www.fws.gov/refuges/refugeLocatorMaps/Montana](http://www.fws.gov/refuges/refugeLocatorMaps/Montana) or inquire at the local refuge office.

- For hunting opportunities on federal lands such as U.S. Forest Service or U.S. Bureau of Land Management, inquire at the local Federal office.
- Access to public lands through private land requires permission of the private landowner, lessee, or their agent.

**Indian Reservations** – Hunters hunting migratory birds on Indian Reservations should check Indian Reservation regulations. State regulations apply to deeded land and the Bighorn River within the Crow Indian Reservation. The State of Montana and the Confederated Salish and Kootenai Tribes have entered into a cooperative management agreement on the Flathead Reservation. Please check for migratory bird regulations specific to the Flathead Reservation. For information, call FWP at 406-752-5501 or the Tribes at 406-883-2888 ext 7200.

**Railroad Access** – Railroads and railroad rights-of-way are private property and may not be hunted without permission, nor should they be used as access to other lands (private or public) without explicit permission from the railroad. Consult the individual railroad for details.

**State School Trust Lands** - Additional information, including closures and restrictions, is available from the DNRC at 406-444-2074.

- A Conservation License provides hunters, anglers, and trappers access to lawfully accessible State School Trust Lands for related activities during applicable seasons. Additional permitting is required through the Department of Natural Resources and Conservation (DNRC) for trapping on trust lands.
- Overnight use must not exceed the following limits: two consecutive days on leased land, 16 consecutive days within designated campgrounds or on unleased land.
- Motorized travel is only allowed on public roads or on roads designated as open. This restriction applies to all activity including game retrieval.
- Firearms may not be discharged upon trust lands within one-quarter mile of inhabited dwellings or outbuildings without permission of the inhabitant.
- Open fires are prohibited outside of fire pits within designated campgrounds.

**State Wildlife Management Areas (WMA)** - WMAs that provide game animal winter range, are closed to public entry from the day following the end of the general deer/elk season or Dec. 1, whichever is later, to noon on May 15 each year, as posted.

- **Exception:** Blackfoot Clearwater WMA from the day following the end of the general deer/elk season or Dec. 1, whichever is earlier, through the remainder of the hunting season, that portion of Cottonwood Creek lying downstream from the bridge (at WMA headquarters) including the ditch and pond (DU pond) that are connected to the creek will remain open to hunting for ducks and geese only, as posted.
- **Exception:** Kootenai Falls WMA is open year long; Porcupine (Gallatin), Dome Mountain, Bear Creek and Wall Creek WMAs open May 1.
- Canyon Ferry WMA designated access gates for Ponds 2, 3, and 4 will be opened at noon the day prior to the opening of the youth and general waterfowl seasons.

## Statewide Closures

**Region 2: Warm Springs Pond No. 3 (Deer Lodge County):** An area of land comprising portions of Sections 1, 211 and 12, T4N R10, portions of Sections 30 and 31, T5N, R9W, and portions of Sections 25 and 36, T5N, R10W, described as follows: Beginning at the junction of Interstate 90 and the Opportunity Road; then northerly on said road to the northerly base of the dike of Warm Springs Settling Pond No. 3; then northwesterly along the base of said dike to the area road passing through the Mill-Willow Bypass; then due west from junction of base of said dike and road to Interstate 90 (as posted), then southerly along said interstate to its junction with Opportunity Road, the point of beginning.

**Region 3: Helena Valley Regulating Reservoir (Lewis & Clark County):** The Bureau of Reclamation Regulating Reservoir located in Sections 4, 5, 8, 9, 16 and 17, T10N, R2W in the Helena Valley as posted. (This area will be open to hunting until the opening of the waterfowl season, then it will be closed to all hunting.)

**Region 3: South Half of Lake Helena (Lewis & Clark County):** Beginning at a point in the southwest part of Lake Helena to be marked by a red buoy, then in a southwesterly direction to the south shore, then south approximately ½ mile, then in an easterly direction 1-1/2 miles, then north ¼ mile, then east ¾ mile to the west bank of the BLM drain ditch D-7, then down the west bank of the drain ditch to the lake and out into the lake a distance of 400 yards to a point marked by a red buoy, then in a southwesterly direction across the lake to the point of beginning in parts of Sections 23, 24, 25 and 26, T11N, R3W, and in parts of Sections 19 and 30, T11N, R2W. This area is closed to the hunting, harassment, or molesting of migratory waterfowl except for the direct and immediate foot, boat or dog retrieval of downed game having fallen in the closed area.

**Region 3: Portion of the Manhattan Game Closure:** Beginning at the intersection of the west bank of the West Gallatin River and Interstate 90, then running west along the south boundary of said Interstate to a point near the interstate which leads to the ranch entrance of the R. A Young Ranch, then southwesterly to the east bank of the Spring Creek irrigation canal, then southwesterly along the east bank of said canal to the closest point to the Perk's Canal, then (as posted) westerly to the Perk Canal, then southerly along the east bank of the Perk Canal to Camp Creek, then southerly along the southeast side of Camp Creek to a left fork known as Spring Creek, then southerly along the southeast bank of Spring Creek to the south line of Section 23, T1N, R3E, then east along the south line of Sections 23 and 24, T1N, R3E, and Section 19 T1N, R4E, to the West Gallatin River, then north along the west bank of said river to its intersection with Interstate 90, the point of beginning.

**Region 3 and Region 4: Gates of the Mountains Game Preserve:** No hunting. Beginning in Section 2, T12N, R3W at the southeast corner of Upper Holter Lake, then proceeding westerly along the northern shoreline of Upper Holter Lake in the Gates of the Mountains area located in Lewis and Clark County, then northerly along Stoney Point Beacon Road, then northerly along the powerline to said beacon, then along Bulldozer Road to the point of the ridge in Section 23, T13 N, R3W, then northerly to the Missouri River, then easterly across said river and lake to the USFS boundary to the wilderness boundary, then south along wilderness boundary to the southeast corner of Section 1, T12N, R3W, then west back to Upper Holter Lake, the point of beginning. Intending hereby to include in said game preserve all the territory adjacent of the Gates of the Mountains area, shall be called and known as the Gates of the Mountains Game Preserve.

**Region 4: Freezout Wildlife Management Area: (Teton County):** SW1/4, Section 19, Sections 29 and 30, T22N, R3W, W1/2 Section 12, W1/2 of E1/2 Section 12, and that portion of Sections 13 and 24 within the posted boundary of the Freezout Wildlife Management Area, T22N, R4W. This area will be open to upland game bird hunting until the opening of the general waterfowl season. From the opening of the waterfowl season through November 19, no hunting, access or harassment of wildlife will be allowed except for the direct and immediate foot, boat or dog retrieval of downed game having fallen in the closed area. This area will then reopen for all hunting from November 20 to the end of the season.

**Region 4: Missouri River (Cascade County):** The Missouri River below the ordinary high water inclusive of all islands, backwaters, and sandbars, beginning at the confluence of Sand Coulee Creek and the Missouri River, Section 36, T20N, R3E, then downstream to Black Eagle Dam, Section 6, T20N, R4E.

**Region 6: McLean Reservoir (Hill County):** Approximately 2,560 acres located in Sections 16, 17 20, 21, T36N, R15E.

**Region 6: Nelson Reservoir (Phillips County):** All of those parts of Nelson Reservoir and within 300 yards of its shoreline within the following described sections: Sections 13, 14, 15, 22, 23, 24, 25, 26, 27, 31, 32, 33, 34 and 35, T32N, R32E; and Sections 25 and 26, T32N, R31E; and Section 1, T31N, R31E; and Sections 3, 4, 5 and 6, T31N, R32E.

**Region 6: Sands Lake (Hill County):** SW ¼, Section 18, T32N, R16E.

**Region 7: Treasure & Rosebud counties:** Beginning at the junction of the Bighorn and Yellowstone rivers, then east down the Yellowstone River to the Rosebud-Custer County line, east of Hathaway, Montana (as posted). This closure shall be within the confines of the normal stream flow and shall include all islands, backwaters and sandbars.

# Statewide- Snipe, Mourning Dove, and Sandhill Crane

License	Quota	Season Dates	Bag Limit	Additional Information
---------	-------	--------------	-----------	------------------------

## Common (Wilson's) Snipe

-	-	Sept. 1-Dec. 16	8 daily and 24 in possession	
---	---	-----------------	------------------------------	--

## Mourning Dove

-	-	Sept. 1-Oct. 30	15 daily and 45 in possession	It is unlawful to shoot mourning doves resting on utility lines or fixtures adjacent to those lines.
---	---	-----------------	-------------------------------	--

## Sandhill Crane Special Drawing Licenses

All sandhill crane hunting in the Pacific Flyway and in Wheatland, Meagher, Carbon, and Golden Valley counties and those portions of Sweetgrass and Stillwater counties north of I-90 is by special license only. Applicants must possess a current year Conservation and Base Hunting License. Hunters may apply for a crane special license online at [ols.fwp.mt.gov](https://ols.fwp.mt.gov) or over the counter at any FWP regional or area office no later than June 1. Applicants may apply for only one area and must specify the hunting area for which they are applying.

280-01	5	Sept. 1-Oct. 30	1 sandhill crane	Only valid in Warm Springs portion of Deer Lodge County.
--------	---	-----------------	------------------	--

Warm Springs portion of Deer Lodge County: those portions of Deer Lodge County lying within the following described boundary: beginning at the intersection of I-90 and Highway 273, then westerly along Highway 273 to the junction of Highway 1, then southeast along said highway to Highway 275 at Opportunity, then east along said highway to East Side County Road, then north along said road to Perkins Lake, then west on said lane to I-90, then north on said interstate to the junction of Highway 273, the point of beginning. Except for sections 13 and 24, T5N, R10W; and Warm Springs Pond number 3.

284-01	40	Sept. 1-Oct. 30	2 sandhill cranes	Only valid in Ovando-Helmville area. Successful applicants will receive two 284-01 Sandhill Crane licenses.
--------	----	-----------------	-------------------	---

Ovando-Helmville area: that portion of the Pacific Flyway, located in Powell County lying within the following described boundary: beginning at the junction of State Routes 141 and 200, then west along Route 200 to its intersection with the Blackfoot River at Russell Gates Fishing Access Site (Powell-Missoula County line), then southeast along said river to its intersection with the Ovando-Helmville Road (County Road 104) at Cedar Meadows Fishing Access Site, then south and east along said road to its junction with State Route 271 (at Main Street in Helmville), then east along said route to its junction with State Route 141, then north along said route to its junction with State Route 200, the point of beginning.

380-01	150	Sept. 1-Oct. 30	2 sandhill cranes	Only valid in Beaverhead, Gallatin, Jefferson, and Madison counties. Successful applicants will receive two 380-01 Sandhill Crane licenses.
--------	-----	-----------------	-------------------	---

390-01	25	Sept. 1-Oct. 30	2 sandhill cranes	Only valid in Broadwater County. Successful applicants will receive two 390-01 Sandhill Crane licenses.
--------	----	-----------------	-------------------	---

480-01	30	Sept. 1-Oct. 30	2 sandhill crane	Only valid in Cascade and Teton counties. Successful applicants will receive two 480-01 Sandhill Crane licenses.
--------	----	-----------------	------------------	--

586-01	70	Sept. 1-Oct. 30	2 sandhill cranes	Only valid in Golden Valley, Wheatland, and Meagher counties and those portions of Sweetgrass and Stillwater counties north of I-90. Successful applicants will receive two 586-01 Sandhill Crane licenses.
--------	----	-----------------	-------------------	---

599-00	30	Sept. 1-Oct. 30	2 sandhill cranes	Only valid in Carbon County. Successful applicants will receive two 599-00 Sandhill Crane licenses.
--------	----	-----------------	-------------------	---

## Sandhill Crane Over-the-Counter Permit

Persons wishing to hunt sandhill cranes in the Central Flyway outside of the special license drawing areas must obtain a free permit available from all statewide Fish, Wildlife & Parks offices and license providers.

-	-	Oct. 4-Nov. 30	3 daily and 9 in possession	<b>Exception 1:</b> That area south and west of I-90 is closed to the hunting of sandhill cranes except for Carbon County with the 599-00 license. <b>Exception 2:</b> Hunting in Golden Valley, Wheatland, and Meagher counties and those portions of Stillwater and Sweetgrass counties north of I-90 can only be done with a 586-01 license.
---	---	----------------	-----------------------------	--

# Statewide- Waterfowl

## Special Two-Day Youth Waterfowl Season Sept. 27-28, 2025 – Statewide

The U.S. Fish & Wildlife Service is allowing two additional days to provide a special hunting opportunity to encourage youth participation in waterfowling. Lawfully licensed youth ages 15 and under may hunt ducks, mergansers, geese, and coots statewide on these days. The bag limit, shooting hours, and all other regulations that apply to the regular waterfowl season shall apply to this special season.

**Exception:** Canyon Ferry: Shooting hours will be one-half (1/2) hour before sunrise to noon Sept. 27 and 28.



# Pacific Flyway - Waterfowl

The Pacific Flyway includes Hill, Chouteau, Cascade, Meagher and Park counties and all counties lying west of these.



## Pacific Flyway

### Ducks (including Mergansers)

Daily bag limit shall be 7 ducks or mergansers. Daily bag limit shall not include more than 2 hen mallards, 3 pintail, 2 redheads, 2 canvasbacks, and 2 scaup. Scaup season closes Dec. 28. The possession limit may not exceed three times the daily bag limit of any species and sex.

Sept. 27 - Sept. 28	Only lawfully licensed youth ages 15 and under (see p 2).
Oct. 4 - Dec. 28	Standard bag limit. Please note Pacific Flyway exceptions.
Dec. 29 - Jan. 16	Standard bag limit excluding scaup. Please note Pacific Flyway exceptions.

### Coots

Bag Limit: 25 daily and in possession

Sept. 27 - Sept. 28	Only lawfully licensed youth ages 15 and under (see p 2).
Oct. 4 - Jan. 16	Please note Pacific Flyway exceptions.

### Geese

Daily limit: 20 white geese (Snow, Blue, Ross's) and 5 dark geese (all other geese). The possession limit is three times the daily bag limit.

Sept. 27 - Sept. 28	Only lawfully licensed youth ages 15 and under (see p 2).
Oct. 4 - Jan. 16	Please note Pacific Flyway exceptions.

### Falconry: Ducks (including Mergansers), Coots and Geese

Bag Limit: For all permitted migratory birds, the bag limit is 2 daily and 6 in possession, singly or in the aggregate, during the regular hunting season.

Oct. 4 - Jan. 16	See Exceptions for Ducks, Coots & Geese.
------------------	--

## Exceptions – Pacific Flyway Ducks, Coots & Geese

**Exception 1:** Canyon Ferry (see legal description below): Oct. 4 - Oct. 10, 2025, and the special two-day youth waterfowl season Sept. 27-28, 2025, hunting hours for all ducks, geese, mergansers, and coots shall be **one-half hour before sunrise to noon daily**; thereafter, Oct. 11, 2025, until close of the season, regular hunting hours apply.

**Exception 2:** Cochrane Reservoir, Morony Reservoir, and Ryan Reservoir in Cascade County are closed to waterfowl hunting.

**Canyon Ferry Legal Description:** Those portions of Broadwater, Lewis and Clark and Jefferson counties as follows: Beginning at Canyon Ferry Dam, then in a westerly and southerly direction along State Route 284 to US Highway 287, then east along said highway approximately one-quarter (1/4) mile to the Jefferson- Broadwater County line, then southerly along said line to the SW corner of T7N, R1W, then easterly along the south boundary of said township to its intersection with Indian Creek, then easterly down said creek to its intersection with US Highway 287, then southerly along said highway to its intersection with U. S. Highway 12 at Townsend, then easterly along said highway to the Broadwater-Meagher County line, then northerly along said line to the head of Maggie Gulch, then southerly down said gulch to State Route 284, then westerly along said highway to Canyon Ferry Dam, the point of beginning.

**To learn about Montana's Migratory Bird Wetland Program and how your state "duck stamp" dollars are spent, go to:**

[fwp.mt.gov/conservation/habitat/migratory-bird-wetland-program](http://fwp.mt.gov/conservation/habitat/migratory-bird-wetland-program)

**Turn In Poachers. Enough is Enough! TIPMONT.MT.GOV**

## Pacific Flyway (continued)

### Swan-Hunting by Drawing Only

License	Quota	Season Dates	Bag Limit	Additional Information
481-20	500	Oct. 11 - Dec. 5	1 swan	Swan hunters must have, as a means of retrieving swans, a watercraft, a dog capable of retrieving, or chest-high waders while hunting the dikes at Freezout.

Hunting in Cascade, Chouteau, Liberty, Hill, Toole, and portions of Teton and Pondera counties by special swan permit only. Those portions of Teton and Pondera counties lying west of US Highway 287 from Augusta to Choteau and US Highway 89 from Choteau to the Blackfeet Indian Reservation are closed to hunting of all swans. The remainder of the Pacific Flyway within Montana is closed to swan hunting. Hunting only by special permit. Application deadline is June 1. Hunters must apply in only one flyway. Applicants must possess a current year Conservation and Base Hunting License.

Hunters may apply for a swan special license online at [fwp.mt.gov](http://fwp.mt.gov) OR over the counter at any FWP regional or area office no later than June 1.

#### 72 hour Reporting Requirement:

Federal regulations require that hunters shooting a swan in the Pacific Flyway portion of Montana must complete and return a Swan Bill Measurement Card within 72 hours of harvesting a swan. Bill measurement cards may be returned to Montana FWP by:

- 1) deposit in regular U.S. mail or,
- 2) deposit in Swan Bill Measurement Card Deposit Boxes situated in numerous locations at Freezout WMA.

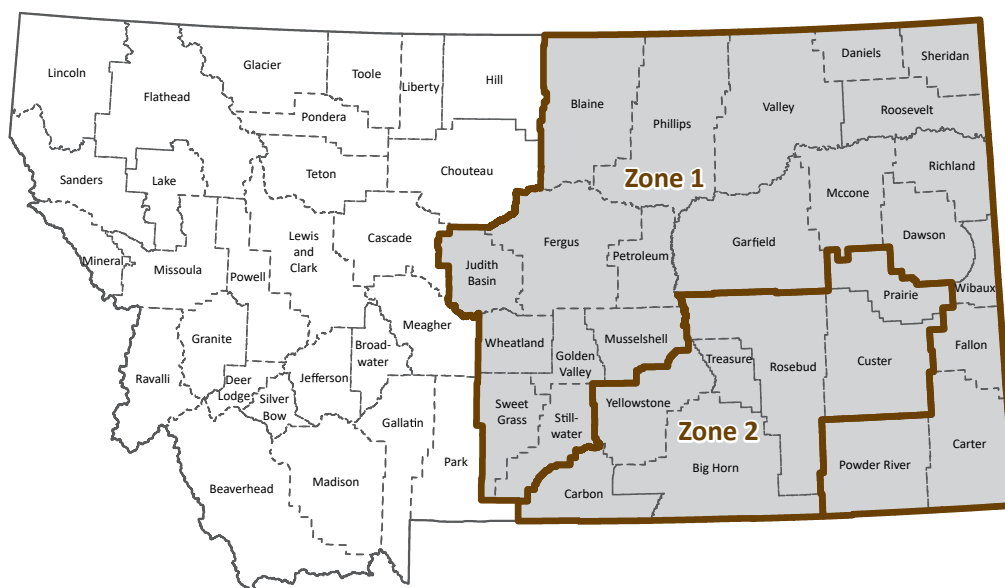


## Bird Hunters: Know How to Release Your Dogs from Snares and Traps

For more information, go to the FWP website at [fwp.mt.gov/hunt/trapping](http://fwp.mt.gov/hunt/trapping) and click on the links under “Helpful Information.”

## Central Flyway - Waterfowl

The Central Flyway includes Blaine, Fergus, Judith Basin, Wheatland, Sweet Grass, Stillwater and Carbon counties and all counties lying east of these.



**Zone 1 (Ducks, Coots & Geese):** Includes Blaine, Carter, Daniels, Dawson, Fallon, Fergus, Garfield, Golden Valley, Judith Basin, McCone, Musselshell, Petroleum, Phillips, Powder River, Richland, Roosevelt, Sheridan, Stillwater, Sweet Grass, Valley, Wheatland and Wibaux counties.

**Zone 2 (Ducks, Coots & Geese):** Includes Big Horn, Carbon, Custer, Prairie, Rosebud, Treasure and Yellowstone counties.



## Central Flyway

### Ducks (including Mergansers)

Bag limit: The daily bag limit is 6 ducks or mergansers. The daily bag limit may contain no more than 5 mallards of which no more than 2 may be hens, 3 wood ducks, 2 redheads, 2 hooded mergansers, 3 pintail, 2 canvasbacks, and 1 scaup. During the first 9 days of the regular duck season in both Zones (Oct. 4 - Oct. 12), the daily bag may include 2 additional blue-winged teal. The possession limit may not exceed three times the daily bag limit of any species and sex.

Zone 1	Zone 2
Sept. 27 - Sept. 28 Only licensed youth ages 15 and under	Sept. 27 - Sept. 28 Only licensed youth ages 15 and under
Oct. 4 - Jan. 8	Oct. 4 - Oct. 12
-	Oct. 25 - Jan. 20

### Coots

Bag Limit: 15 daily. The possession limit is three times the daily bag limit.

Zone 1	Zone 2
Sept. 27 - Sept. 28 Only licensed youth ages 15 and under	Sept. 27 - Sept. 28 Only licensed youth ages 15 and under
Oct. 4 - Jan. 8	Oct. 4 - Oct. 12
-	Oct. 25 - Jan. 20

### Geese

Daily limit: 20 white geese (Snow, Blue, Ross's) and 5 dark geese (all other geese).  
The possession limit is three times the daily bag limit.

Zone 1	Zone 2
Sept. 27 - Sept. 28 Only licensed youth ages 15 and under	Sept. 27 - Sept. 28 Only licensed youth ages 15 and under
Oct. 4 - Jan. 16	Oct. 4 - Oct. 12
-	Oct. 25 - Jan. 28

### Falconry: Ducks (including Mergansers) and Coots

Bag Limit: For all permitted migratory birds, the bag limit is 2 daily and 6 in possession, singly or in the aggregate, during the regular hunting season and the extended falconry season.

Zone 1	Zone 2
Sept. 24 - Jan. 8	Sept. 24 - Oct. 12
-	Oct. 25 - Jan. 20

### Falconry: Geese

Bag Limit: For all permitted migratory birds, the bag limit is 2 daily and 6 in possession, singly or in the aggregate, during the regular hunting season and the extended falconry season.

Zone 1	Zone 2
Oct. 4 - Jan. 16	Oct. 4 - Oct. 12
-	Oct. 25 - Jan. 28

### Swan-Hunting by Special License Only

License	Quota	Season Dates	Bag Limit	Additional Information
684-20	500	Oct. 4 - Jan. 8	1 swan	Application deadline is June 1. Must apply in only one flyway.

Applicants must possess a current year Conservation and Base Hunting License. Hunters may apply for a swan special license online at fwp.mt.gov or over the counter at any FWP regional or area office no later than June 1. Surplus Central Flyway swan special licenses will be issued on a first-come, first-served basis beginning Aug. 12, either online, or over the counter at any FWP regional or area office. For online requests, allow time for a permit, letter, swan tag, and bill card to be mailed to you.

#### 72 hour Reporting Requirement:

Federal regulations require that hunters shooting a swan in the Central Flyway portion of Montana must complete and return a Swan Bill Measurement Card within 72 hours of harvesting a swan. Bill measurement cards may be returned to Montana FWP by:

1) deposit in regular U.S. mail

## Lethality Table

The Lethality Table below is intended to help hunters select the most appropriate nontoxic shotshell load for the type of hunting they intend to do. It provides field-tested data collected and analyzed by Tom Roster and the Cooperative North American Shotgun Education Program. Montana was an active member of this program. The database is comprised only of birds taken with one shot at known ranges under normal hunting conditions. All birds were necropsied and X-rayed from two angles. Hunters can find information in the table on shot-size selection, maximum effective range for various pellets on different sized birds, and the pattern density needed to achieve a lethal load and cleanly kill a bird.

It takes a combination of penetration and pattern density to effectively harvest a bird. Testing by Tom Roster showed that pellets need to penetrate at least  $\frac{2}{3}$  to  $\frac{3}{4}$  of the way through a bird's body in order to result in a clean kill. The pellets need to strike a lethal area (heart, lungs, spinal column, brain). Also required is a pattern density that, when placed on the front half of a bird, will result in sufficient pellets striking those areas. Developing the shooting skills needed to consistently hit the targeted bird in the front half of the body is a responsibility of an ethical hunter.

Nontoxic shot is not required for webless migratory birds (sandhill crane, mourning dove, and snipe) except on national wildlife refuges and waterfowl production areas. However, it is unlawful for anyone to use or possess a shotgun shell or ammunition loaded with or containing other than federally approved nontoxic shot while hunting, taking, or attempting to take ducks, geese, swans, or coots. If hunters have specific questions regarding this regulation, please inquire at the local refuge office.

### TOM ROSTER'S 2016 NONTOXIC SHOT LETHALITY TABLE<sup>©</sup>

Proven Nontoxic Loads For Waterfowl, Doves, & Upland Game Birds' <i>Vel. Range Tested: 1,225 - 1,700 FPS</i>	Observed Hunters' Typical Shooting Range During Activity (Yards)	Most Effective Nontoxic Shot Size(s) For Birds Listed Under ACTIVITY At The Distances Listed In The Second Column	Minimum Load Weight (Ounces)	Minimum Pellet Hits Needed on Lethal Areas for Clean Kills	Minimum Pattern Count Needed at Any Distance for Clean Kills (# of Pellets in 30" Circle)	Most Effective Choke(s) at Distance (Given n Lead Shot Choke Designations)	NOTE: The pellets in the steel shot loads listed in this table were traditional, highly spherical ball-shaped pellets of ~ 7.86 g/cc density and 90-95 DPH hardness. The HEVI-Shot pellets were of 12.0 g/cc density and are harder than traditional steel pellets.
ACTIVITY							
<b>Large Geese At Long Range</b> Giant, Western, Atlantic and Interior Canadas	50-65 50-70	Steel BBB to T HEVI-Shot 2 to B	1-1/4 1-1/2	1-2 1-2	50-55 50-55	Improved Modified Improved Modified, Full	
<b>Large Geese Over Decoys</b>	35-50 35-50	Steel BB to BBB HEVI-Shot 2 to B	1-1/4 1-1/2	1-2 1-2	50-55 50-55	Improved Cylinder, Modified Improved Cylinder, Modified	
<b>Medium/Small Geese Long Range</b> Snow, White-fronted, Lesser Canadas	50-65 50-65	Steel BB to BBB HEVI-Shot 2	1-1/4 1-1/2	1-2 1-2	60-65 60-65	Improved Modified Improved Modified, Full	
<b>Medium/Small Geese Over Decoys</b>	35-50 35-50	Steel 2 to BB HEVI-Shot 4 to 2	1-1/8 1-1/4	1-2 1-2	60-65 60-65	Light Modified, Modified Improved Cylinder, Modified	
<b>Large Ducks At Long Range</b> Mallard, Black, Pintail, Goldeneye, Gadwall	45-65 45-65	Steel 2 to 1 HEVI-Shot 4	1-1/8 1-1/4	1-2 1-2	85-90 85-90	Improved Modified, Full Improved Modified, Full	
<b>Large Ducks Over Decoys</b>	20-45 20-45	Steel 6 to 2 HEVI-Shot 6 to 4	$\frac{3}{4}$ - 1 1-1/8	1-2 1-2	85-90 85-90	I.C. (20-35 Yds), Mod. (35-45 Yds) I.C. (20-35 Yds), Mod. (35-45 Yds)	
<b>Medium Ducks Over Decoys</b> Wigeon, Scaup, Shoveler	20-45 20-45	Steel 6 to 3 HEVI-Shot 6 to 4	1 1-1/8	1-2 1-2	115-120 115-120	I.C. (20-35 Yds), Mod. (35-45 Yds) I.C. (20-35 Yds), Mod. (35-45 Yds)	
<b>Small Ducks Over Decoys</b> Teal, Ruddy, Bufflehead	20-45 20-45	Steel 6 to 4 HEVI-Shot 6	1 1-1/8	1-2 1-2	135-145 135-145	Mod. (20-35 Yds), Full (35-45 Yds) Mod. (20-35 Yds), Full (35-45 Yds)	
<b>Ring-Necked Pheasants</b>	20-50 20-50	Steel 3 to 2 HEVI-Shot 6 to 4	1 1-1/8	2-3 2-3	90-95 90-95	I.C. (20-30 Yds), Mod. (30-50 Yds) I.C. (20-30 Yds), Mod. (30-50 Yds)	
<b>Turkeys (Head and Neck Shots)</b>	20-40	Steel 4; HEVI-Shot 6	1-1/4	3-4	210-230	Full or Extra Full	
<b>Mourning Doves</b>	20-45 20-45	Steel 8 to 7 HEVI-Shot 7½	$\frac{5}{8}$ - $\frac{3}{4}$ $\frac{3}{4}$	1-2 1-2	200-210 200-210	IC-8's/LM-7's (20-30 Yds); Mod > 30 Yd I.C. (20-30 Yds); Light Mod (30-45 Yd)	
<b>Northern Bobwhite, Quail</b>	20-30	Steel 8 to 7	$\frac{5}{8}$ - $\frac{3}{4}$	1-2	200-210	Imp. Cyl., Light Modified	
<b>Swatter Load For Wounded Birds</b>	20-30	Steel 7 to 6	1	1	175	Improved Modified, Full	

This table summarizes Tom Roster's analyses to date of the lethality data bases for certain of the 16 U.S. steel vs lead waterfowl & dove shooting tests published between 1968 & 2014 & one steel-only pheasant shooting test (1999) plus lethality data bases owned by ammunition companies for birds taken with nontoxic shotshell loads Roster tested for them & the CONSEP Org.

Note: Steel #BBB (.190") & HEVI-Shot #2 (.150") have exhibited the best all-around performance for taking geese; steel #3 (.140") & HEVI-Shot #4 (.130") the best all-around performance for taking ducks; steel #2 & HEVI-Shot #4 (.130") the best all-around performance for taking ring-necked pheasants; & steel 7's (.100") the best all-around performance for taking doves.

'These findings are derived from testing 2¼" 28 gauge; 3" 20 ga.; 2¾", 3" & 3½" 12 ga.; & 3½" 10 ga. steel loads; plus 2¾" 28 ga.; 2¾" & 3" 20 ga.; and 2¾" & 3" 12 ga. HEVI-Shot loads.

© Copyright 2016 by Tom Roster. For answers to questions on this table contact: Tom Roster, 1190 Lynnewood, Klamath Falls, OR, USA 97601. tomroster@charter.net

## 2025 Sunrise-Sunset Tables For Determining Hunting Hours

These tables, including adjustments for daylight savings time, are the official sunrise-sunset tables adopted by the Fish and Wildlife Commission for hunting in Montana. Authorized hunting hours for the taking of webless and migratory game birds begin one-half hour before sunrise and **end at sunset** each day of the hunting season. (Do not use times from other sources). The zones below are groups of counties and do not refer to hunting zones.



### ZONE 1 INCLUDES: Flathead, Granite, Lake, Lincoln, Mineral, Missoula, Ravalli and Sanders Counties

Day	Sept		Oct		Nov		Dec		Jan		Feb	
	Rise	Set	Rise	Set	Rise	Set	Rise	Set	Rise	Set	Rise	Set
A.M.	P.M.	A.M.	P.M.	A.M.	P.M.	A.M.	P.M.	A.M.	P.M.	A.M.	P.M.	P.M.
1	6:56	8:15	7:35	7:15	8:19	6:19	8:01	4:49	8:21	4:58	8:00	5:39
2	6:57	8:13	7:37	7:13	7:21	5:18	8:02	4:49	8:21	4:59	7:59	5:41
3	6:59	8:11	7:38	7:11	7:22	5:16	8:03	4:48	8:21	5:00	7:58	5:43
4	7:00	8:09	7:39	7:09	7:23	5:15	8:04	4:48	8:21	5:01	7:56	5:44
5	7:01	8:07	7:41	7:07	7:25	5:14	8:06	4:48	8:21	5:02	7:55	5:46
6	7:03	8:05	7:42	7:05	7:26	5:12	8:07	4:48	8:21	5:03	7:54	5:47
7	7:04	8:03	7:43	7:03	7:28	5:11	8:08	4:47	8:20	5:05	7:52	5:49
8	7:05	8:01	7:45	7:01	7:29	5:10	8:09	4:47	8:20	5:06	7:51	5:50
9	7:06	7:59	7:46	6:59	7:31	5:08	8:10	4:47	8:20	5:07	7:49	5:52
10	7:08	7:57	7:48	6:57	7:32	5:07	8:11	4:47	8:19	5:08	7:48	5:53
11	7:09	7:55	7:49	6:55	7:34	5:06	8:12	4:47	8:19	5:09	7:46	5:55
12	7:10	7:53	7:50	6:54	7:35	5:05	8:12	4:47	8:18	5:11	7:45	5:56
13	7:12	7:51	7:52	6:52	7:37	5:03	8:13	4:47	8:18	5:12	7:43	5:58
14	7:13	7:49	7:53	6:50	7:38	5:02	8:14	4:48	8:17	5:13	7:42	5:59
15	7:14	7:47	7:55	6:48	7:40	5:01	8:15	4:48	8:17	5:15	7:40	6:01
16	7:16	7:45	7:56	6:46	7:41	5:00	8:16	4:48	8:16	5:16	7:38	6:02
17	7:17	7:43	7:57	6:44	7:42	4:59	8:16	4:48	8:15	5:17	7:37	6:04
18	7:18	7:41	7:59	6:43	7:44	4:58	8:17	4:49	8:15	5:19	7:35	6:05
19	7:19	7:39	8:00	6:41	7:45	4:57	8:17	4:49	8:14	5:20	7:33	6:07
20	7:21	7:37	8:02	6:39	7:47	4:56	8:18	4:50	8:13	5:22	7:32	6:08
21	7:22	7:35	8:03	6:37	7:48	4:56	8:19	4:50	8:12	5:23	7:30	6:10
22	7:23	7:33	8:04	6:36	7:49	4:55	8:19	4:51	8:11	5:24	7:28	6:11
23	7:25	7:31	8:06	6:34	7:51	4:54	8:19	4:51	8:10	5:26	7:26	6:13
24	7:26	7:29	8:07	6:32	7:52	4:53	8:20	4:52	8:09	5:27	7:24	6:14
25	7:27	7:27	8:09	6:31	7:53	4:52	8:20	4:53	8:08	5:29	7:23	6:16
26	7:29	7:25	8:10	6:29	7:55	4:52	8:20	4:53	8:07	5:30	7:21	6:17
27	7:30	7:23	8:12	6:27	7:56	4:51	8:21	4:54	8:06	5:32	7:19	6:19
28	7:31	7:21	8:13	6:26	7:57	4:51	8:21	4:55	8:05	5:33	7:17	6:20
29	7:33	7:19	8:15	6:24	7:59	4:50	8:21	4:56	8:04	5:35	-	-
30	7:34	7:17	8:16	6:23	8:00	4:50	8:21	4:56	8:03	5:36	-	-
31	-	-	8:18	6:21	-	-	8:21	4:57	8:02	5:38	-	-

### ZONE 3 INCLUDES: Big Horn, Blaine, Carbon, Fergus, Golden Valley, Judith Basin, Musselshell, Petroleum, Phillips, Stillwater, Sweet Grass, Wheatland and Yellowstone Counties

Day	Sept		Oct		Nov		Dec		Jan		Feb	
	Rise	Set	Rise	Set	Rise	Set	Rise	Set	Rise	Set	Rise	Set
A.M.	P.M.	A.M.	P.M.	A.M.	P.M.	A.M.	P.M.	A.M.	P.M.	A.M.	P.M.	P.M.
1	6:38	7:57	7:17	6:56	8:01	6:01	7:43	4:30	8:04	4:39	7:43	5:21
2	6:39	7:55	7:18	6:55	7:03	4:59	7:45	4:30	8:04	4:40	7:41	5:22
3	6:40	7:53	7:20	6:53	7:04	4:58	7:46	4:29	8:04	4:41	7:40	5:24
4	6:42	7:51	7:21	6:51	7:06	4:56	7:47	4:29	8:04	4:42	7:39	5:25
5	6:43	7:49	7:23	6:49	7:07	4:55	7:48	4:29	8:03	4:43	7:37	5:27
6	6:44	7:47	7:24	6:47	7:09	4:54	7:49	4:29	8:03	4:44	7:36	5:28
7	6:45	7:45	7:25	6:45	7:10	4:52	7:50	4:28	8:03	4:46	7:34	5:30
8	6:47	7:43	7:27	6:43	7:12	4:51	7:51	4:28	8:03	4:47	7:33	5:31
9	6:48	7:41	7:28	6:41	7:13	4:50	7:52	4:28	8:02	4:48	7:31	5:33
10	6:49	7:39	7:29	6:39	7:15	4:48	7:53	4:28	8:02	4:49	7:30	5:35
11	6:51	7:37	7:31	6:37	7:16	4:47	7:54	4:28	8:01	4:50	7:28	5:36
12	6:52	7:35	7:32	6:35	7:17	4:46	7:55	4:28	8:01	4:52	7:27	5:38
13	6:53	7:33	7:34	6:33	7:19	4:45	7:56	4:28	8:00	4:53	7:25	5:39
14	6:55	7:31	7:35	6:31	7:20	4:44	7:57	4:29	8:00	4:54	7:24	5:41
15	6:56	7:29	7:36	6:30	7:22	4:42	7:57	4:29	7:59	4:56	7:22	5:42
16	6:57	7:27	7:38	6:28	7:23	4:41	7:58	4:29	7:58	4:57	7:20	5:44
17	6:59	7:25	7:39	6:26	7:25	4:40	7:59	4:29	7:58	4:58	7:19	5:45
18	7:00	7:23	7:41	6:24	7:26	4:39	7:59	4:30	7:57	5:00	7:17	5:47
19	7:01	7:21	7:42	6:22	7:28	4:38	8:00	4:30	7:56	5:01	7:15	5:48
20	7:02	7:19	7:44	6:20	7:29	4:37	8:01	4:31	7:55	5:03	7:14	5:50
21	7:04	7:17	7:45	6:19	7:30	4:37	8:01	4:31	7:55	5:04	7:12	5:51
22	7:05	7:15	7:47	6:17	7:32	4:36	8:02	4:32	7:54	5:06	7:10	5:53
23	7:06	7:13	7:48	6:15	7:33	4:35	8:02	4:32	7:53	5:07	7:08	5:54
24	7:08	7:10	7:49	6:14	7:35	4:34	8:02	4:33	7:52	5:08	7:06	5:56
25	7:09	7:08	7:51	6:12	7:36	4:33	8:03	4:33	7:51	5:10	7:05	5:57
26	7:10	7:06	7:52	6:10	7:37	4:33	8:03	4:34	7:50	5:11	7:03	5:59
27	7:12	7:04	7:54	6:09	7:38	4:32	8:03	4:35	7:49	5:13	7:01	6:00
28	7:13	7:02	7:55	6:07	7:40	4:32	8:03	4:36	7:47	5:14	6:59	6:02
29	7:14	7:00	7:57	6:05	7:41	4:31	8:04	4:37	7:46	5:16	-	-
30	7:16	6:58	7:58	6:04	7:42	4:31	8:04	4:37	7:45	5:18	-	-
31	-	-	8:00	6:02	-	-	8:04	4:38	7:44	5:19	-	-

### ZONE 2 INCLUDES: Beaverhead, Broadwater, Cascade, Choteau, Deer Lodge, Gallatin, Glacier, Hill, Jefferson, Lewis & Clark, Liberty, Madison, Meagher, Park, Pondera, Powell, Silver Bow, Teton and Toole Counties.

Day	Sept		Oct		Nov		Dec		Jan		Feb	
	Rise A.M.	Set P.M.	Rise A.M.	Set P.M.	Rise A.M.	Set P.M.	Rise A.M.	Set P.M.	Rise A.M.	Set P.M.	Rise A.M.	Set P.M.
1	6:49	8:06	7:27	7:07	8:11	6:12	7:52	4:42	8:12	4:52	7:52	5:32
2	6:50	8:04	7:29	7:05	7:12	5:11	7:53	4:42	8:12	4:53	7:50	5:34
3	6:51	8:03	7:30	7:03	7:13	5:09	7:54	4:42	8:12	4:54	7:49	5:35
4	6:53	8:01	7:31	7:01	7:15	5:08	7:56	4:41	8:12	4:55	7:48	5:37
5	6:54	7:59	7:33	6:59	7:16	5:06	7:57	4:41	8:12	4:56	7:46	5:38
6	6:55	7:57	7:34	6:57	7:18	5:05	7:58	4:41	8:12	4:57	7:45	5:40
7	6:56	7:55	7:35	6:55	7:19	5:04	7:59	4:41	8:11	4:58	7:44	5:41
8	6:58	7:53	7:37	6:54	7:21	5:02	8:00	4:41	8:11	4:59	7:42	5:43
9	6:59	7:51	7:38	6:52	7:22	5:01	8:01	4:41	8:11	5:00	7:41	5:44
10	7:00	7:49	7:39	6:50	7:24	5:00	8:02	4:41	8:10	5:01	7:39	5:46
11	7:01	7:47	7:41	6:48	7:25	4:59	8:02	4:41	8:10	5:03	7:38	5:48
12	7:03	7:45	7:42	6:46	7:27	4:58	8:03	4:41	8:10	5:04	7:36	5:49
13	7:04	7:43	7:44	6:44	7:28	4:56	8:04	4:41	8:09	5:05	7:35	5:51
14	7:05	7:41	7:45	6:42	7:29	4:55	8:05	4:41	8:08	5:06	7:33	5:52
15	7:07	7:39	7:46	6:41	7:31	4:54	8:06	4:41	8:08	5:08	7:31	5:54
16	7:08	7:37	7:48	6:39	7:32	4:53	8:06	4:41	8:07	5:09	7:30	5:55
17	7:09	7:35	7:49	6:37	7:34	4:52	8:07	4:42	8:06	5:10	7:28	5:57
18	7:10	7:33	7:50	6:35	7:35	4:51	8:08	4:42	8:06	5:12	7:27	5:58
19	7:12	7:31	7:52	6:33	7:36	4:50	8:08	4:42	8:05	5:13	7:25	6:00
20	7:13	7:29	7:53	6:32	7:38	4:49	8:09	4:43	8:04	5:15	7:23	6:01
21	7:14	7:27	7:55	6:30	7:39	4:49	8:09	4:43	8:03	5:16	7:21	6:03
22	7:16	7:25	7:56	6:28	7:41	4:48	8:10	4:44	8:02	5:17	7:20	6:04
23	7:17	7:23	7:58	6:27	7:42	4:47	8:10	4:45	8:02	5:19	7:18	6:05
24	7:18	7:21	7:59	6:25	7:43	4:46	8:11	4:45	8:01	5:20	7:16	6:07
25	7:19	7:19	8:00	6:23	7:45	4:46	8:11	4:46	8:00	5:22	7:14	6:08
26	7:21	7:17	8:02	6:22	7:46	4:45	8:11	4:47	7:59	5:23	7:13	6:10
27	7:22	7:15	8:03	6:20	7:47	4:44	8:12	4:47	7:57	5:25	7:11	6:11
28	7:23	7:13	8:05	6:18	7:48	4:44	8:12	4:48	7:56	5:26	7:09	6:13
29	7:25	7:11	8:06	6:17	7:50	4:43	8:12	4:49	7:55	5:28	-	-
30	7:26	7:09	8:08	6:15	7:51	4:43	8:12	4:50	7:54	5:29	-	-
31	-	-	8:09	6:14	-	-	8:12	4:51	7:53	5:31	-	-



## Contacts

### Montana Fish, Wildlife & Parks State Headquarters

1420 East 6th Avenue, PO Box 200701,

Helena, MT 59620-0701.....**406-444-2535**

**Hunter Education**.....**406-444-9948**

**Wildlife Division**.....**406-444-2612**

**Enforcement Division**.....**406-444-2452**

**Special Drawings** for deer, elk, antelope, moose, bighorn sheep,  
and mountain goat.....**406-444-2950**

**Licensing** for Resident and Nonresident  
fishing, upland game birds, migratory birds,  
black bear, and mountain lion.....**406-444-2535**

**Nonresident mailing list** for deer and  
elk big game combination licenses  
and regulations.....**406-444-2950**

**Montana State Parks**.....**406-444-3750**

**Hearing Impaired** (use Montana Relay).....**7-1-1 or 1-800-253-4091**



#### REGION 1

490 N Meridian Rd  
Kalispell, MT 59901  
(406) 752-5501

#### REGION 2

3201 Spurgin Rd  
Missoula, MT 59804  
(406) 542-5500

#### REGION 3

1400 South 19th Ave  
Bozeman, MT 59718-5496  
(406) 577-7900

HELENA Area Res Office  
(HARO)  
930 Custer Ave West  
Helena, MT 59620  
(406) 495-3260

BUTTE Area Res Office  
(BARO)  
1820 Meadowlark Ln  
Butte, MT 59701  
(406) 494-1953

#### REGION 4

4600 Giant Springs Rd  
Great Falls, MT 59405  
(406) 454-5840

LEWISTOWN Area Res  
Office (LARO)  
190 Terminal Dr.  
PO Box 938  
Lewistown, MT 59457  
(406) 538-4658

#### REGION 5

2300 Lake Elmo Dr  
Billings, MT 59105  
(406) 247-2940

#### REGION 6

1 Airport Rd  
Glasgow, MT 59230  
(406) 228-3700

HAVRE Area Res Office  
(HVARO)  
2165 Hwy 2 East  
Havre, MT 59501  
(406) 265-6177

#### REGION 7

352 I-94 Business Loop  
PO Box 1630  
Miles City, MT 9301  
(406) 234-0900

## Contacts Outside Fish, Wildlife & Parks

### Montana State Agencies

Agriculture  
406-444-3144  
Guides & Outfitters  
406-841-2300  
Livestock  
406-444-7323  
State Lands (DNRC)  
406-444-2074  
Tourism  
406-841-2870

### Federal Agencies

US Department of Interior (USDI)  
202-208-3100  
USDI Fish & Wildlife Service  
406-449-5225  
USDA Forest Service  
406-329-3511

### Federal Agencies continued

USDI Bureau of Land Management  
406-896-5000  
National Weather Service  
406-329-4840 (Missoula)

### Tribal Governments


Blackfeet Reservation  
406-338-7276  
Crow Reservation  
406-638-2179  
Flathead Reservation  
406-883-2888 ext 7200  
Fort Belknap Reservation  
406-353-2205  
Fort Peck Reservation  
406-768-5305  
Northern Cheyenne Reservation  
406-477-6526  
Rocky Boy's Reservation  
406-395-4207

Please report the band number, location and date  
shot for any banded migratory game bird that you  
harvest to the U.S. Fish & Wildlife Service at  
[www.reportband.gov](http://www.reportband.gov)

If a Whooping Crane is sighted  
please call – 406-444-2612


### Whooping Cranes

- White with black wingtips
- Juveniles have a mixture of white and brown body feathers, with black wingtips
- Necks long, extended straight forward in flight
- Wingspan: 7 feet
- Legs extend beyond tail in flight
- Slow wingbeat
- Flocks of 2 to 7, sometimes migrate with Sandhill Cranes




### Sandhill Cranes

- Gray, with dark wingtips
- Neck long, extended straight forward in flight
- Wingspan: 5 feet
- Legs extend beyond tail in flight
- Slow wingbeat
- Flocks of 2 to hundreds




### Swans

- All white
- Neck long, extended straight forward in flight
- Wingspan: over 6 feet
- Short legs, do not extend beyond tail in flight
- Flocks of 2 to 10



### Snow Geese

- White with black wingtips
- Wingspan: 3 to 4 feet
- Short legs
- Rapid wingbeat
- Flocks of 20 to hundreds



60,000 copies of this public document were published at an estimated cost of \$0.23 per copy, for a total estimated cost of \$17,725.13, which includes \$13,593.70 for printing and an estimated \$4,131.43 for distribution.