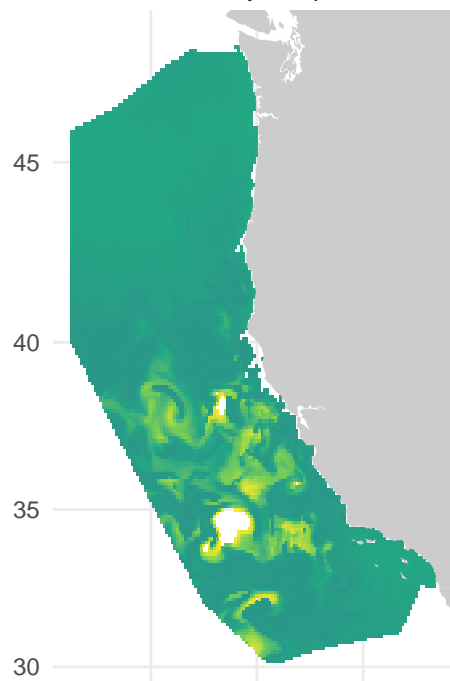
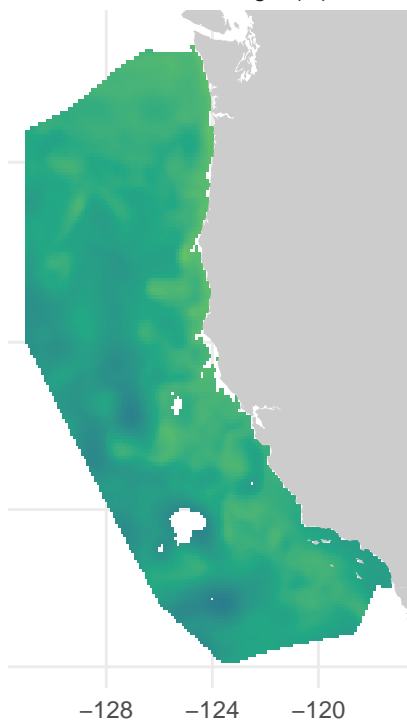


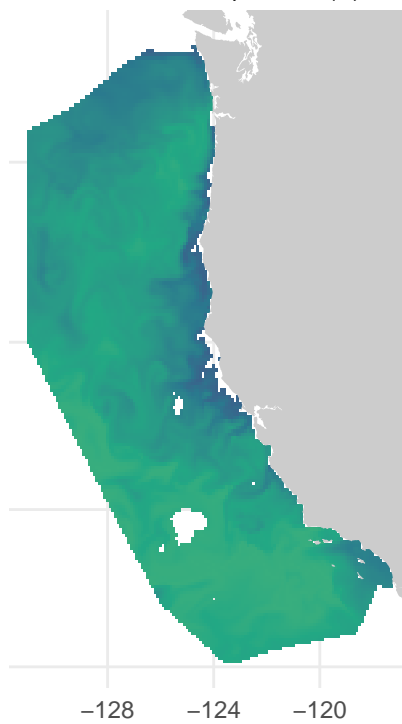
Mixed layer depth



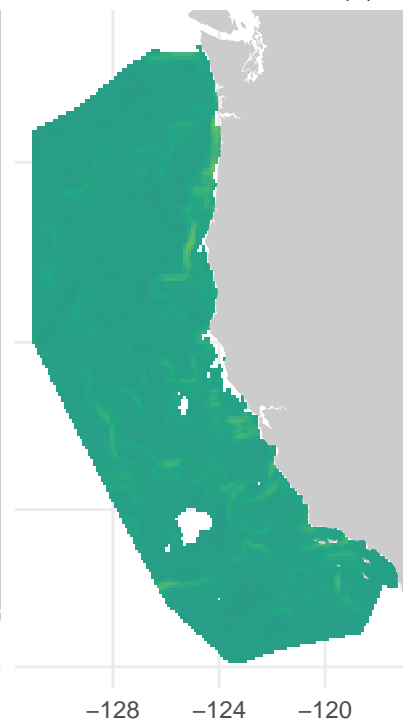
Sea surface height (m)



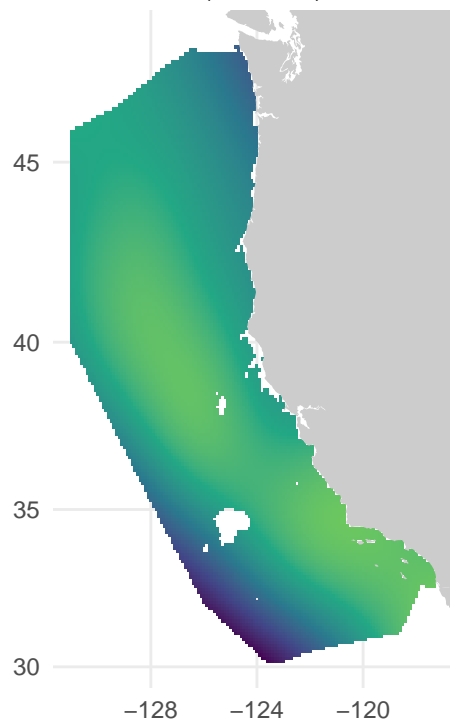
Sea surface temperature (C)



Standard deviation of SST (C)



te(mlon,mlat)



Linear  
predictor  
value

