

Output for Different Features:

1) Feature 1 – Check Pollution Level

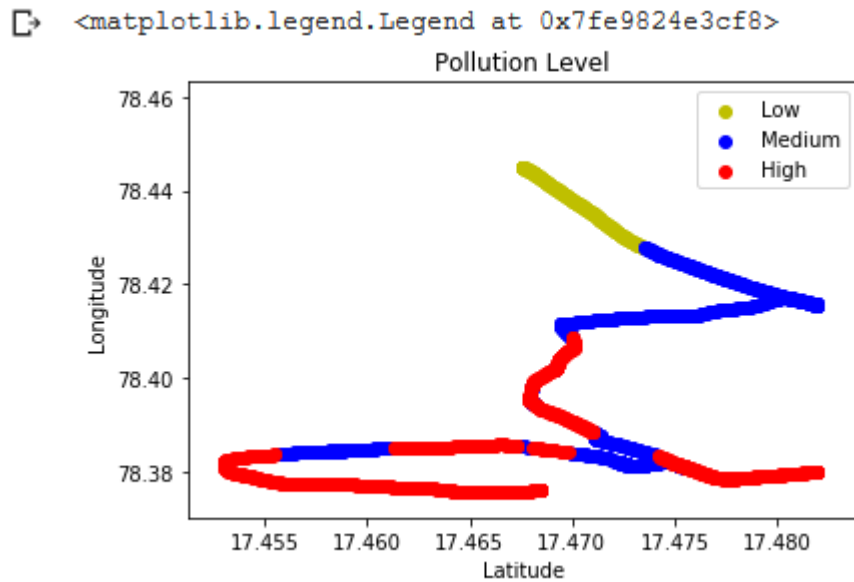


Fig 1: Depiction of pollution level in the route

2) Speed Analysis during entire trip

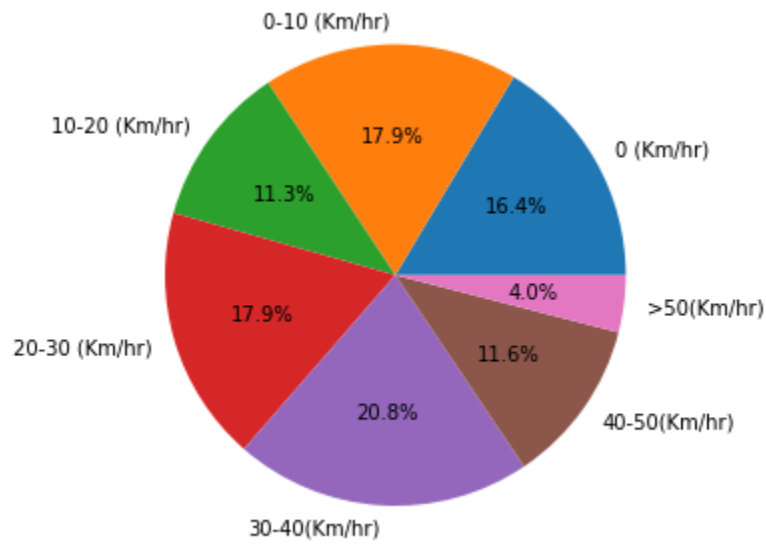


Fig 2: Vehicle in a particular speed range

3) Plotting route taken by driver

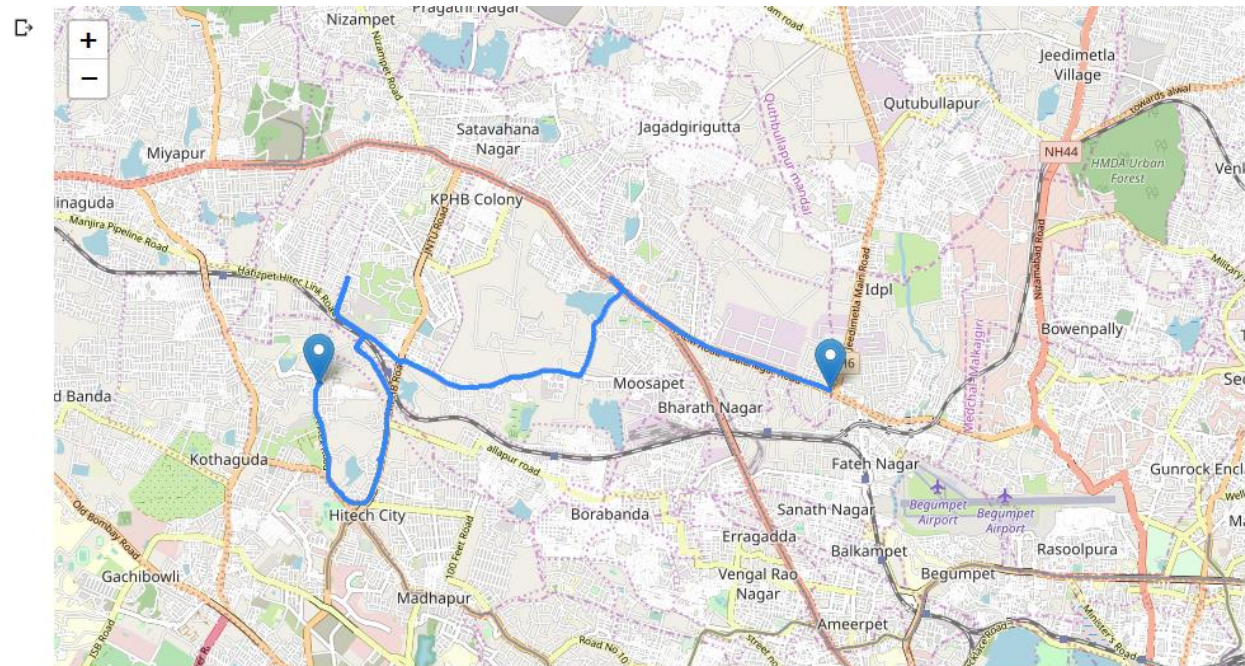


Fig 3: Zoomed In version of google maps

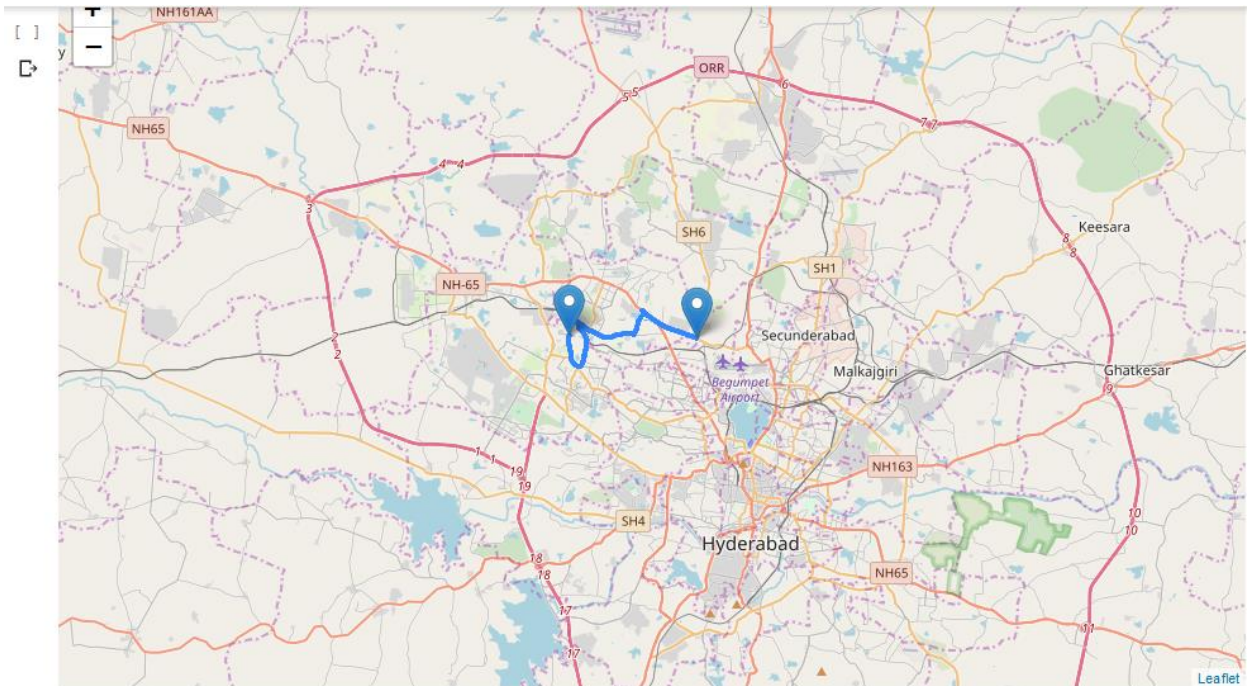


Fig 4A: Zoomed out version of google maps

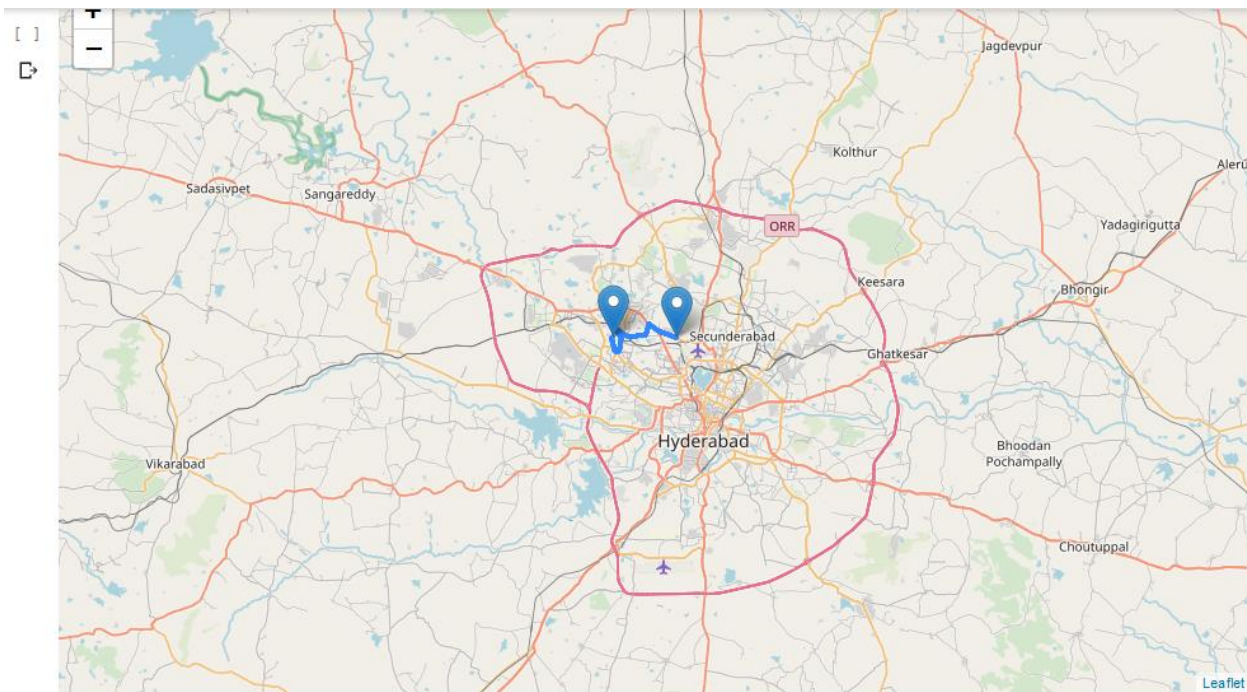


Fig 4B: Zoomed out version verifying the city Hyderabad

4) Fuel Trim Analysis

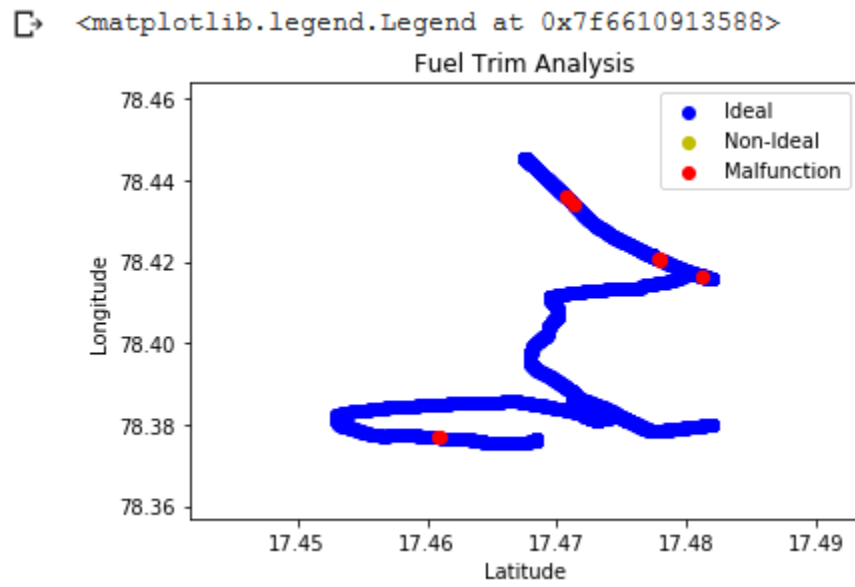


Fig 5: Fuel trim analysis during the trip