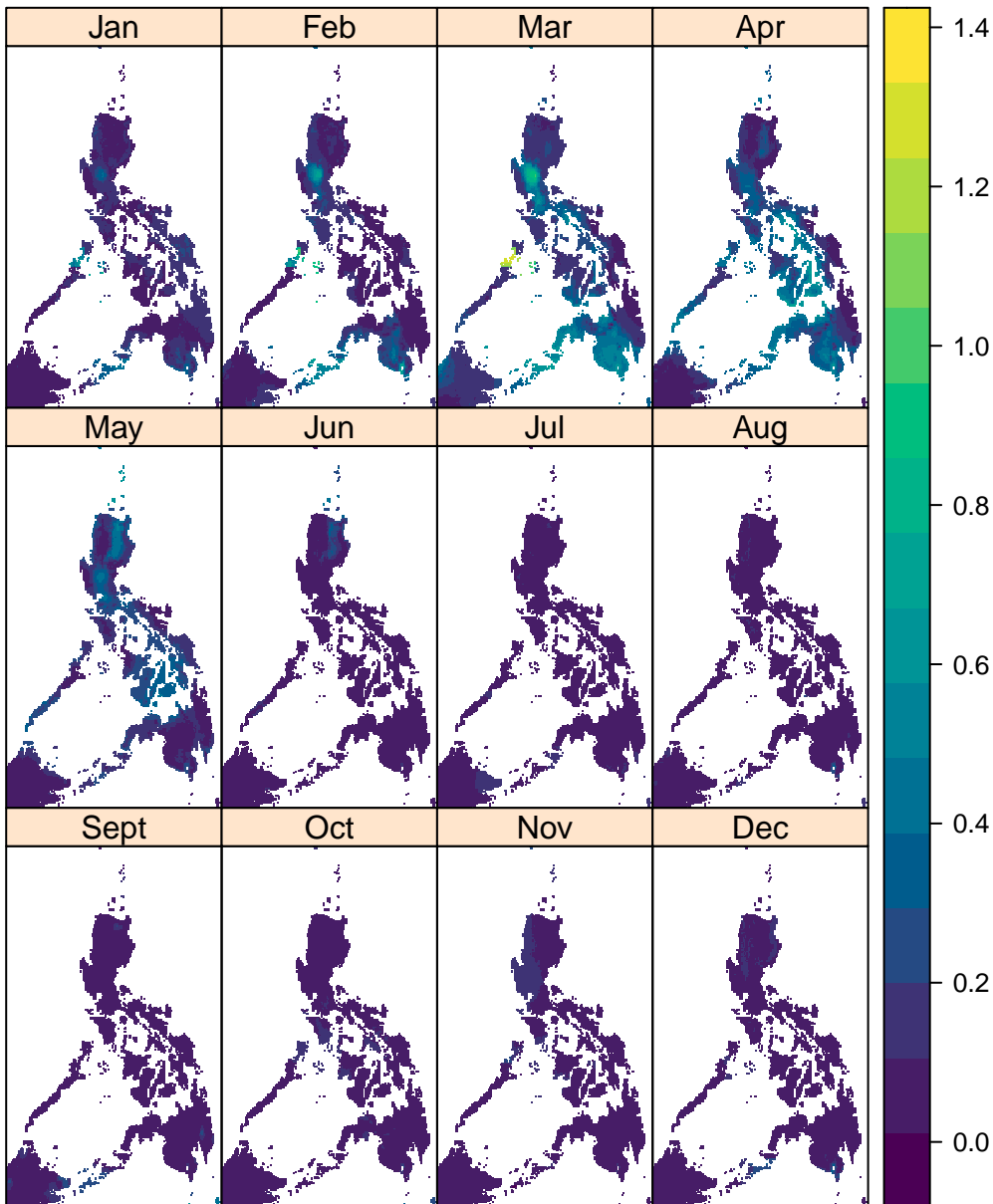
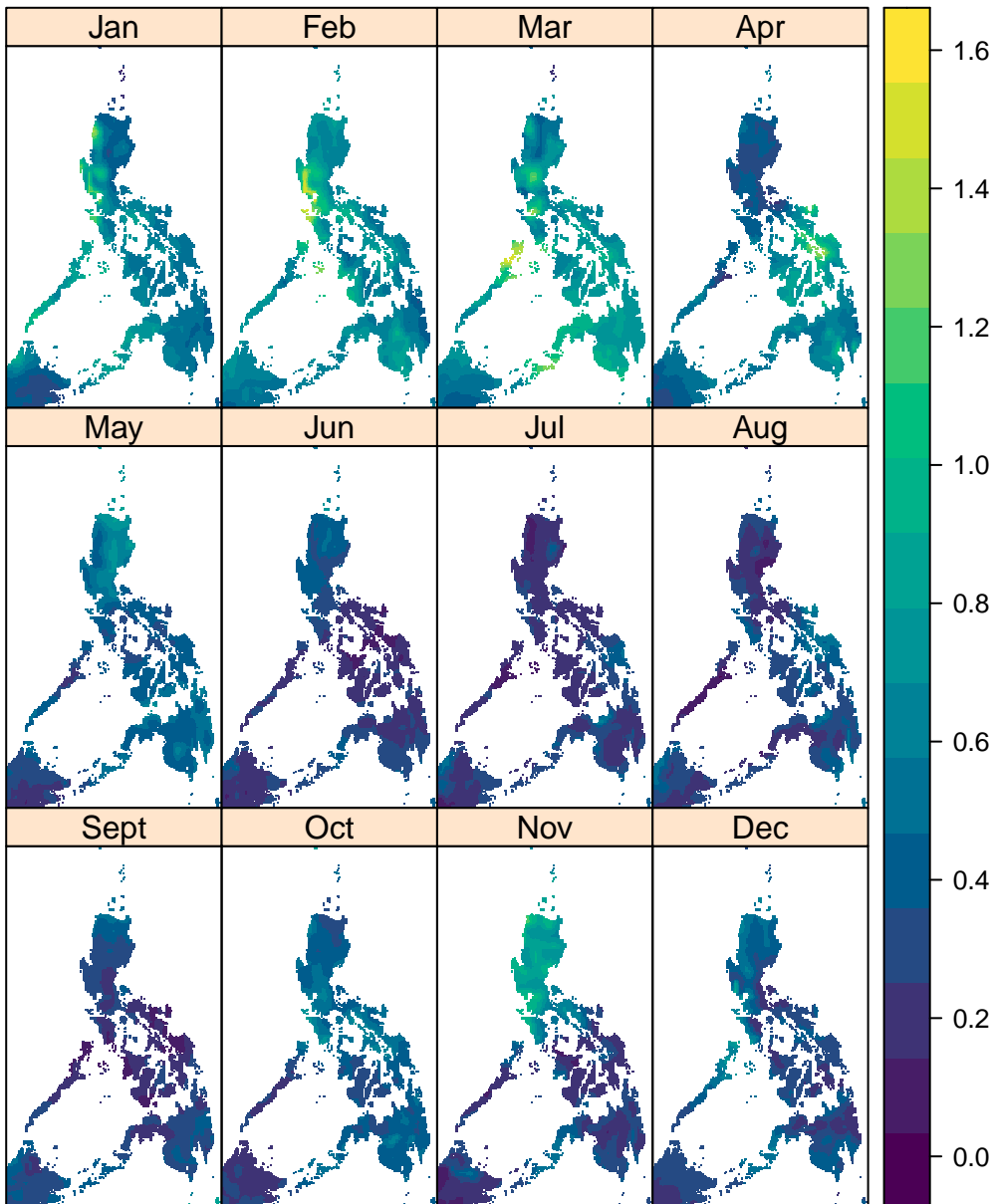


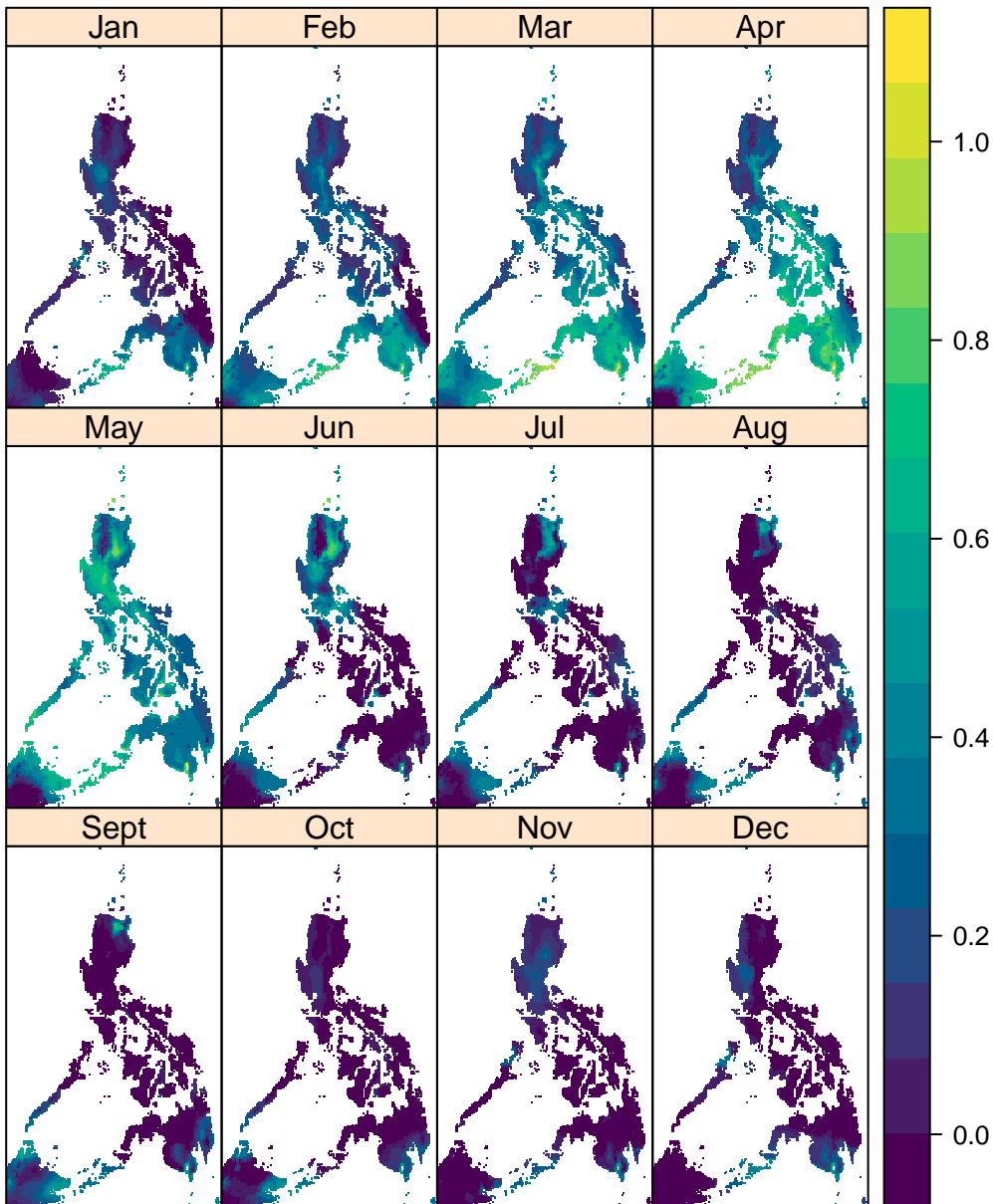
# CV of actual evapotranspiration (2015–2021)



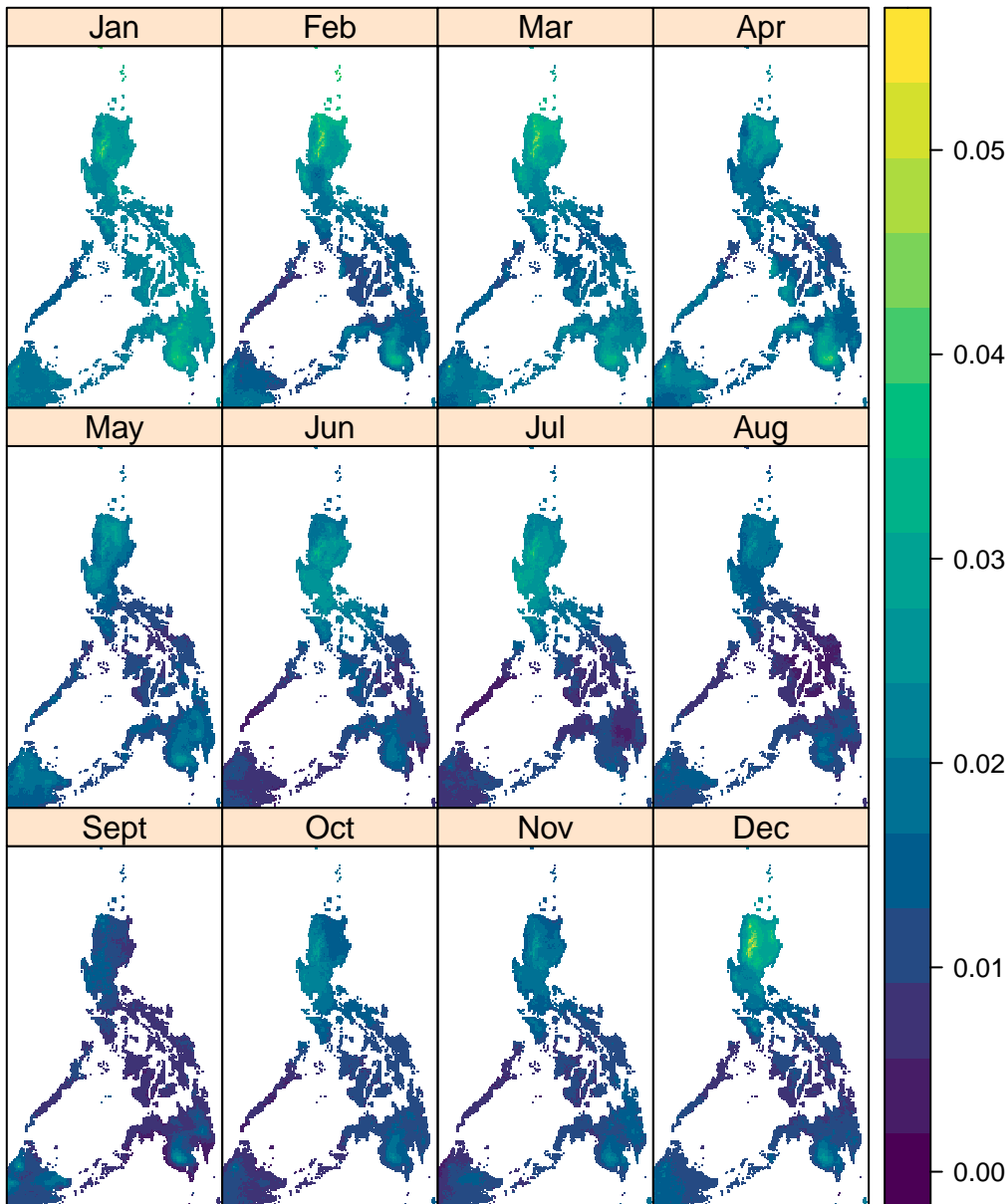
**CV of precipitation (2015–2021)**



**CV of soil moisture (2015–2021)**



**CV of maximum temperature (2015–2021)**



**CV of minimum temperature (2015–2021)**

