







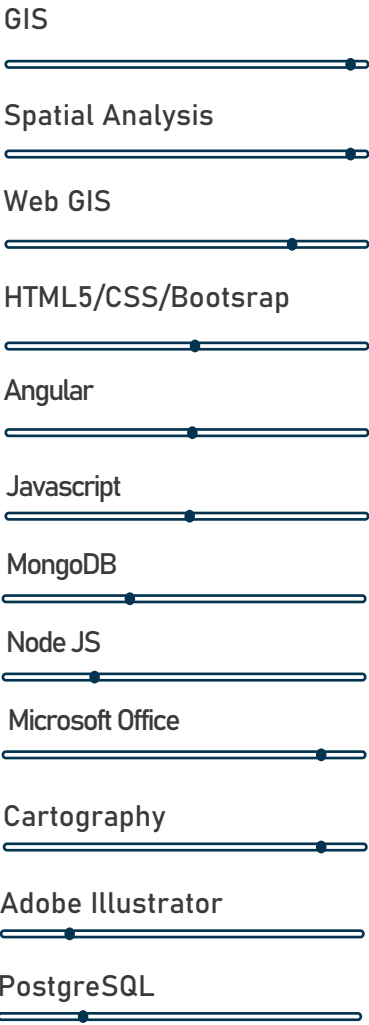
Contact Info

-  Thessaloniki, Greece,56431
-  (+30)6981175110
-  domnakanari@gmail.com

Social & Portofolio

-  <https://www.linkedin.com/in/domna-kanari/>
-  <https://github.com/domikani>
-  <https://domnas-portfolio.vercel.app/>

Skills



Interpesronal Skills

Team-working | Probelm Solving

Motivation | Flexibility | Patience

Responsibility | Hard working |

Always learning

Languages

English, Advanced

Greek, Native

Certifications & Courses

Available on LinkedIn

Hobbies & Interests

- Contemporary dance

• Learning new skills

• Volunteer
 - Humanitarian OpenStreetMap
 - URISA's GISCorps

• Computing

• Video Games

• Hiking

About me

- Self-starter with strong interpersonal skills

Lifelong Learner

Cartography and Web GIS lover

Enthusiastic about Web development

Education

- Master of Science-MSc, Geographical Information Systems

2019-2021

Lund University, Lund, Sweden
- Annual Specialization program in Modern Computer Web Applications - 240hr

2019-2020

IEK DELTA 360, Thessaloniki, Greece
- Master of Engineering-MEng,Spatial Planning and Development Engineering

2009-2015, Grade: 7.85/10

Aristotle University of Thessaloniki, Thessaloniki, Greece

Experience

- Researcher/Spatial and Development Engineer | Full time

Cooperation Programme Interreg V-A Greece-Bulgaria 2014-2020, Transcoop A.E, Thessaloniki, Greece

01/12/2018-31/02/2019

Objectives: Responsible for the collection of data and material for digital mapping development background for the Greek region of the “DIONYSOS project”
- GIS Analyst | Full time

Schediasmos A.E, Thessaloniki, Greece

01/01/2018-30/11/2018

Objectives: Forest & Land Cartography (ArcMap Esri) | Handling & updating Geodatabases | | Creation of automated geospatial tools to automate everyday tasks (Python, ArcPy library) | | Cadastral Mapping
- Hostess | Part time

Aigli Geni Hamam, A.E, Cocktail Bar-Restaurant, Thessaloniki, Greece

08/2015-02/2020
- Spatial and Development Engineer | Internship

Organisation of Planning and Environmental Protection of Thessaloniki, Greece

06/2013 - 09/2013

Objective: Study & analyze the methodology of various Urban and Environmental projects | | Study & provide suggestions to the General Urban Plan of Thermi, Thessaloniki, Greece | | Study environmental, spatial & urban greek legislation
- Head of shift, sales and customer service | Full time

Favour, OPAP Agency, Thessaloniki, Greece

09/2009-08/2012

Accomplishments

- Publication : “D. Kanari and D. Latinopoulos, (2017), Investigation of the optimal locations for placing photovoltaic plants in Halkidiki by using GIS «Sixth International Conference on Environmental Management, Engineering, Planning and Eco
- Scholarship, Master of Science, GIS, Lund University, Online Master Program

2019-2021, Lund, Sweden