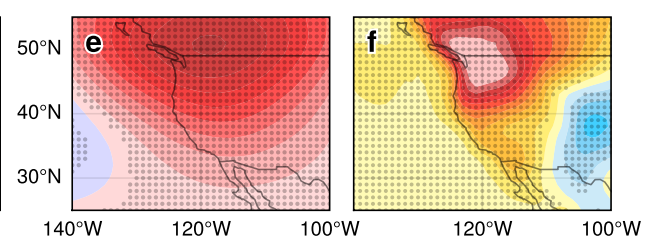
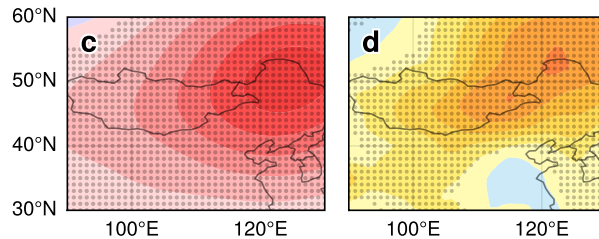
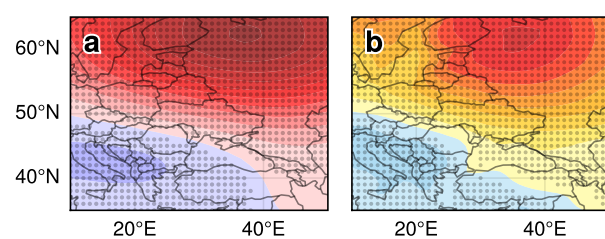
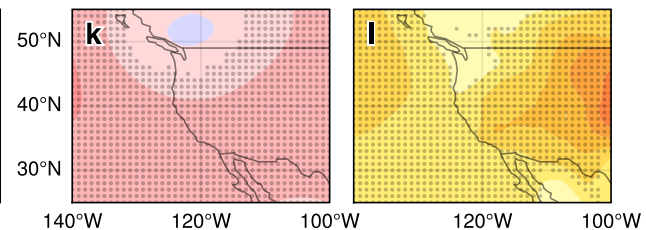
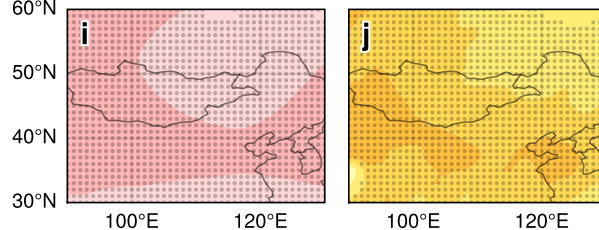
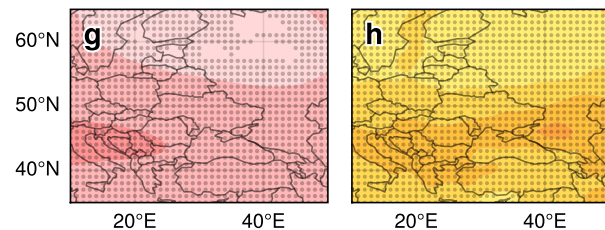
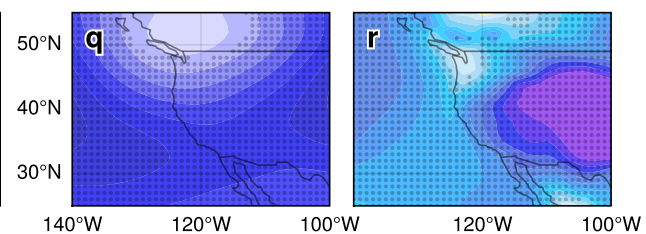
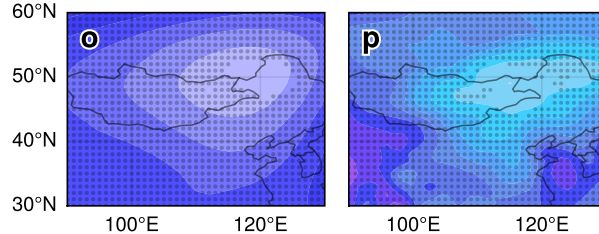
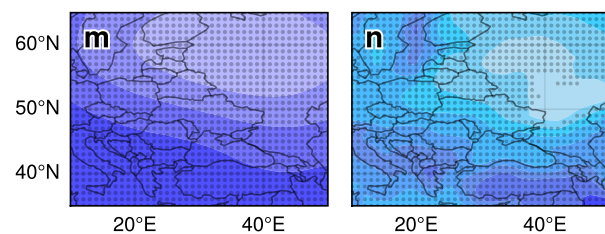
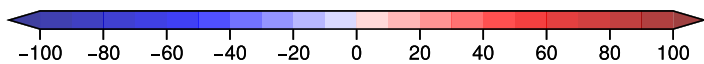
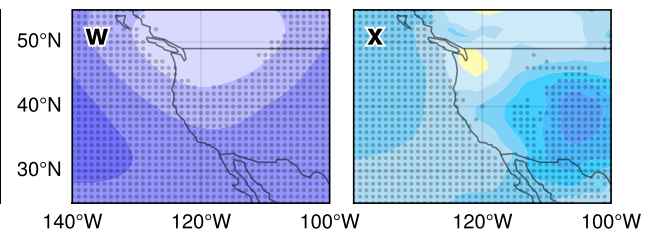
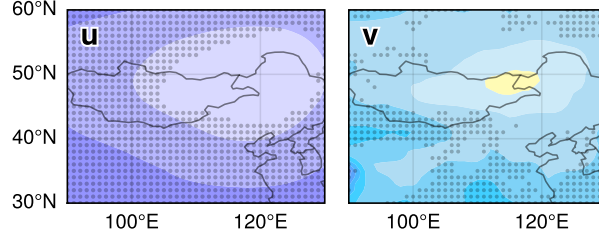
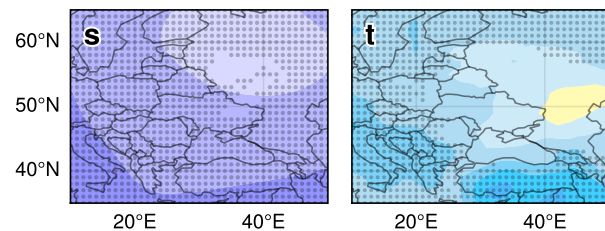


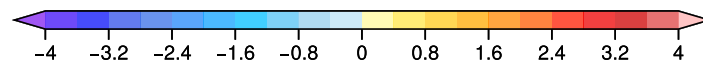
EU

EAS

WNA

ALL_{EP} - ALL_{avg}GHG_{EP} - ALL_{EP}AER_{EP} - ALL_{EP}NAT_{EP} - ALL_{EP}

500 hpa extreme circulation pattern anomalies (m)



Surface maximum temperature anomalies (°C)