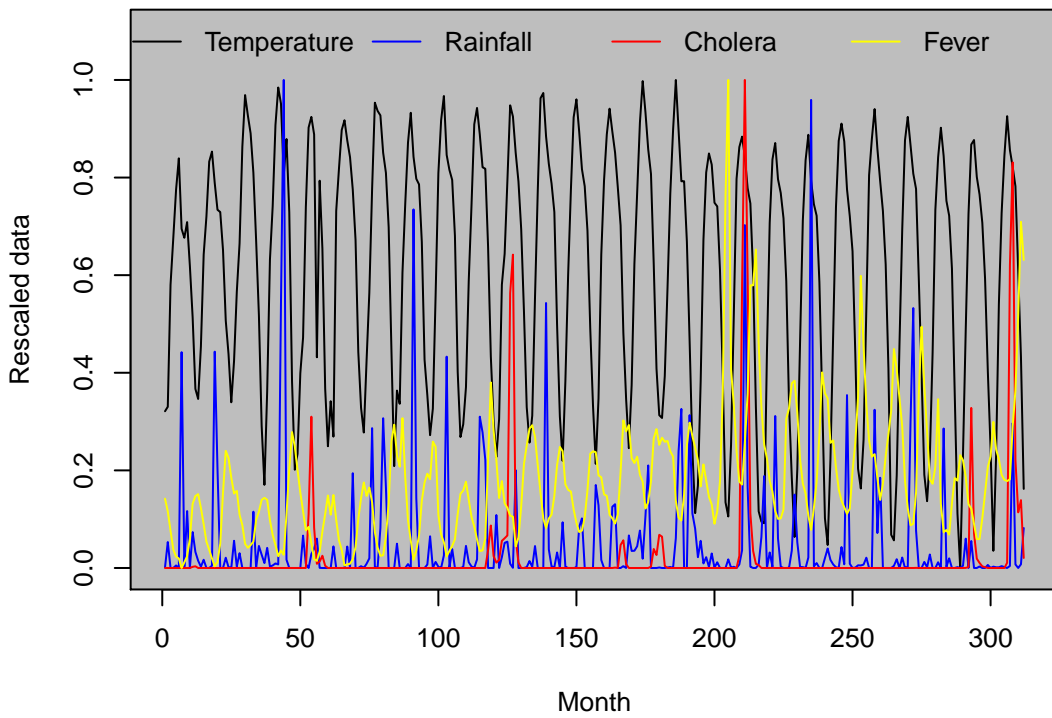
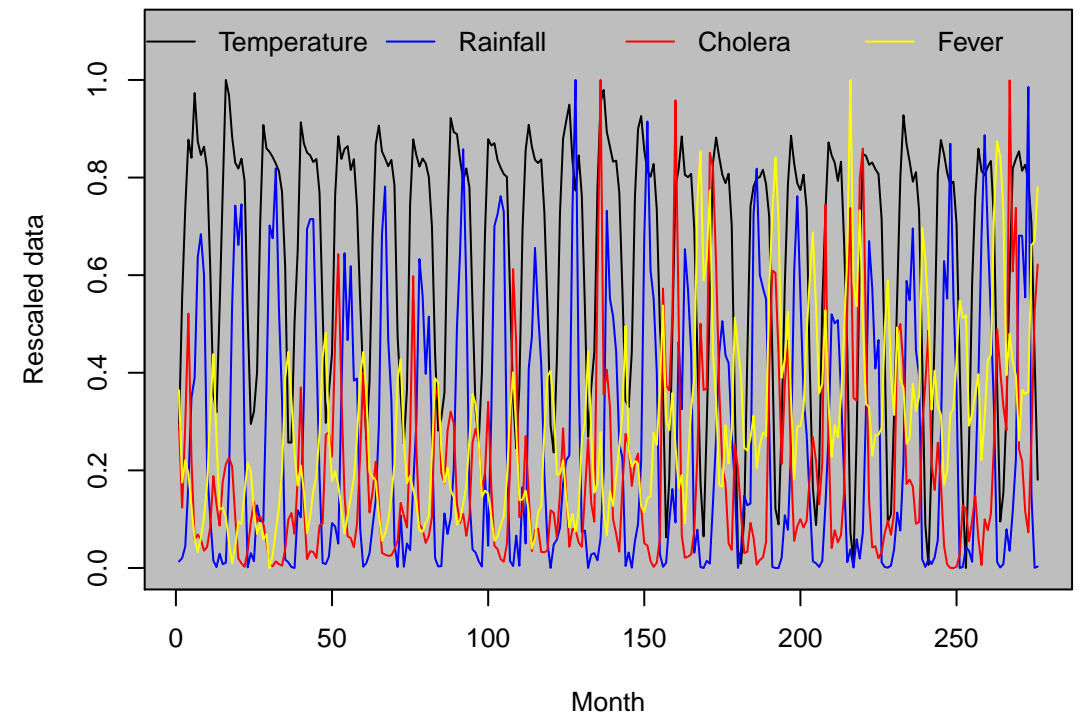


- 
- A map of South Asia, including India, Bangladesh, and Pakistan, with numerous small administrative regions outlined. Specific regions are highlighted in color: Punjab (green) in the northwest, Bengal (red) in the east, Madras (blue) in the south, and Sind (orange) on the west coast. The map also shows the surrounding oceans and the island of Sri Lanka.
- Madras
 - Bengal
 - Punjab
 - Sind
 - India
 - Bangladesh
 - Pakistan

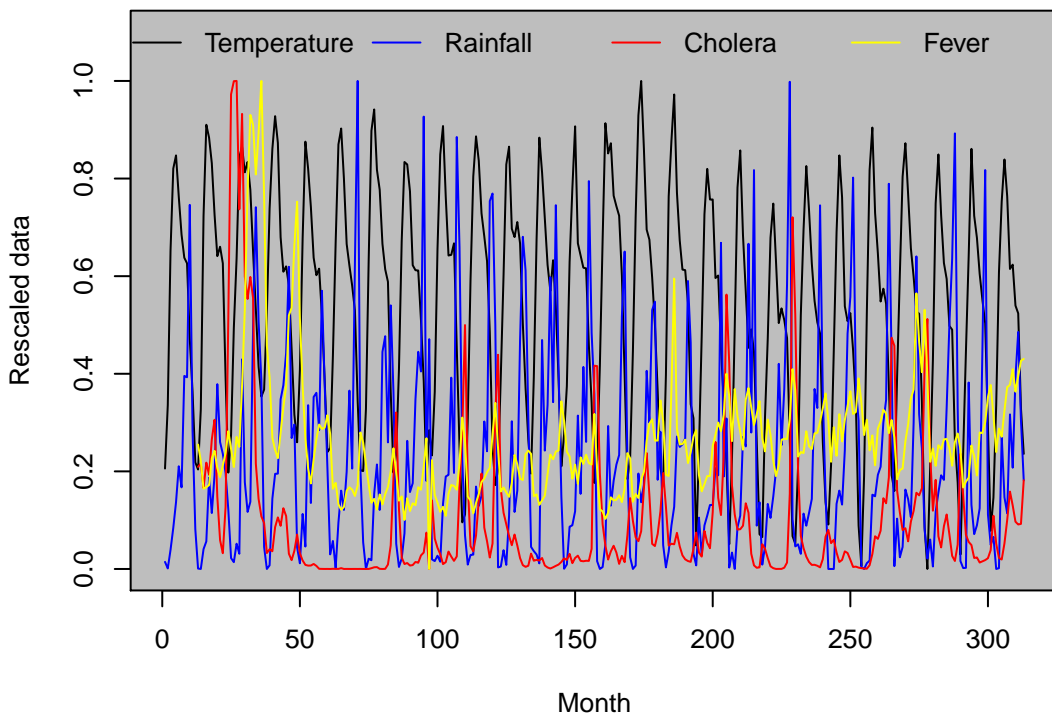
Sind



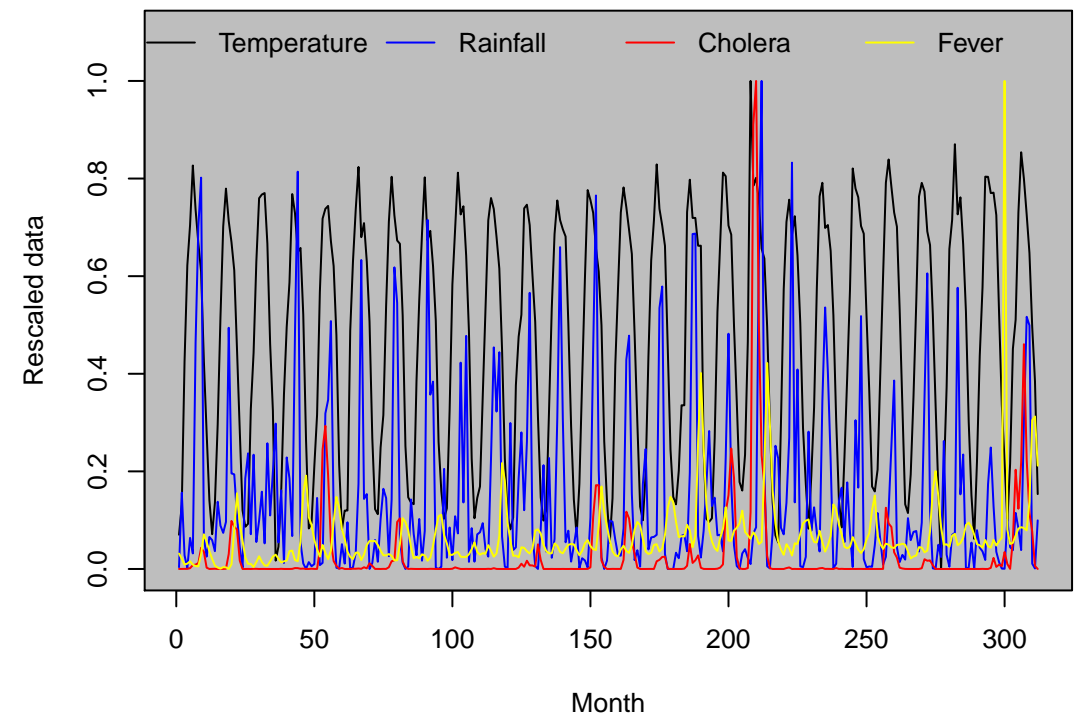
Bengal



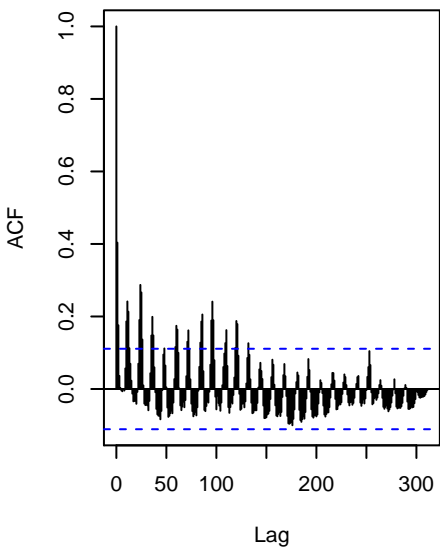
Madras



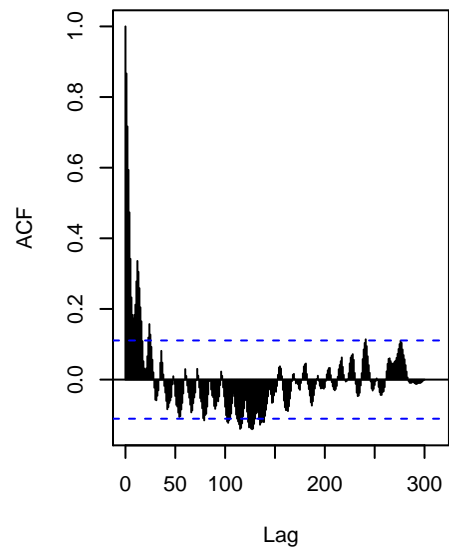
Punjab



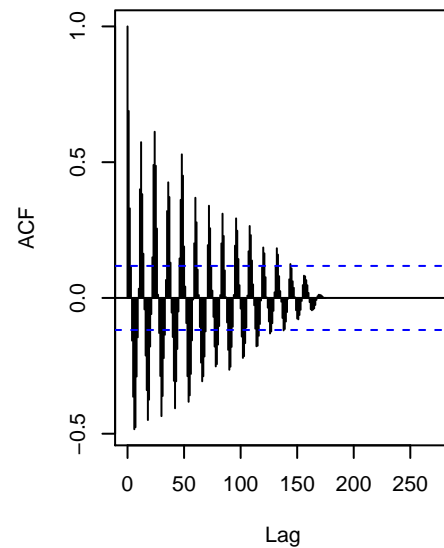
Punjab – fever



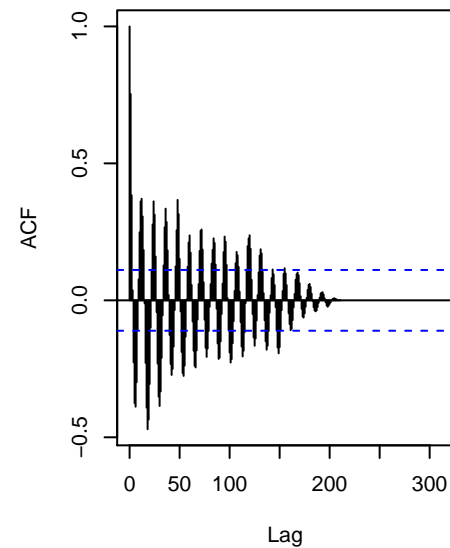
Madras – fever



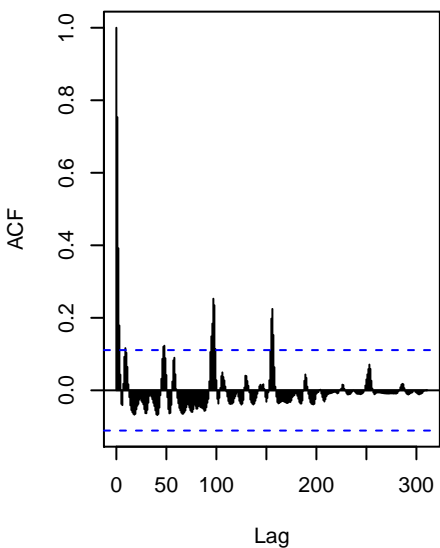
Bengal – fever*



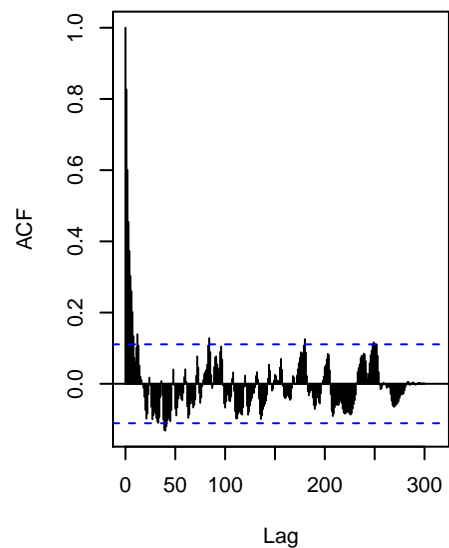
Sind – fever*



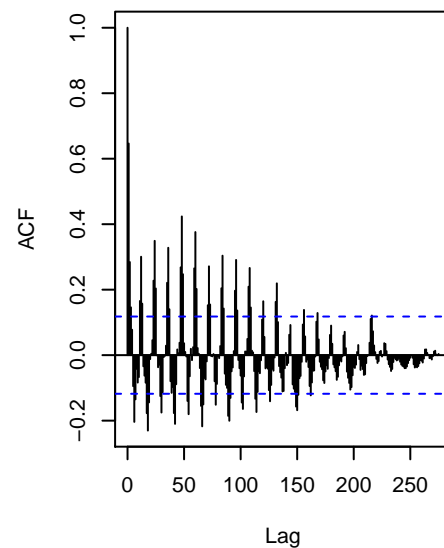
Punjab – cholera



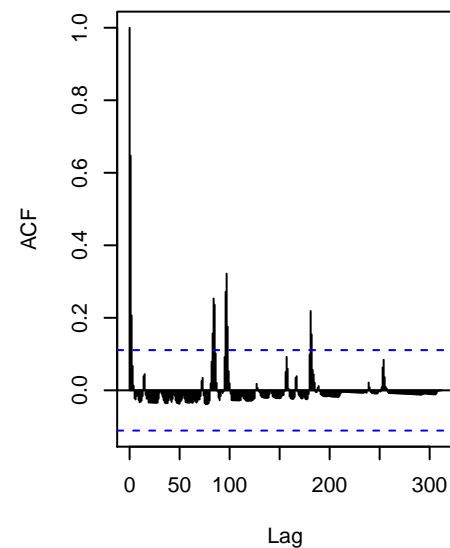
Madras – cholera



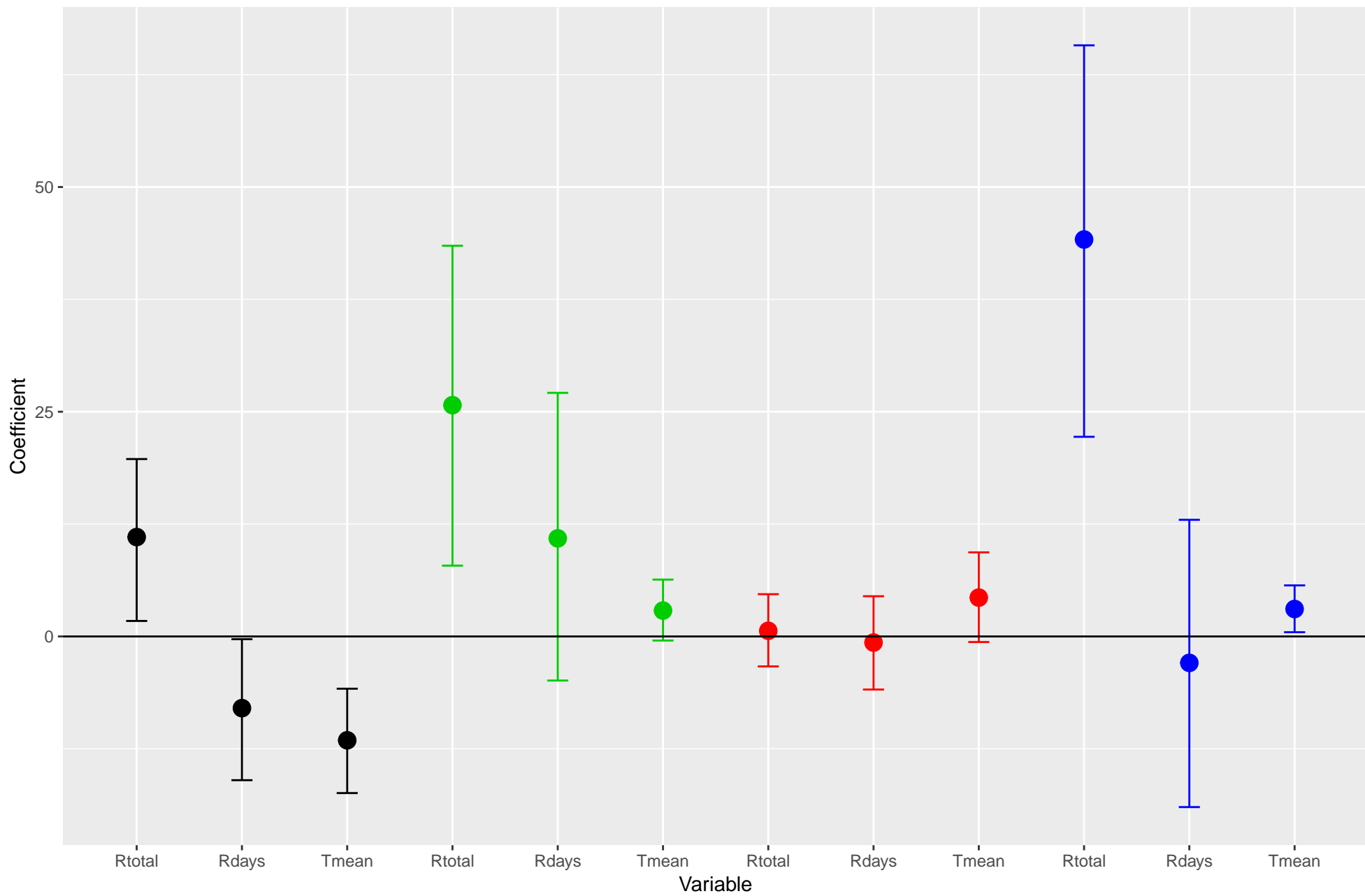
Bengal – cholera



Sind – cholera



Fever



Cholera

