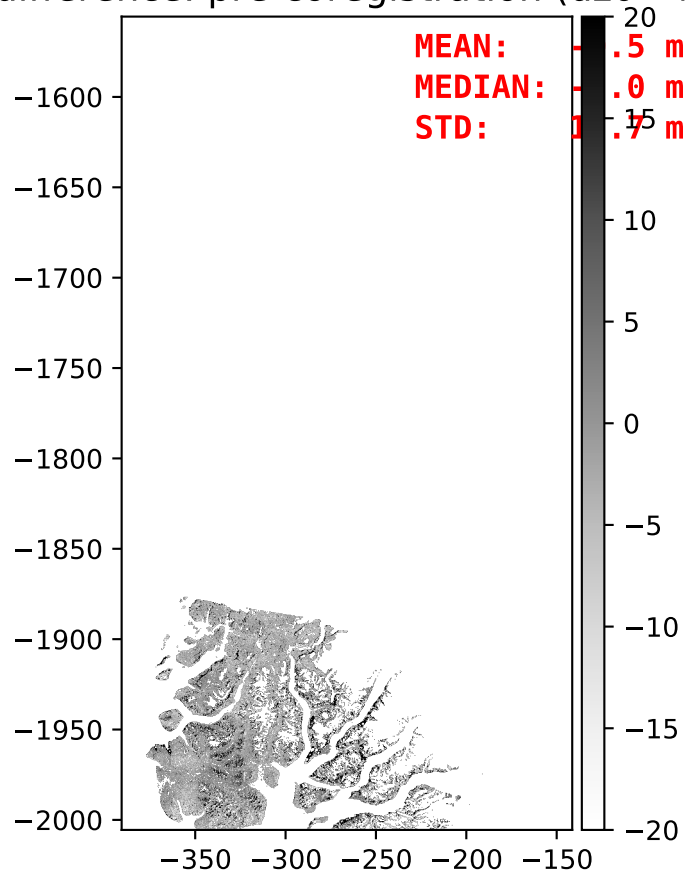
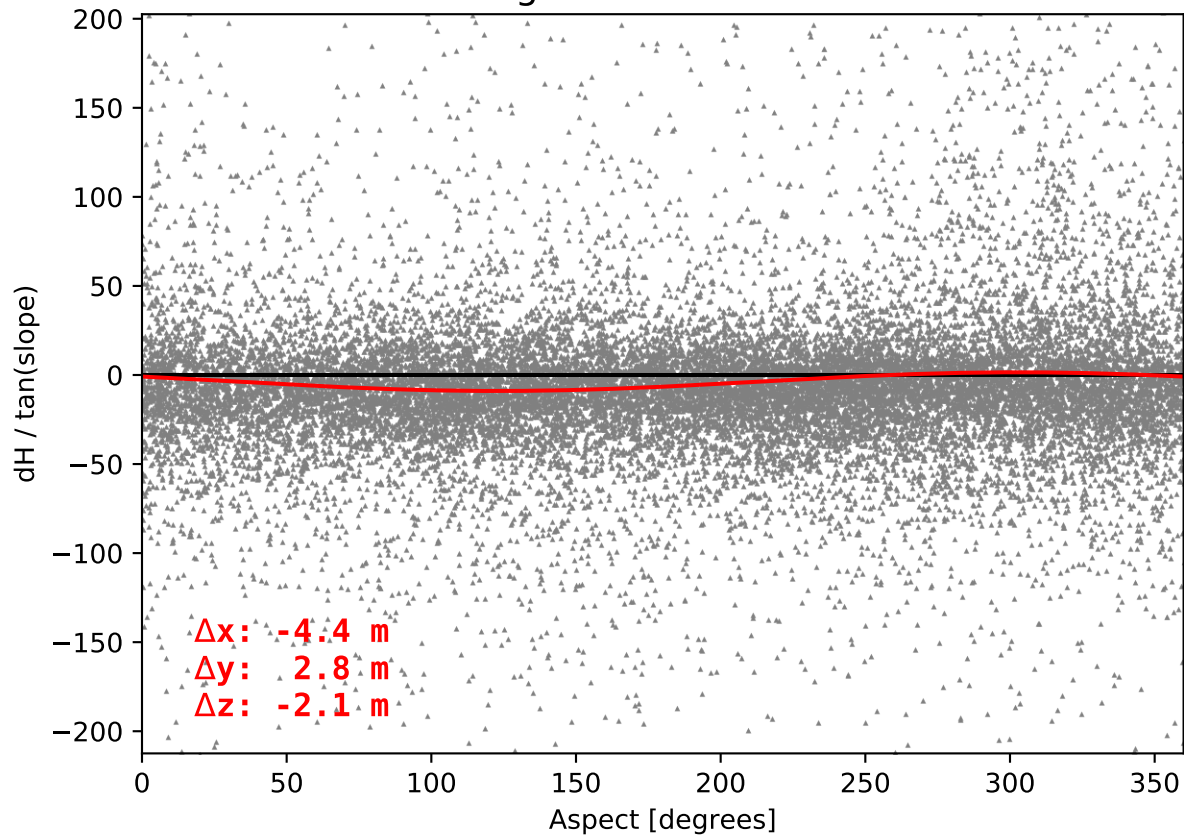


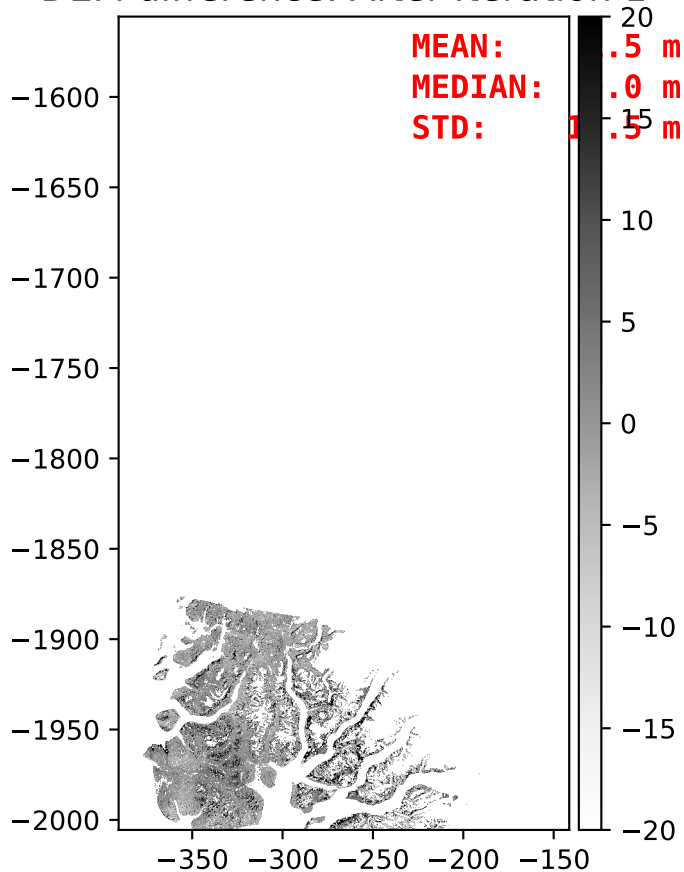
DEM difference: pre-coregistration (dz0=+1.83)



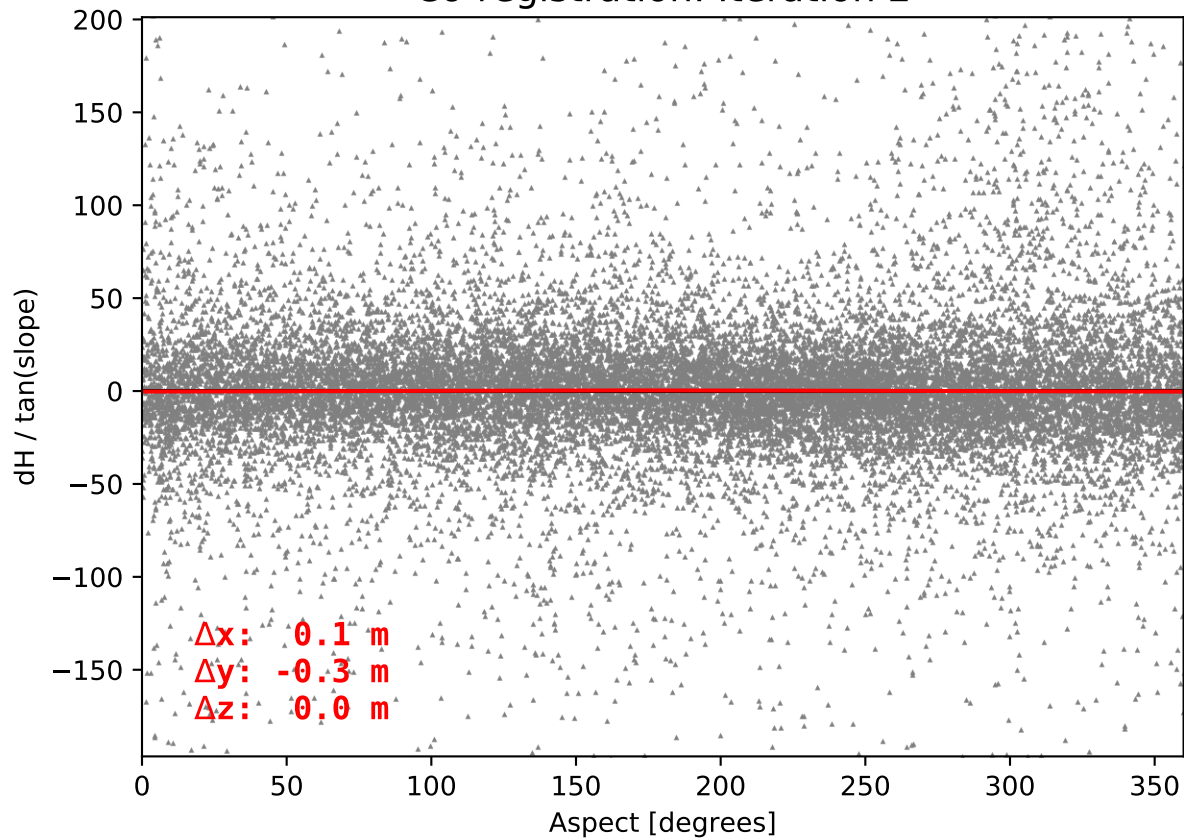
Co-registration: Iteration 1



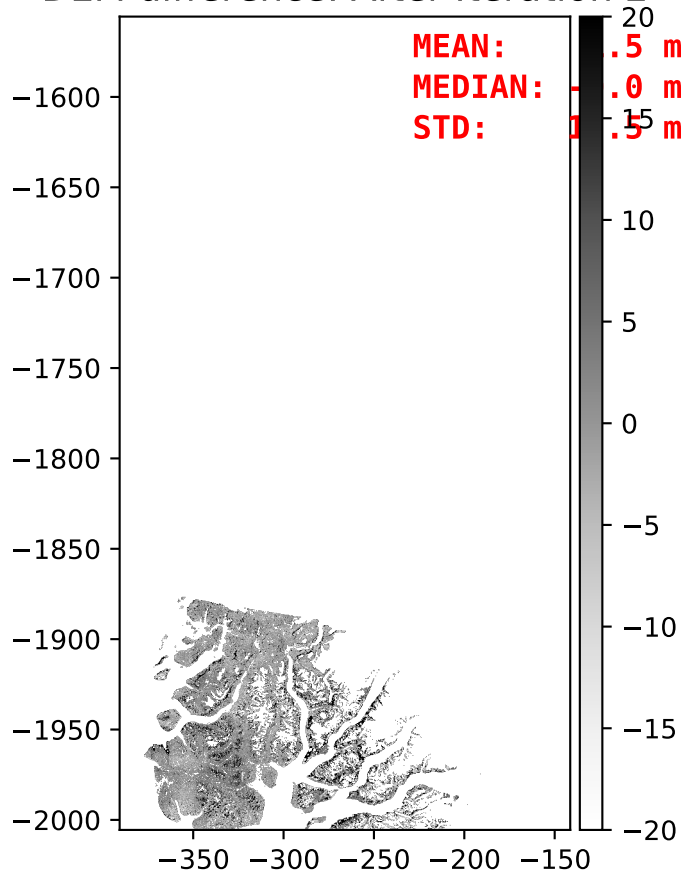
DEM difference: After Iteration 1



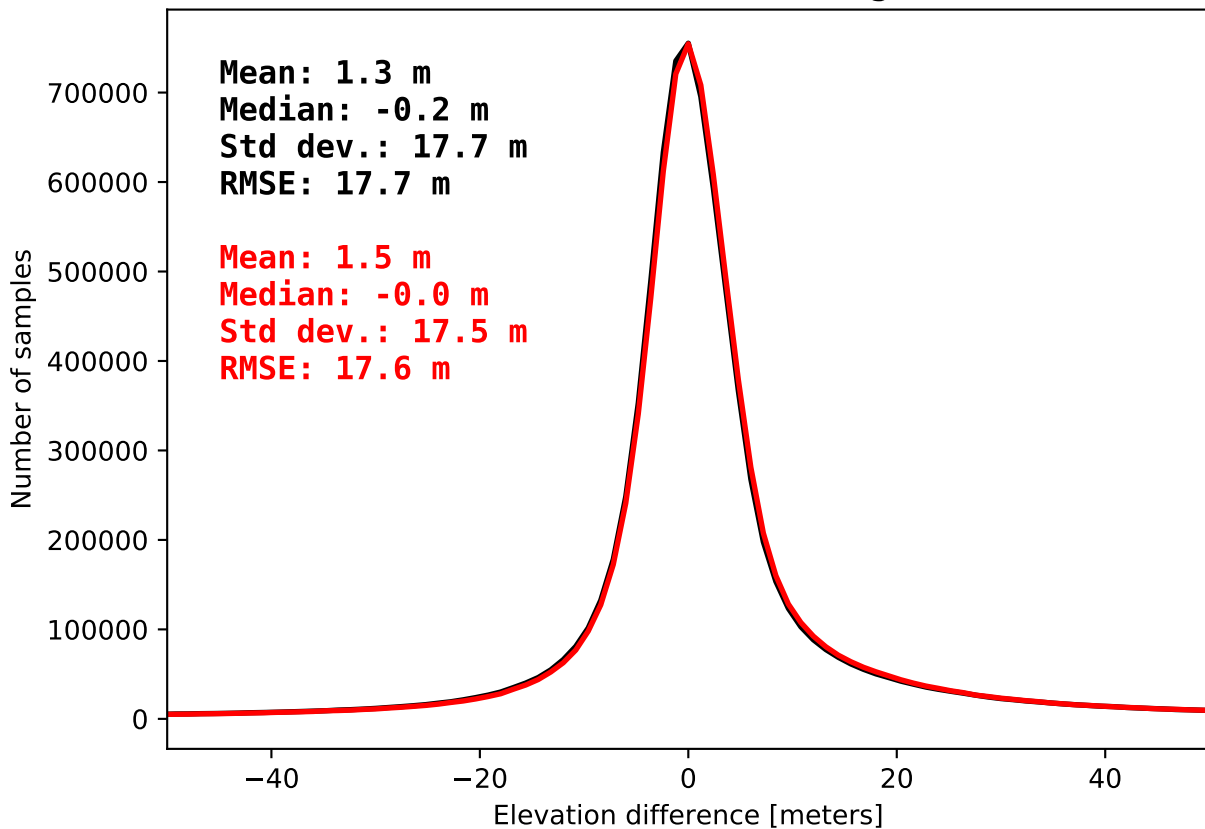
Co-registration: Iteration 2



DEM difference: After Iteration 2



Elevation difference histograms



FINAL CHECK

