





The map displays the 4th Precinct in blue, bounded by S Pleasant View Rd to the north, McKee Rd to the east, and USH 18-151 (WB) to the south. The precinct is divided into several blocks, each labeled with a number (e.g., 4-1, 4-2, 4-3, 4-4, 4-5, 4-6, 4-7, 4-8, 4-9, 4-10, 4-11, 4-12, 4-13, 4-14, 4-15, 4-16, 4-17, 4-18, 4-19). Surrounding areas include the 6th Precinct to the north and the 2nd Precinct to the east. Major roads shown include S Main Street, S Pleasant View Rd, McKee Rd, and USH 18-151 (WB). The map also shows various landmarks such as the CTH PD, CTH MV, and CTH M.

Status

	Not Done
	Done
	Current
	Next